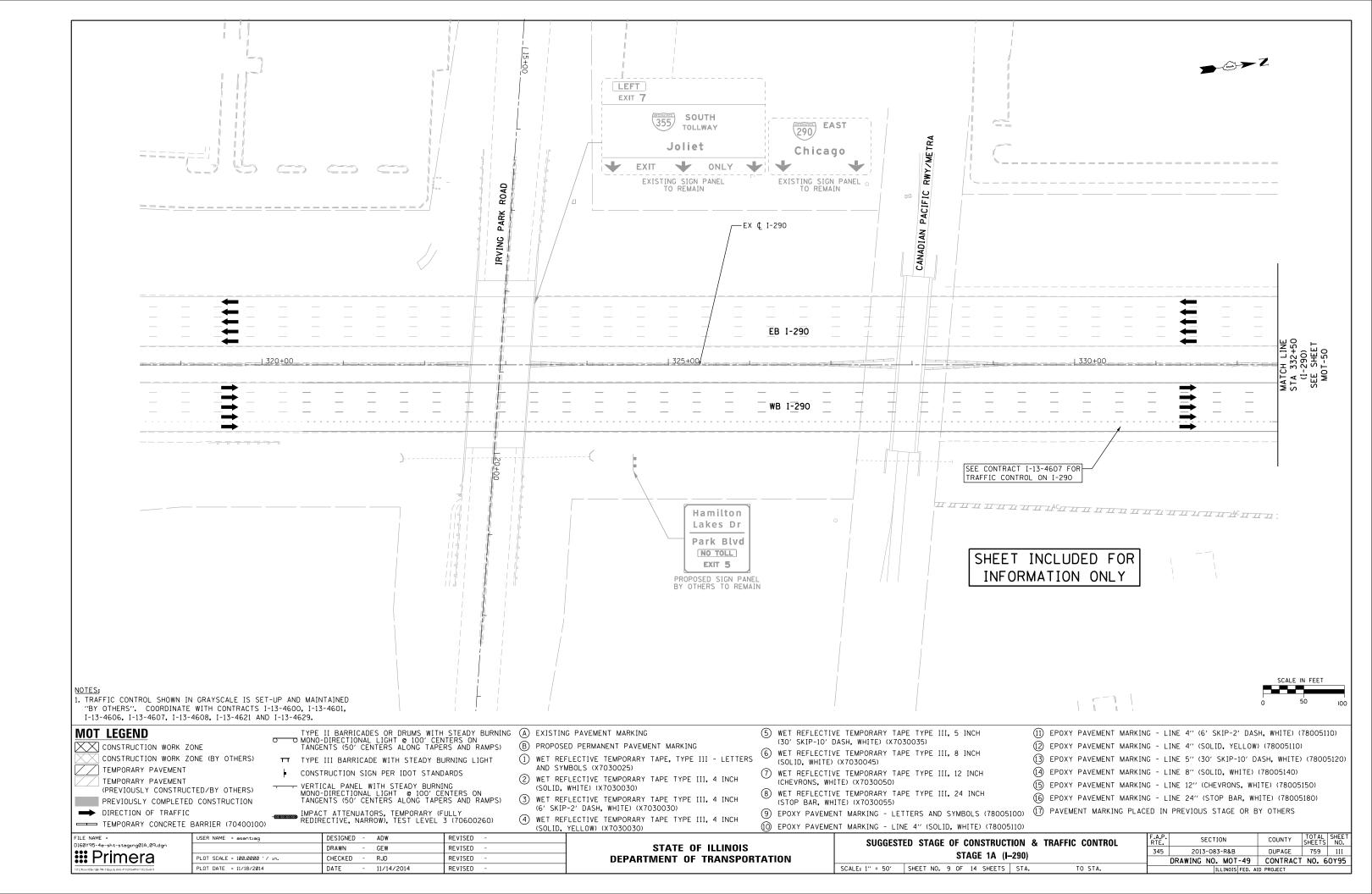
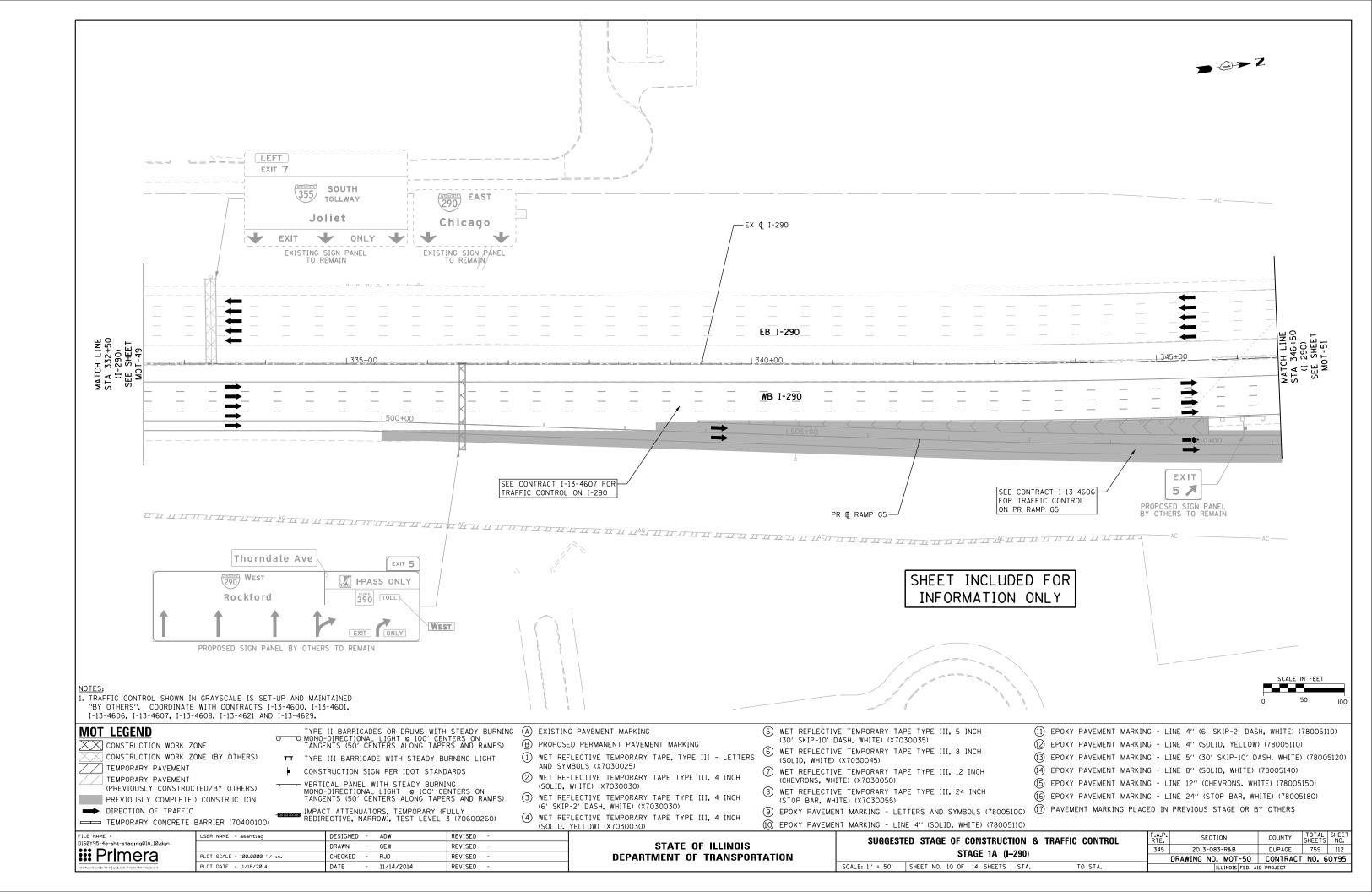
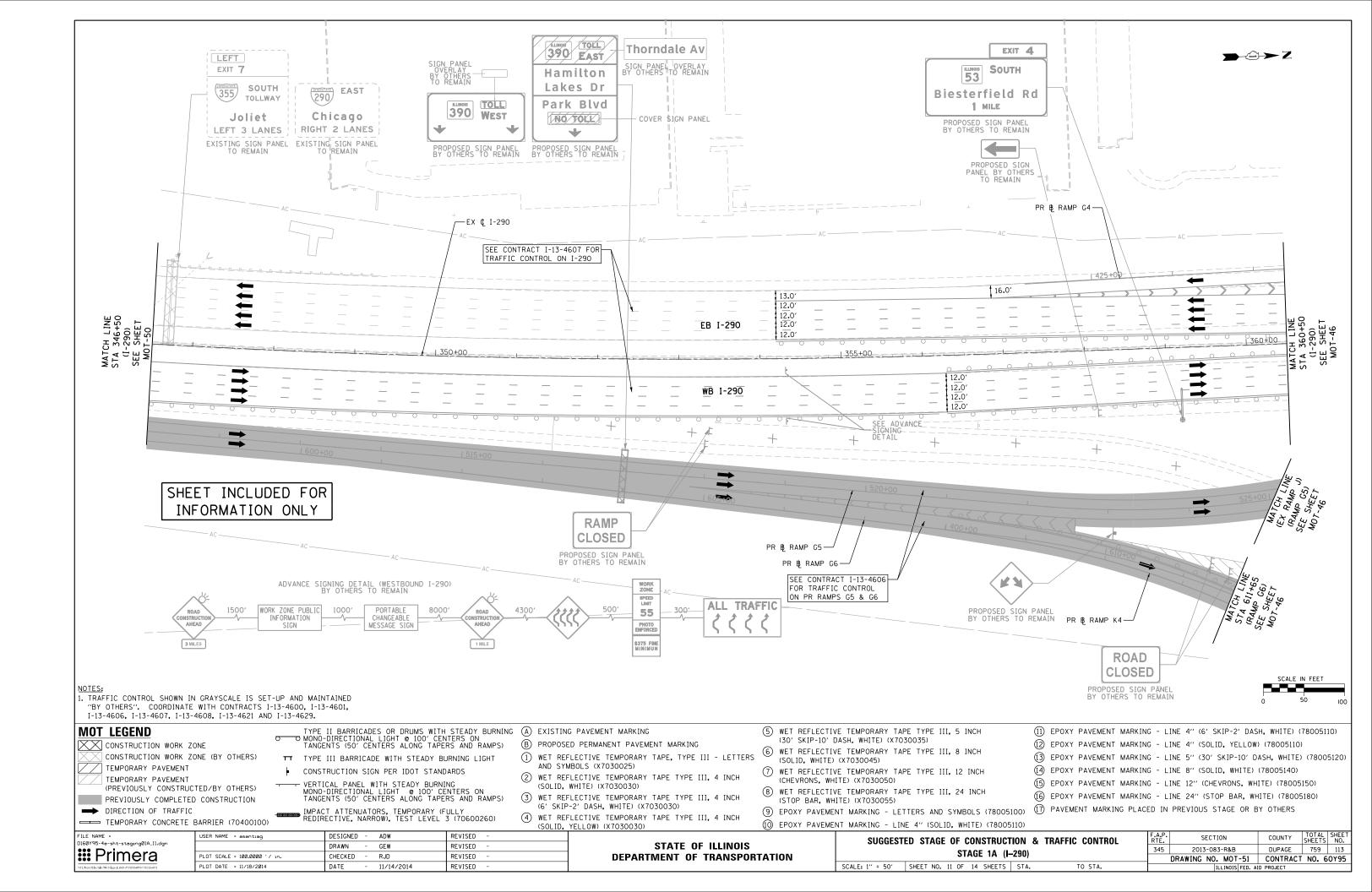
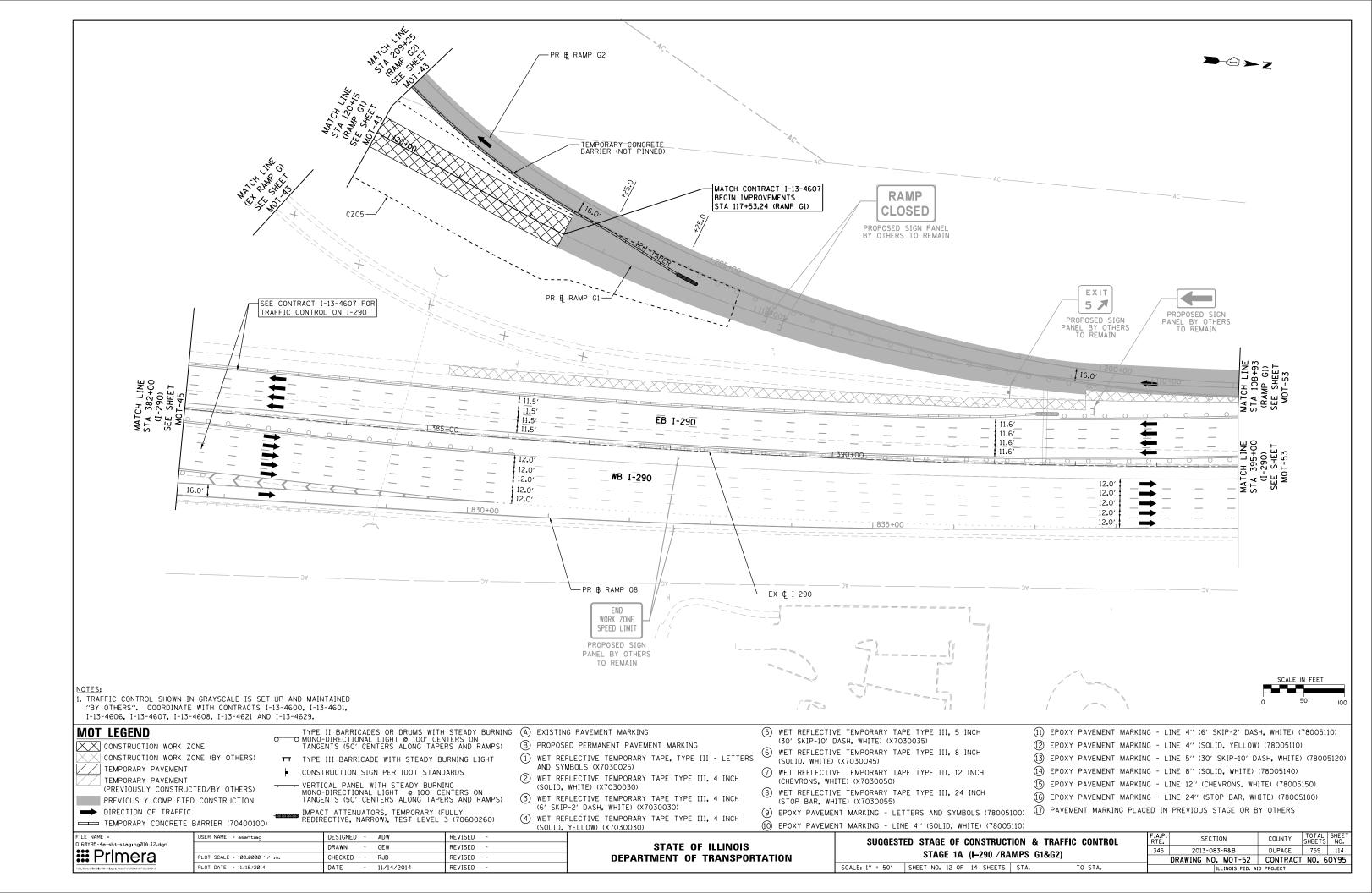


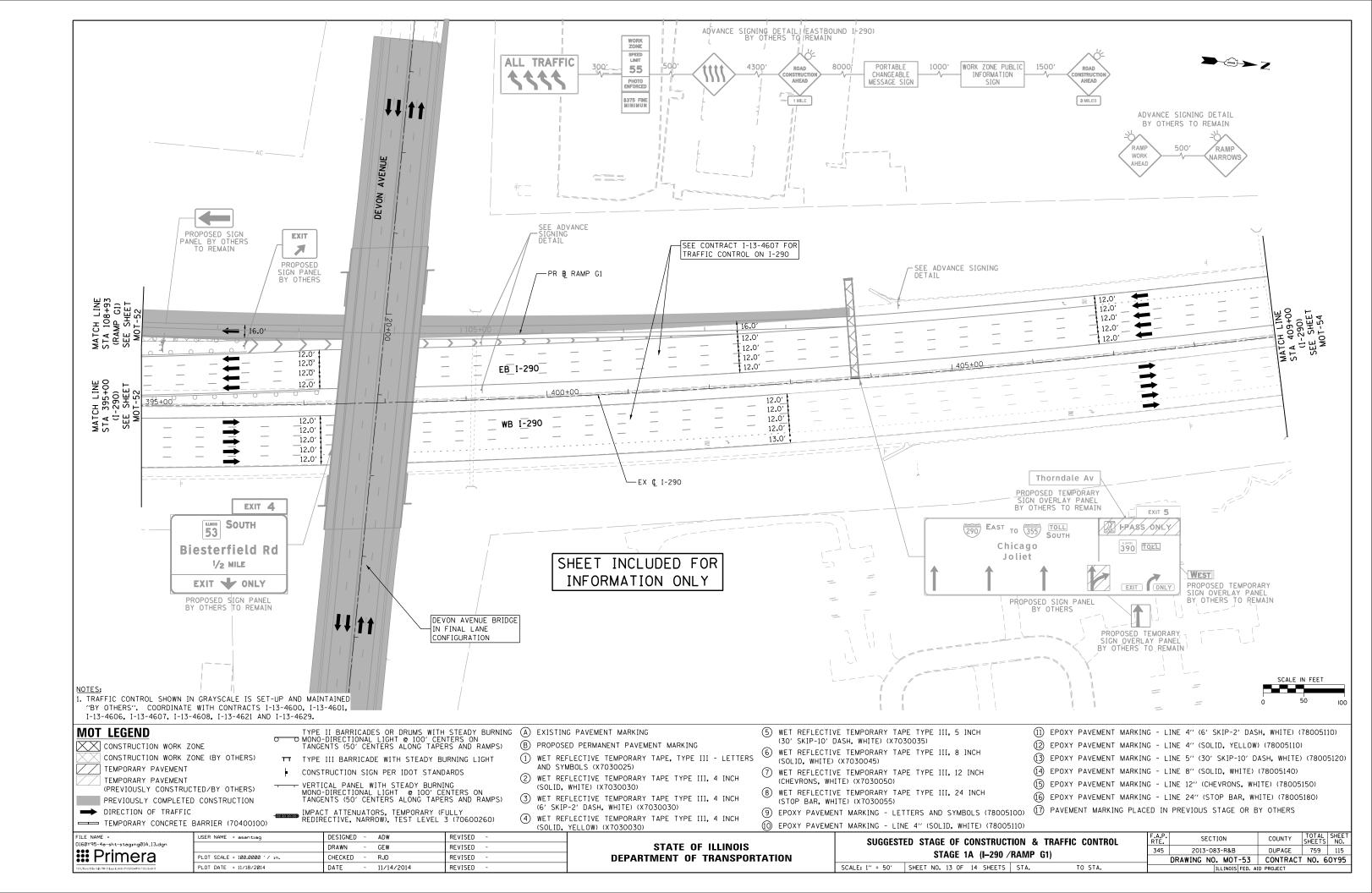
TION & TRAFFIC CONTROL			F.A.P. RTE.	SECTION	COUNTY	TOTAL SHEETS	SHEET NO.
			345	2013-083-R&B	DUPAGE	759	110
U	D'HARE EXPY)			DRAWING NO. MOT-48	CONTRACT	NO. 6	0Y95
	STA.	TO STA.		ILLINOIS FED. A	ID PROJECT		

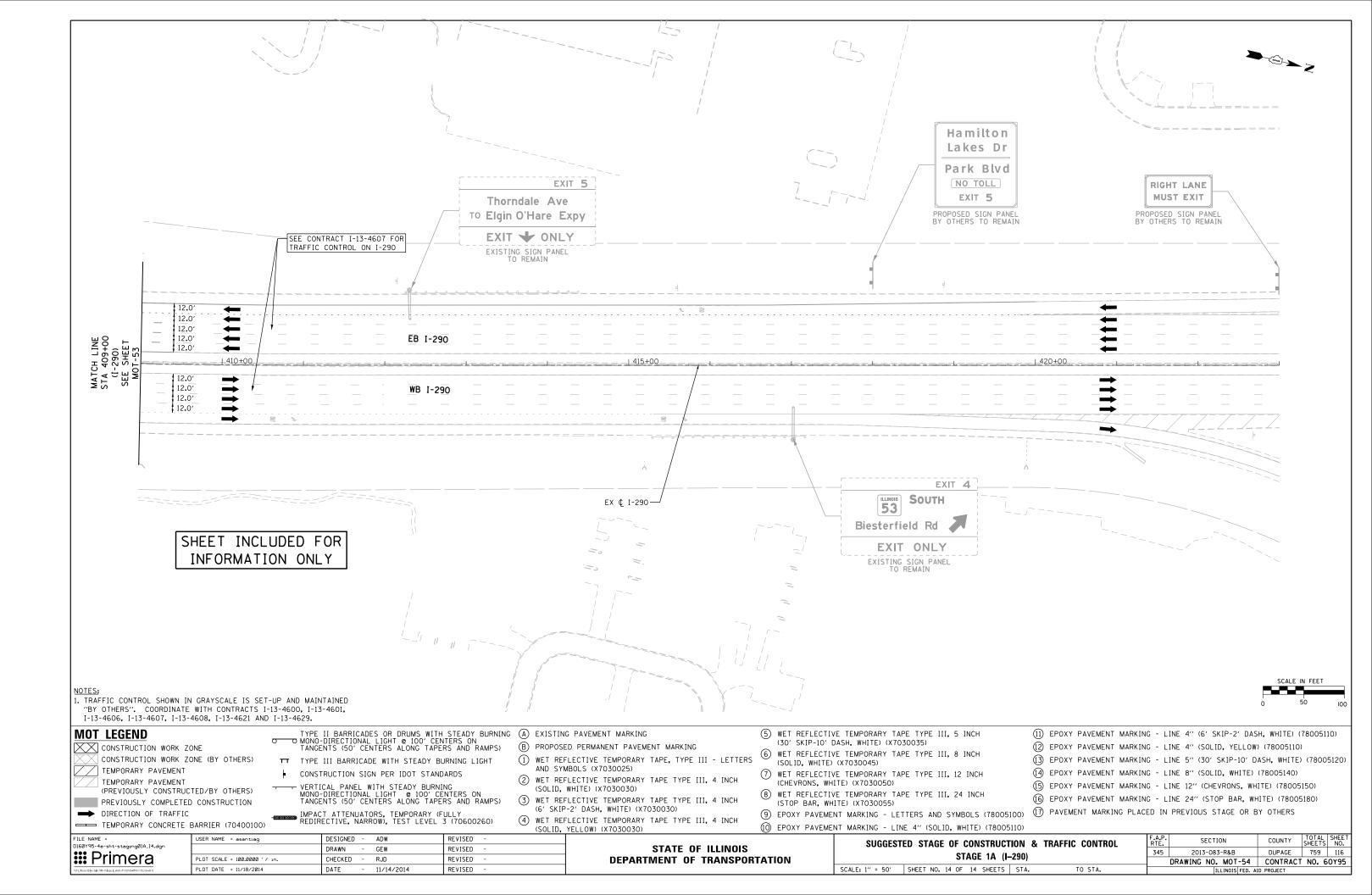


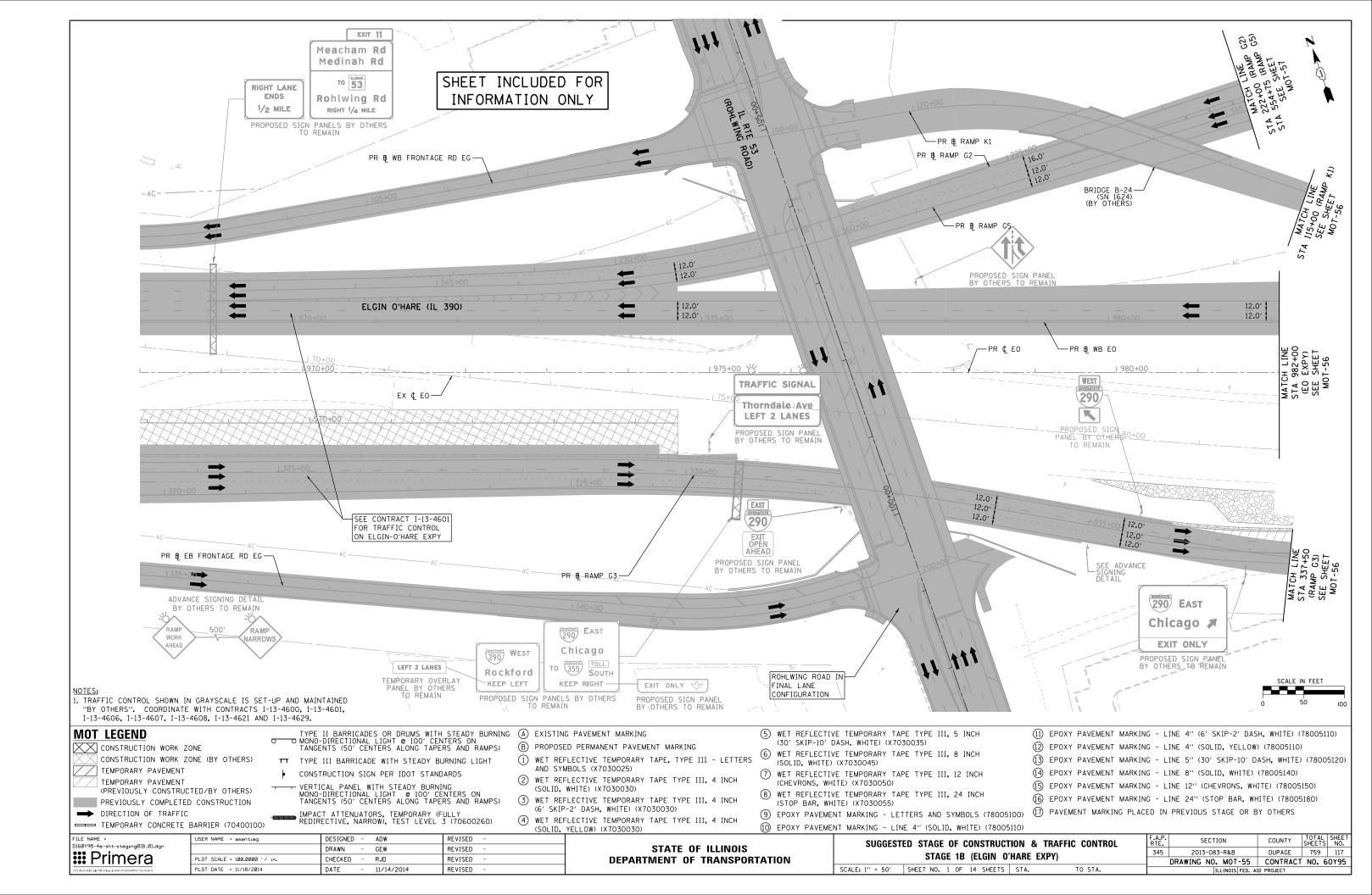


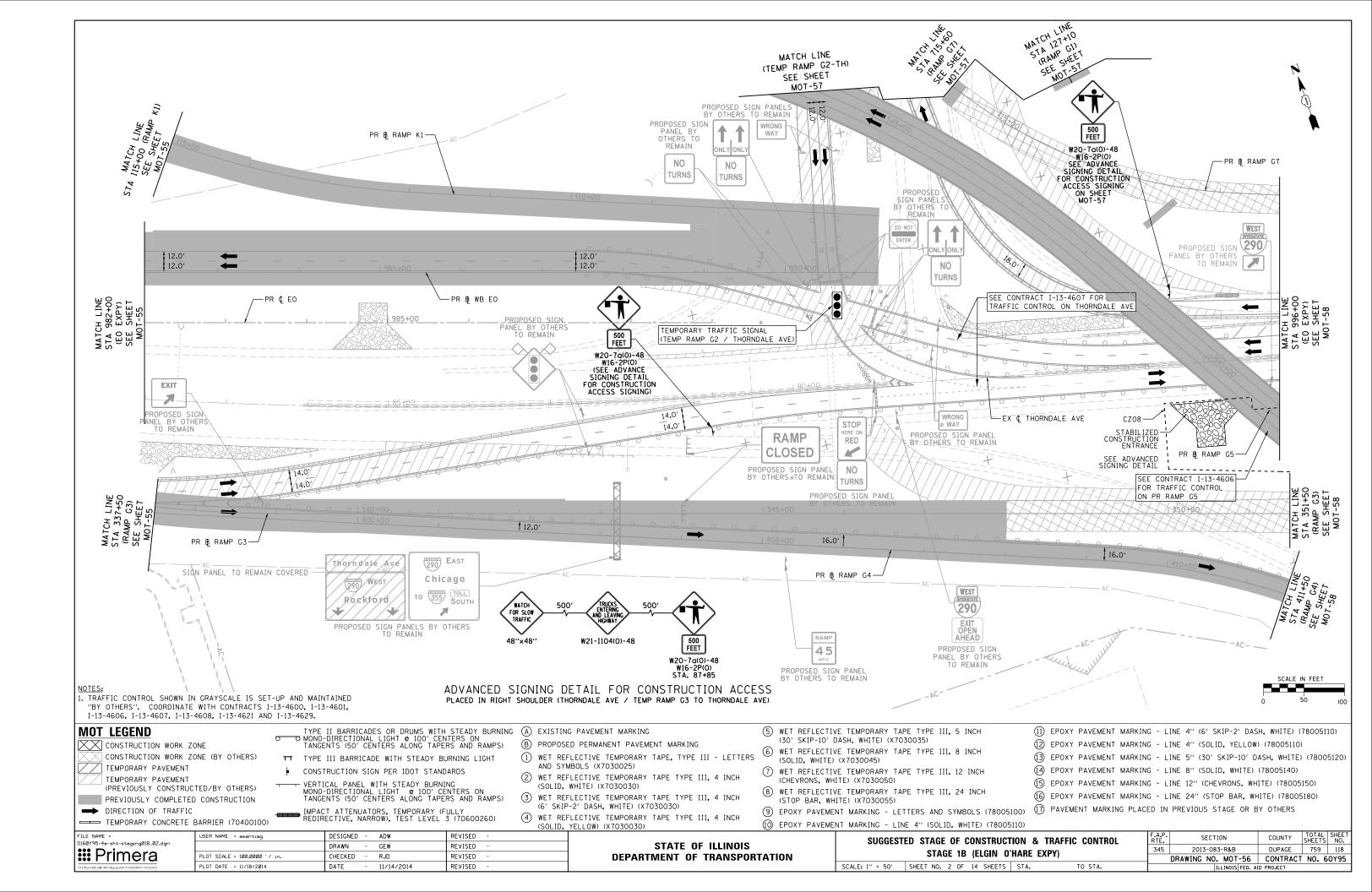


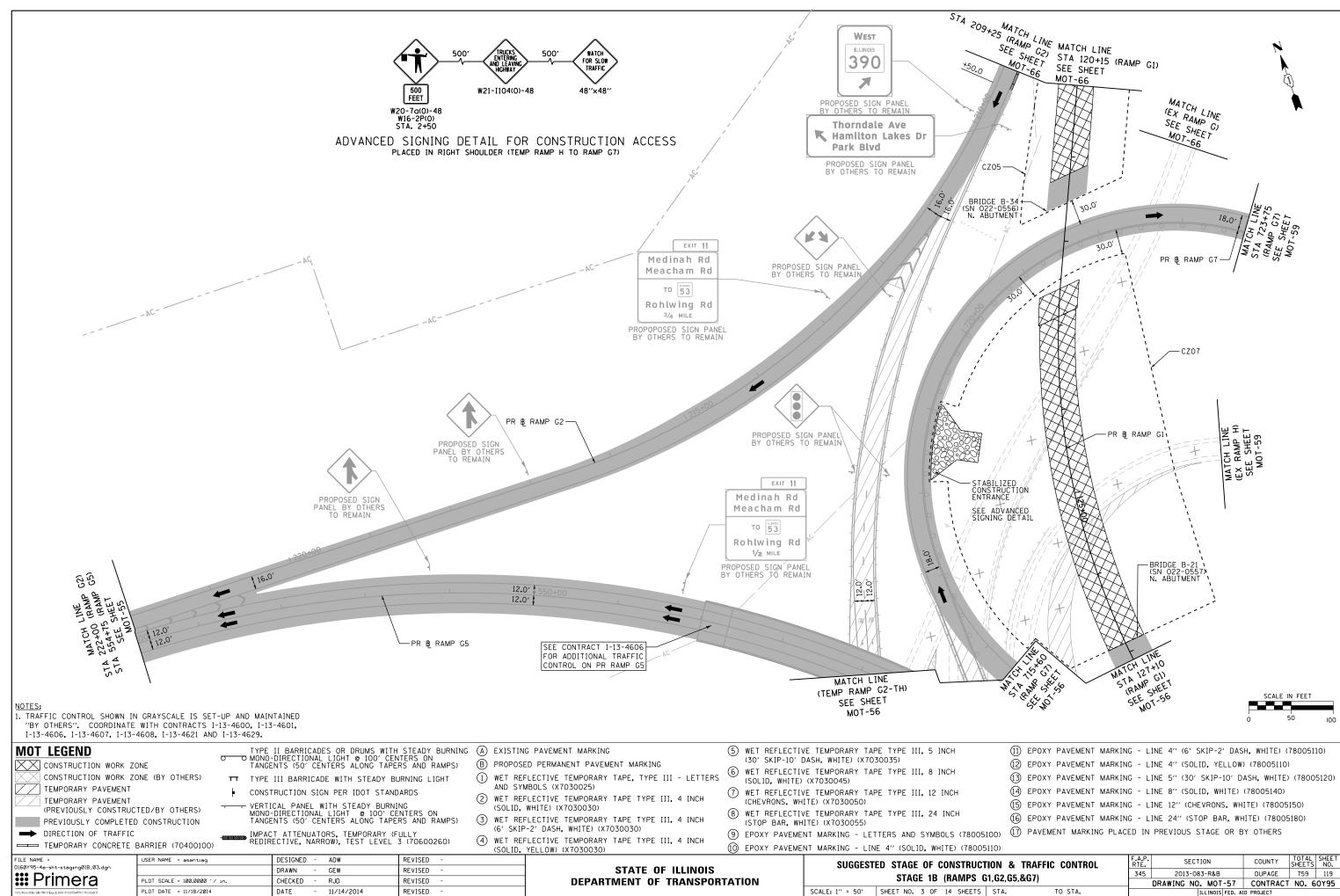




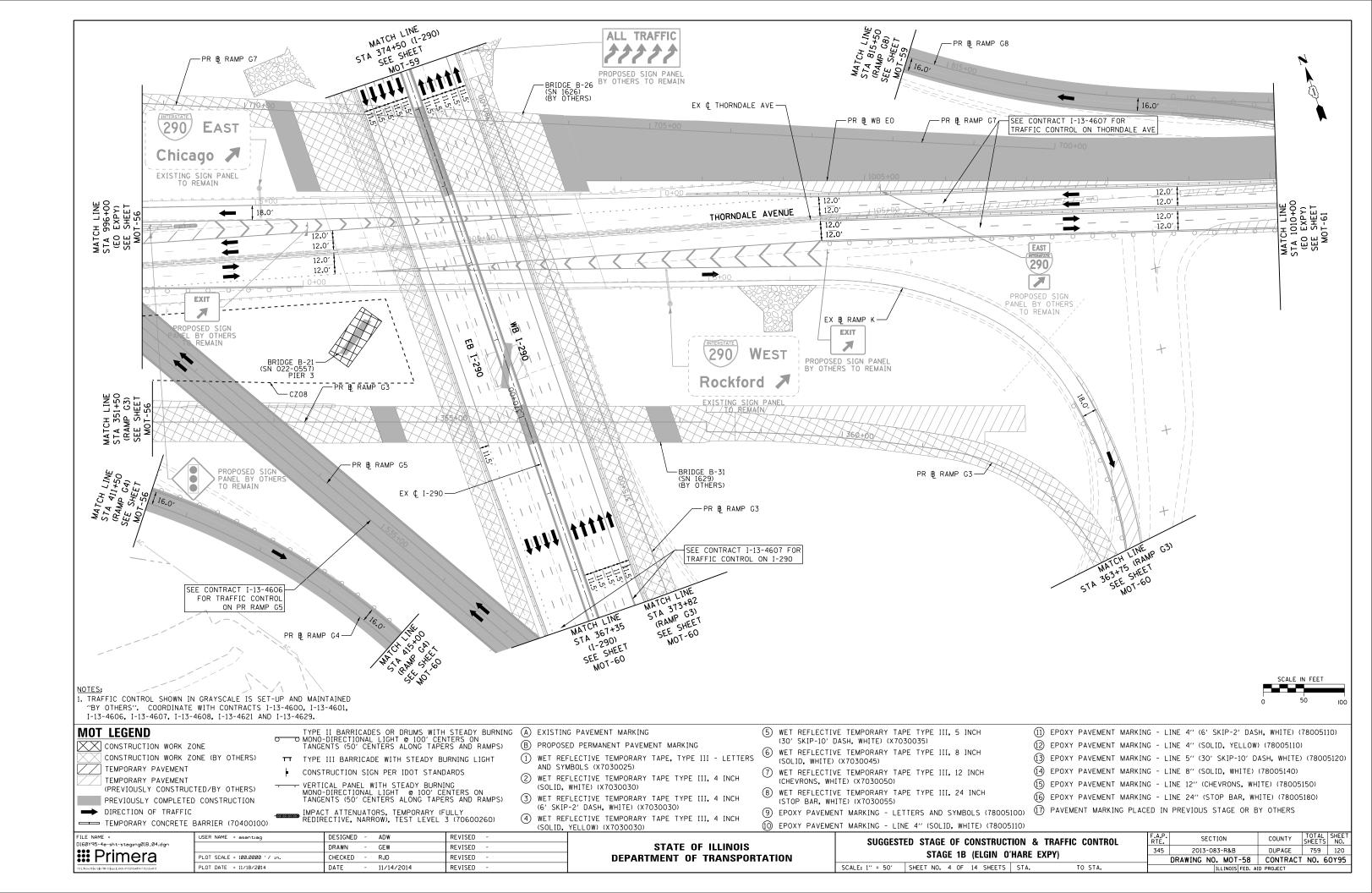


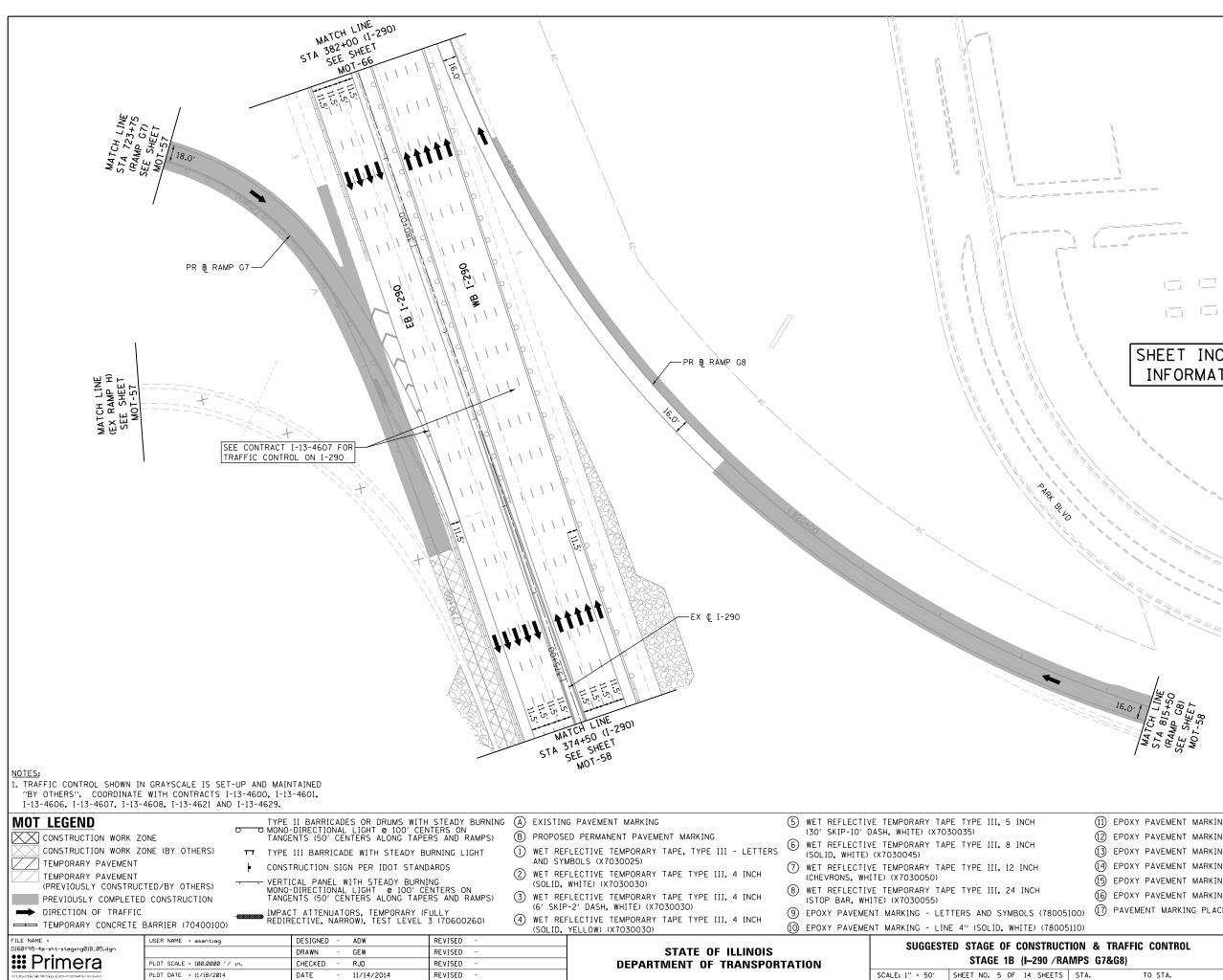






G1,G2,G5,&G7)		345	2013-08	33-R&B		DUPAGE	759)	
	1,02,05,007)			DRAWING NO	. мот	-57	CONTRACT	NO.	6
TS	STA.	TO STA.			ILLINOIS	FED. AI	D PROJECT		





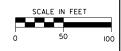
PLOT DATE = 11/18/2014

DATE

11/14/2014

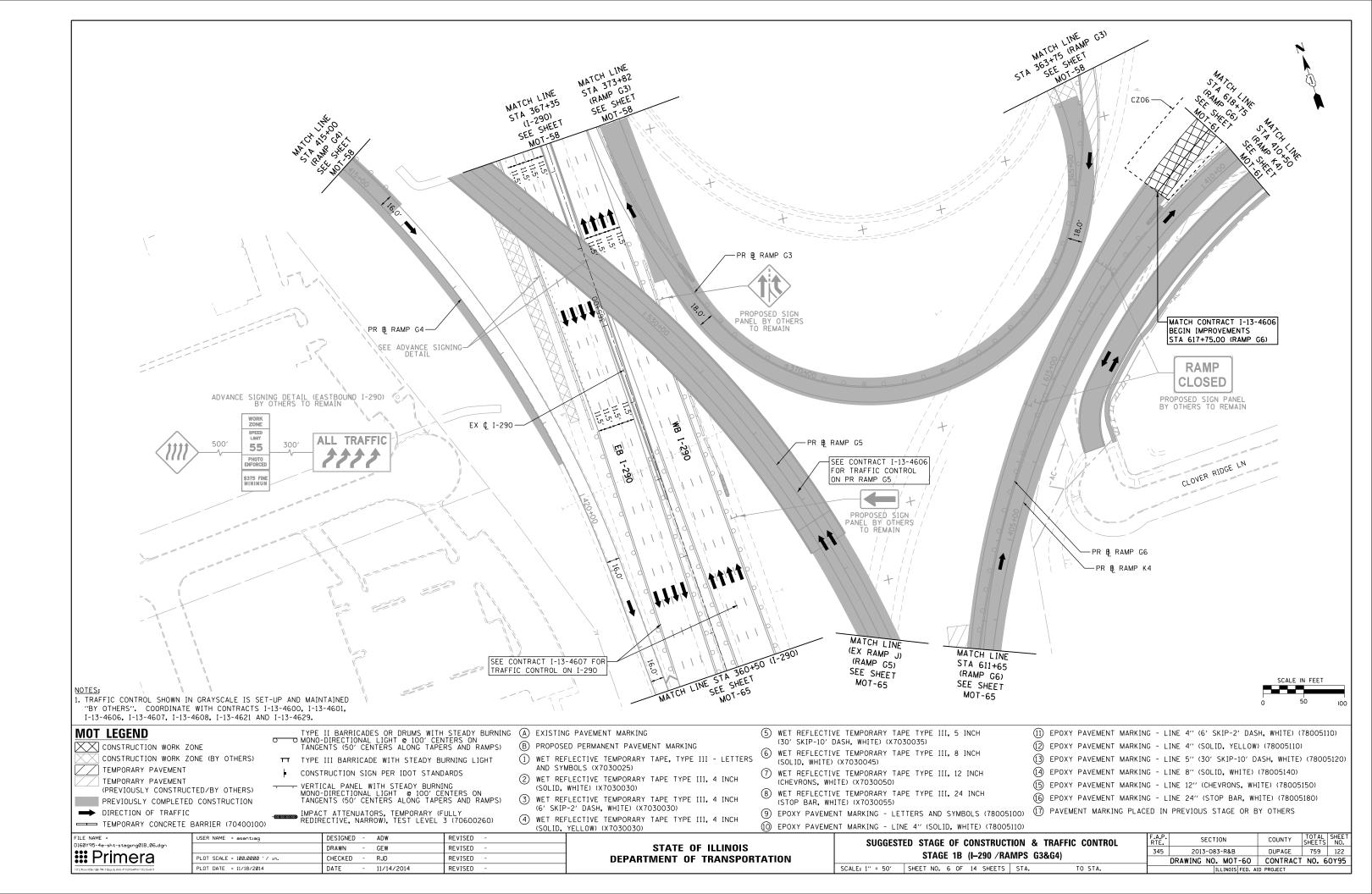
REVISED

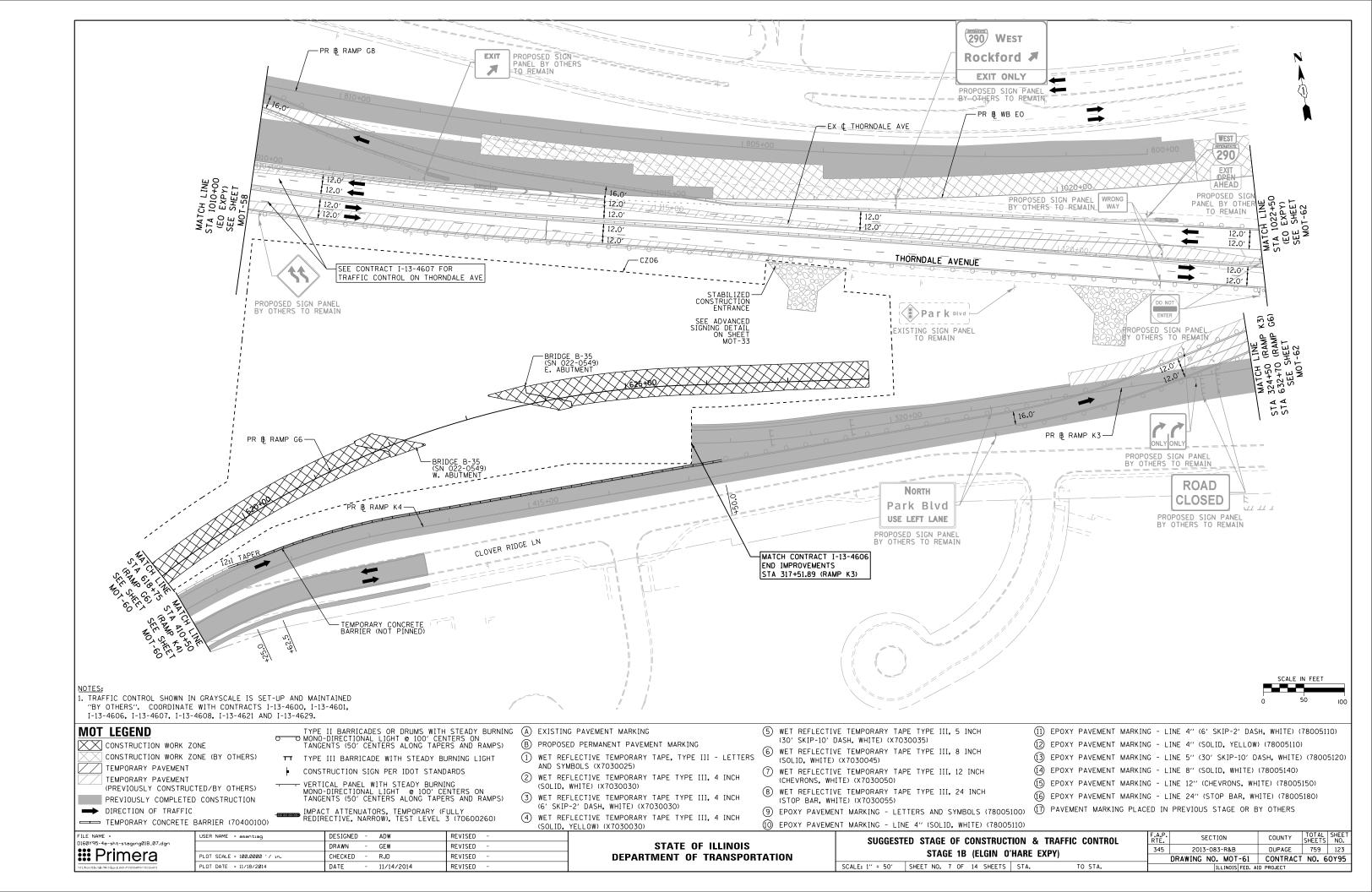


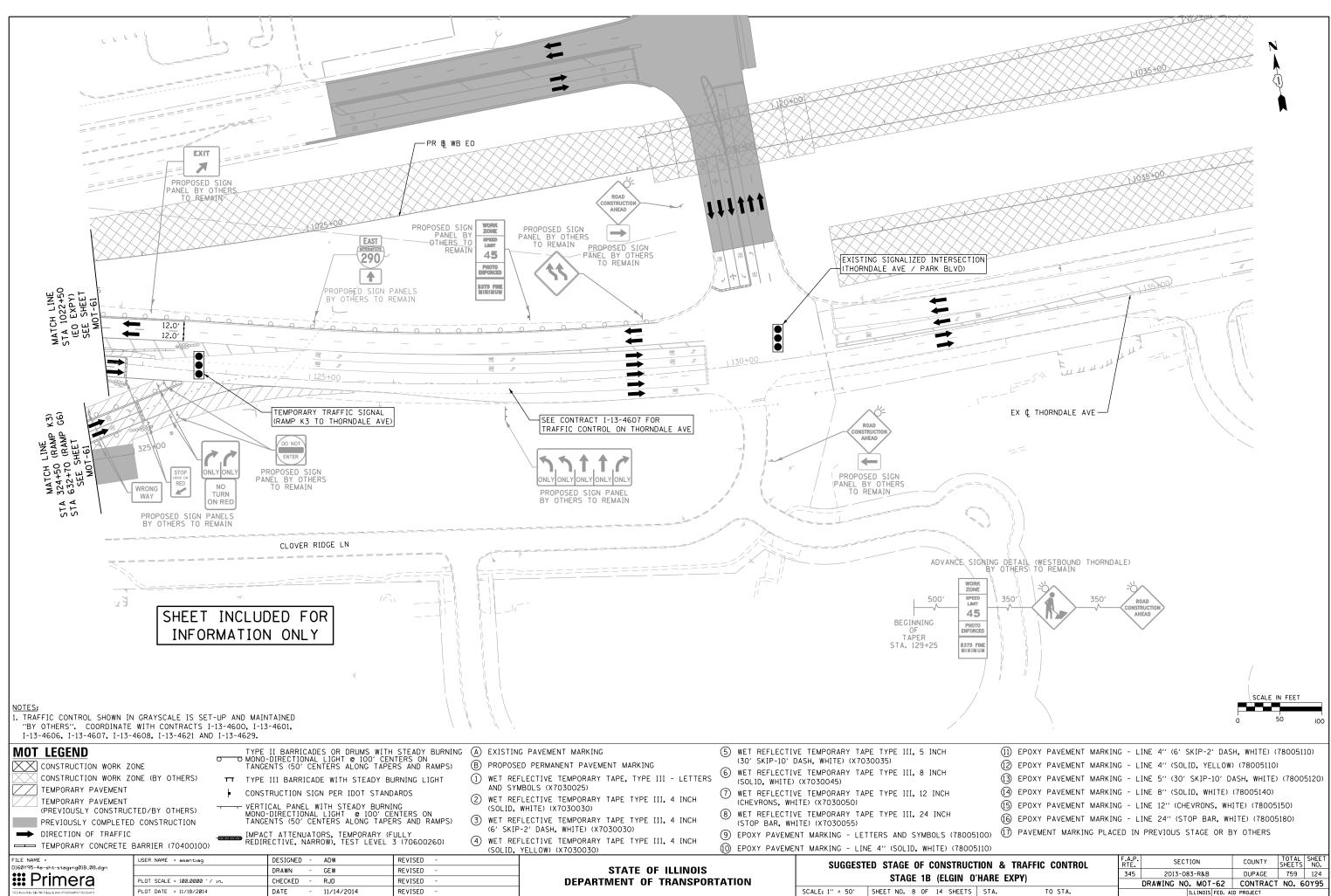


	(11)	EPOXY PAVEMENT MARKING - LINE 4" (6' SKIP-2' DASH, WHITE) (78005110)
		EPOXY PAVEMENT MARKING - LINE 4" (SOLID, YELLOW) (78005110)
	(13)	EPOXY PAVEMENT MARKING - LINE 5" (30' SKIP-10' DASH, WHITE) (78005120)
	(14)	EPOXY PAVEMENT MARKING - LINE 8" (SOLID, WHITE) (78005140)
	(15)	EPOXY PAVEMENT MARKING - LINE 12" (CHEVRONS, WHITE) (78005150)
	(16)	EPOXY PAVEMENT MARKING - LINE 24" (STOP BAR, WHITE) (78005180)
100)	17	PAVEMENT MARKING PLACED IN PREVIOUS STAGE OR BY OTHERS
5110)		

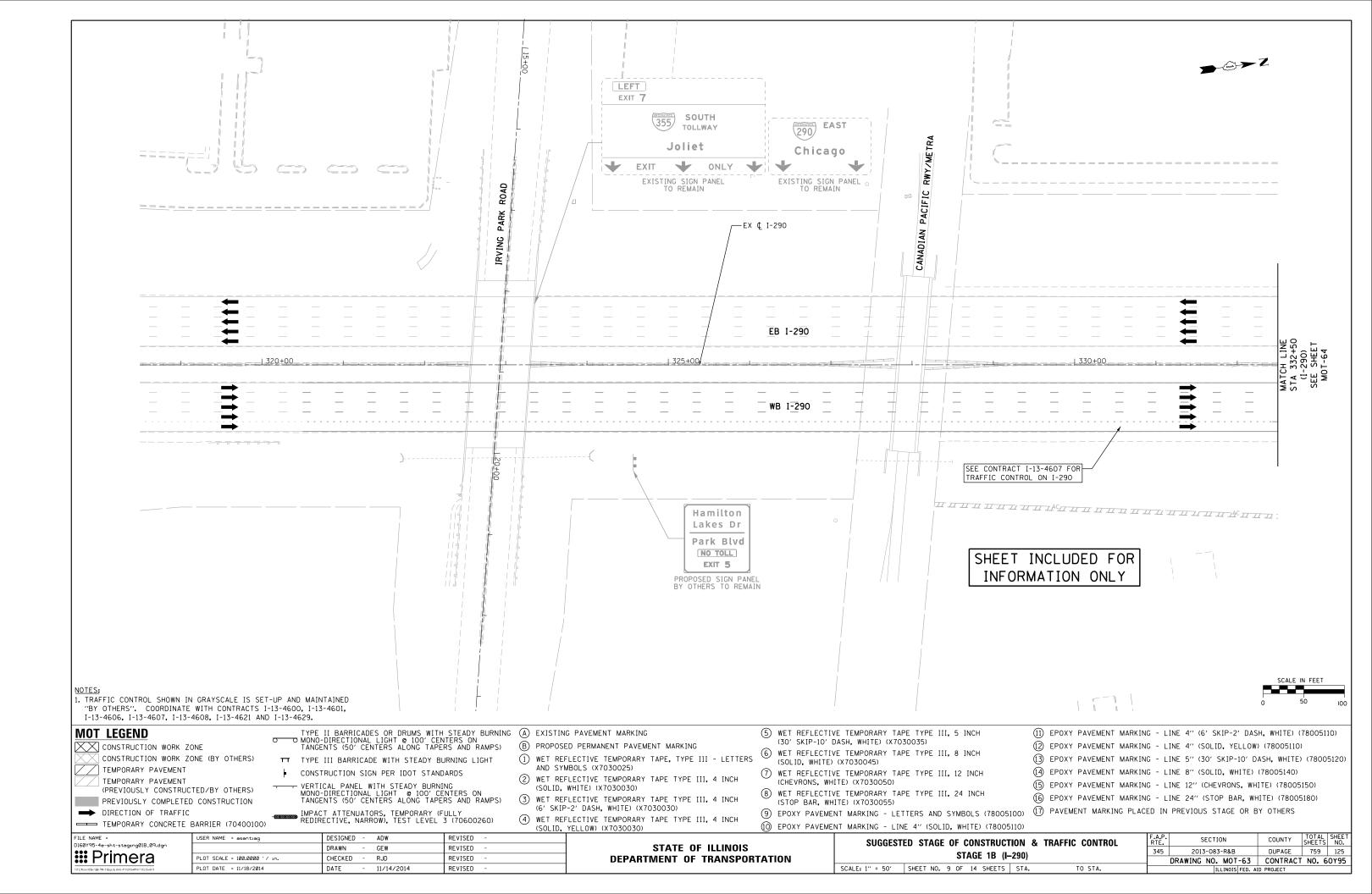
СТ	ION 8	& TRAFFIC CONTROL	F.A.P. RTE.	SECTION	COUNTY	TOTAL SHEETS	SHEET NO.	
			345	2013-083-R&B	DUPAGE	759	121	
	AMPS G7&G8)			DRAWING NO. MOT-59	CONTRACT	NO. 6	0Y95	
5	STA.	TO STA.	ILLINOIS FED. AID PROJECT					

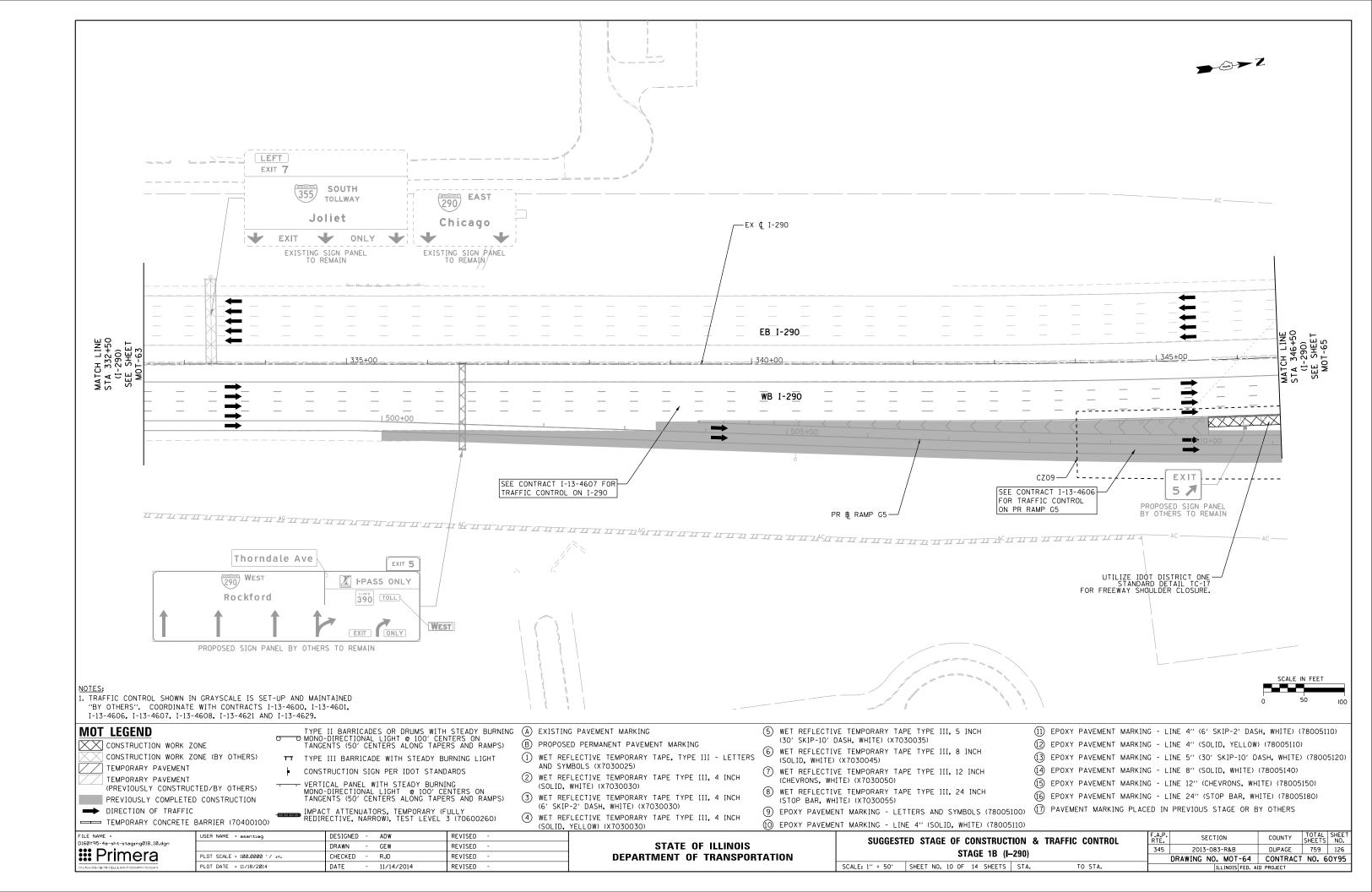


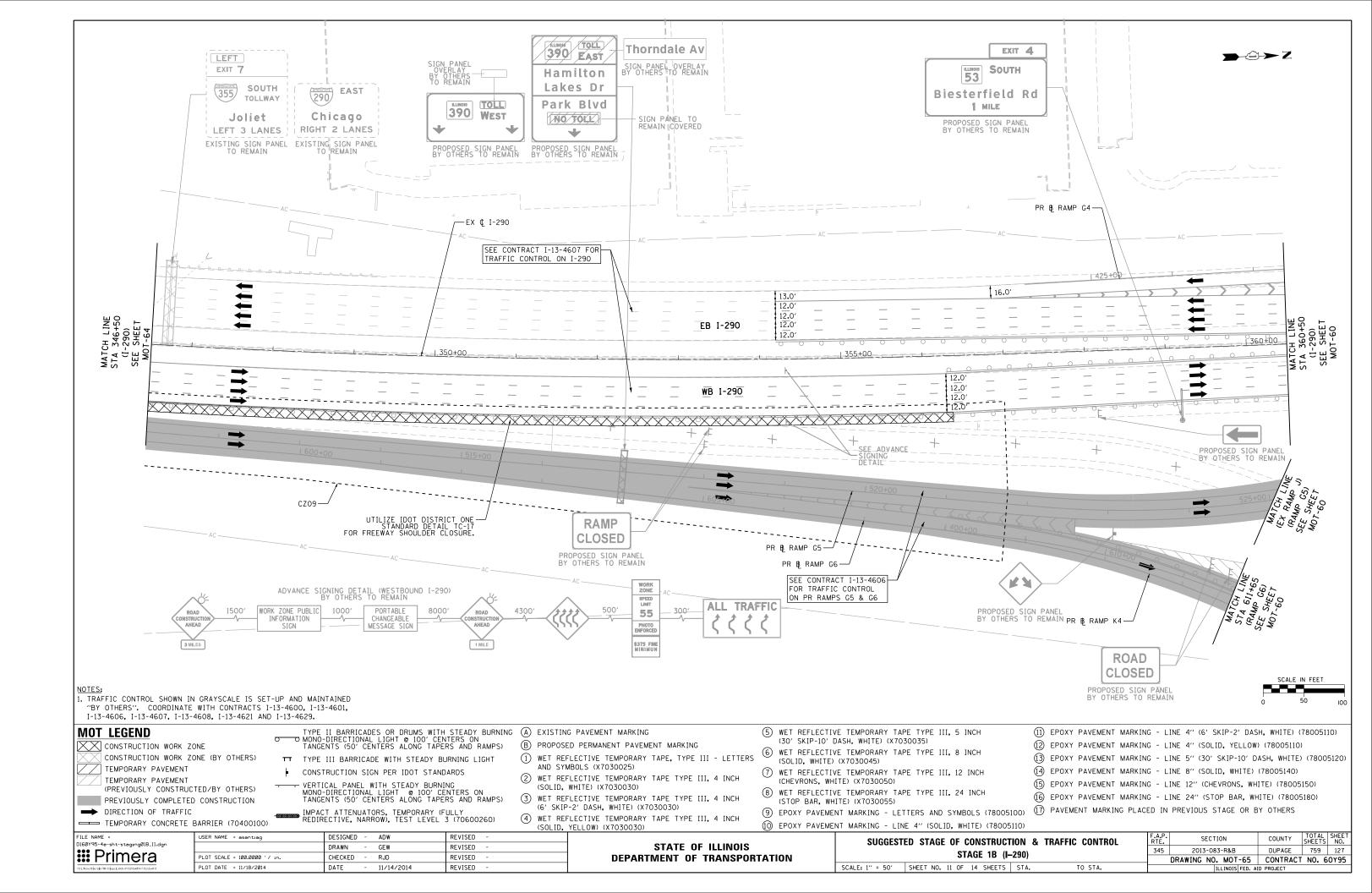


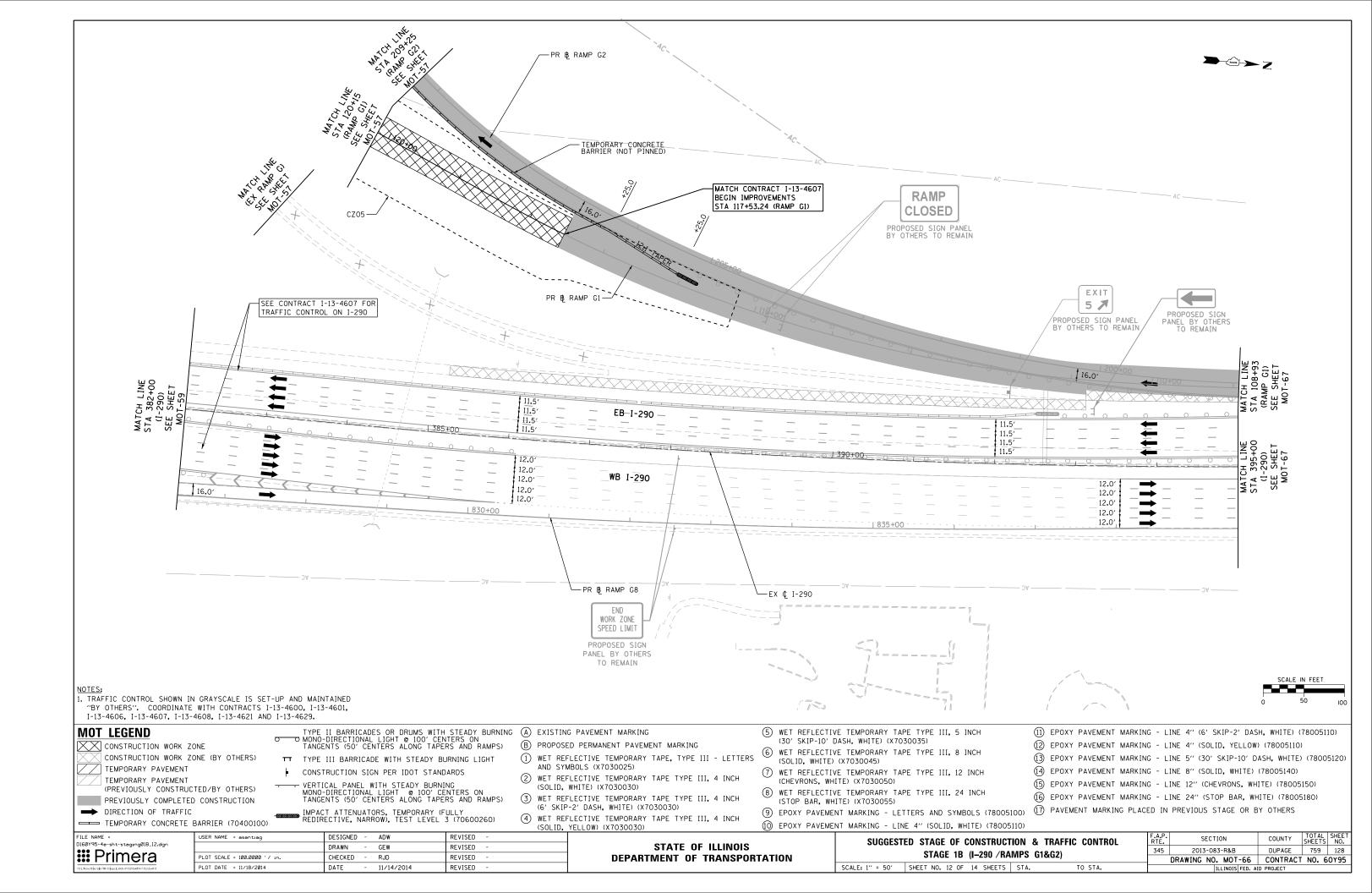


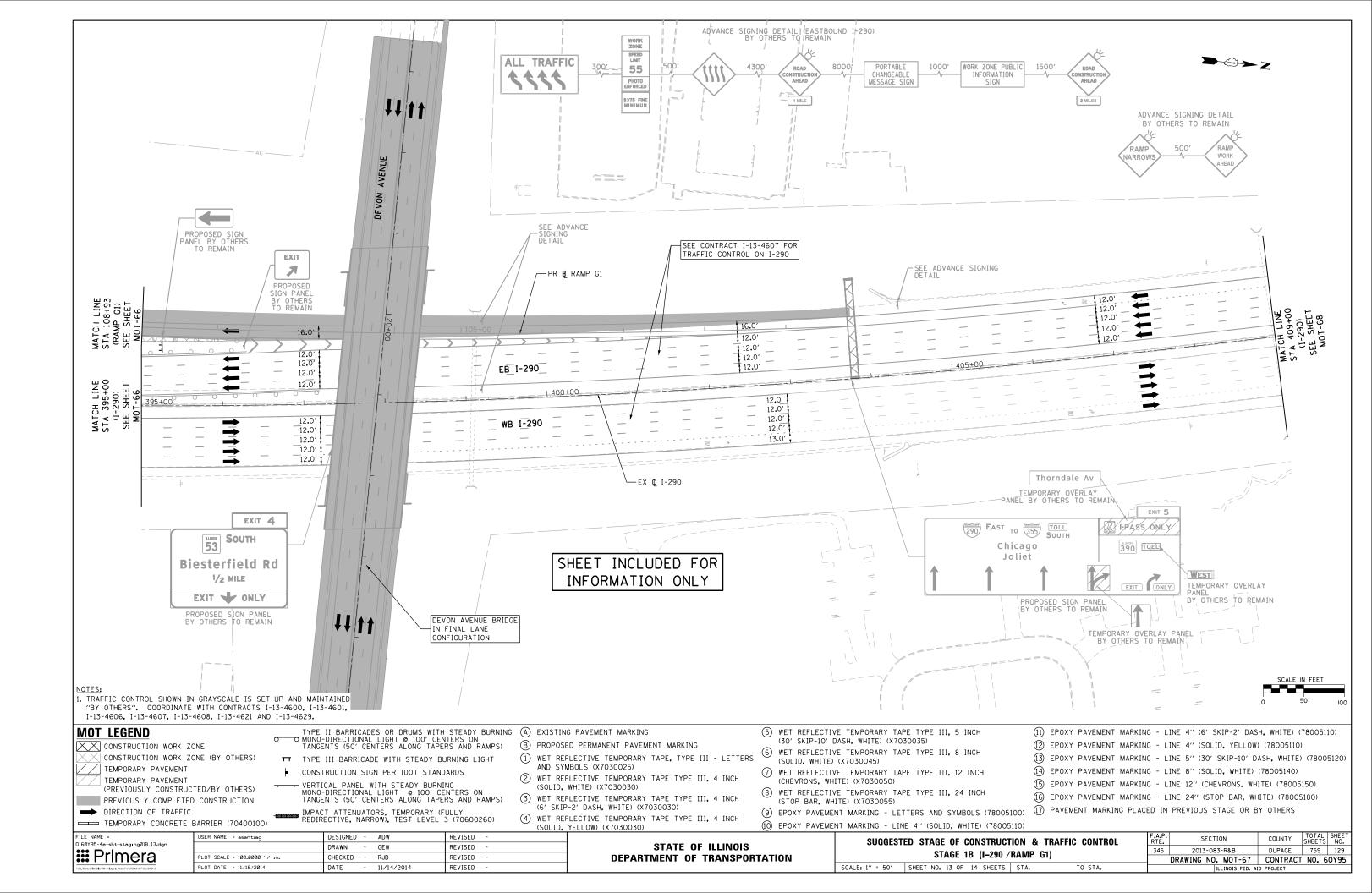
TION & TRAFFIC CONTROL		SECTION	COUNTY	TOTAL SHEETS	SHEET NO.	
HARE EXPY)	345	2013-083-R&B	DUPAGE	759	124	
HANE EAFT)	_	DRAWING NO. MOT-62	CONTRACT	NO. 6	0Y95	
STA. TO STA.	ILLINOIS FED. AID PROJECT					

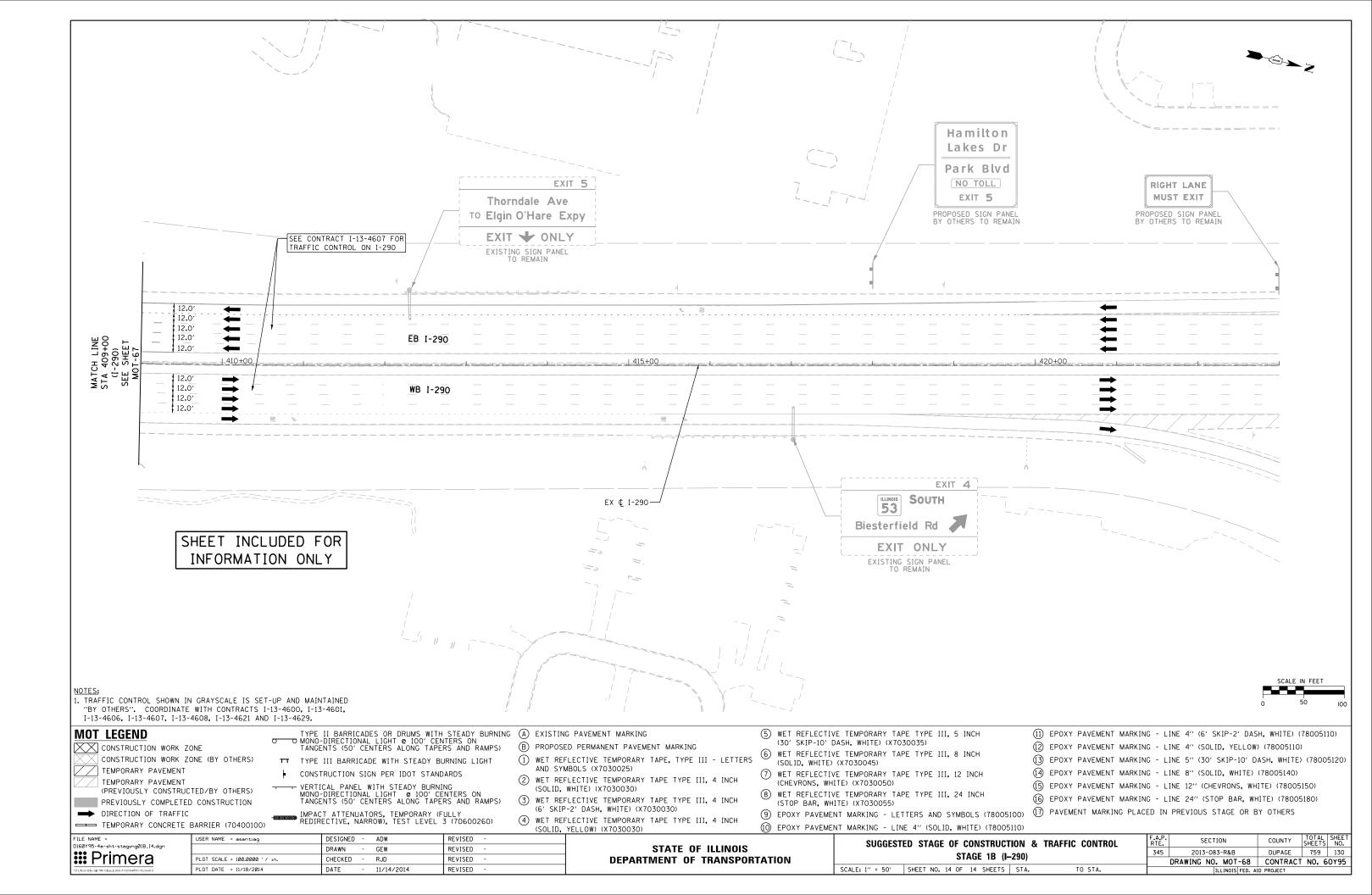


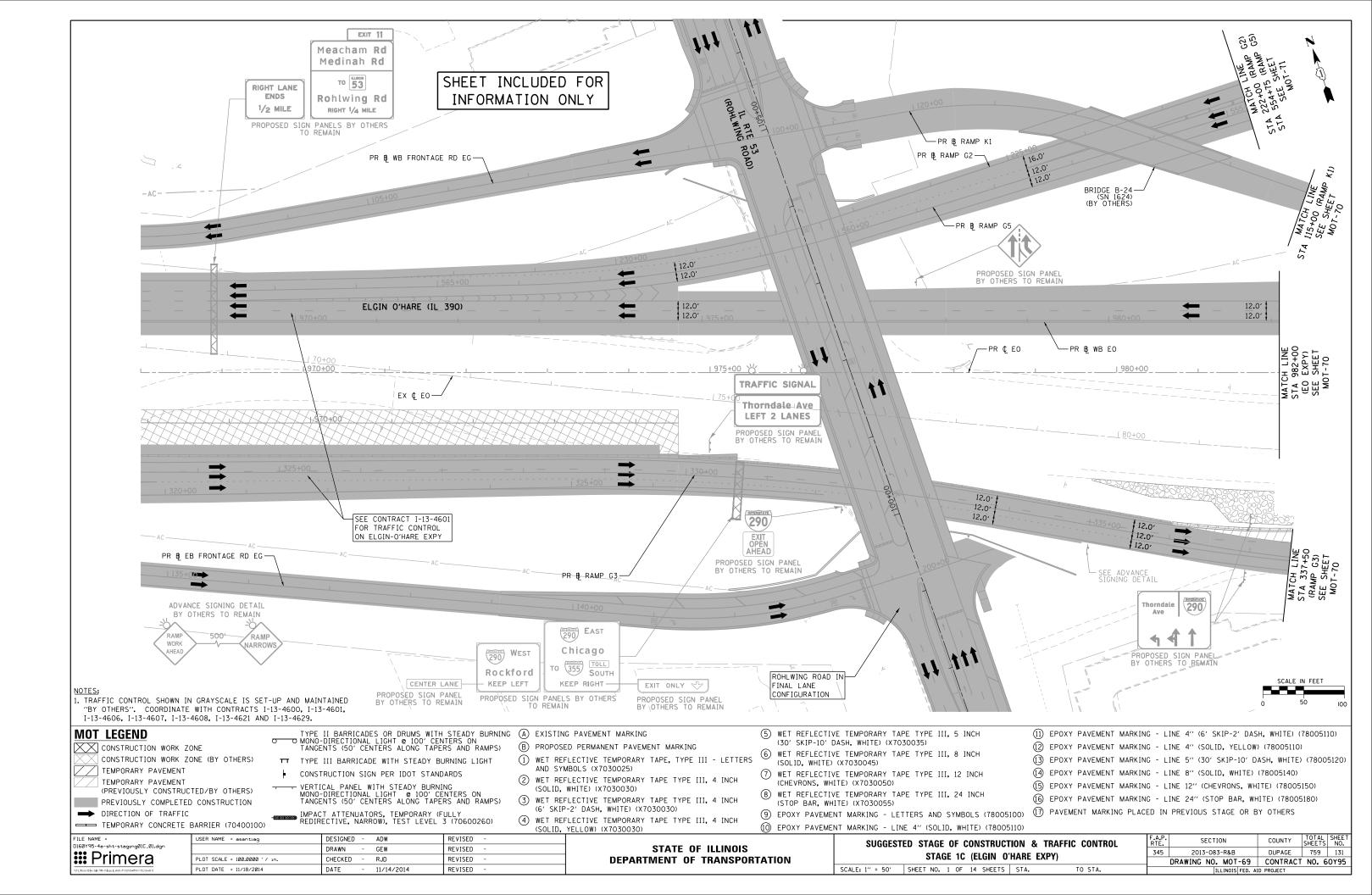


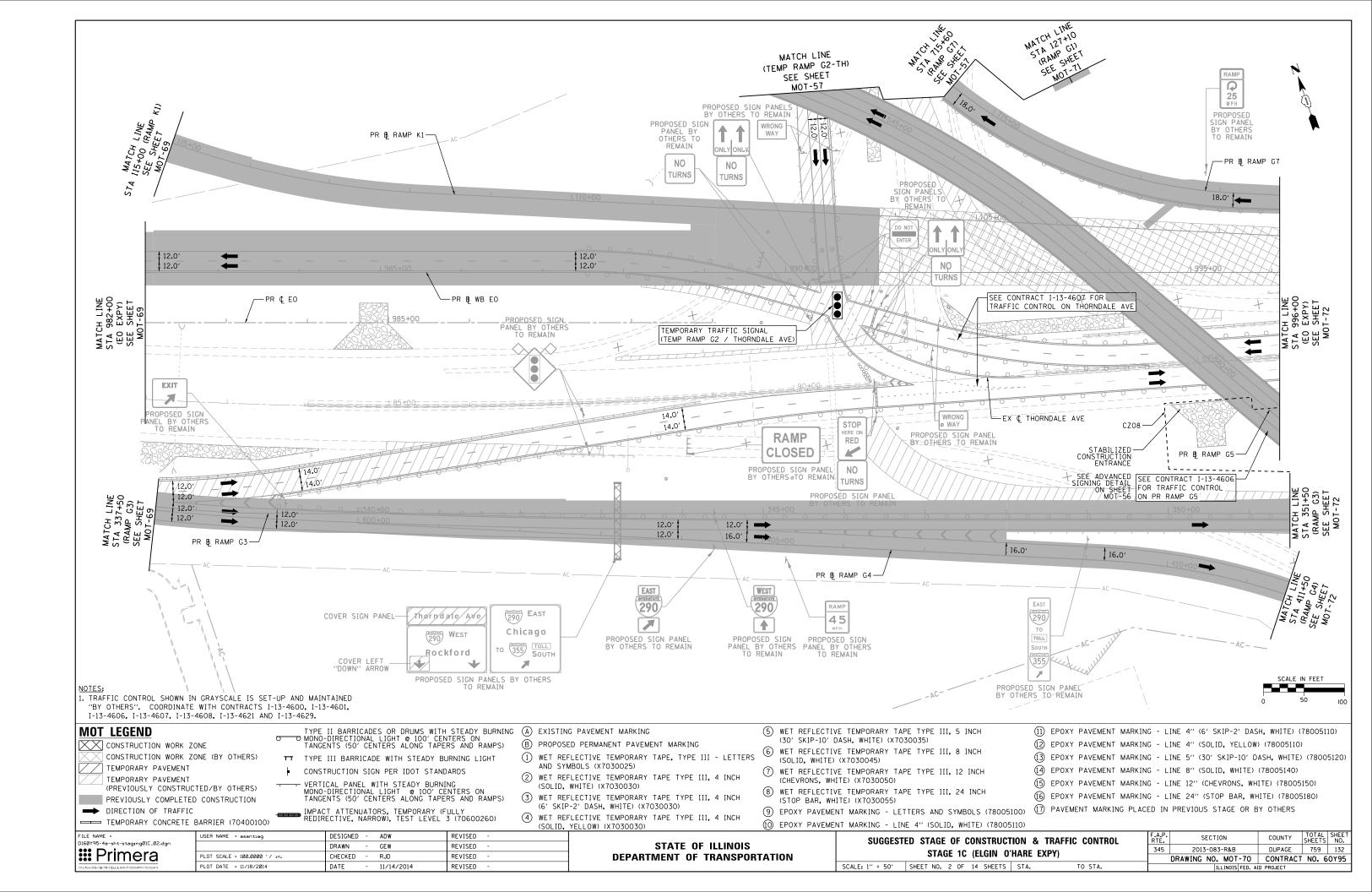


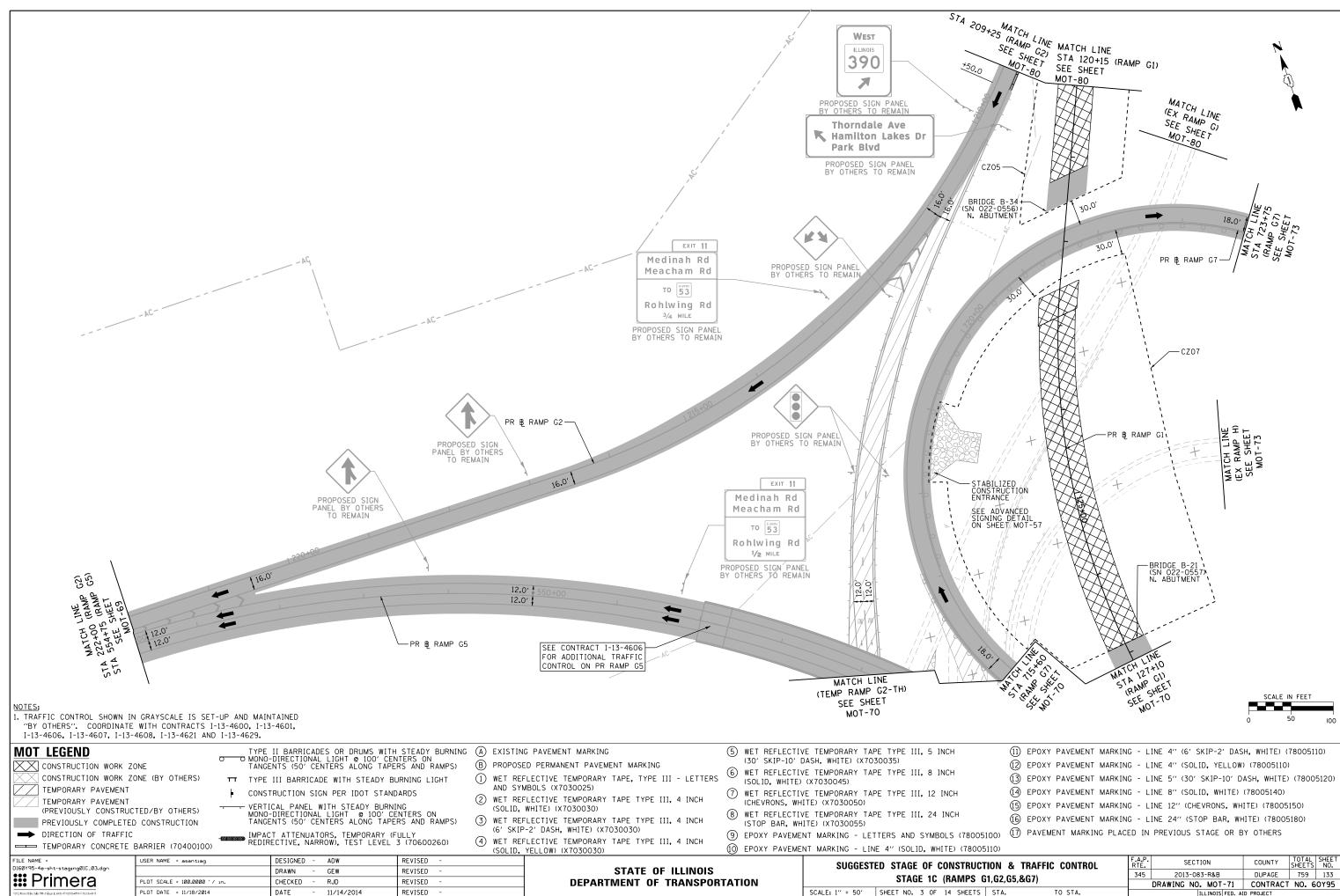


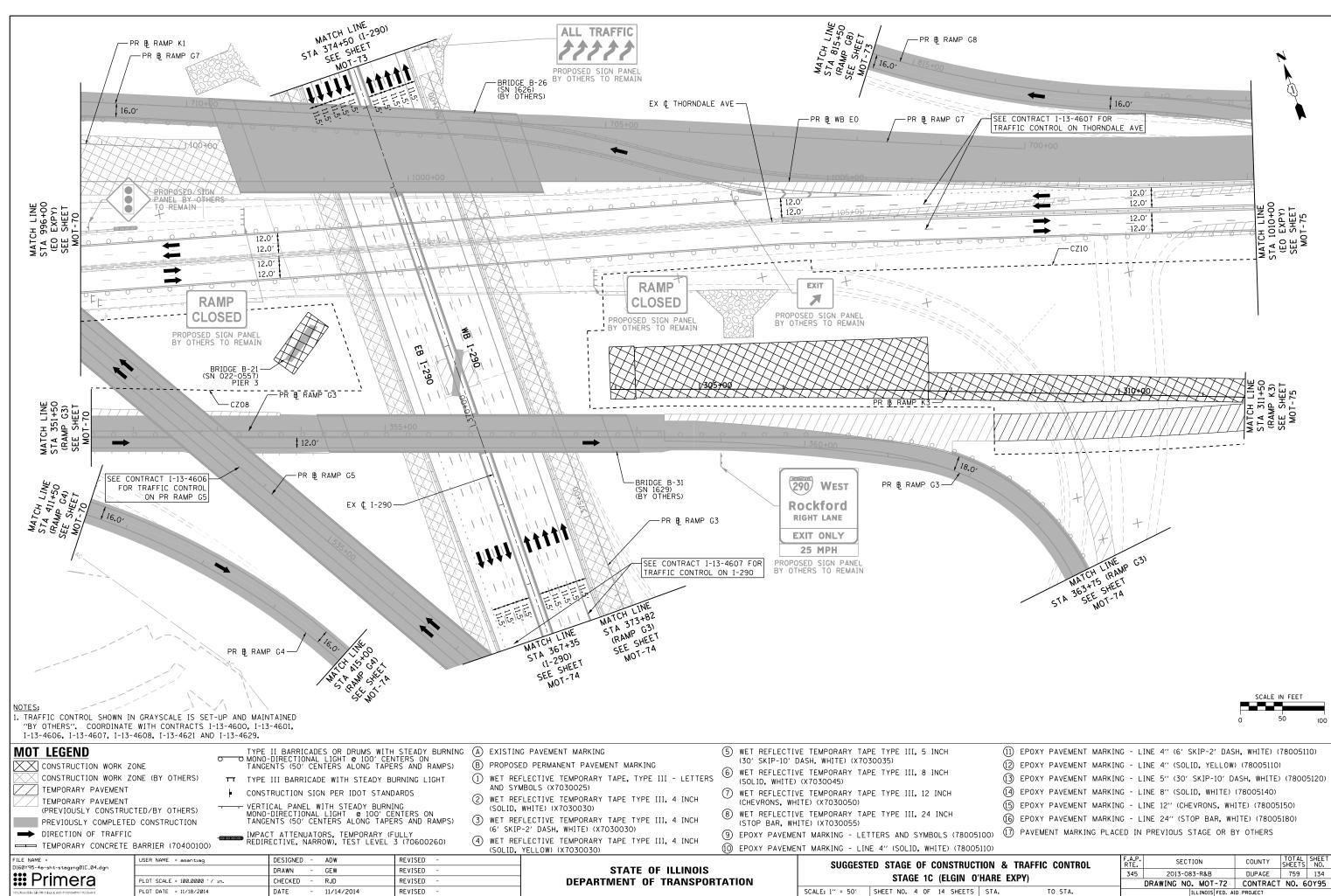




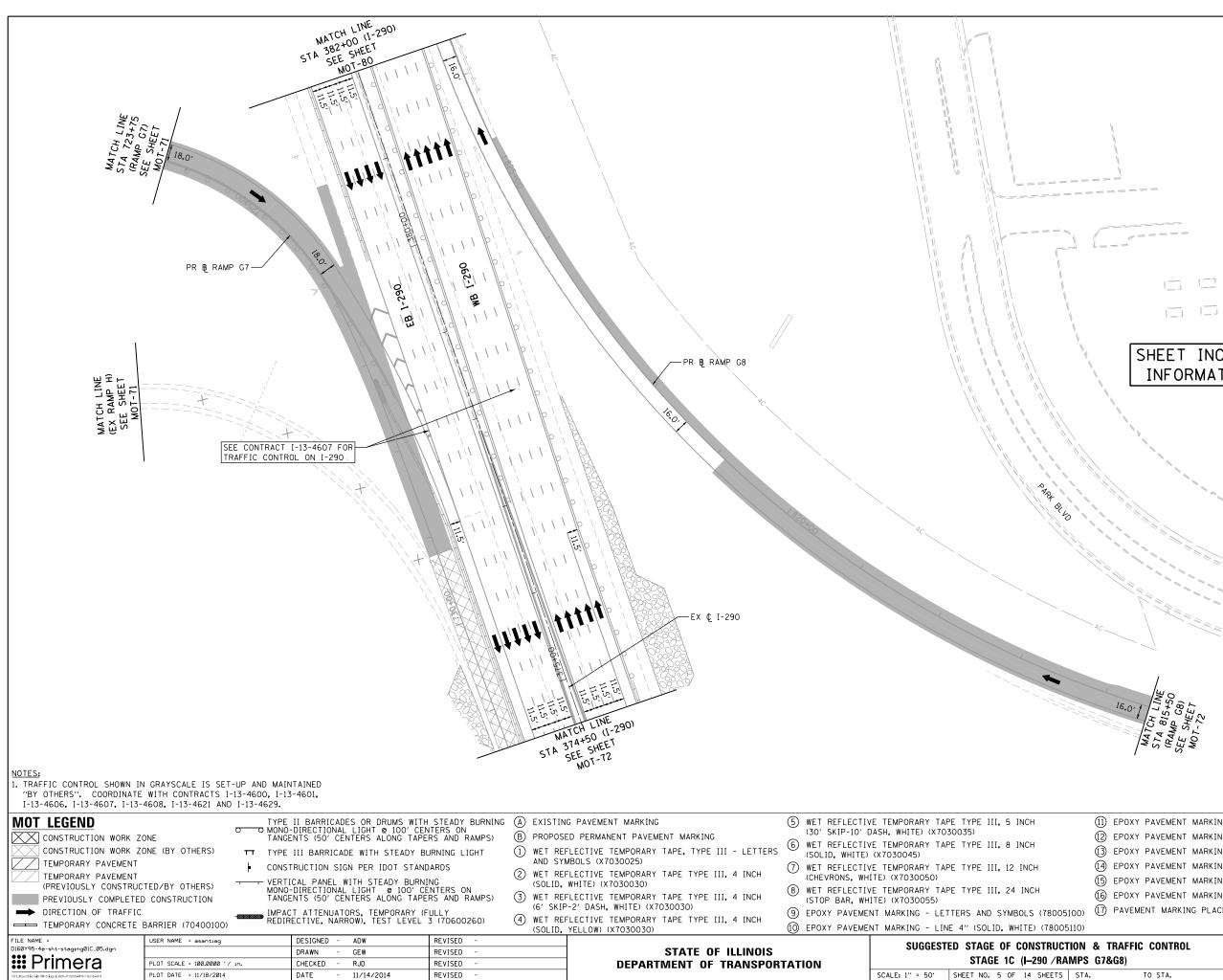








L	ΙΟΝ & ΙΚΑΓΓΙ	L LUNIKUL	RIE.				SHEETS	NU.
(HARE EXPY)		345	2013-083-R&B		DUPAGE	759	134	
			DRAWING NO. MOT	-72	CONTRACT	NO. (50Y95	
	STA.	TO STA.		ILLINOIS	FED. AI	D PROJECT		



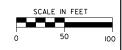
PLOT DATE = 11/18/2014

DATE

11/14/2014

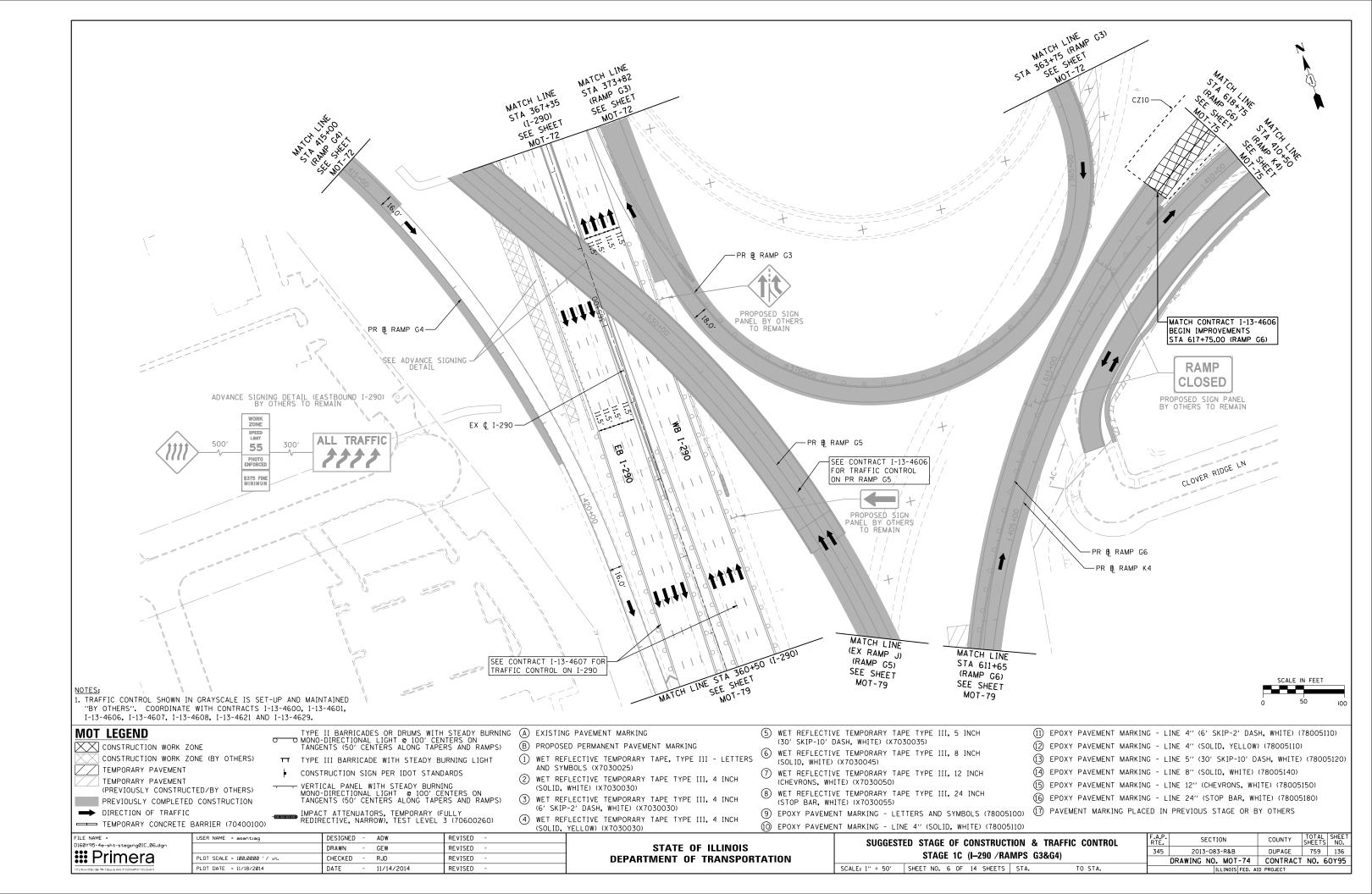
REVISED

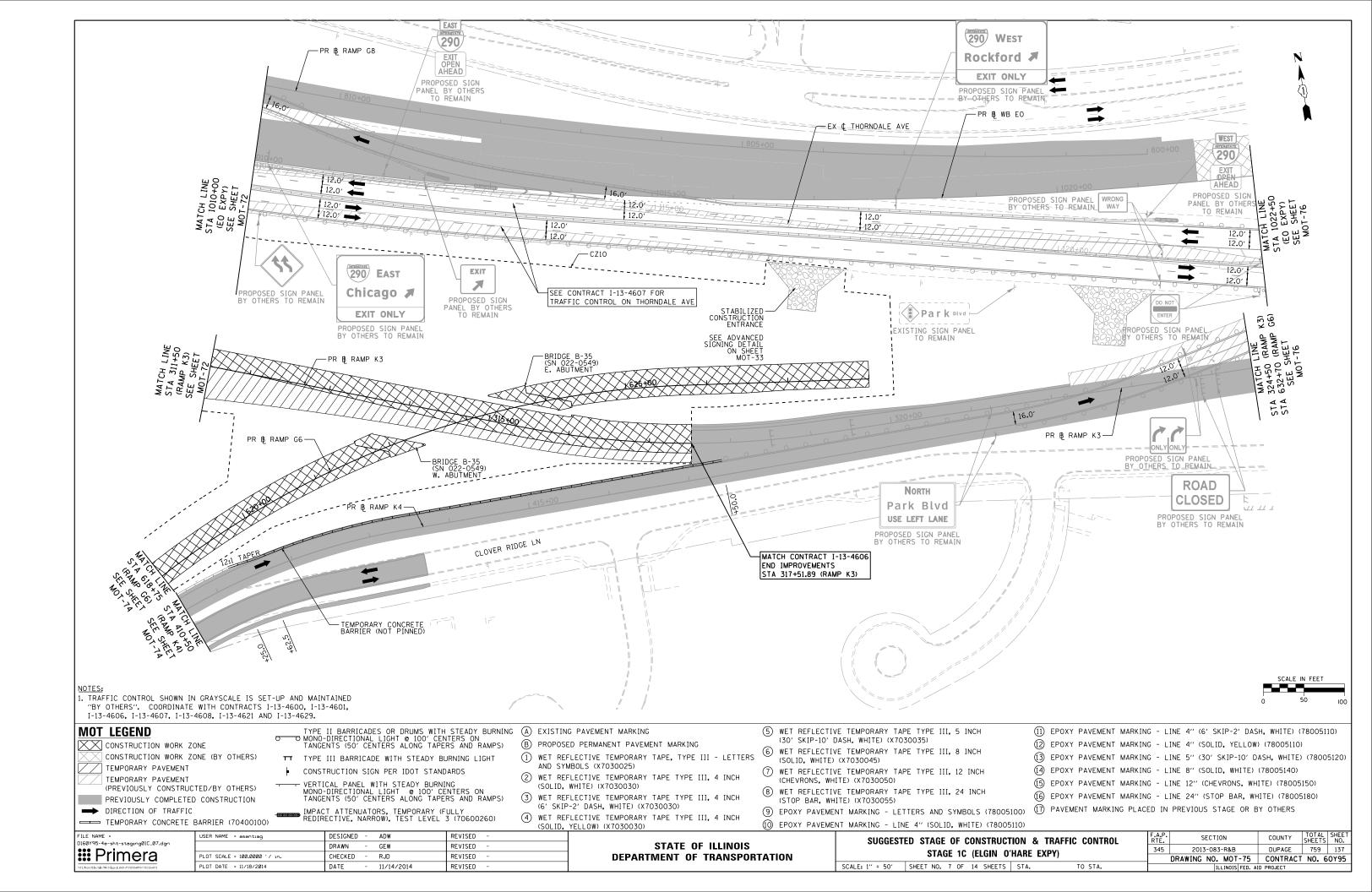


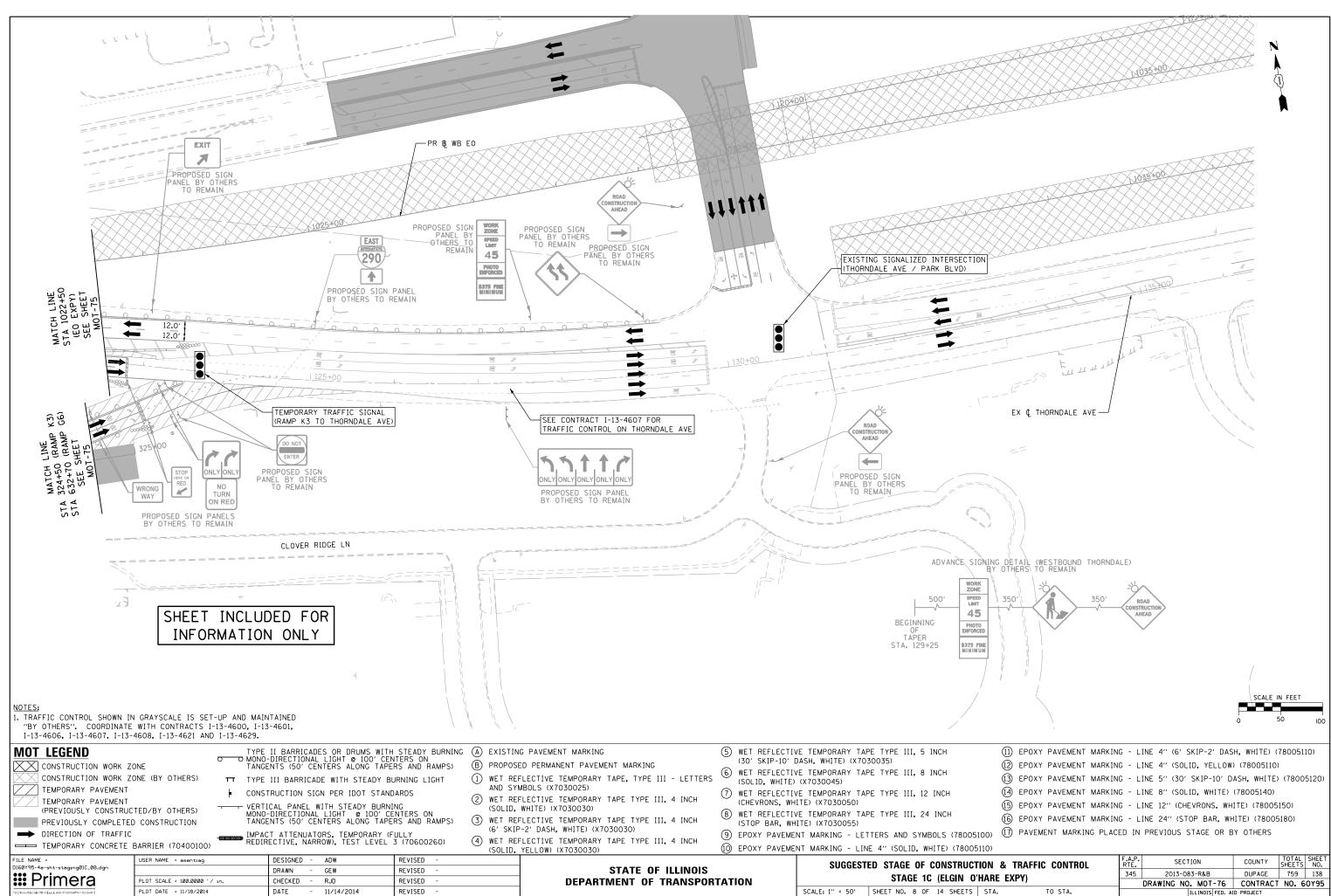


	(11)	POXY PAVEMENT MARKING - LINE 4" (6' SKIP-2' DASH, WHITE) (78005110)
	(12)	POXY PAVEMENT MARKING - LINE 4" (SOLID, YELLOW) (78005110)
	(13)	POXY PAVEMENT MARKING - LINE 5" (30' SKIP-10' DASH, WHITE) (78005120)
	(14)	POXY PAVEMENT MARKING - LINE 8" (SOLID, WHITE) (78005140)
	(15)	POXY PAVEMENT MARKING - LINE 12" (CHEVRONS, WHITE) (78005150)
	16	POXY PAVEMENT MARKING - LINE 24" (STOP BAR, WHITE) (78005180)
100)	(17)	PAVEMENT MARKING PLACED IN PREVIOUS STAGE OR BY OTHERS
5110)		

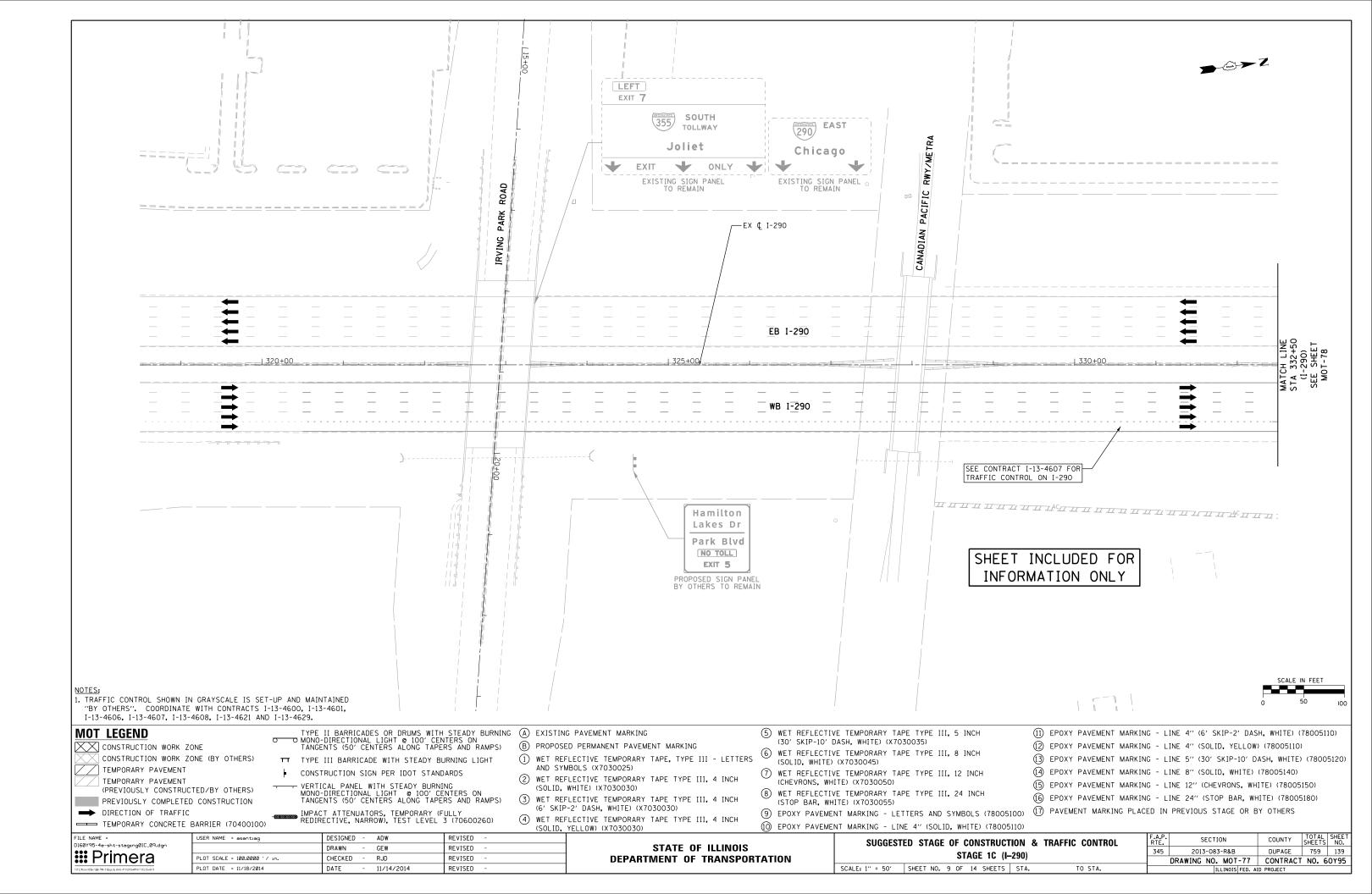
CTION & TRAFFIC CONTROL				SECTION	COUNTY	TOTAL SHEETS	SHEET NO.	
AMPS G7&G8)			345	2013-083-R&B	DUPAGE	759	135	
A	AIVIPS G/QG8)			DRAWING NO. MOT-73 CONTRACT NO. 60Y95				
;	STA.	TO STA.	ILLINOIS FED. AID PROJECT					

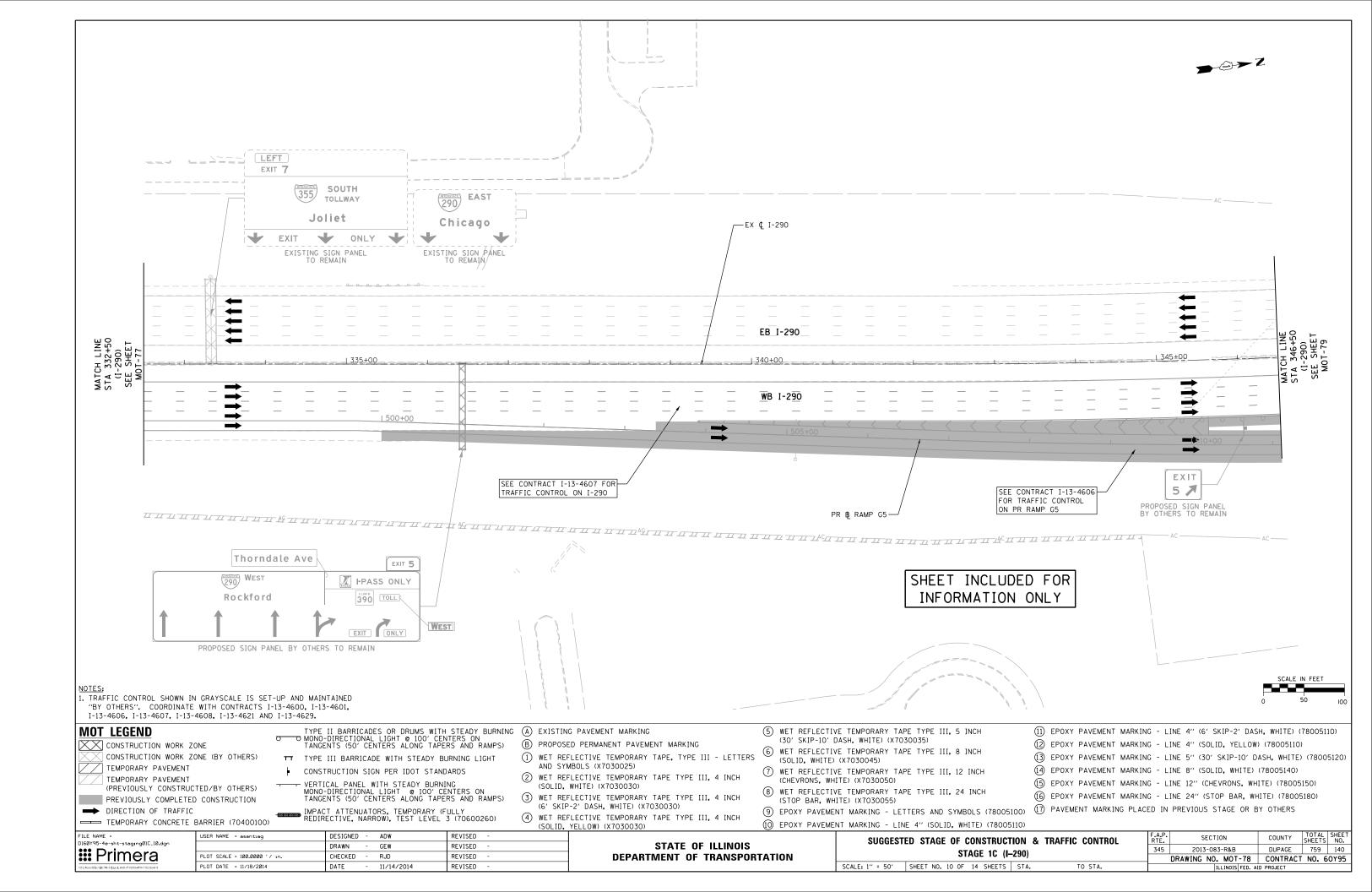


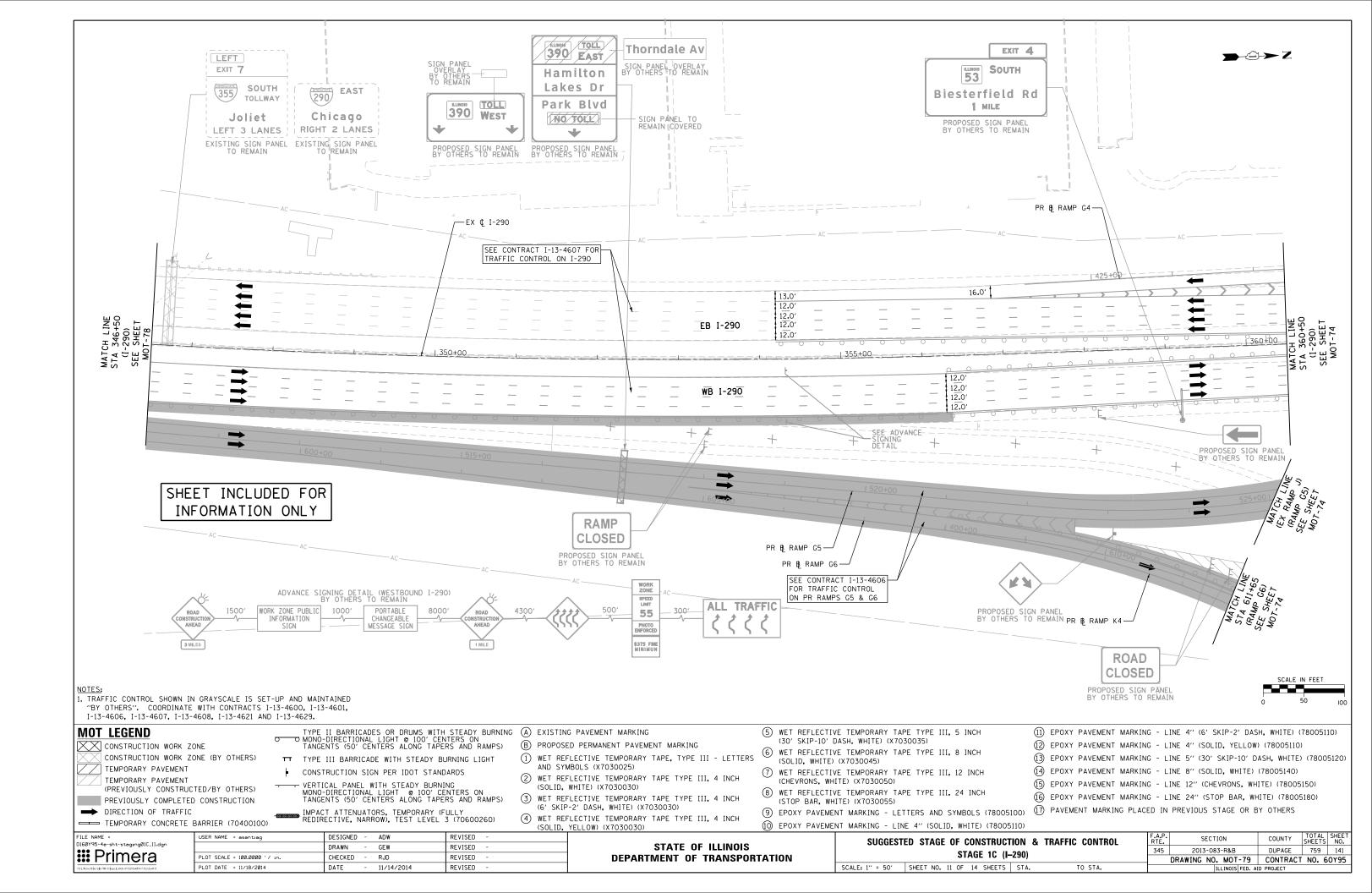


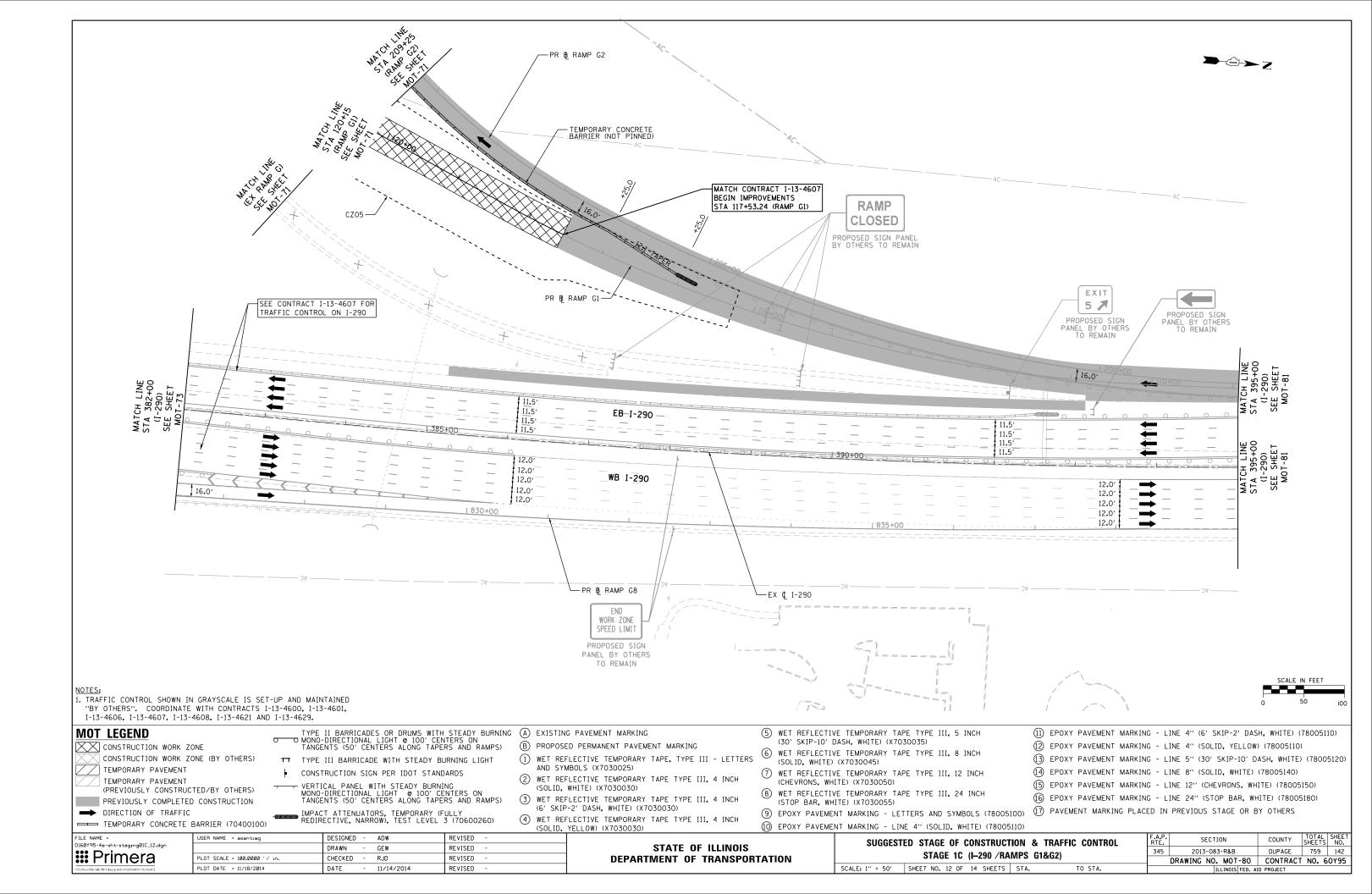


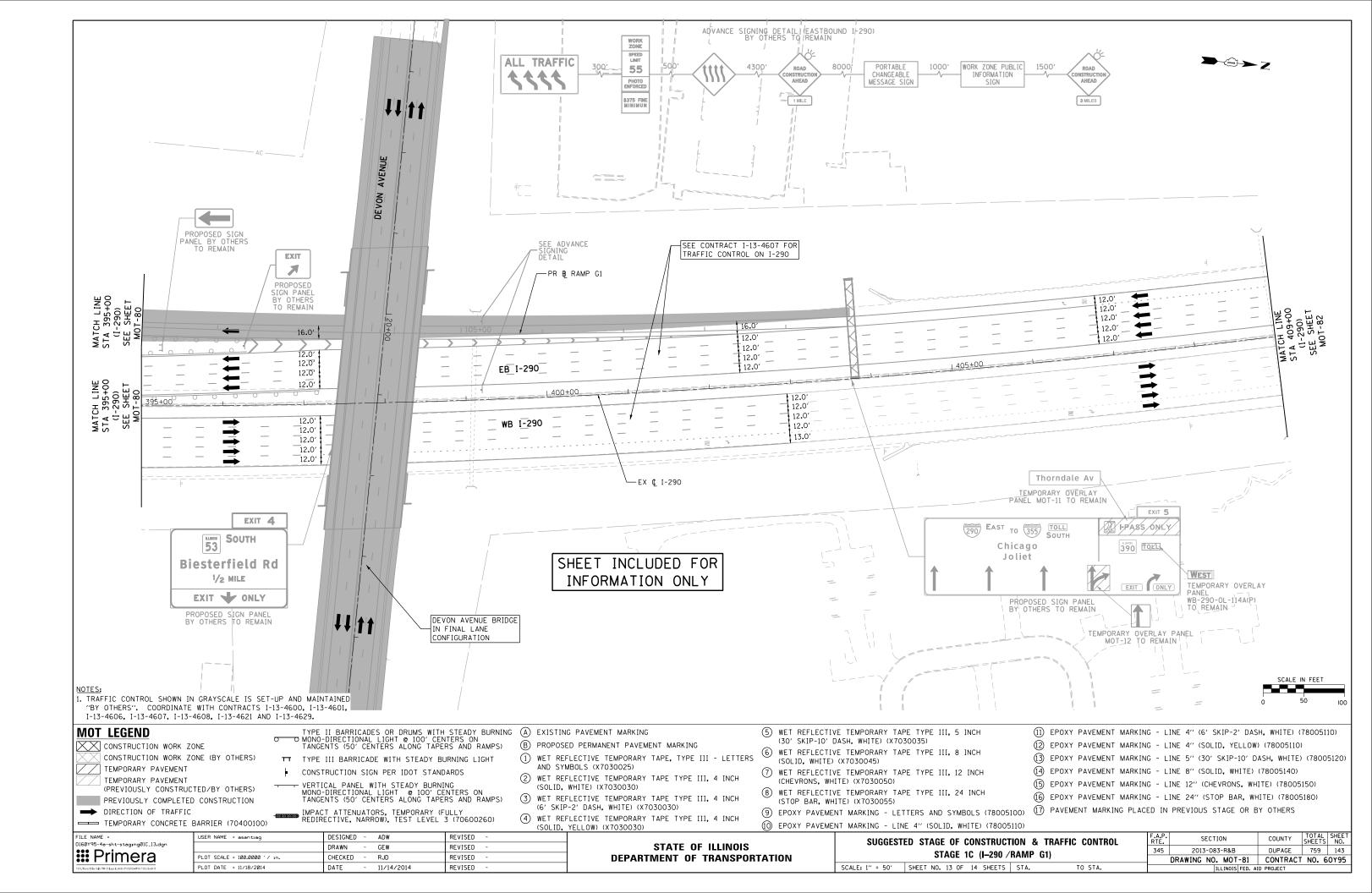
TION & TRAFFIC CONTROL D'Hare Expy)		F.A.P. RTE.	SECTION	COUNTY	TOTAL SHEETS	SHEET NO.		
		345	2013-083-R&B	DUPAGE	759	138		
		DRAWING NO. MOT-76 CONTRACT NO. 60YS						
S	TA.	TO STA.	ILLINOIS FED. AID PROJECT					

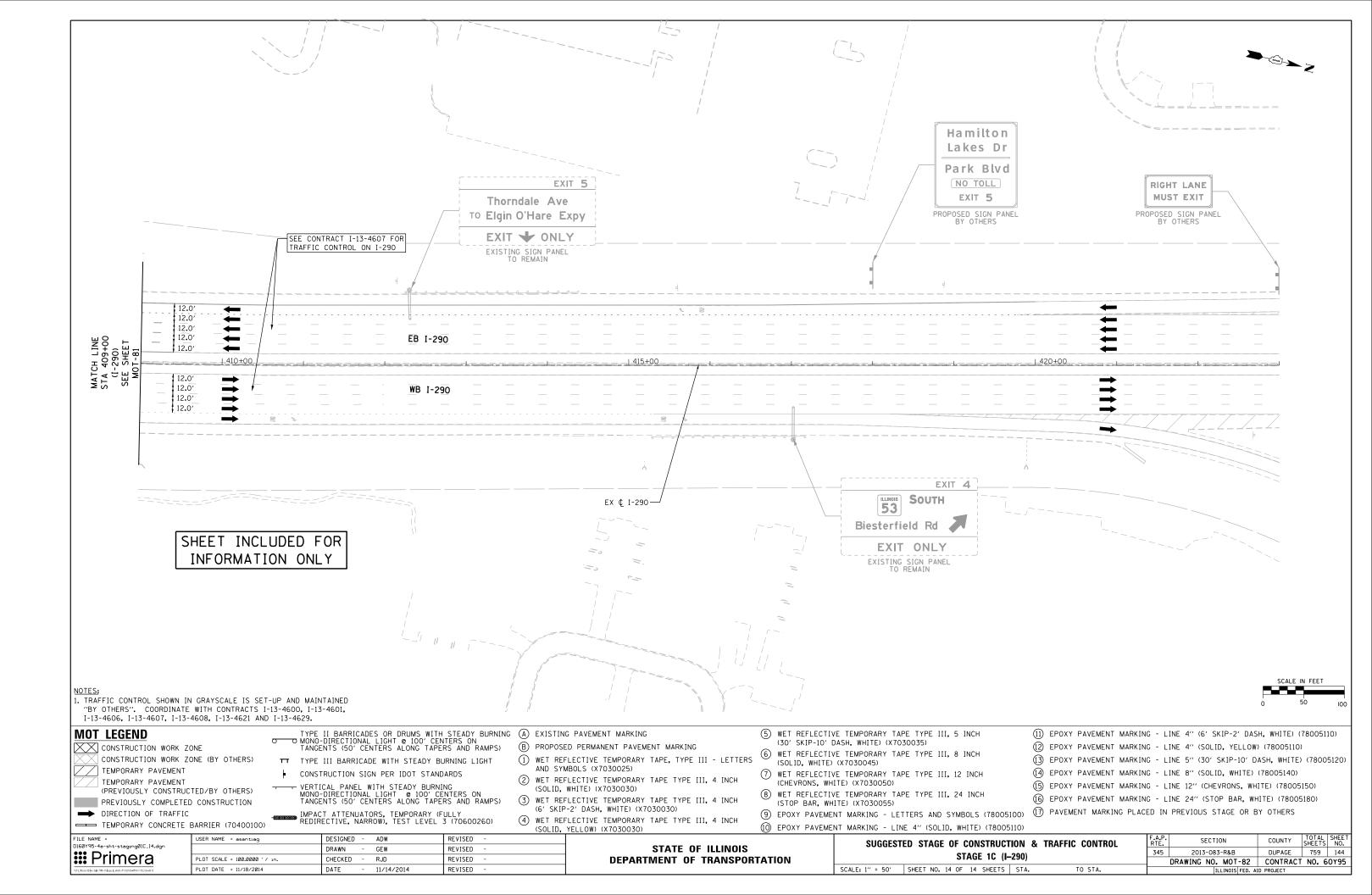




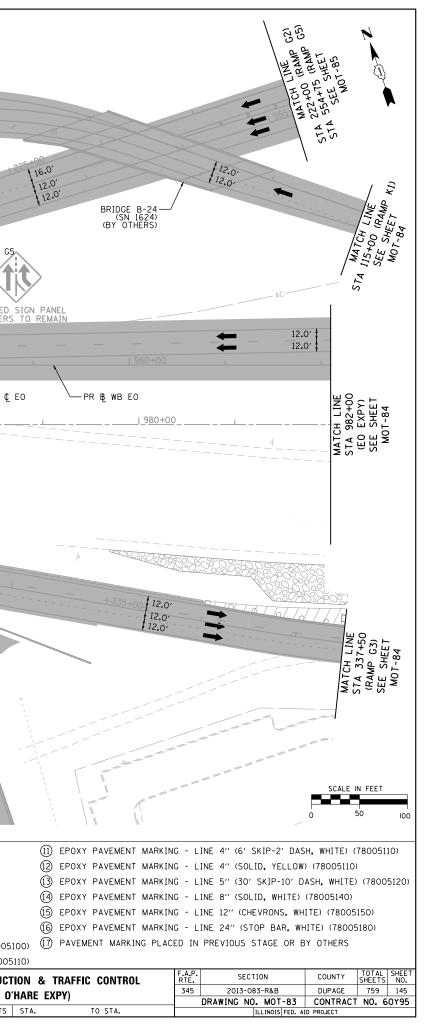


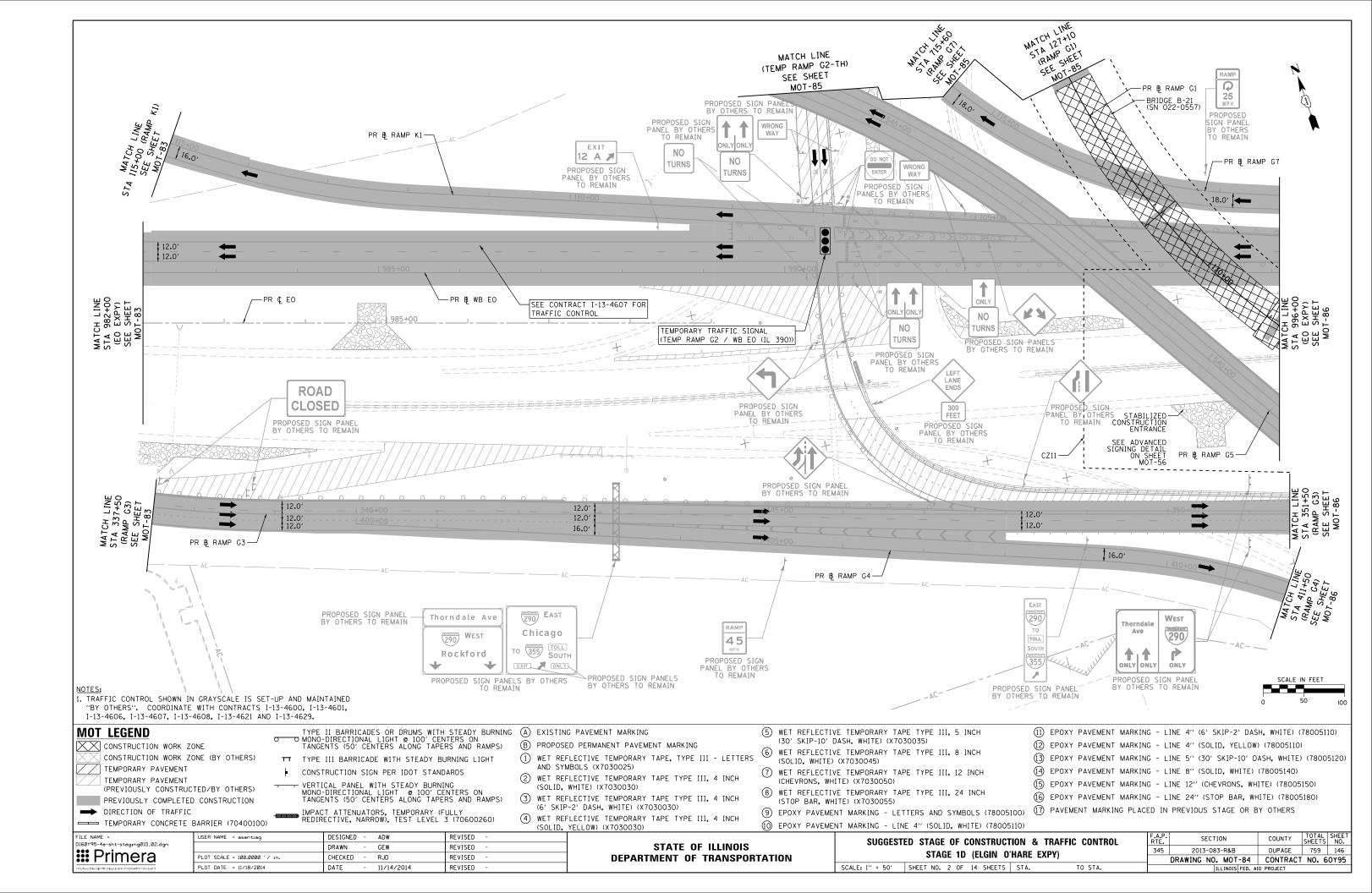


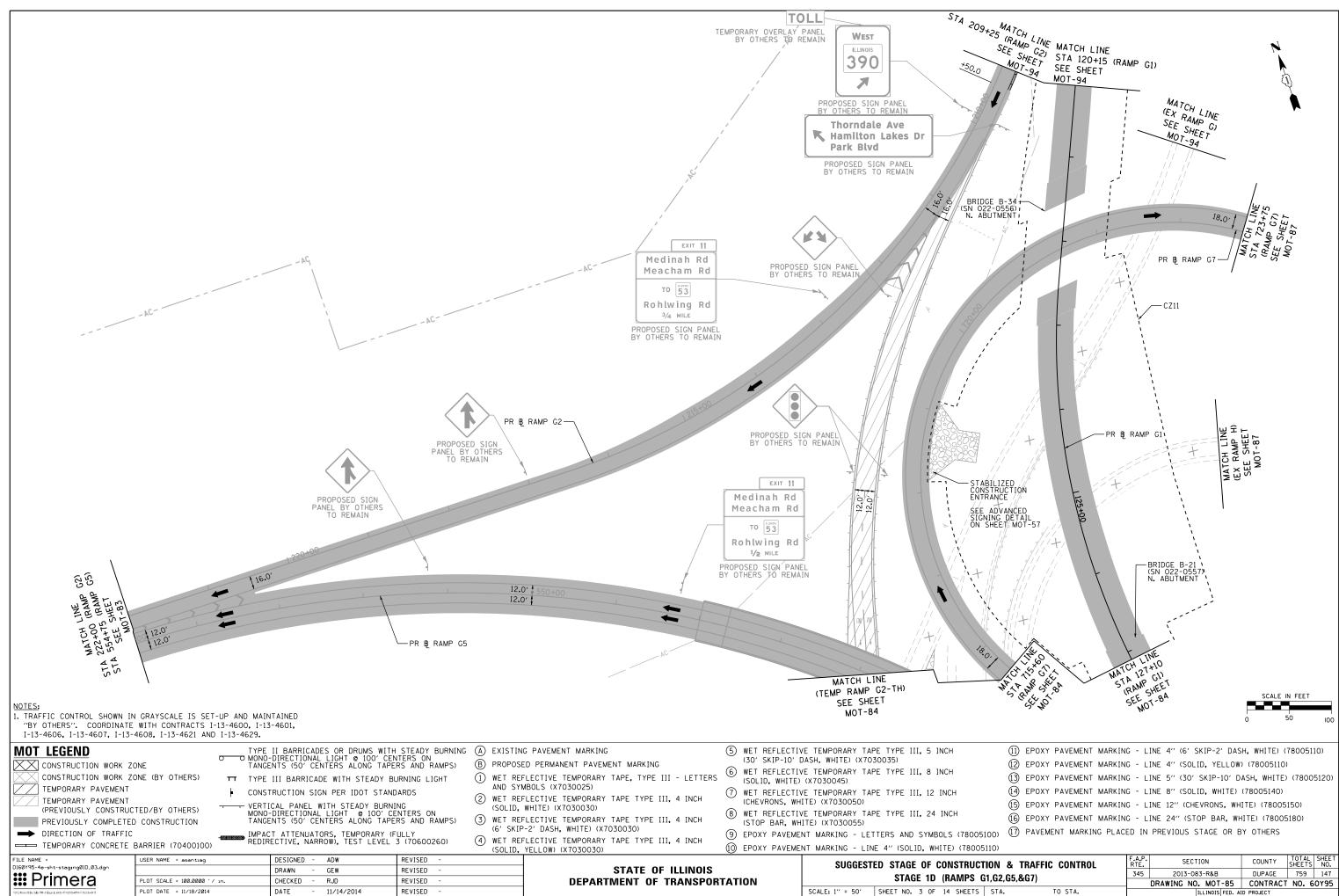




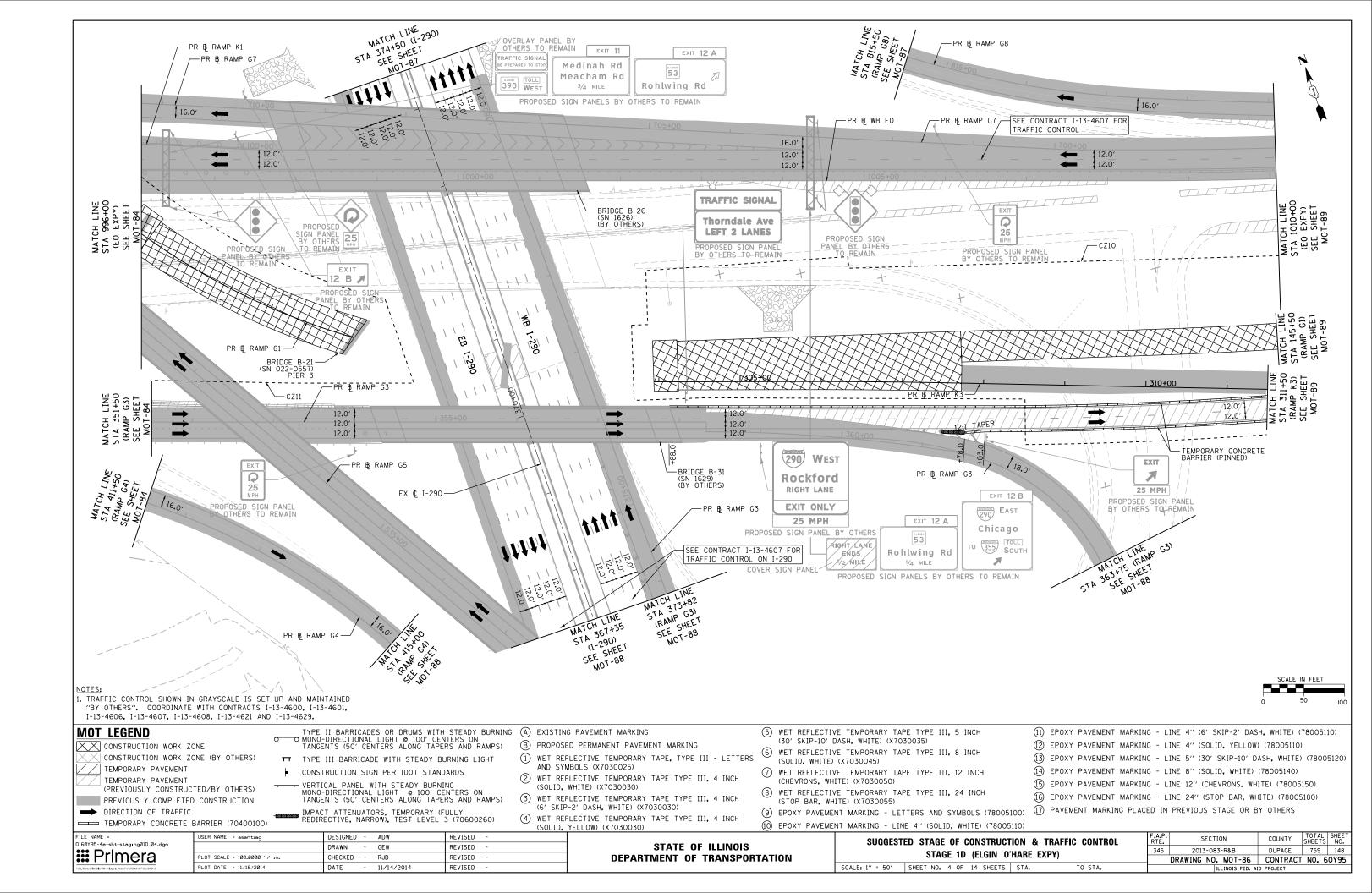
-AC-	RIGHT LANE ENDS 1/2 MILE	EXIT 11 Meacham Rd Medinah Rd To 53 Rohlwing Rd Right 1/4 MILE PANELS BY OTHERS EMAIN PR & WB FRO	SHEET INCL INFORMAT		HAAAAAAAAAAAAAAAAAAAAAAAAAAAAAAAAAAAAA		PR & RAM	GN PANEL O REMAIN
			↓ ↓ 565+00 ↓ ↓ 565+00 ↓ ↓ ↓	AC	+00 12.0' 12.0' 12.0' 12.0' 12.0' 12.0' 12.0' 12.0' 12.0' 12.0' 12.0' 12.0' 12.0'			PR & RAMP PROPOSE BY OTHE
	<u>325+00</u>	170+00						12.0' 12.0' 12.0'
NOTES: 1. TRAFFIC CONTROL SHOWN IN "BY OTHERS". COORDINATE	GRAYSCALE IS SET-UP AND MAI WITH CONTRACTS I-13-4600, I-1 4608, I-13-4621 AND I-13-4629.	NTAINED PROPOSED S	AC A	d TO 355 TOLL	AC EXIT ONLY PROPOSED SIGN PANEL BY OTHERS TO REMAIN	ROHLWING ROAD FINAL LANE CONFIGURATION		
MOT LEGEND CONSTRUCTION WORK ZC CONSTRUCTION WORK ZC CONSTRUCTION WORK ZC TEMPORARY PAVEMENT (PREVIOUSLY CONSTRUC) PREVIOUSLY COMPLETED DIRECTION OF TRAFFIC TEMPORARY CONCRETE E FILE NAME = DIG0Y95-4e-sht-staging@ID.01.dgn IIII Primera	DNE (BY OTHERS) TT TYPE DNE (BY OTHERS) TED/BY OTHERS) CONSTRUCTION DOCONSTRUCTION TANG	II BARRICADES OR DRUMS -DIRECTIONAL LIGHT © 100 ENTS (50' CENTERS ALONG III BARRICADE WITH STEA .TRUCTION SIGN PER IDOT ICAL PANEL WITH STEADY -DIRECTIONAL LIGHT © 10 ENTS (50' CENTERS ALONG CT ATTENUATORS, TEMPORA RECTIVE, NARROW), TEST LE DESIGNED - ADW DRAWN - GEW CHECKED - RJD DATE - 11/14/2014	2' CENTERS ON TAPERS AND RAMPS) (E DY BURNING LIGHT (1 STANDARDS BURNING DO' CENTERS ON TAPERS AND RAMPS) (3	AND SYMBOLS (X7030025)) WET REFLECTIVE TEMPOR/ (SOLID, WHITE) (X7030030)) WET REFLECTIVE TEMPOR/ (6' SKIP-2' DASH, WHITE)) WET REFLECTIVE TEMPOR/ (SOLID, YELLOW) (X703003)	VEMENT MARKING ARY TAPE, TYPE III - LETTERS ARY TAPE TYPE III, 4 INCH)) ARY TAPE TYPE III, 4 INCH (X7030030) ARY TAPE TYPE III, 4 INCH	 (30' SKIP-10' D (30' SKIP-10' D (SOLID, WHITE) (CHEVRONS, WHI (CHEVRONS, WHI (STOP BAR, WHI (STOP BAR, WHI (STOP BAR, WHI (STOP PAVEMEN (1) EPOXY PAVEMEN 	E TEMPORARY TAPE TYPE III, TE) (X7030050) E TEMPORARY TAPE TYPE III, TE) (X7030055) IT MARKING - LETTERS AND SY IT MARKING - LINE 4" (SOLID, SUGGESTED STAGE O	8 INCH 12 INCH 24 INCH (MBOLS (780) (WHITE) (780) F CONSTRU 1D (ELGIN

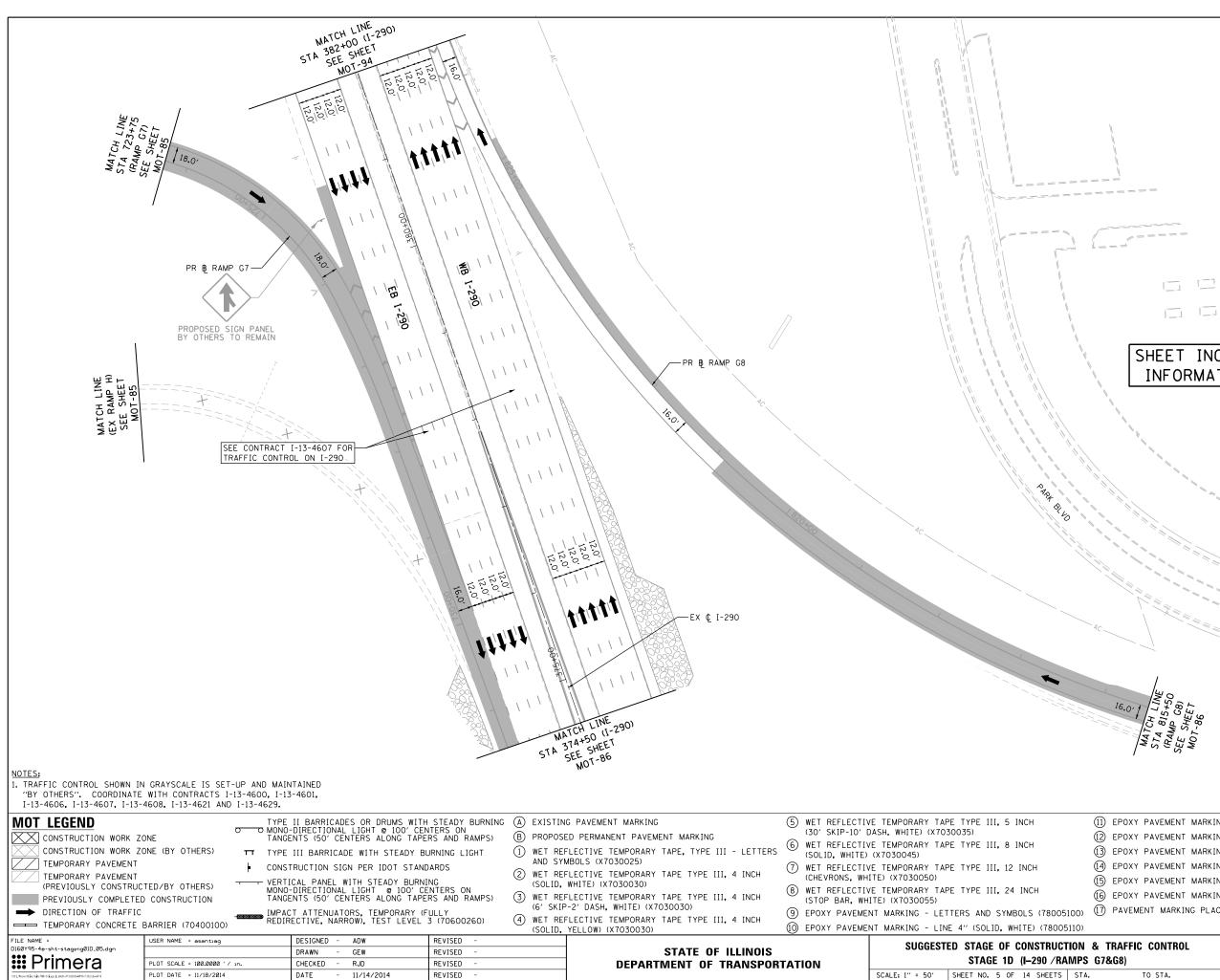






C	1,G2,G5,&G7)	22 CE 8.C7)		2013-083-R8	в	DUPAGE	759	147
01,02,03,807)			DRAWING NO. MO)T-85	CONTRACT	NO.	60Y95	
5	STA.	TO STA.		ILLING	IS FED. A	ID PROJECT		






PLOT DATE = 11/18/2014

DATE

11/14/2014

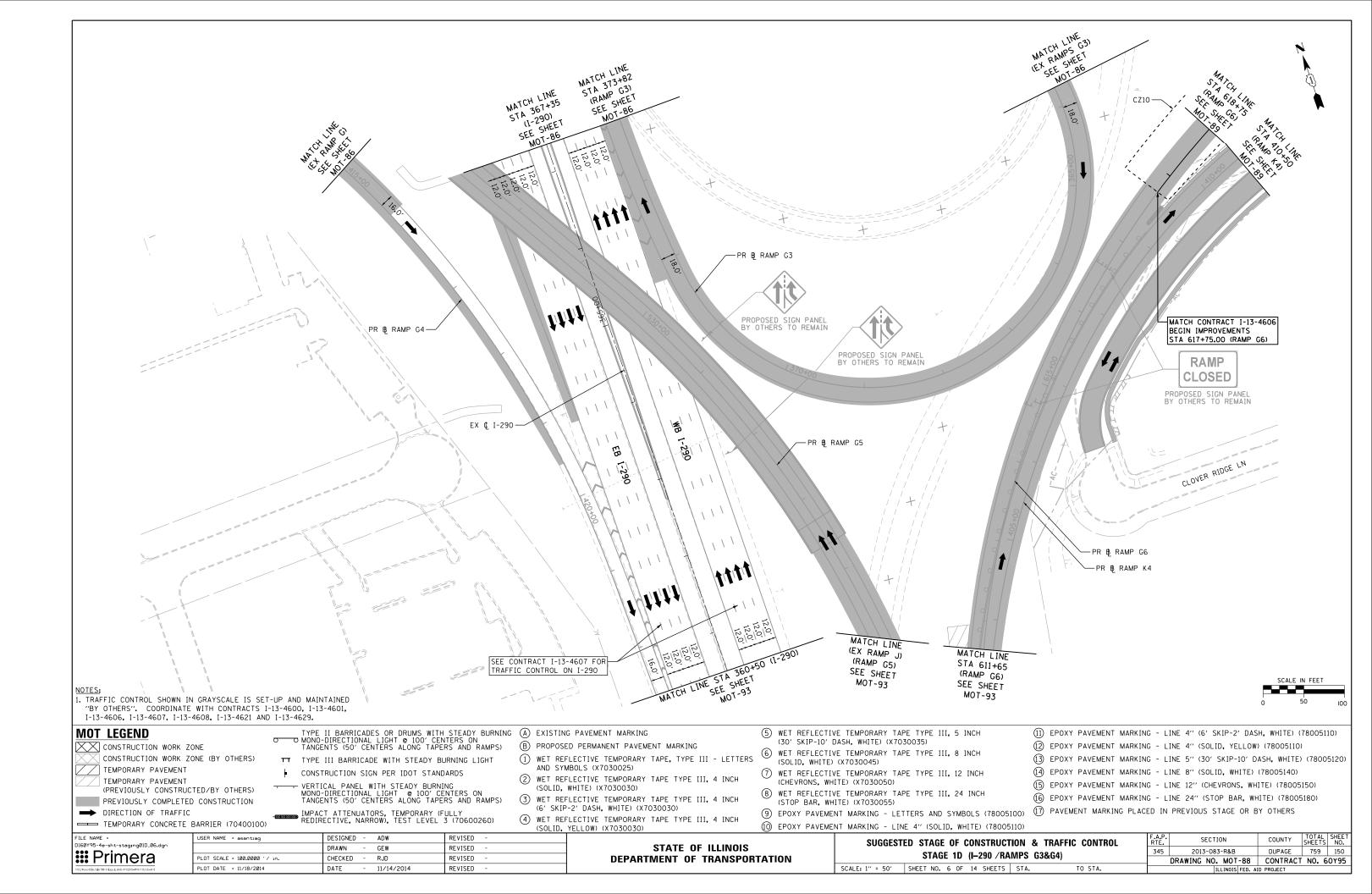
REVISED

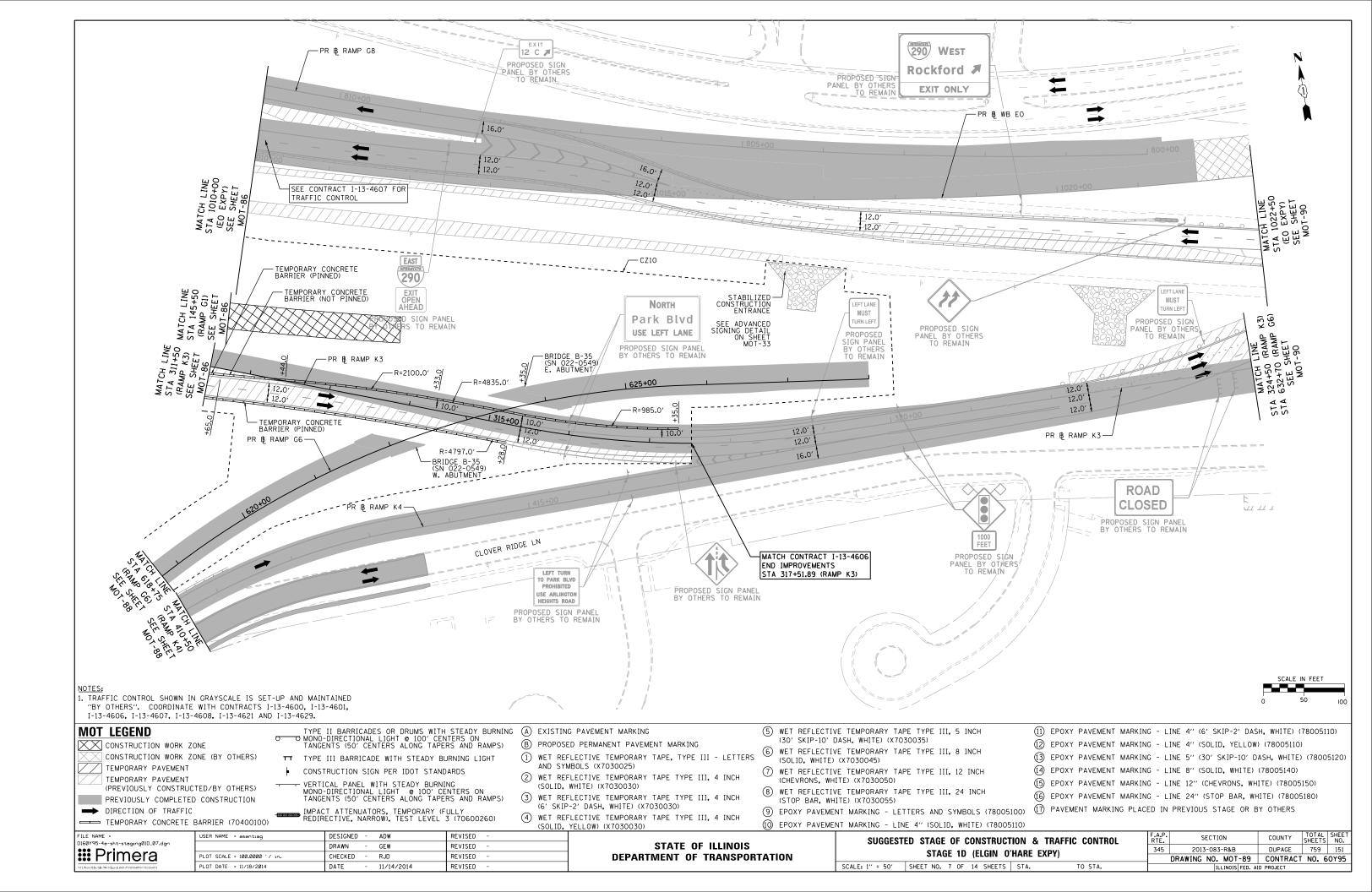


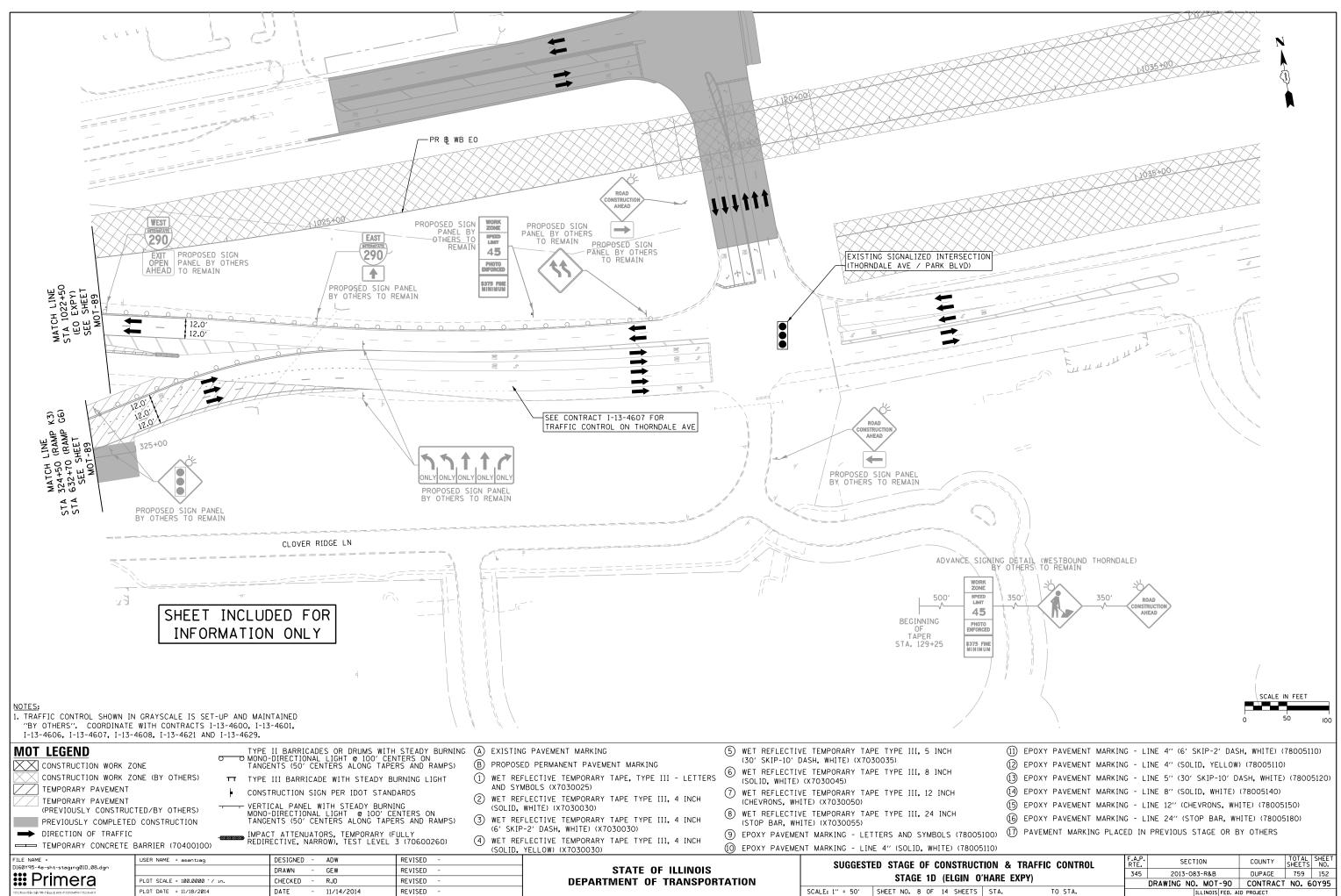


	(11)	EPOXY PAVEMENT MARKING - LINE 4" (6' SKIP-2' DASH, WHITE) (78005110)
		EPOXY PAVEMENT MARKING - LINE 4" (SOLID, YELLOW) (78005110)
	(13)	EPOXY PAVEMENT MARKING - LINE 5" (30' SKIP-10' DASH, WHITE) (78005120)
	(14)	EPOXY PAVEMENT MARKING - LINE 8" (SOLID, WHITE) (78005140)
	(15)	EPOXY PAVEMENT MARKING - LINE 12" (CHEVRONS, WHITE) (78005150)
	(16)	EPOXY PAVEMENT MARKING - LINE 24" (STOP BAR, WHITE) (78005180)
100)	(17)	PAVEMENT MARKING PLACED IN PREVIOUS STAGE OR BY OTHERS
5110)		

CTION & TRAFFIC CONTROL			F.A.P. RTE.	SECTION	COUNTY	TOTAL SHEETS	SHEET NO.
AMPS G7&G8)		345	2013-083-R&B	DUPAGE	759	149	
			DRAWING NO. MOT-87	CONTRACT	NO. 6	0Y95	
5	STA.	TO STA.	ILLINOIS FED. AID PROJECT				

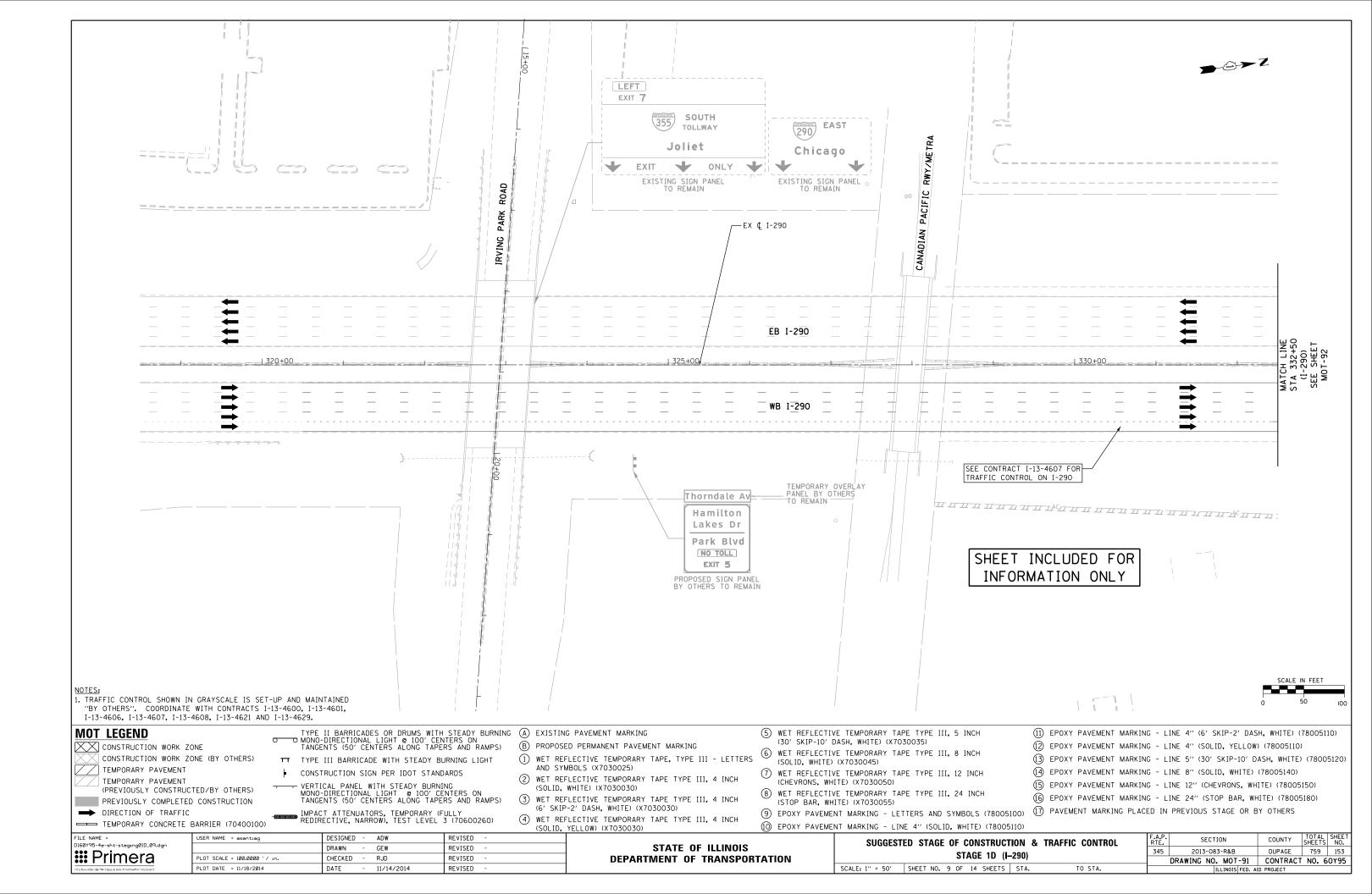


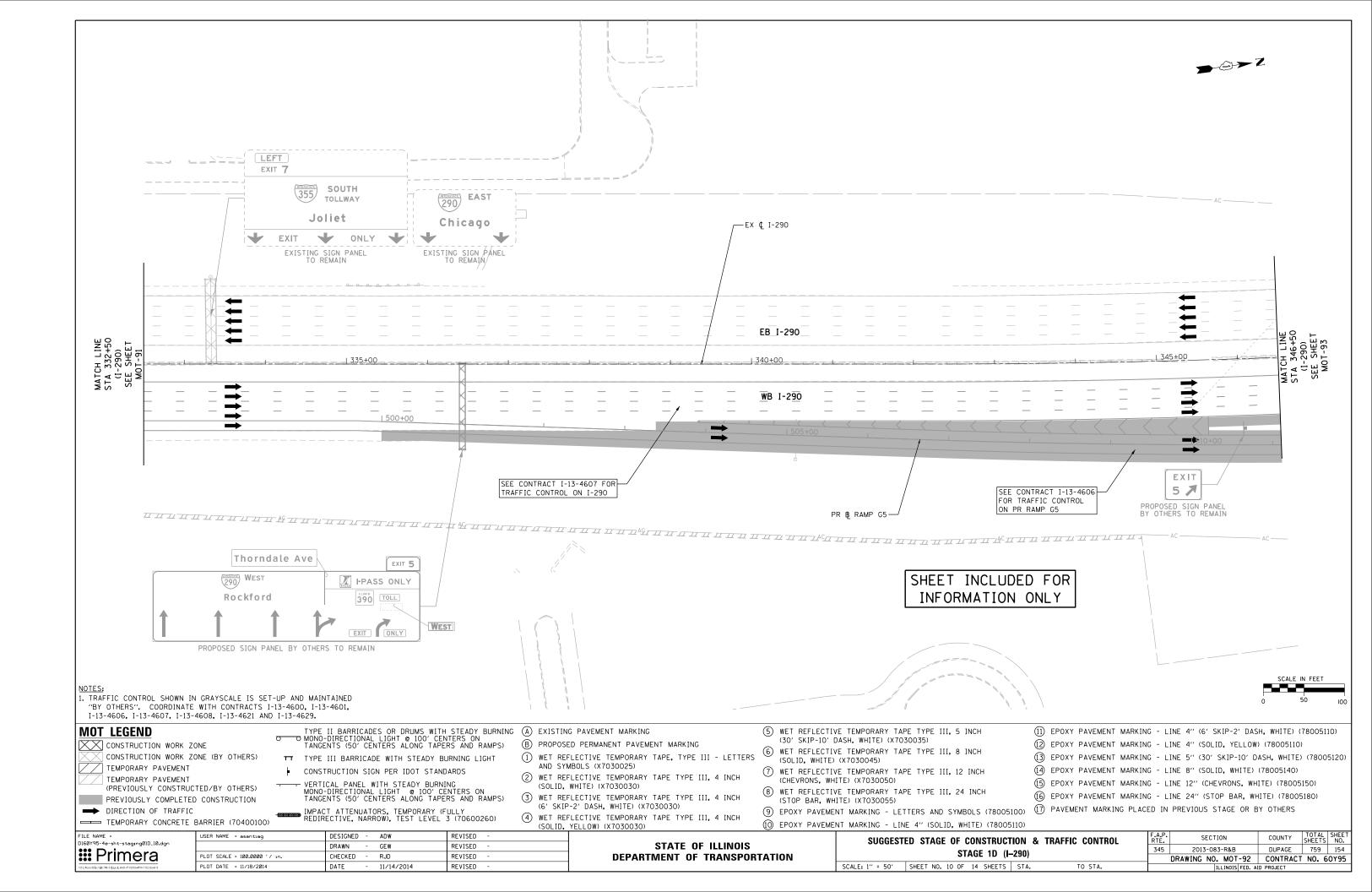


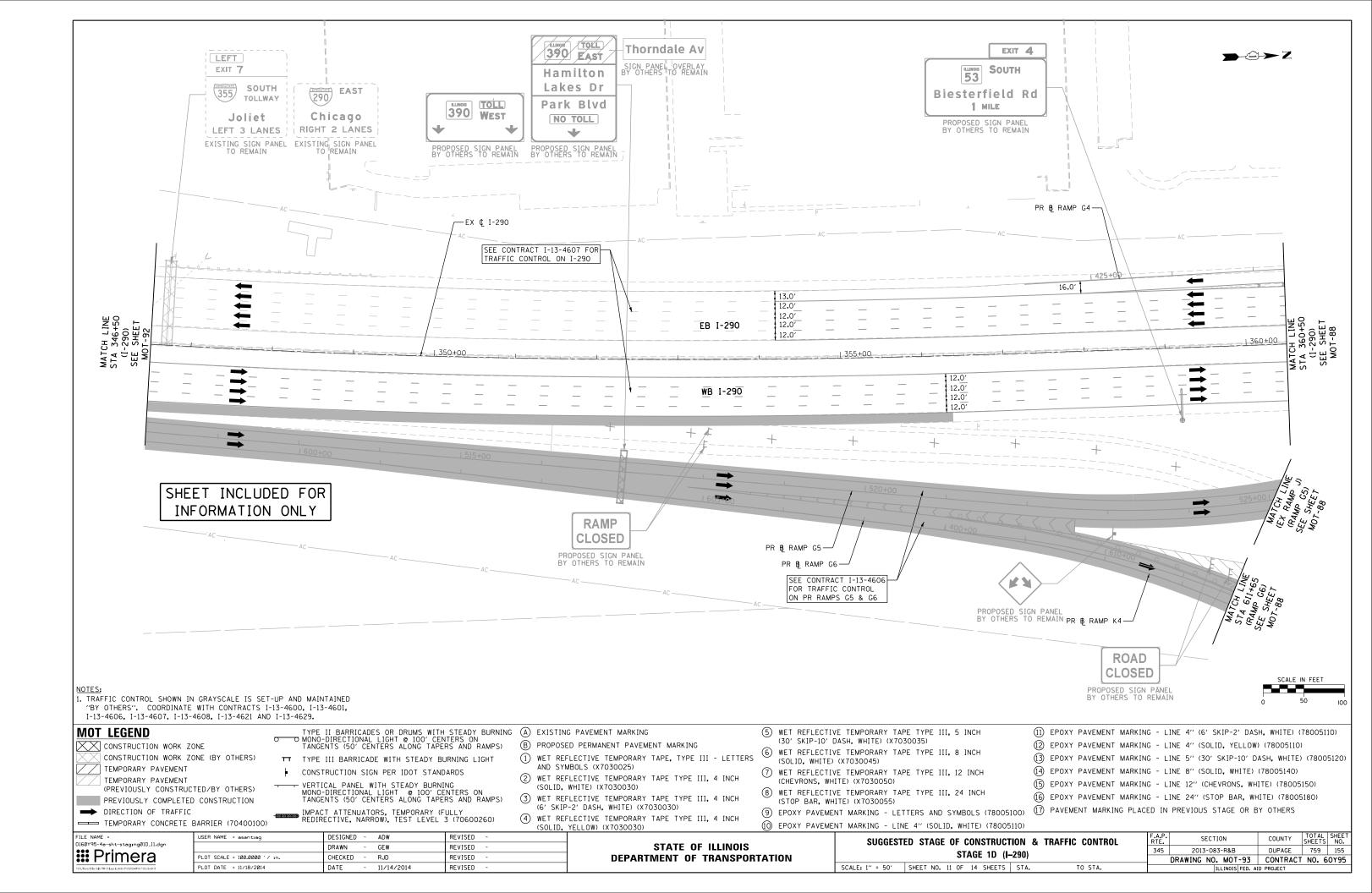


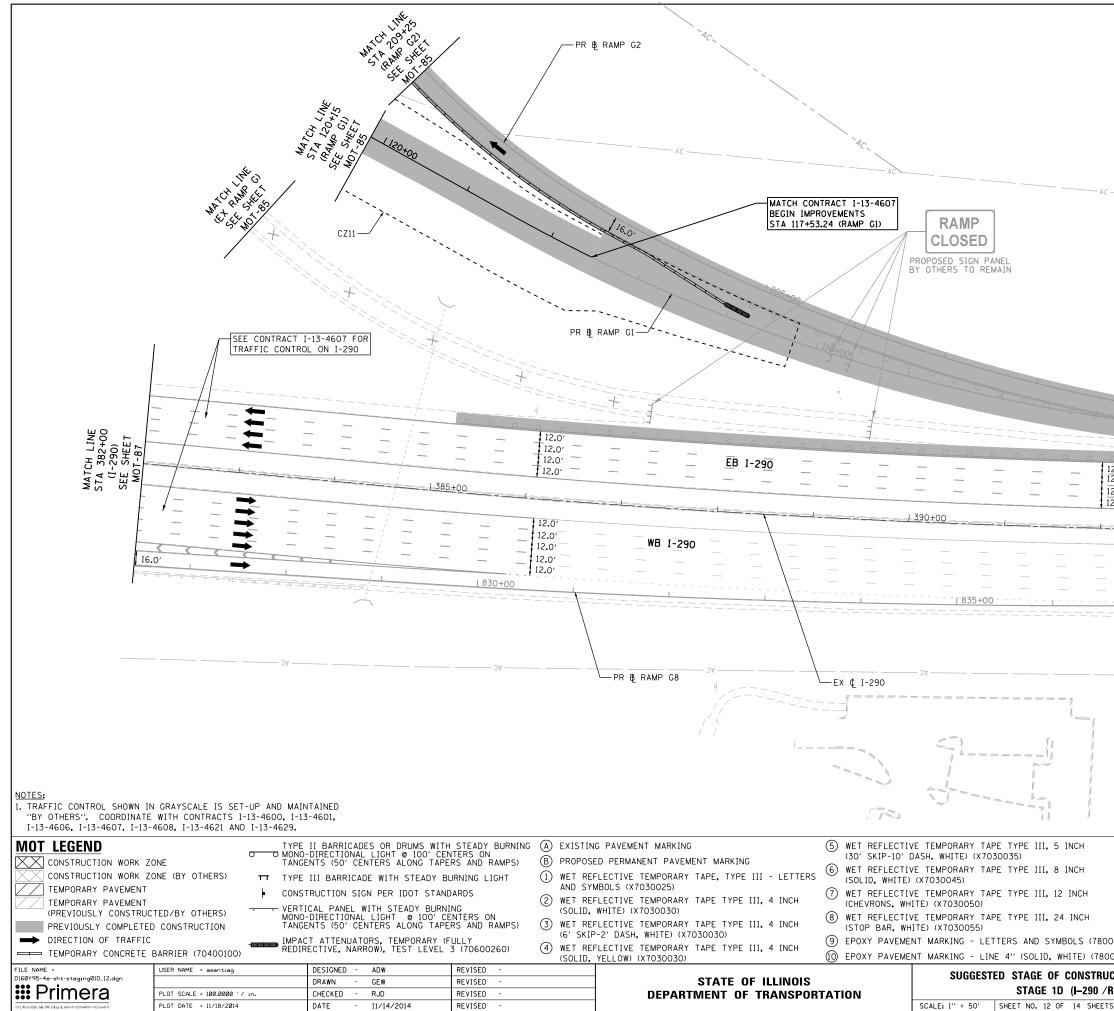
51	1	0)	

CTION & TRAFFIC CONTROL			F.A.P. RTE.	SECTION	COUNTY	TOTAL SHEETS	SHEET NO.	
O'HARE EXPY)		345	2013-083-R&B	DUPAGE	759	152		
			DRAWING NO. MOT-90	CONTRACT	NO. 6	0Y95		
5	STA.	TO STA.	ILLINOIS FED. AID PROJECT					

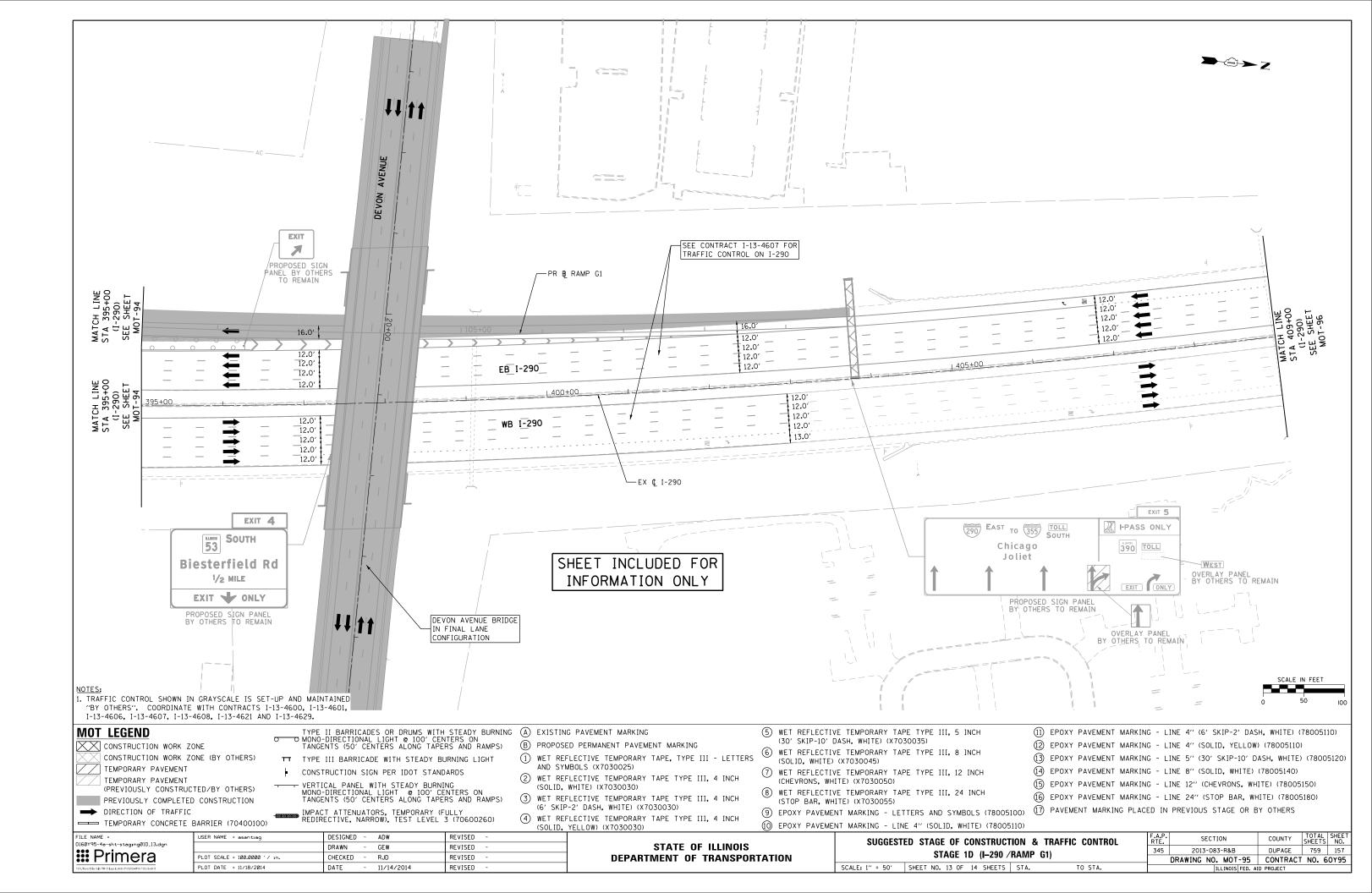


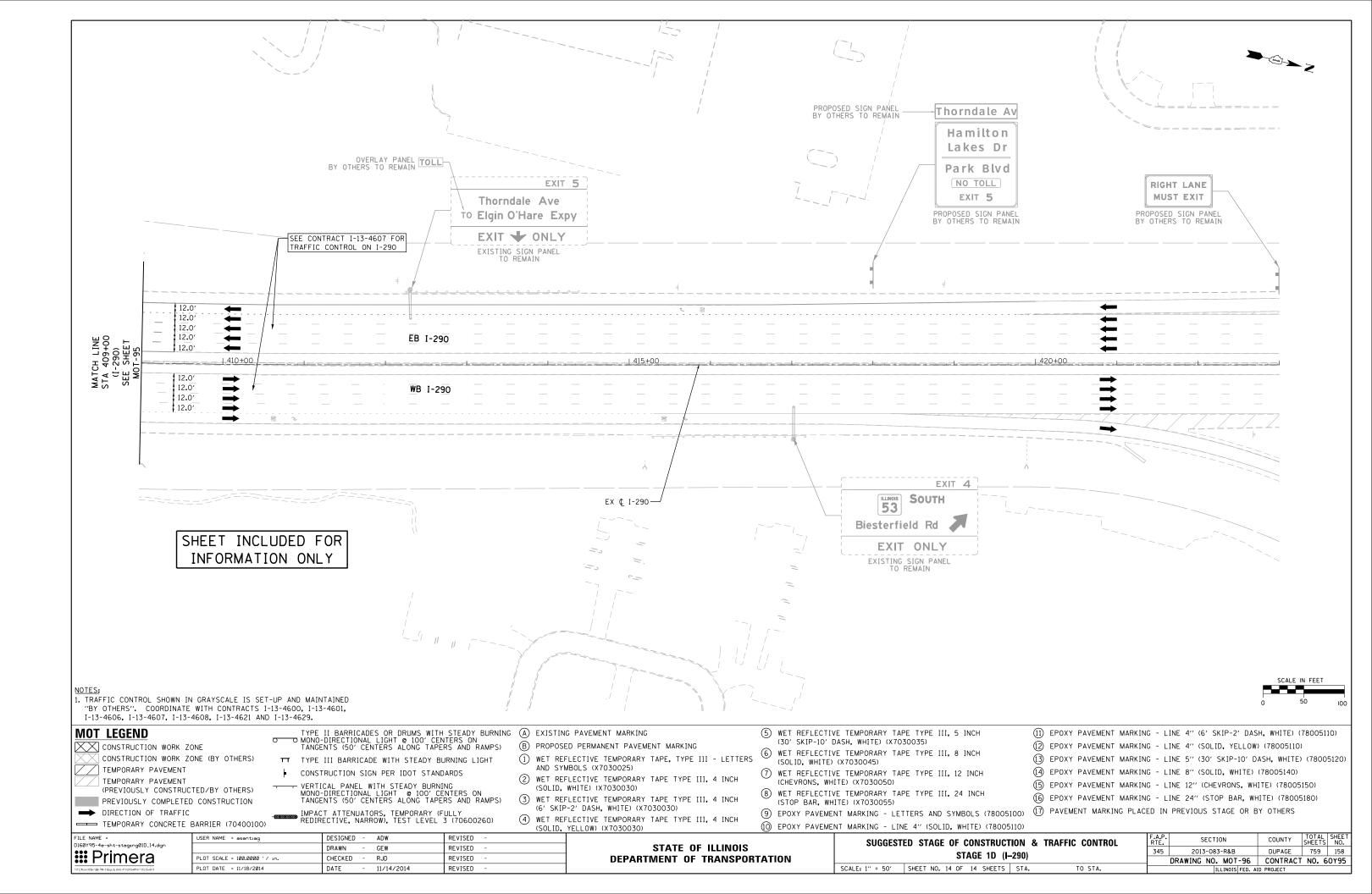


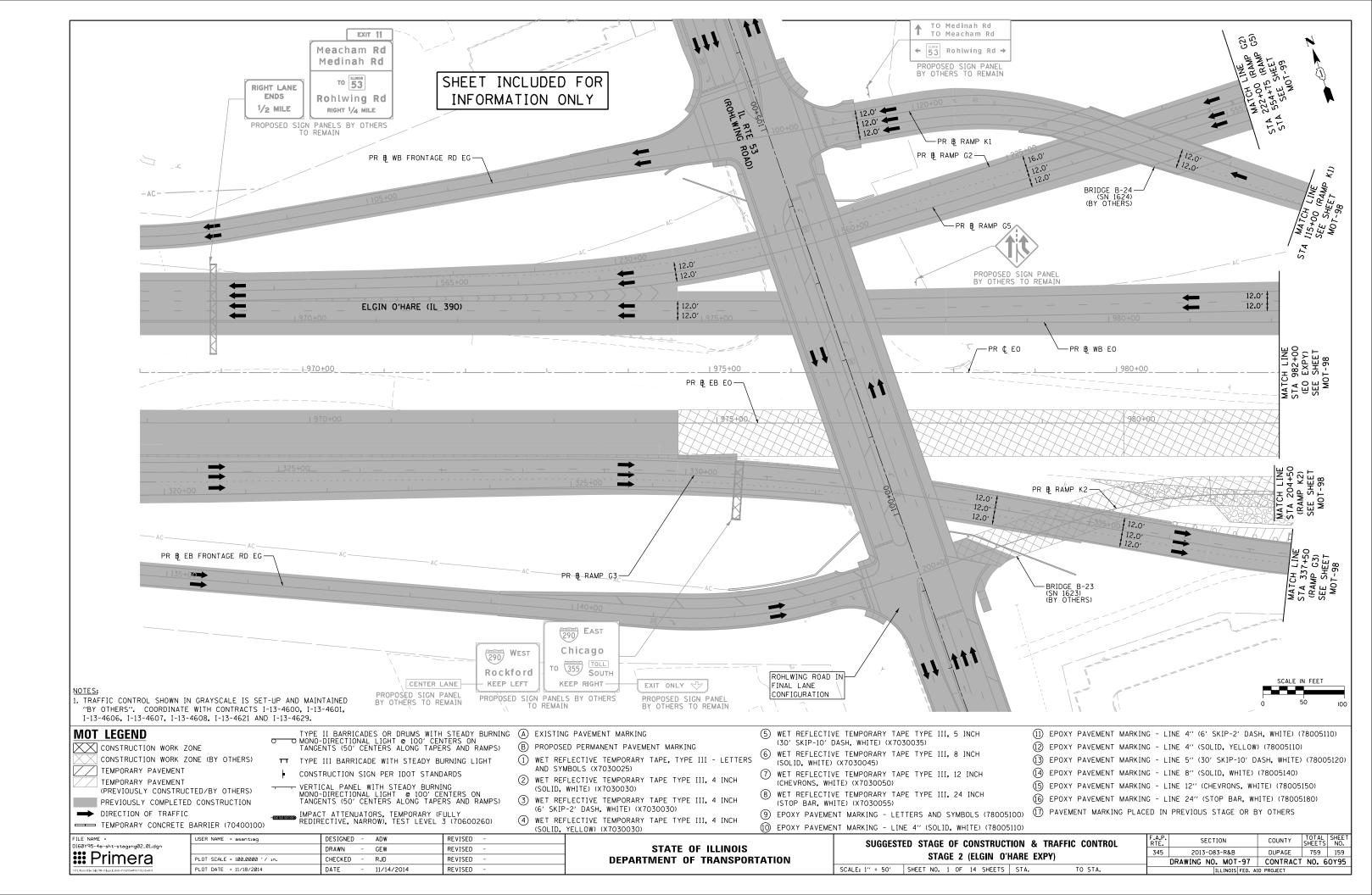


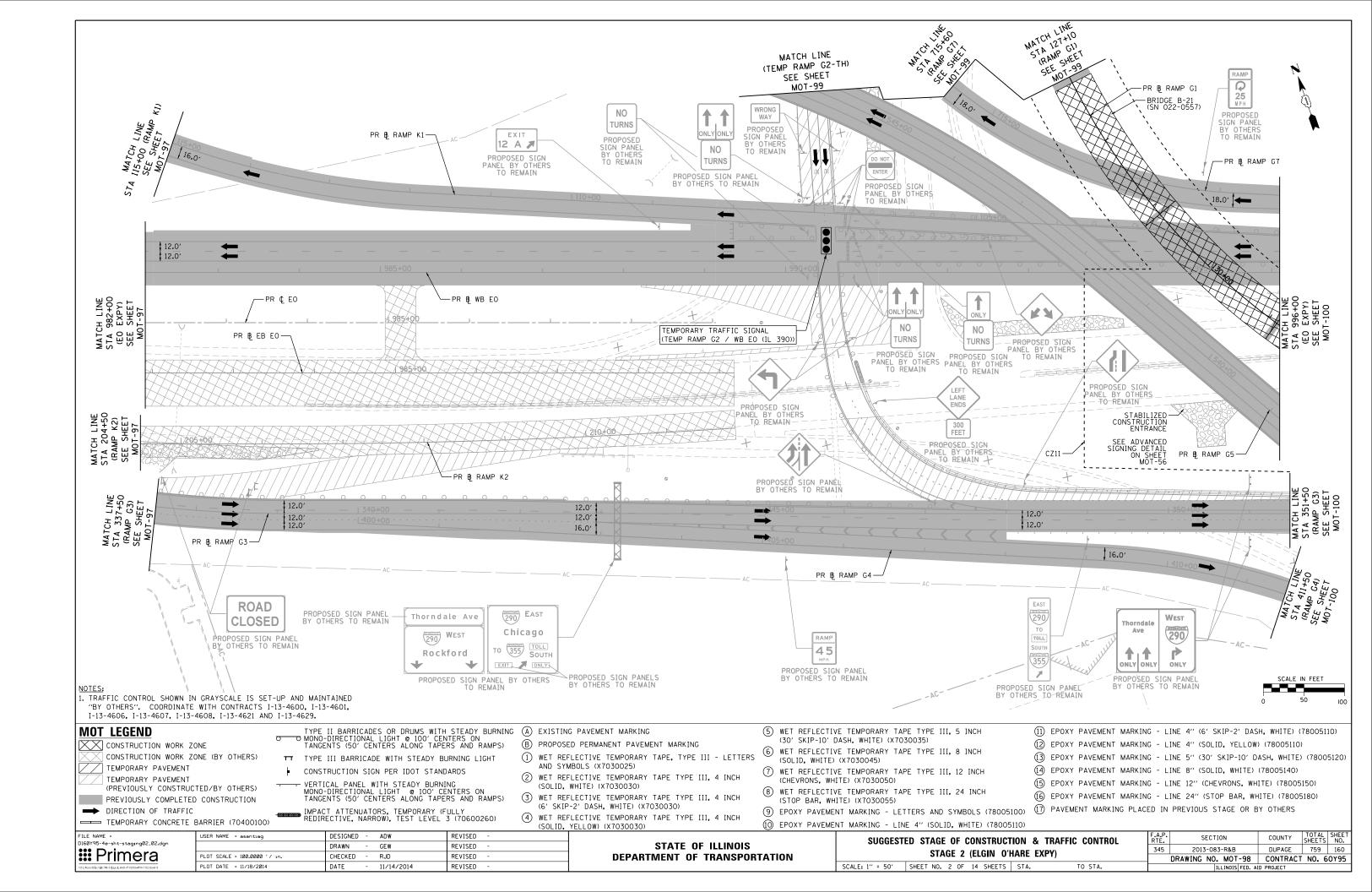


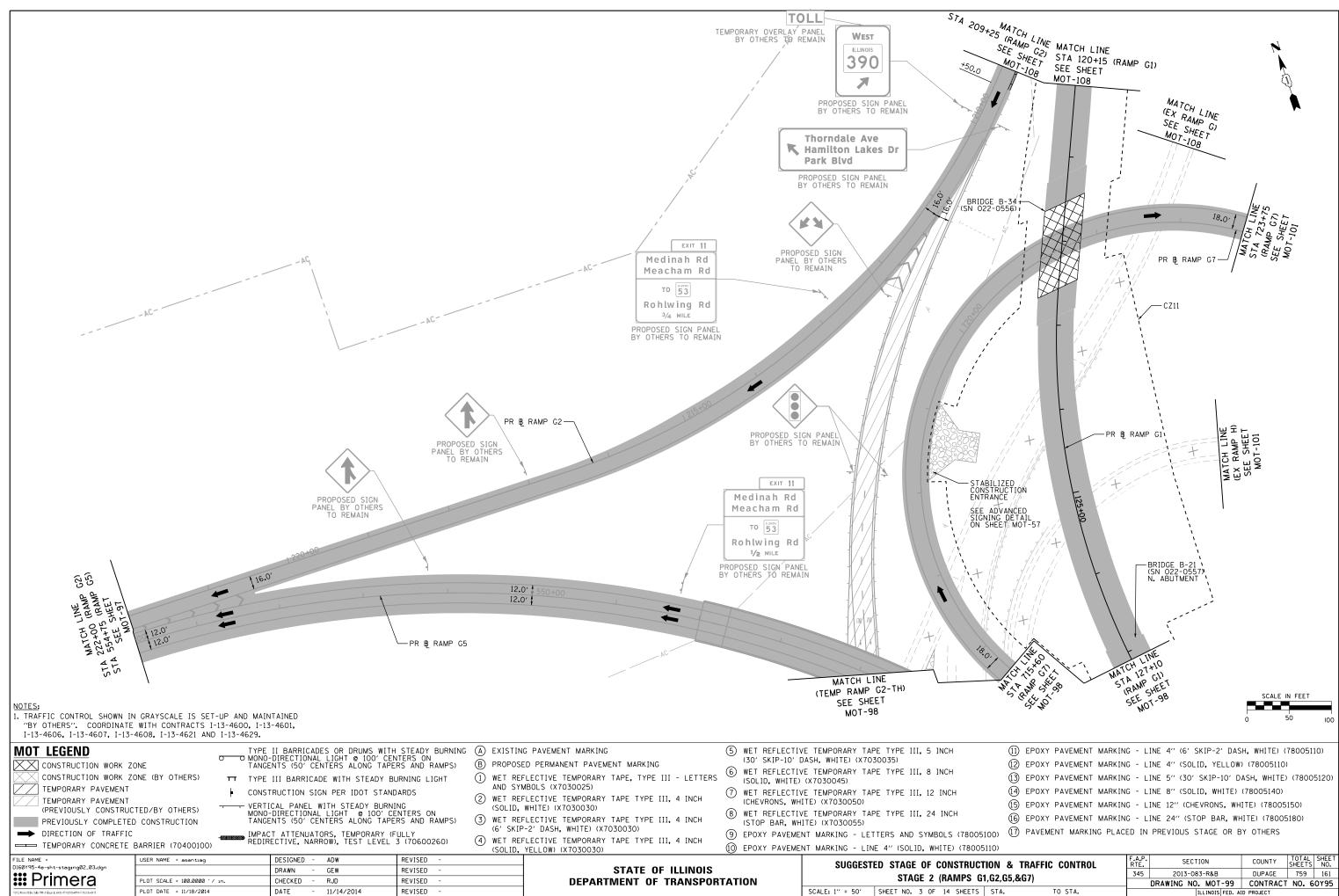
	AC
E X IT 5 7 PROPOSED SIGN PANEL BY OTHERS TO REMAIN 16.0' 12	Match Line Match Line Sta 395+00 (1-290) SEE SHEET MOT-95 MOT-95
	SCALE IN FEET
 2 2 2 2 4 2 4 4	G - LINE 4" (6' SKIP-2' DASH, WHITE) (78005110) G - LINE 4" (SOLID, YELLOW) (78005110) G - LINE 5" (30' SKIP-10' DASH, WHITE) (78005120) G - LINE 5" (SOLID, WHITE) (78005140) G - LINE 8" (SOLID, WHITE) (78005140) G - LINE 12" (CHEVRONS, WHITE) (78005150) G - LINE 24" (STOP BAR, WHITE) (78005180) ED IN PREVIOUS STAGE OR BY OTHERS F.A.P. SECTION RTE. SECTION COUNTY TOTAL SHEET NO. 345 Z013-083-R&B DUPAGE DRAWING NO. MOT-94 CONTRACT NO. 60Y95 ILLIN0IS/FED. AID PROJECT



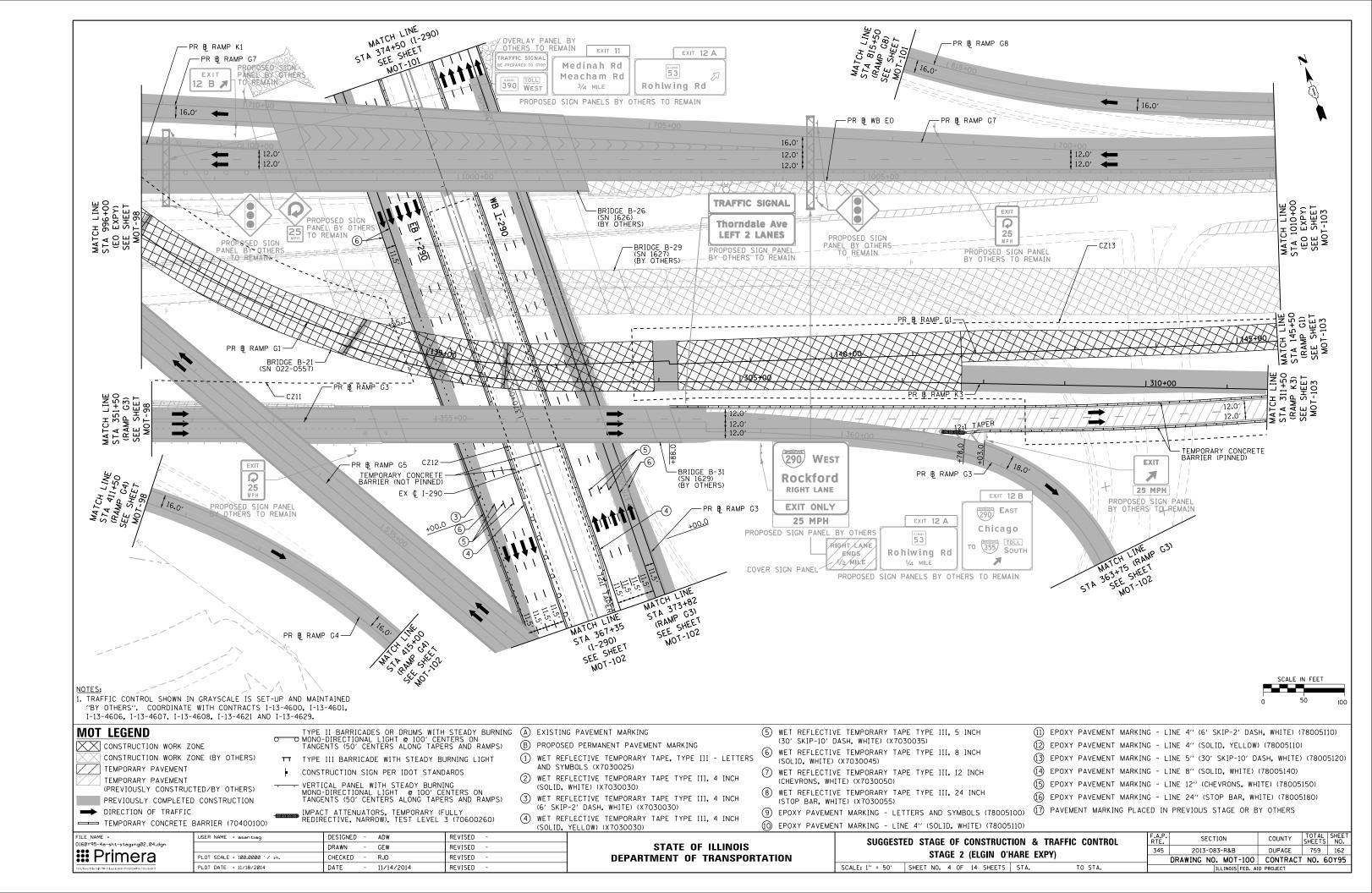


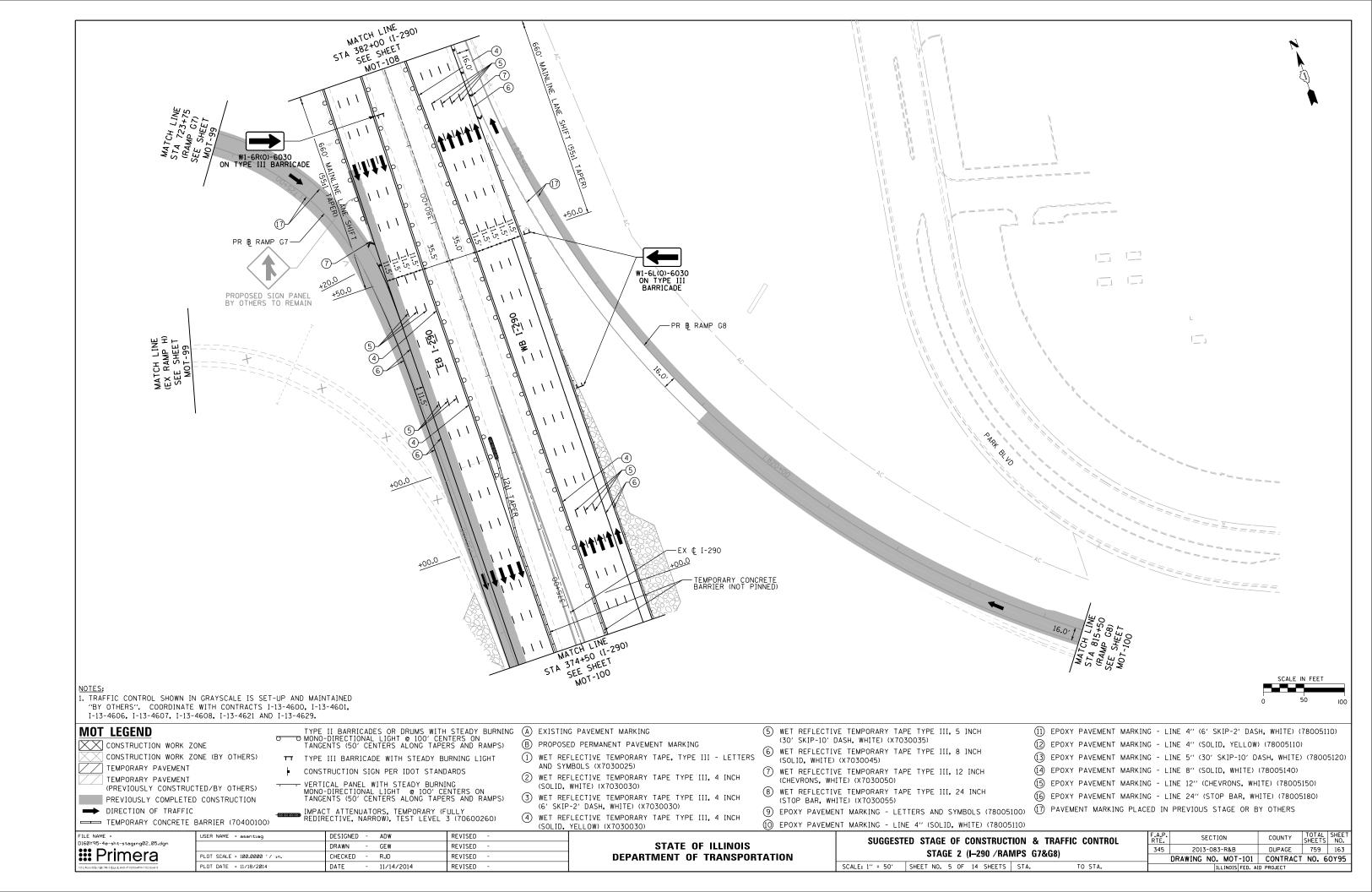


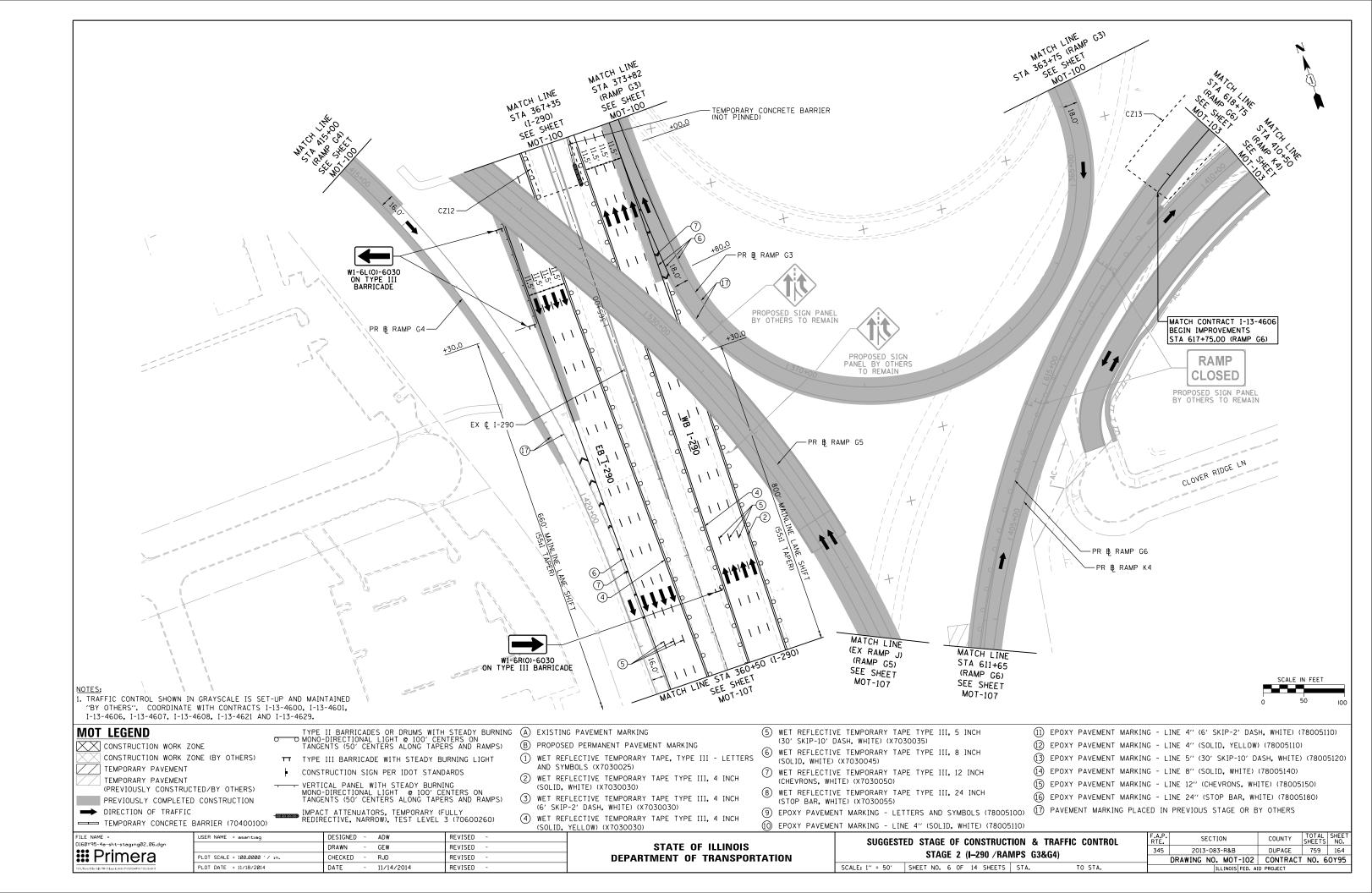


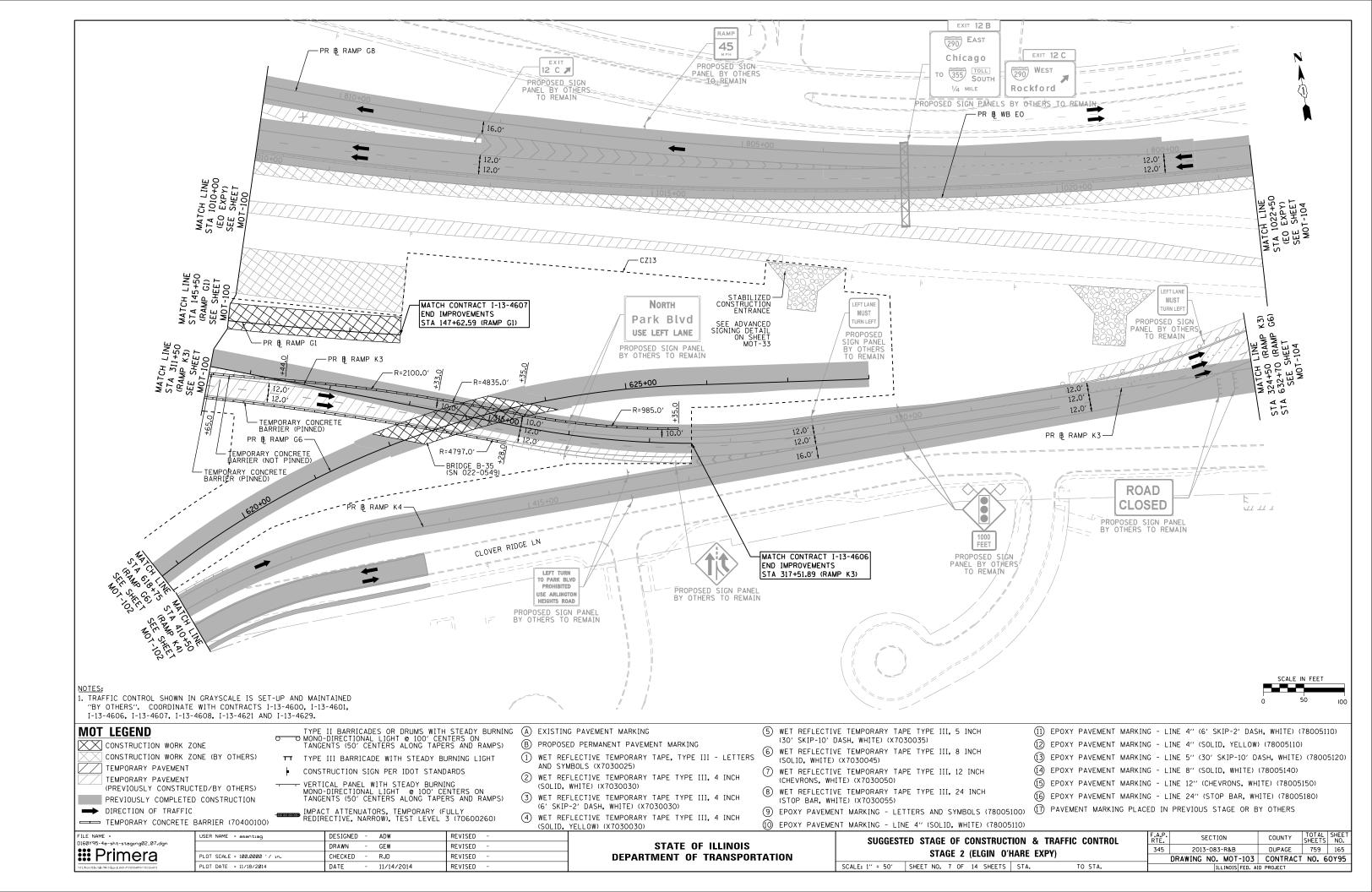


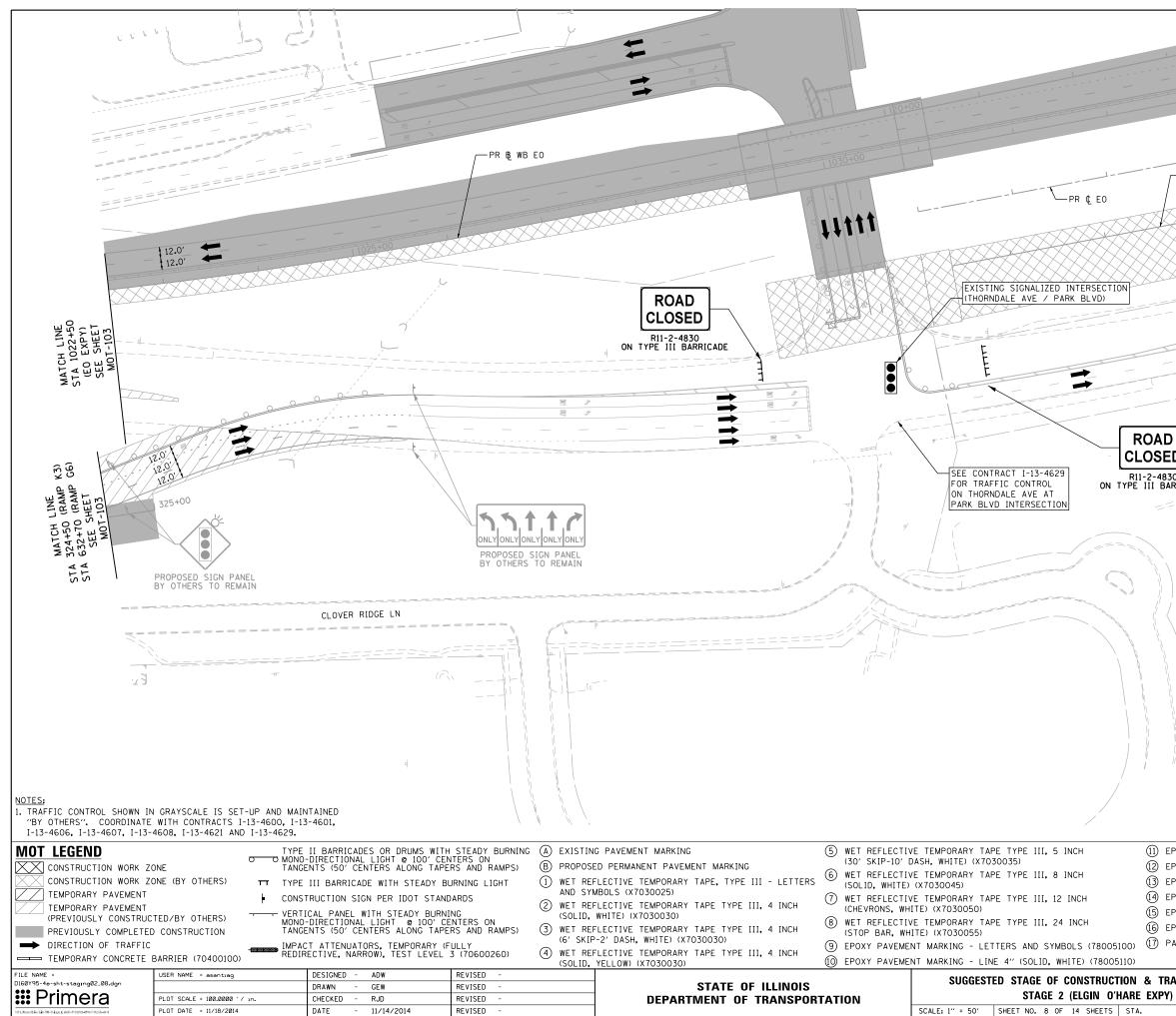
, I	IUN Q INAFFIC V	LUNINUL	NIC.					SHEET.	5 110.
C1	I,G2,G5,&G7)		345	2013-08	83-R&B		DUPAGE	759	161
u1,u2,u3,&u7)			DRAWING NO	. мот	-99	CONTRACT	NO.	60Y95	
;	STA. TC	STA.			ILLINOIS	FED. AI	D PROJECT		









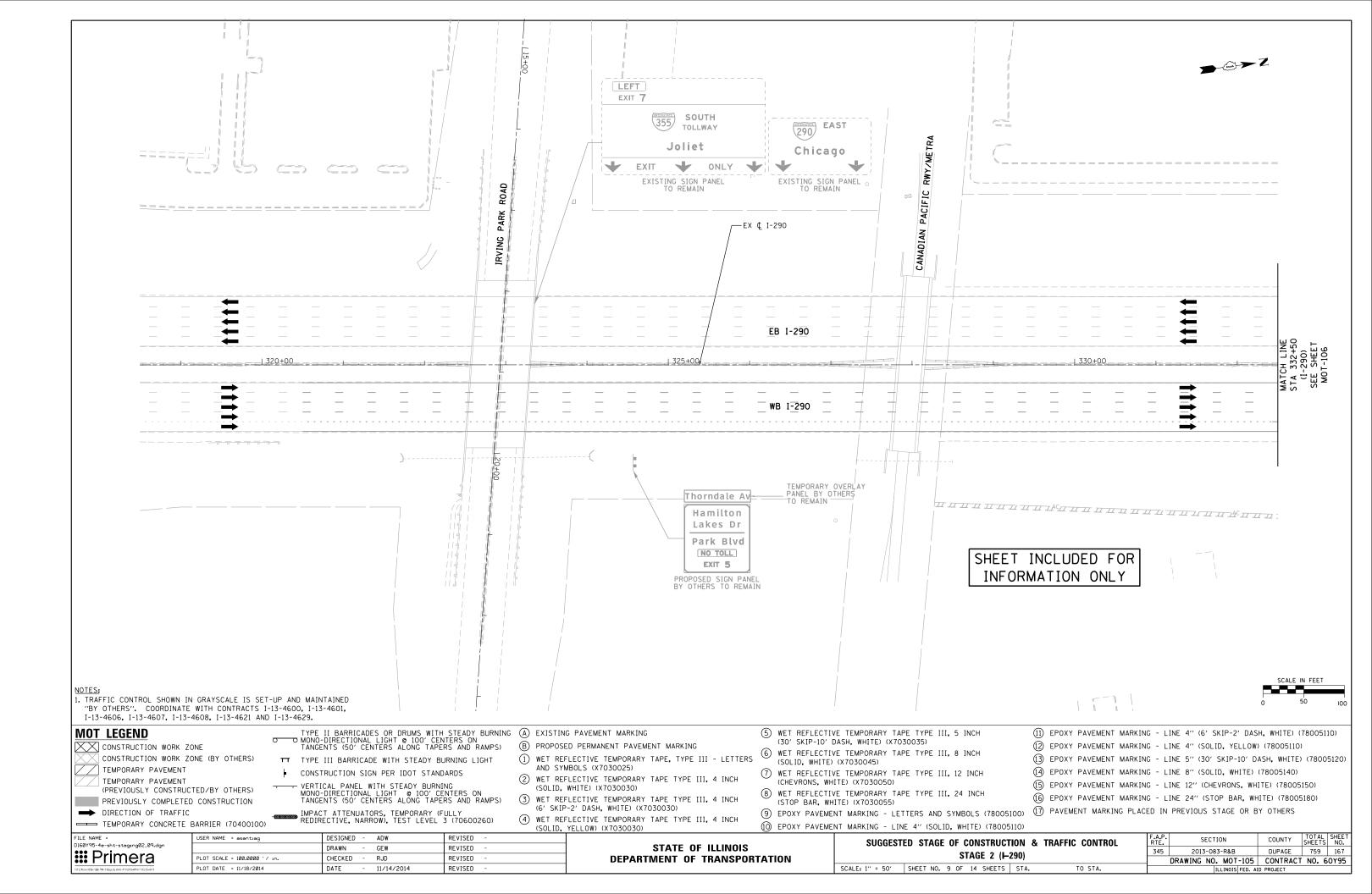


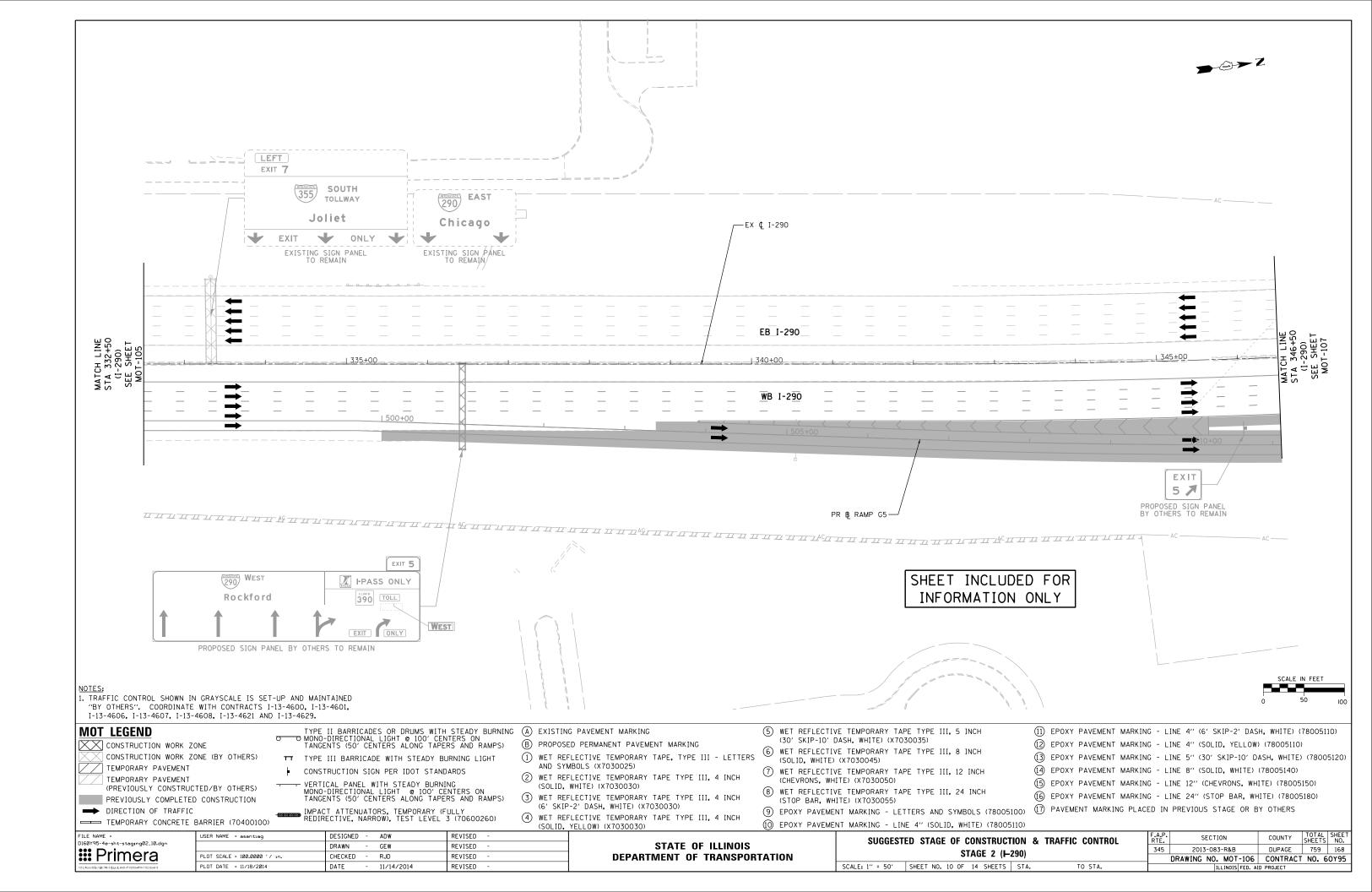
		115100	
1			N
		35+00	
			< <u>[1)</u>
	. 10	35+00	
PR & EB EO		38+00	
		XXXXX	
TON			
	_		
			[
	- 7		
 Бишили.			
ROAD			
CLOSED			
R11-2-4830 TYPE III BARRICADE			
11			
			/
			SCALE IN FEET
	<u> </u>		
(1) EPOXY PAVEMENT MARKIN (2) EPOXY PAVEMENT MARKIN	G - L	INE 4" (SOLID, YELLOW	(78005110)
 (13) EPOXY PAVEMENT MARKIN (14) EPOXY PAVEMENT MARKIN 	G - L	INE 8" (SOLID, WHITE)	(78005140)
(5) EPOXY PAVEMENT MARKIN(6) EPOXY PAVEMENT MARKIN			
05100) 1 PAVEMENT MARKING PLAC	ED IN	PREVIOUS STAGE OR B	Y OTHERS
CTION & TRAFFIC CONTROL	F.A.P. RTE. 345	SECTION 2013-083-R&B	COUNTY TOTAL SHEET SHEETS NO. DUPAGE 759 166
D'HARE EXPY)		DRAWING NO. MOT 104	CONTRACT NO. COYOE

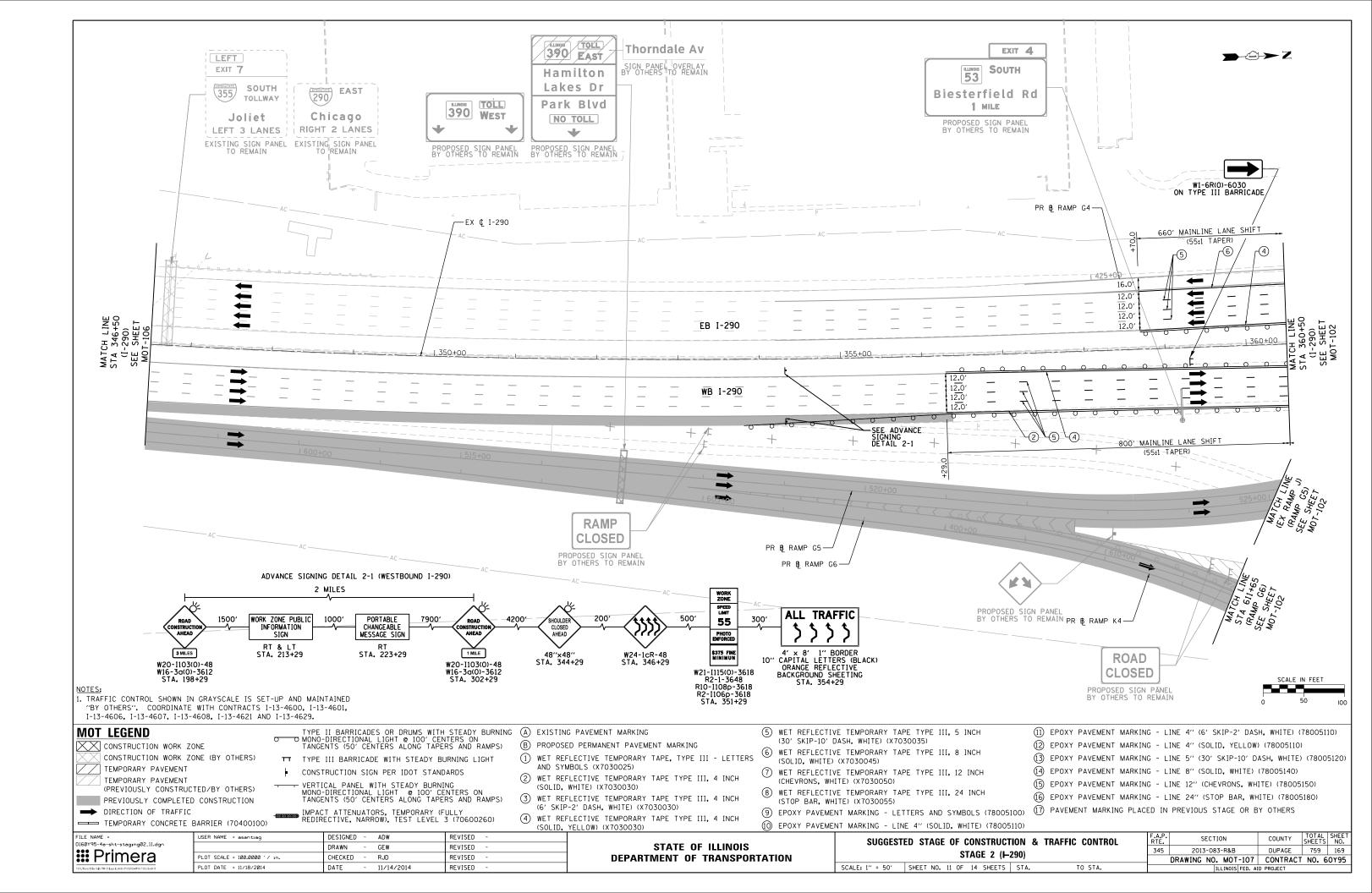
DRAWING NO. MOT-104 CONTRACT NO. 60Y95

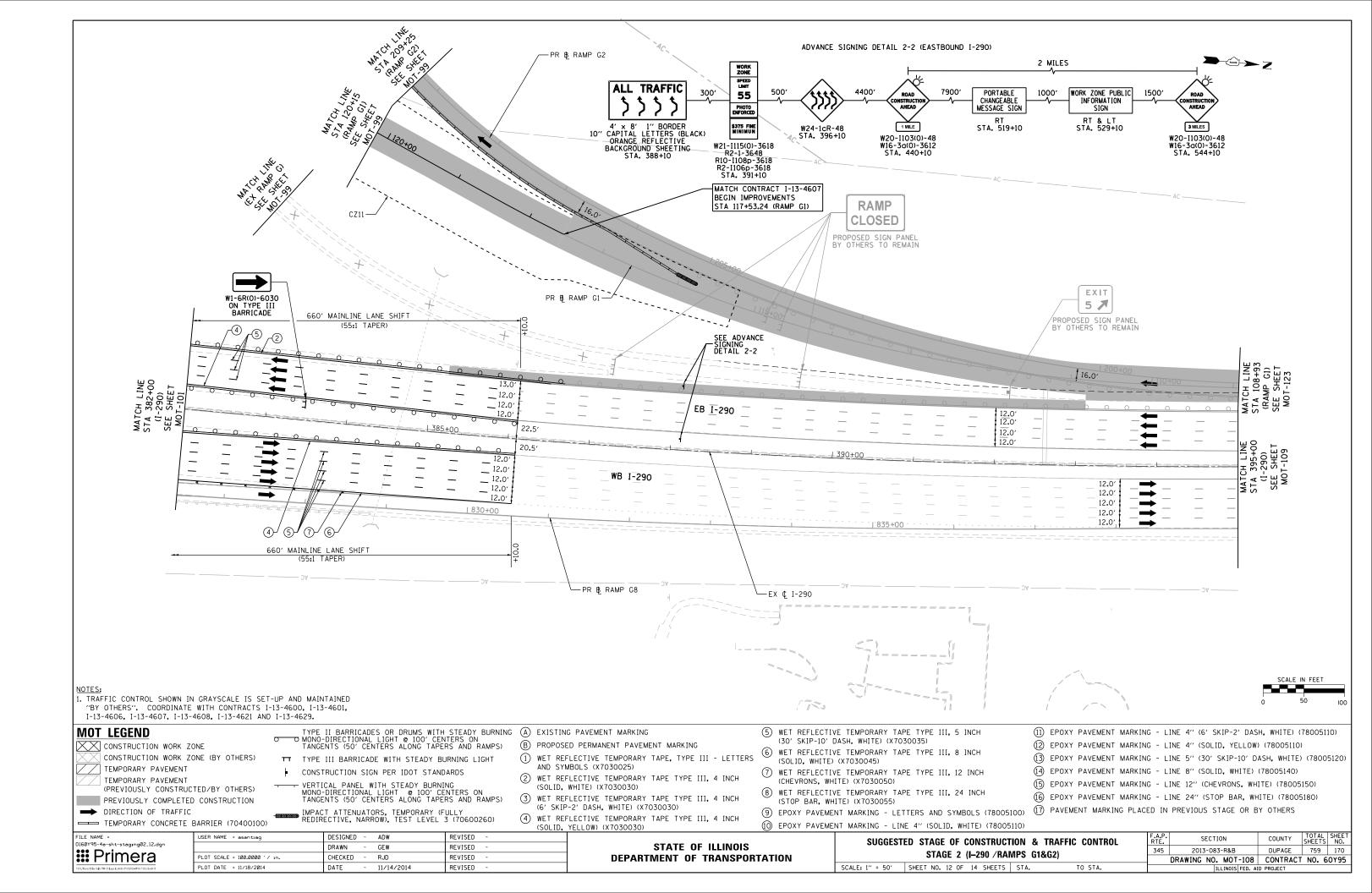
ILLINOIS FED. AID PROJECT

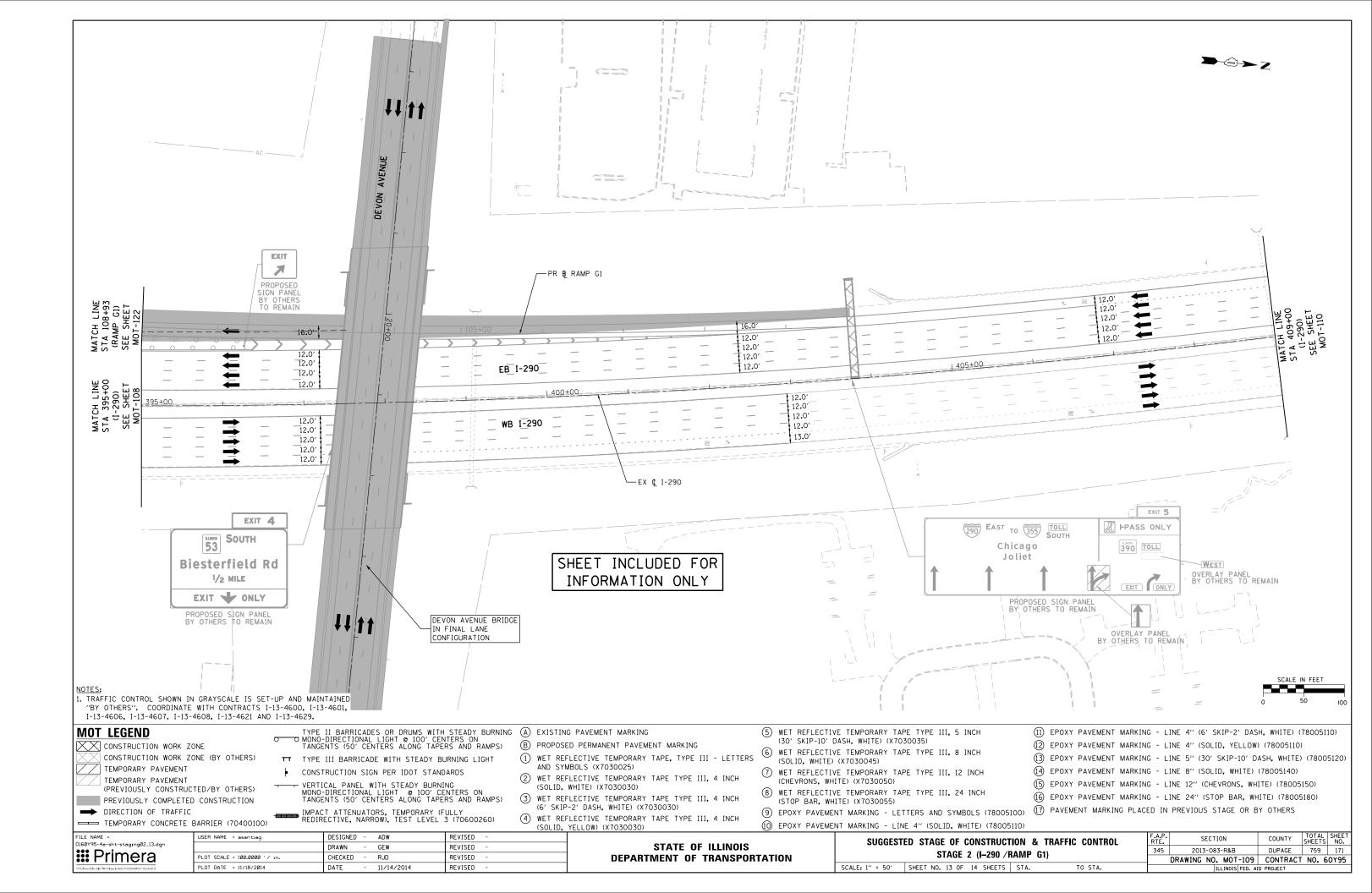
TO STA.

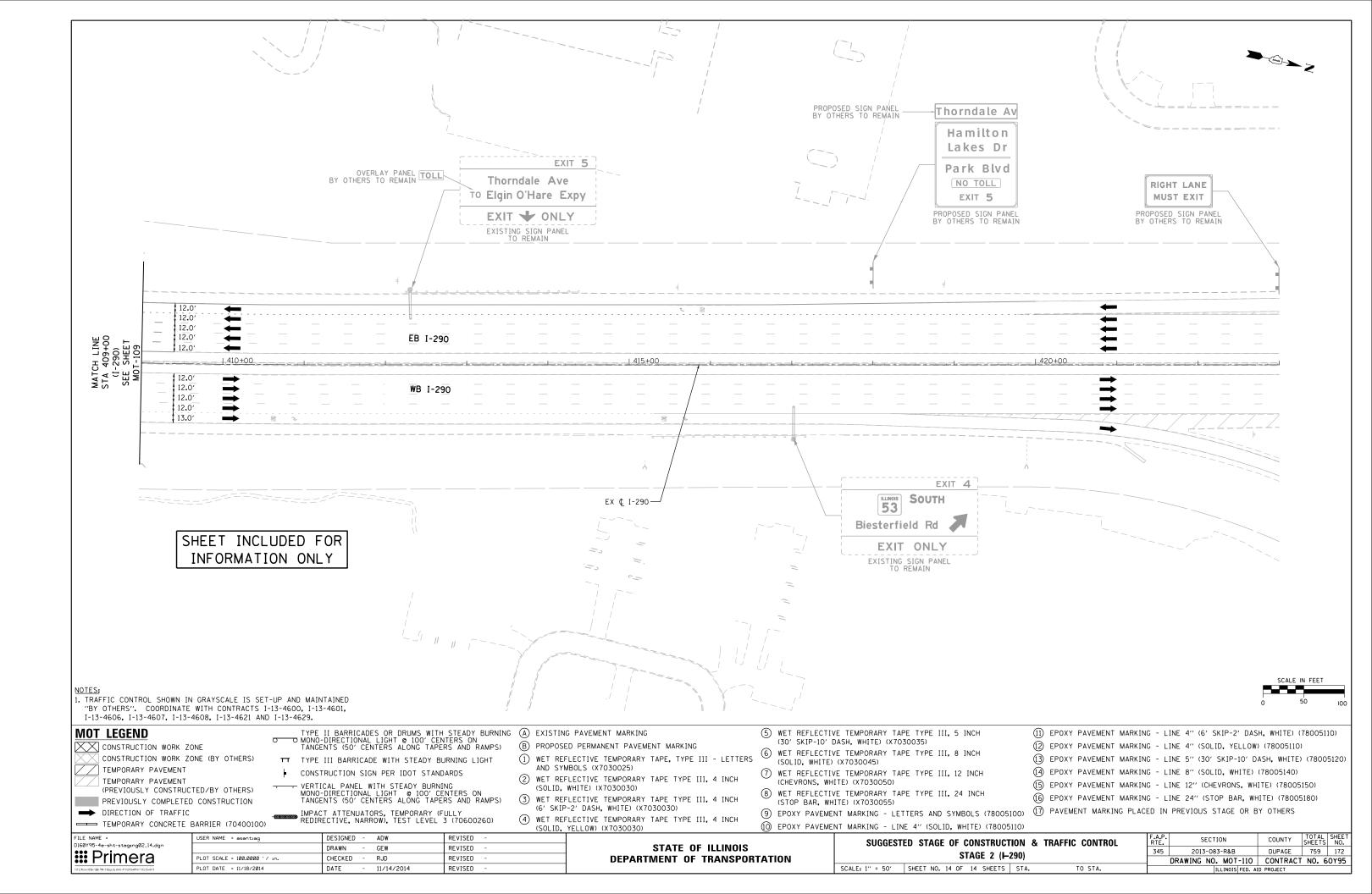


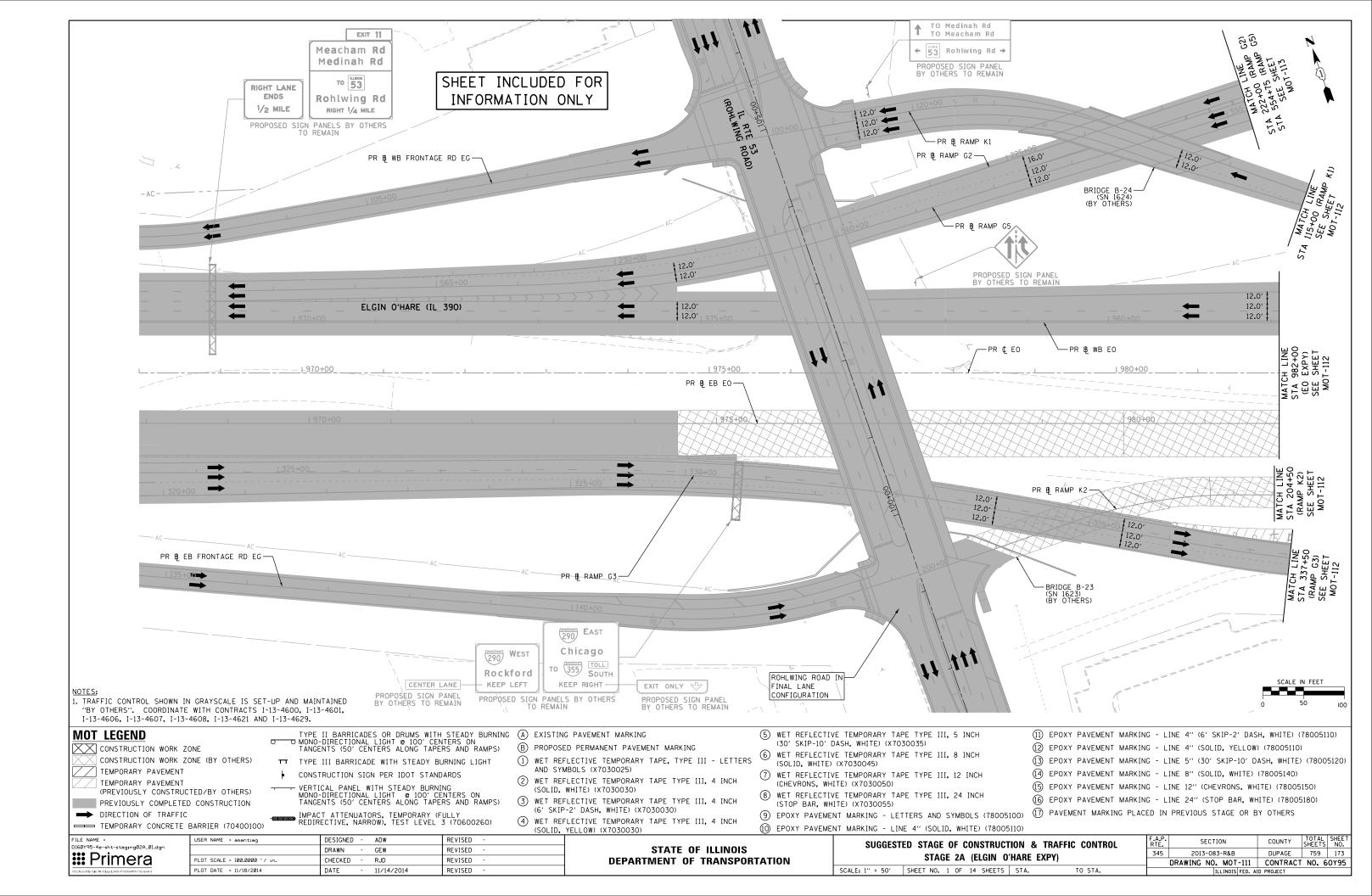


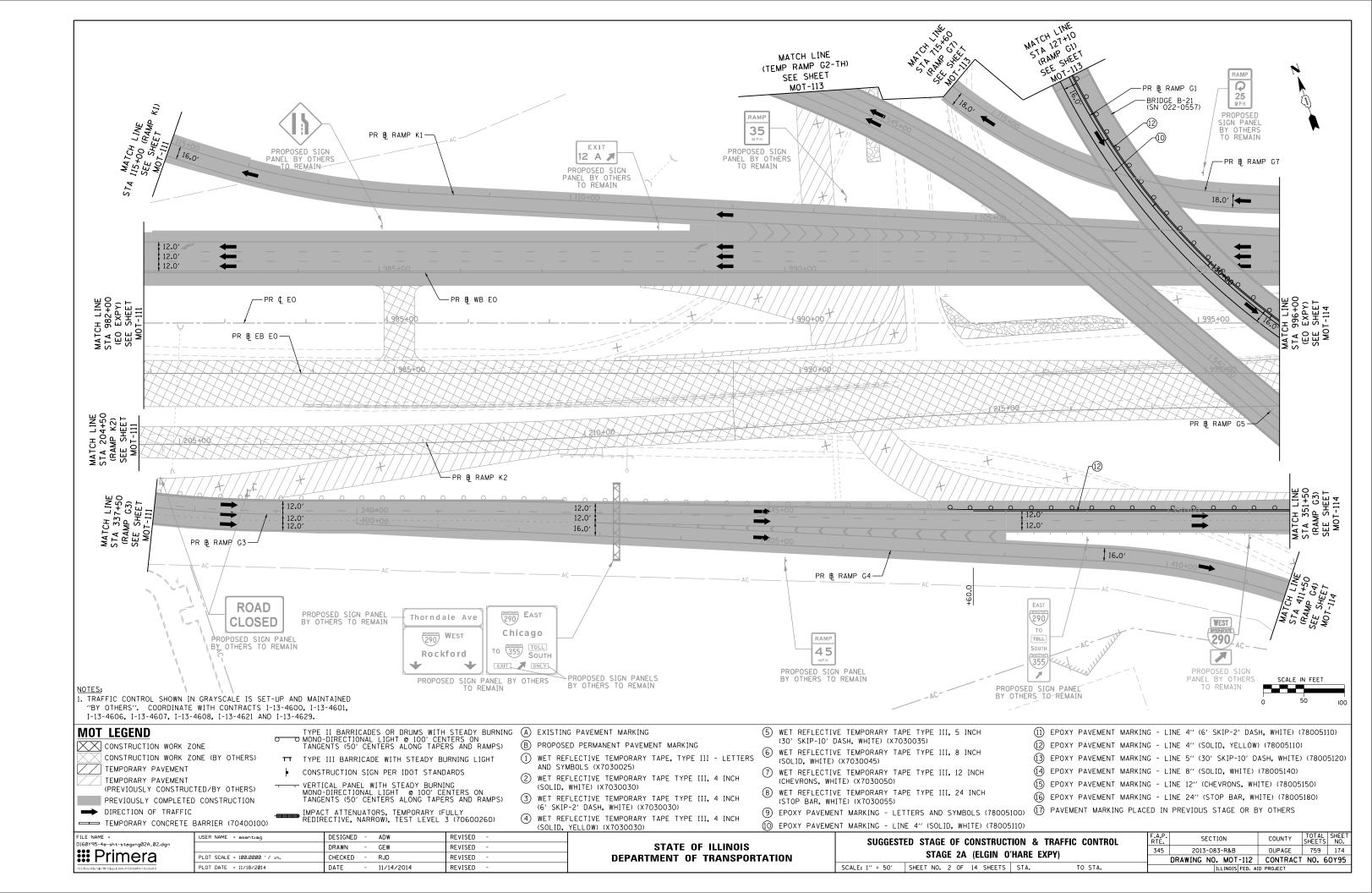


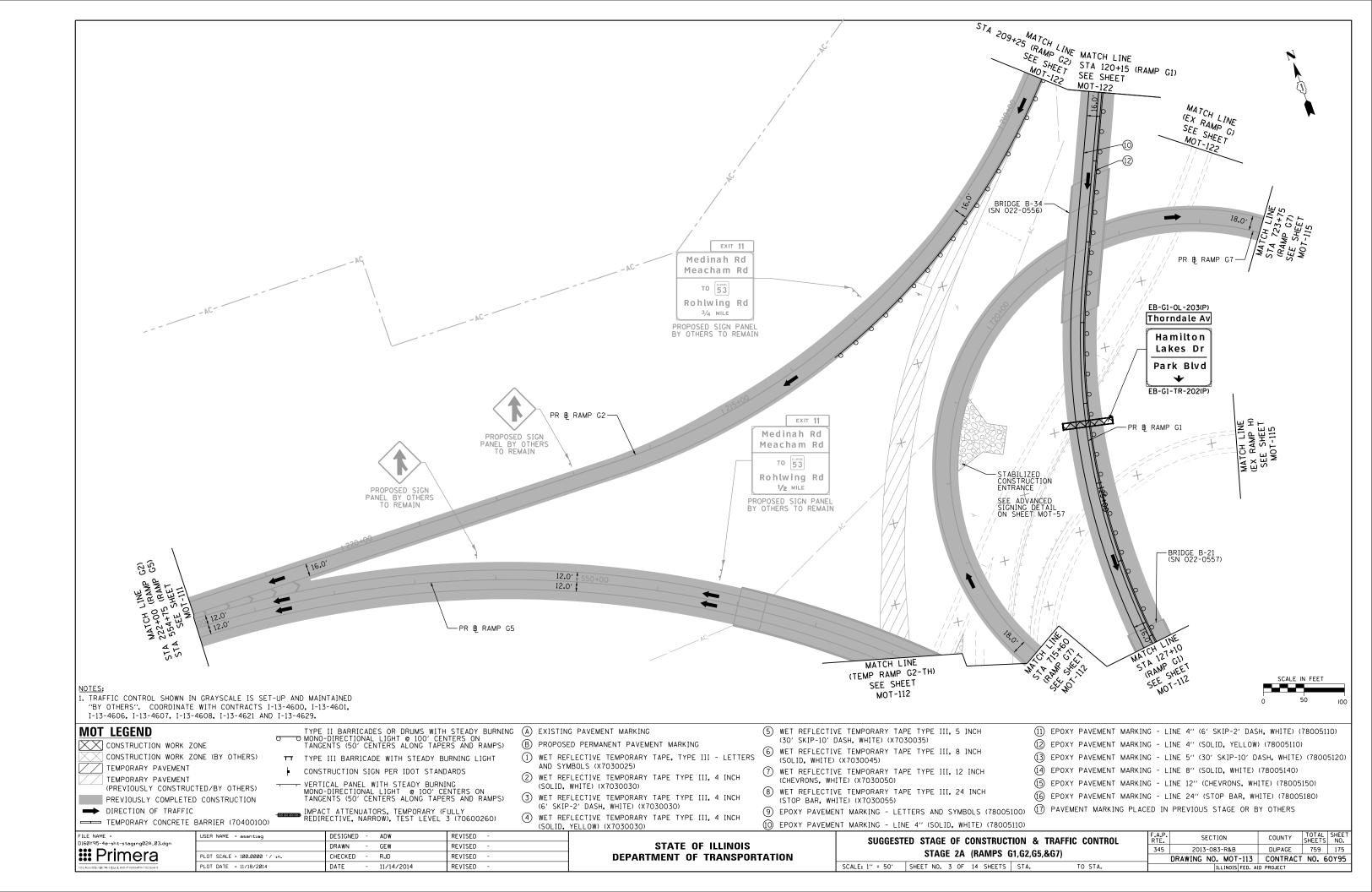


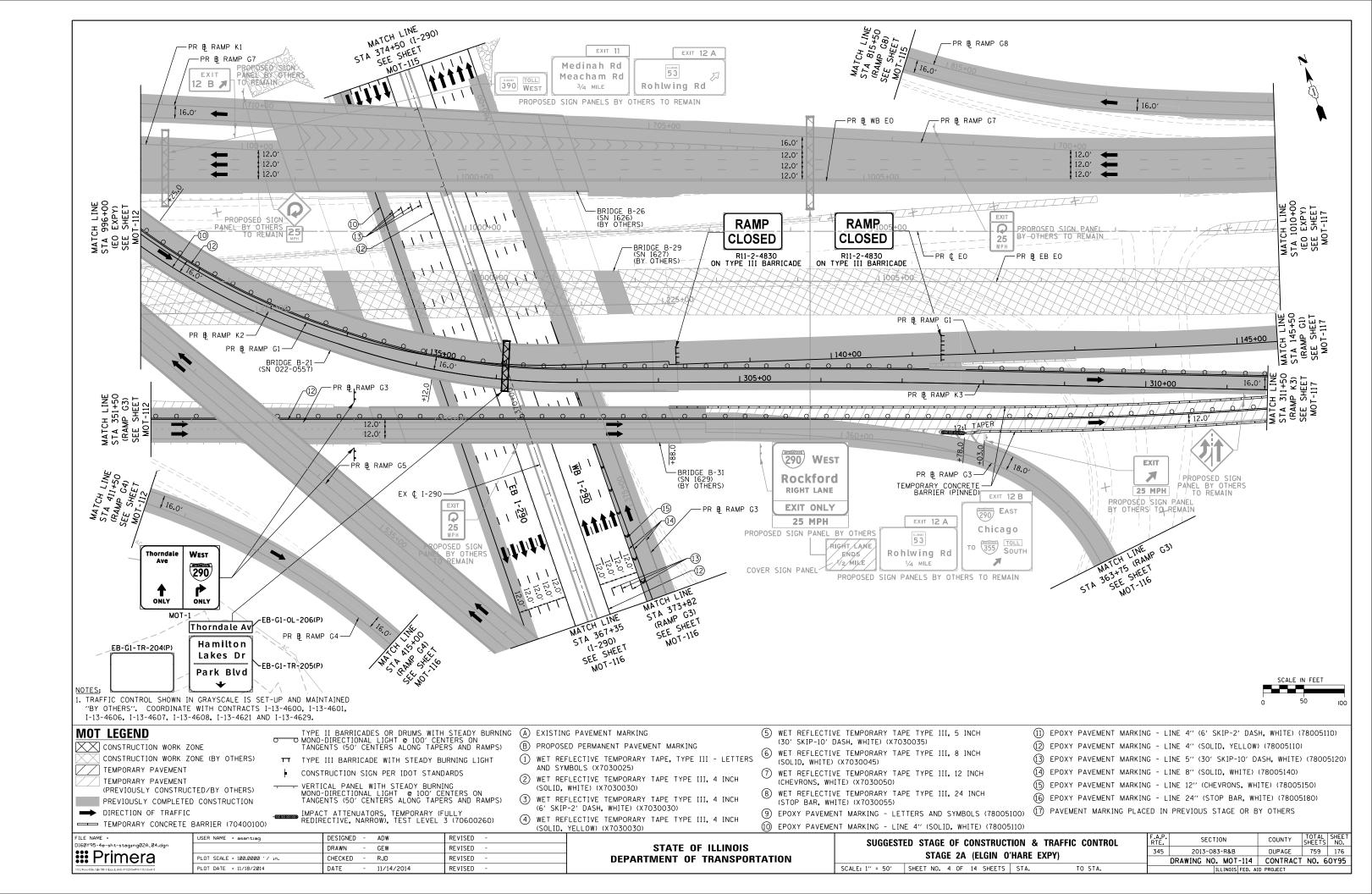


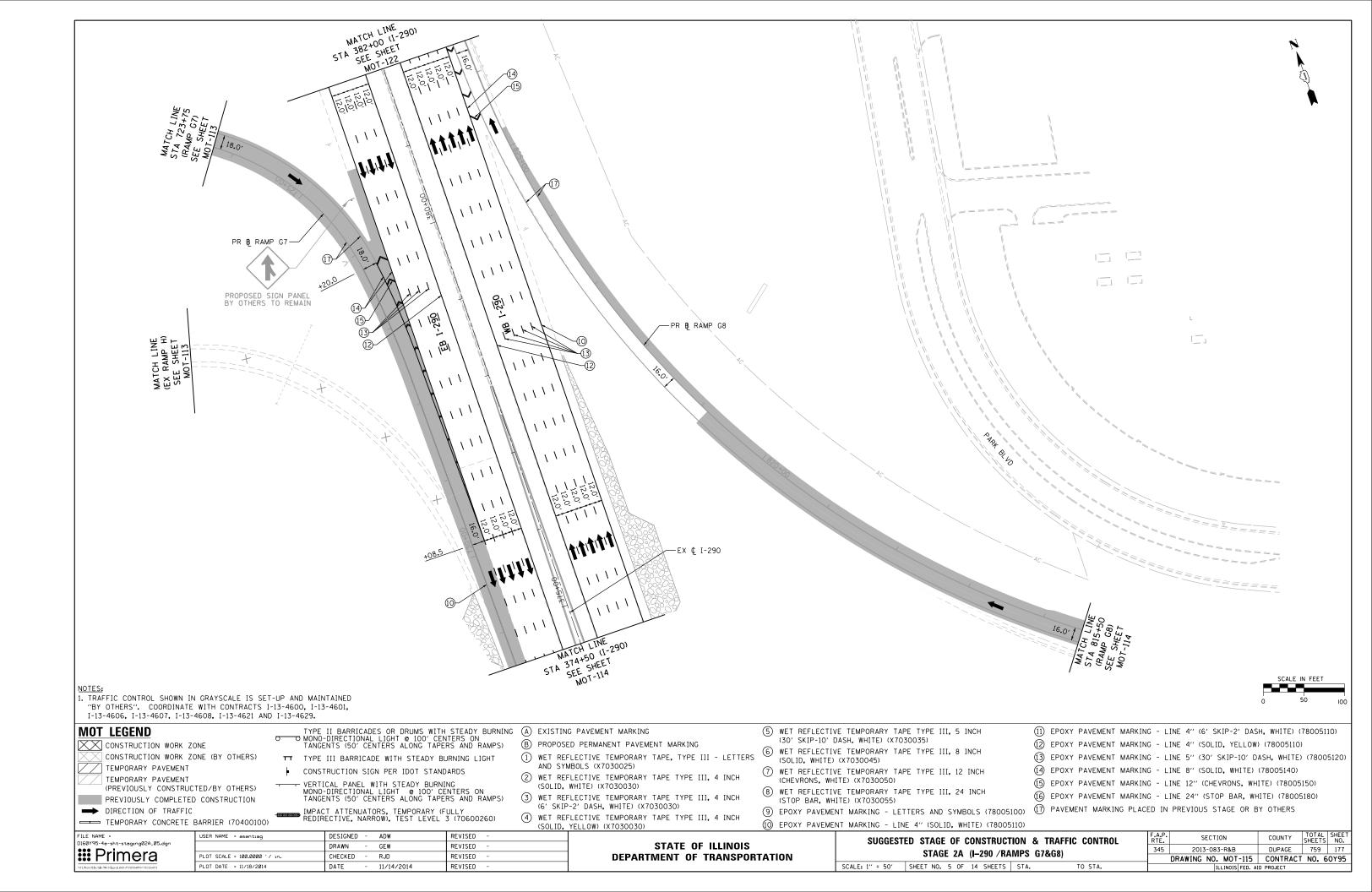


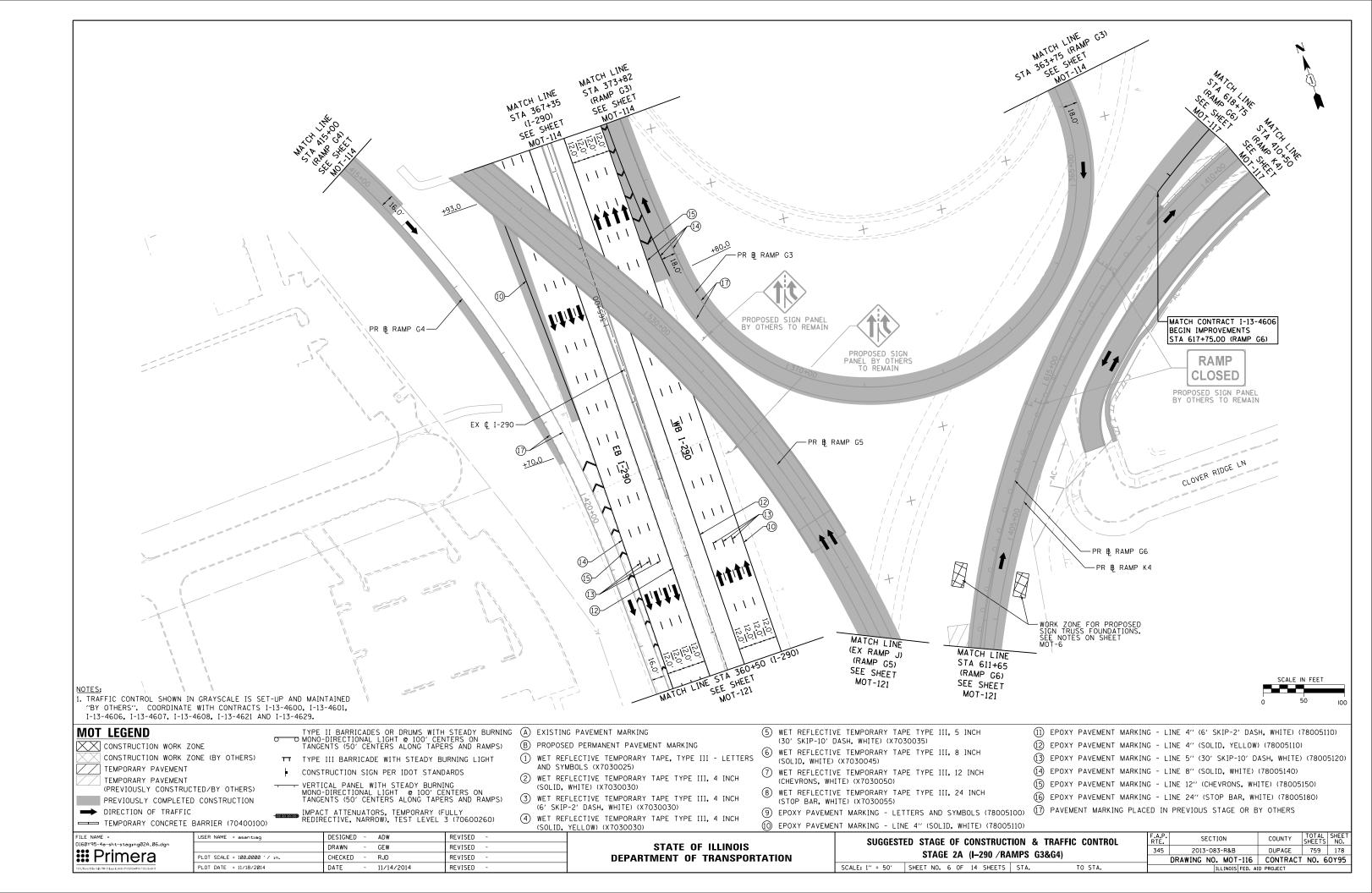


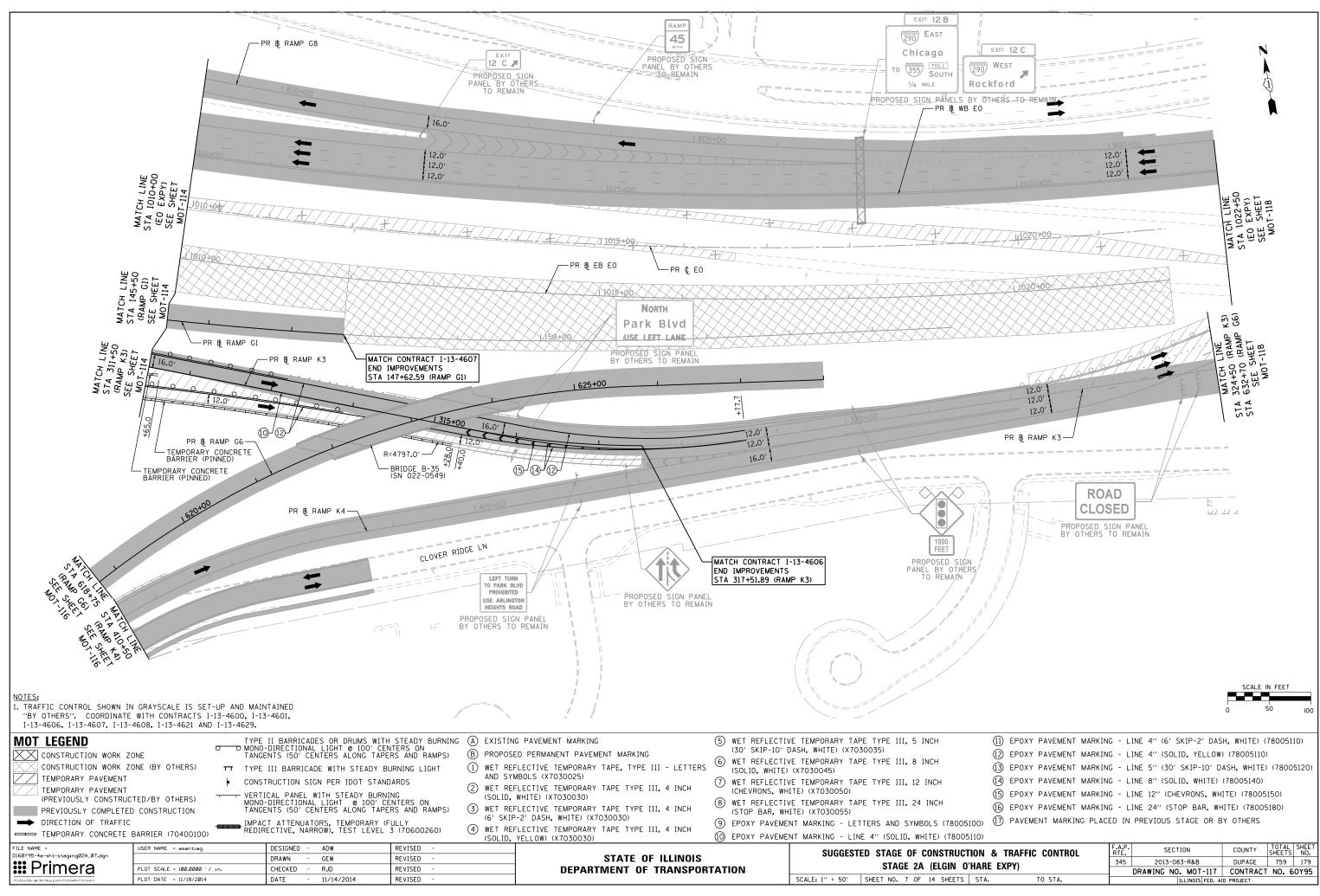


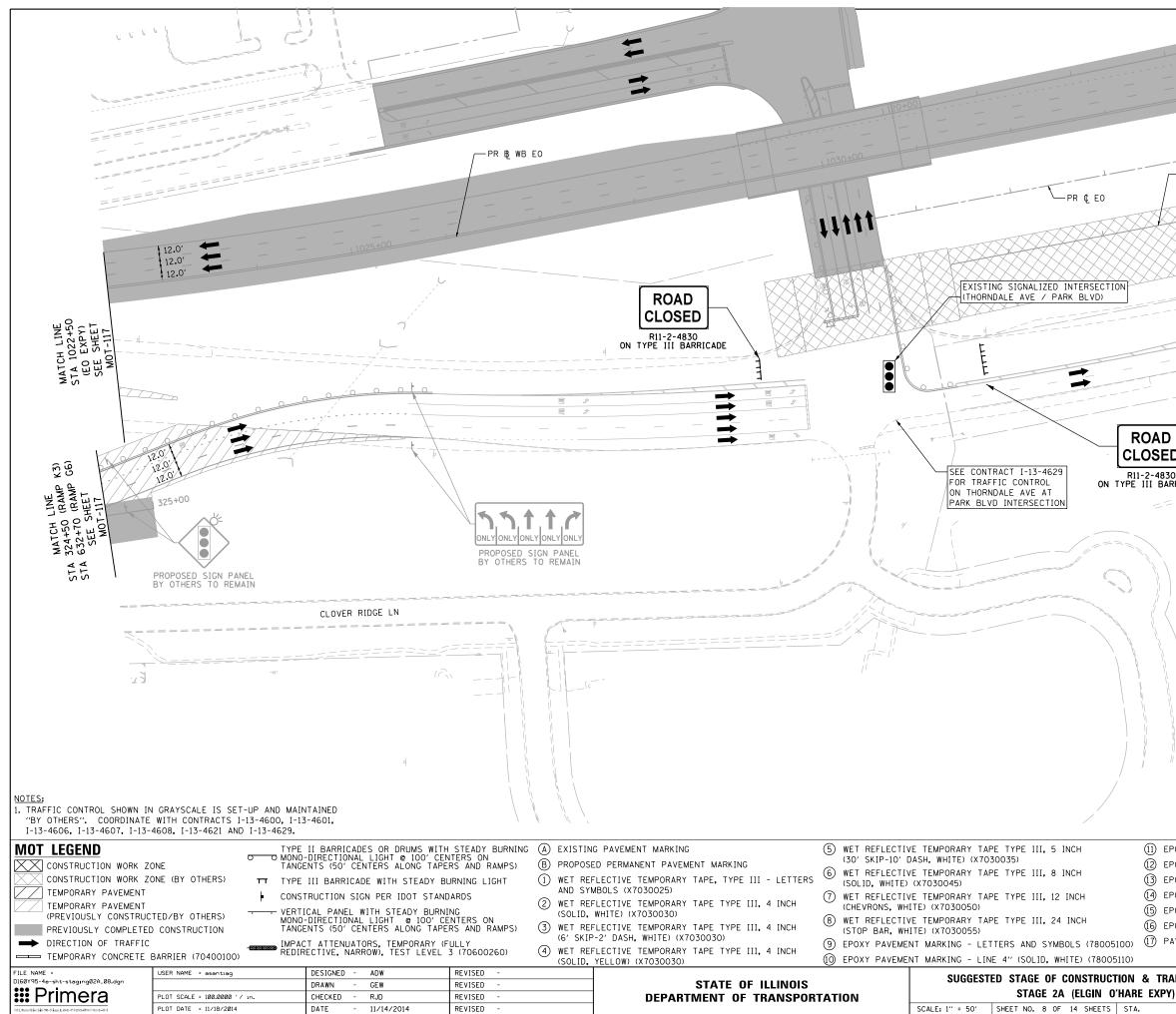










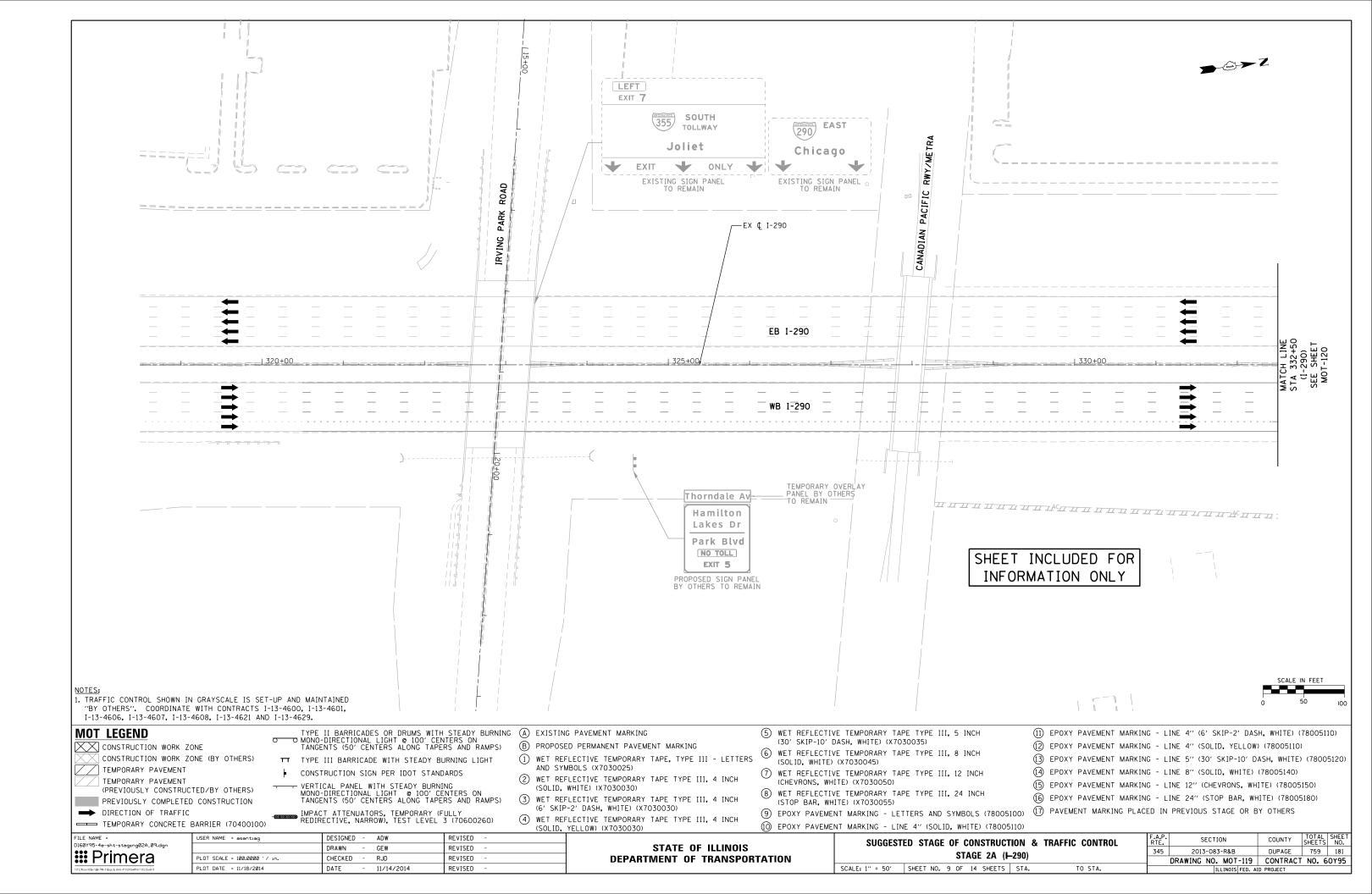


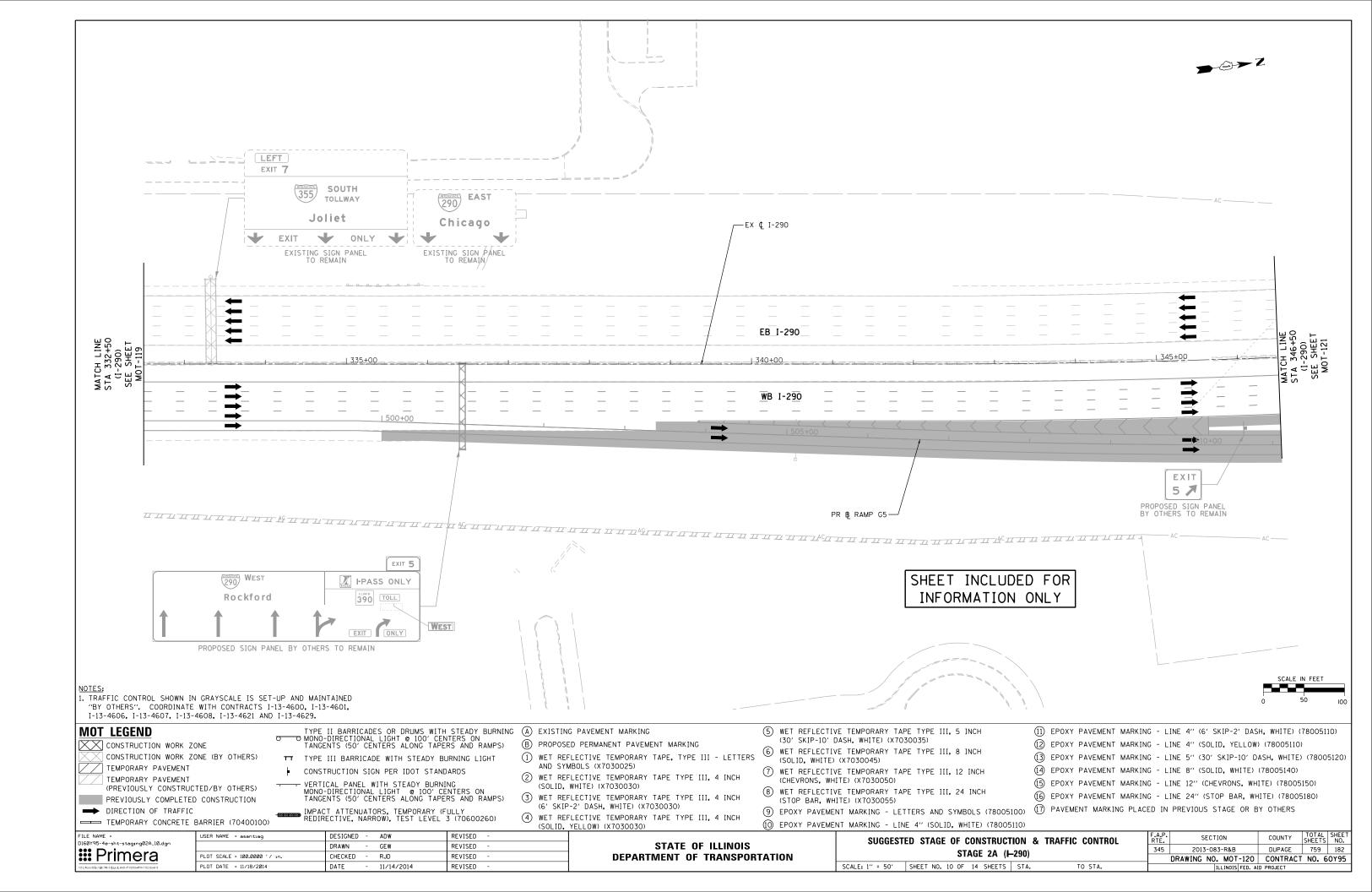
D5100) (1) PAVEMENT MARKING PLACE 05110) CTION & TRAFFIC CONTROL O'HARE EXPY)	F.A.P. RTE. 345	PREVIOUS STAGE OR B SECTION 2013-083-R&B DRAWING NO MOT-118	Y OTHERS
 EPOXY PAVEMENT MARKING 	G - L1 G - L1 G - L1	INE 4" (SOLID, YELLOW INE 5" (30' SKIP-10' D. INE 8" (SOLID, WHITE)) (78005110) ASH, WHITE) (78005120) (78005140)
			SCALE IN FEET
ROAD CLOSED RII-2-4830 TYPE III BARRICADE			
TION			
PR BEBEO		<u>35+00</u>	
	110	35+00	X

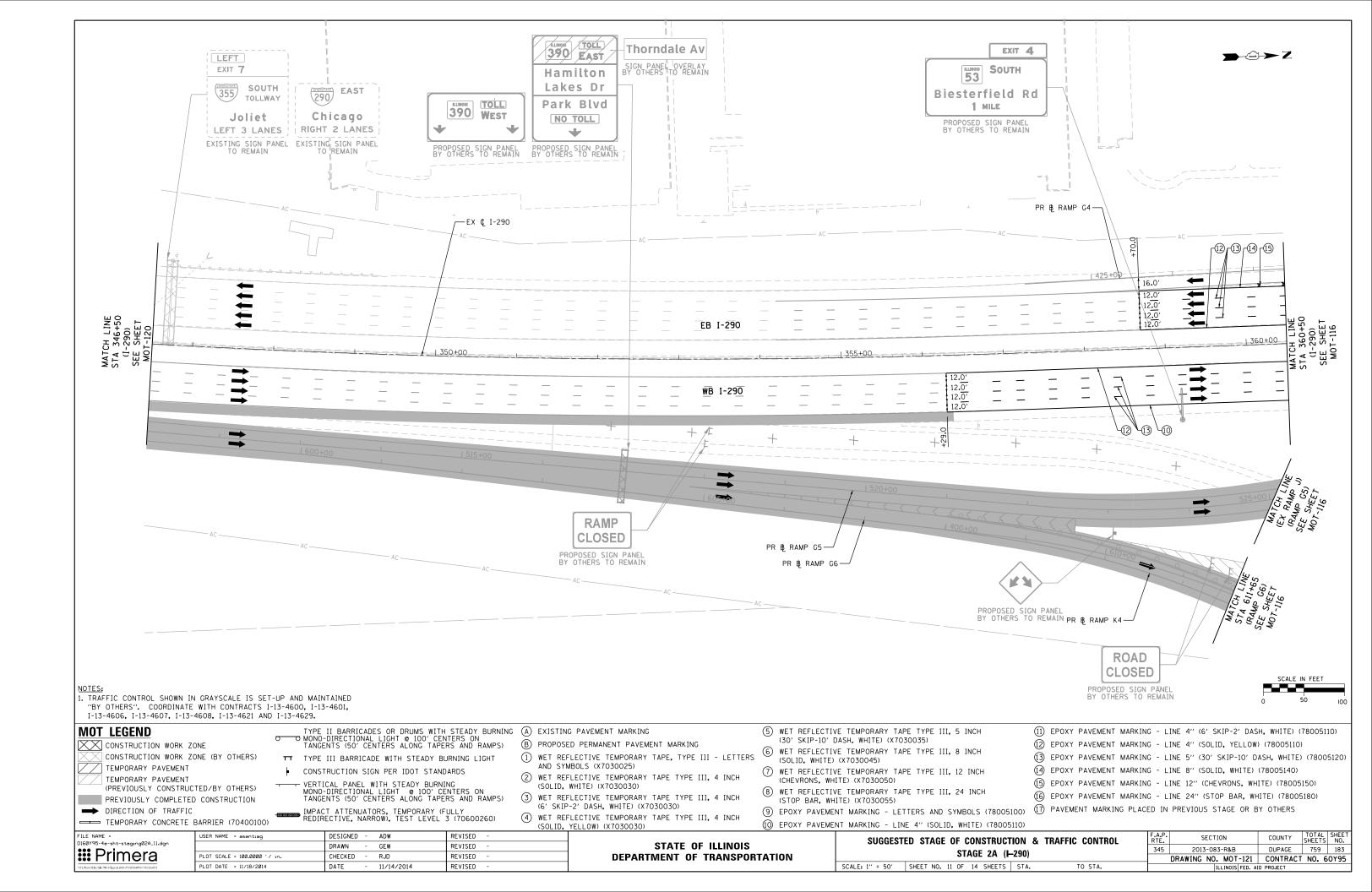
DRAWING NO. MOT-118 CONTRACT NO. 60Y95

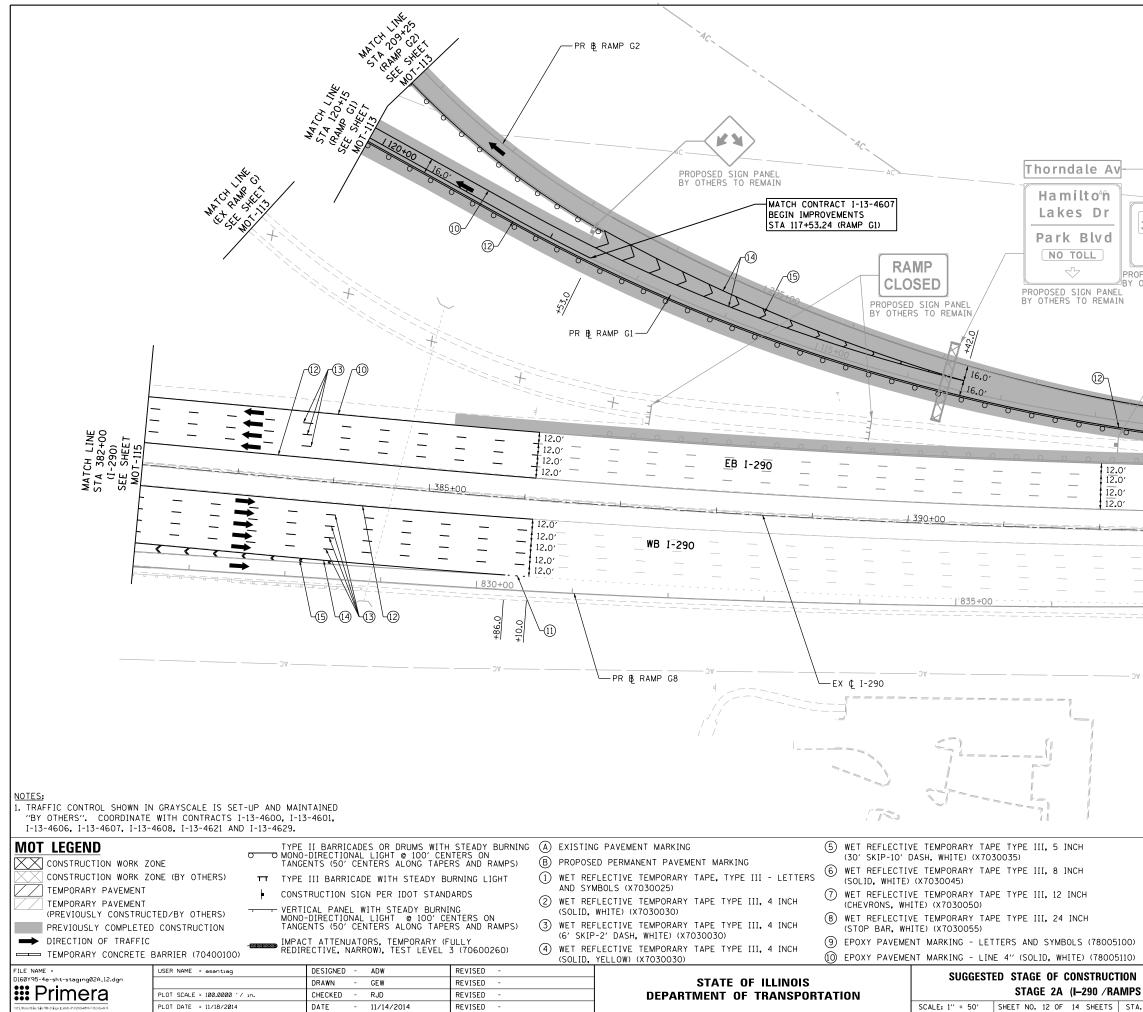
ILLINOIS FED. AID PROJECT

TO STA.



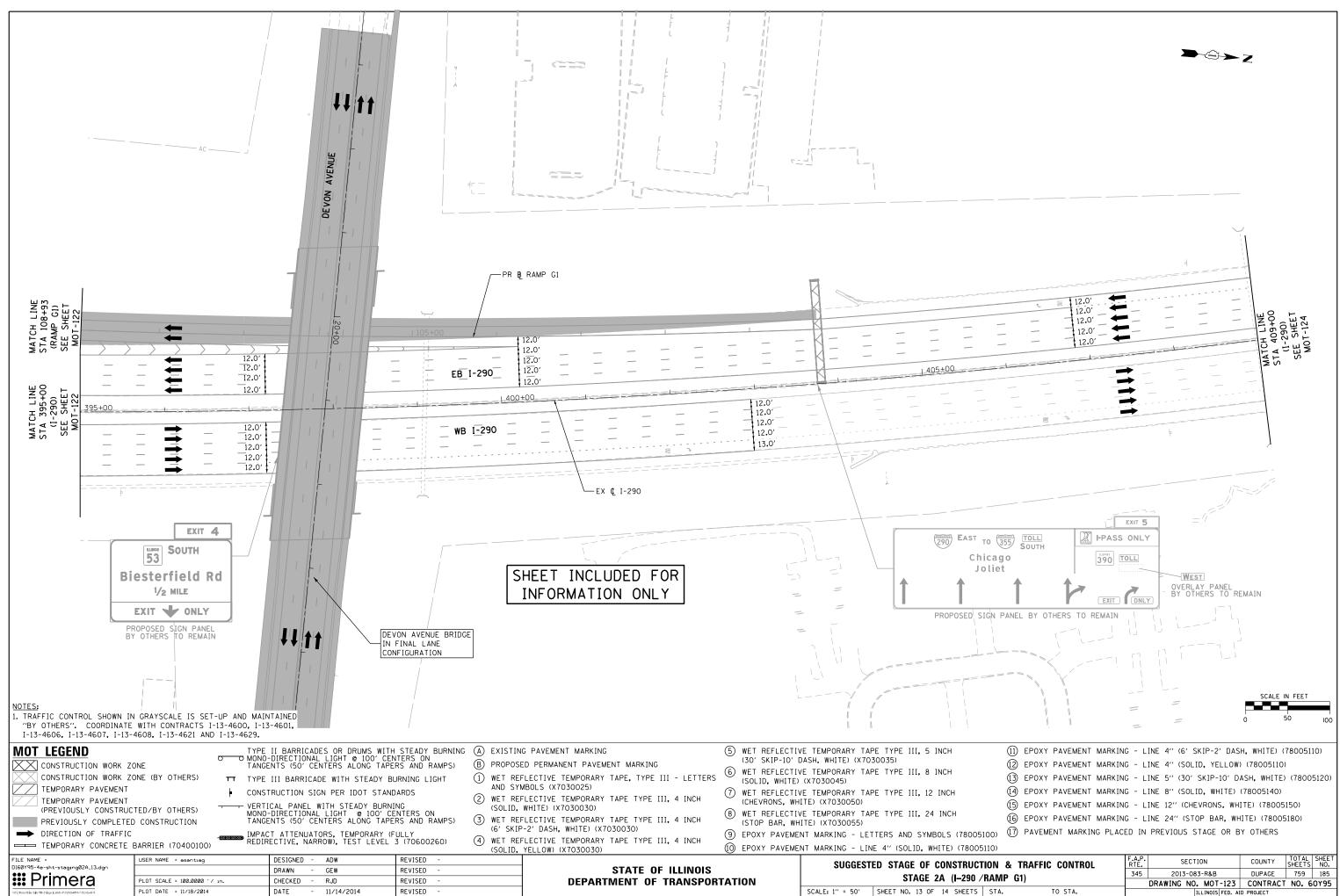




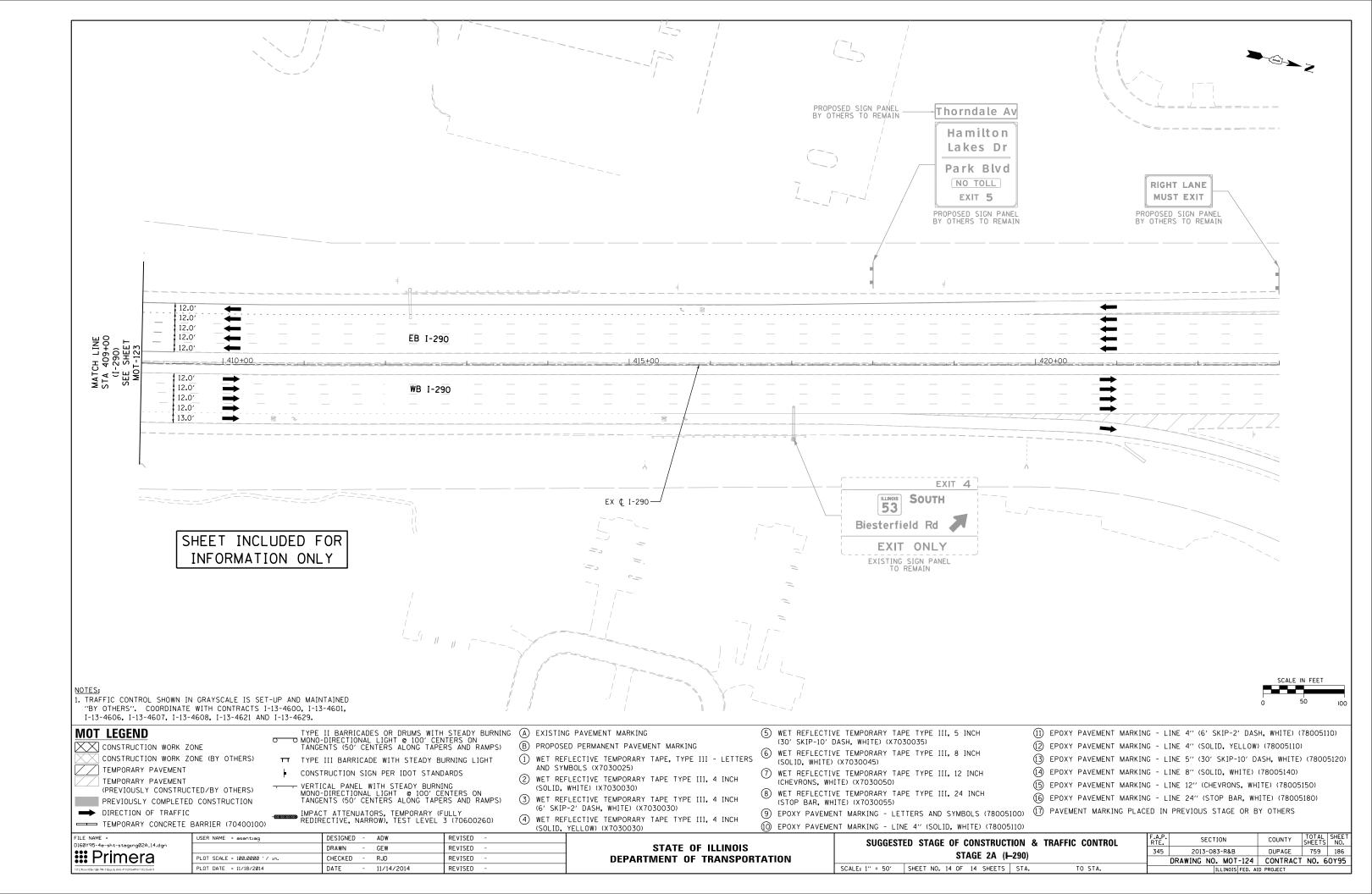


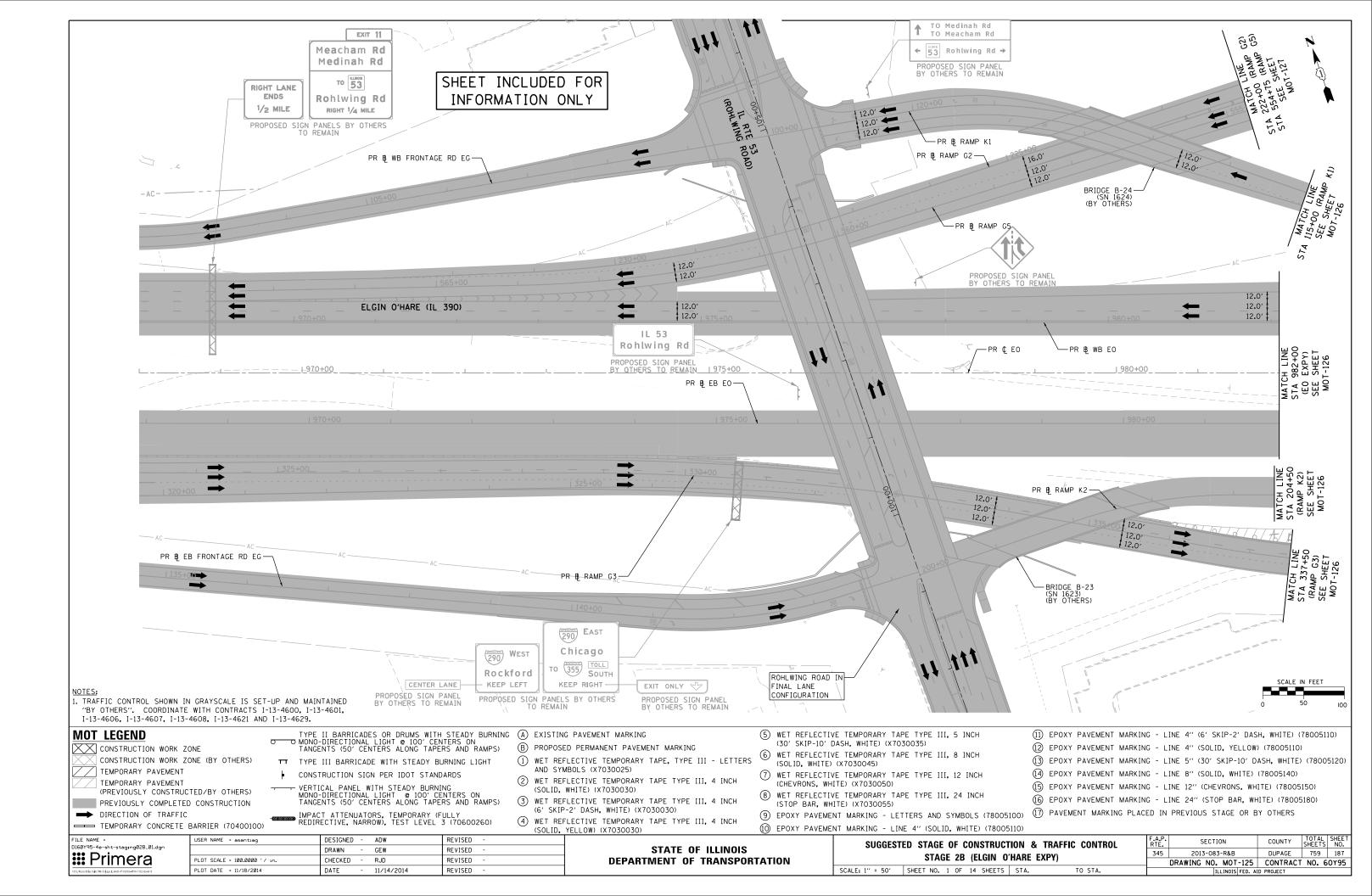
BY OTHERS TO REMAIN BY OTHERS TO REMAIN BY OTHERS TO REMAIN BY OTHERS TO REMAIN FORDOSED SIGN PANEL BY OTHERS TO REMAIN FORDOSED SIGN PANEL SIGNED SIGNE SIGNE SIGNE SIGNE SIGNE SIGNE SIGNE SIGNE BY OTHERS TO REMAIN FORD PANEL SIGNE SIGNE SIGNE SIGNE SIGNE SIGNE S		
BY OTHERS TO REMAIN BY OTHERS TO REMAIN BY OTHERS TO REMAIN BY OTHERS TO REMAIN COMPOSED SIGN PAREL BY OTHERS TO REMAIN COMPOSED SIGN PAREL COMPOSED SIGN PAREL		
BY OTHERS TO REMAIN BY OTHERS TO REMAIN BY OTHERS TO REMAIN BY OTHERS TO REMAIN COMPOSED SIGN PAREL BY OTHERS TO REMAIN COMPOSED SIGN PAREL COMPOSED SIGN PAREL		
AC PROPOSED SIGN PANEL BY OTHERS TO REMAIN AN EXAMPLE BY OTHERS TO REMAIN AN EXAMPLE PROPOSED SIGN PANEL BY OTHERS TO REMAIN AN EXAMPLE BY OTHERS TO REMAIN AND BY OTHERS BY	PROPOSED SIGN PANEL BY OTHERS TO REMAIN	
(1) EPOXY PAVEMENT MARKING - LINE 4" (SOLID, YELLOW) (TBOOSILO) (2) POXY PAVEMENT MARKING - LINE 4" (SOLID, YELLOW) (TBOOSILO) (2) POXY PAVEMENT MARKING - LINE 4" (SOLID, YELLOW) (TBOOSILO) (2) POXY PAVEMENT MARKING - LINE 4" (SOLID, YELLOW) (TBOOSILO) (3) EPOXY PAVEMENT MARKING - LINE 4" (SOLID, YELLOW) (TBOOSILO) (4) EPOXY PAVEMENT MARKING - LINE 4" (SOLID, YELLOW) (TBOOSILO) (5) EPOXY PAVEMENT MARKING - LINE 5" (30' SKIP-10' DASH, WHITE) (TBOOSILO) (6) EPOXY PAVEMENT MARKING - LINE 5" (30' SKIP-10' DASH, WHITE) (TBOOSILO) (6) EPOXY PAVEMENT MARKING - LINE 5" (30' SKIP-10' DASH, WHITE) (TBOOSILO) (7) EPOXY PAVEMENT MARKING - LINE 5" (30' SKIP-10' DASH, WHITE) (TBOOSILO) (6) EPOXY PAVEMENT MARKING - LINE 5" (30' SKIP-10' DASH, WHITE) (TBOOSILO) (7) PAVEMENT MARKING - LINE 5" (30' SKIP-10' DASH, WHITE) (TBOOSILO) (6) EPOXY PAVEMENT MARKING - LINE 5" (30' SKIP-10' DASH, WHITE) (TBOOSILO) (7) PAVEMENT MARKING - LINE 5" (30' SKIP-10' DASH, WHITE) (TBOOSILO) (7) PAVEMENT MARKING - LINE 5" (30' SKIP-10' DASH, WHITE) (TBOOSILO) (7) PAVEMENT MARKING - LINE 5" (30' SKIP-10' DASH, WHITE) (TBOOSILO) (7) PAVEMENT MARKING - LINE 5" (30' SKIP-10' DASH, WHITE) (TBOOSILO) (7) PAVEMENT MARKING - LINE 5" (30' SKIP-10' DASH, WHITE) (TBOOSILO) (7) PAVEMENT MARKING - LINE 5" (30' SKIP-10' DASH, WHITE) (TBOOSILO) (7) PAVEMENT MARKING - LINE 5" (30' SKIP-10' DASH, WHITE) (TBOOSILO) (7) PAVEMENT MARKING PLACED IN PREVIOUS STAGE OR BY OTHERS (7) DASH, WHITE) (700 DASH) (7) DAY PAVEMENT MARKING PLACED IN PREVIOUS STAGE OR BY OTHERS (7) DAY PAVEMENT MARKING PLACED IN PREVIOUS STAGE OR BY OTHERS (7) DAY PAVEMENT MARKING PLACED IN PREVIOUS STAGE OR BY OTHERS (7) DAY PLOY CONTROL (7) DAY PLOY CONTROL (7) DAY PAVEMENT MARKING CAUGH ON CONT-122 (CONTROL CONTROL (7) DAY PLOY C	PROPOSED SIGN PANEL BY OTHERS TO REMAIN	AC
$\frac{12.0'}{2.0'}$ $\frac{12.0'}{2.0'}$ $\frac{12.0'}{12.0'}$ $\frac{12.0'}{12.$	PROPOSED SIGN PANEL BY OTHERS TO REMAIN	
$\begin{array}{c c c c c c c c c c c c c c c c c c c $	000	ATCH LINE MATCH LINE STA 108+93 (RAMP C1) SEE SHEET MOT-123
12.0' $12.0'$ 100 10	2.0' 2.0' 2.0'	
12.0' $12.0'$ 100 10		MATCH LI MATCH LI CI - 290) CI - 290) SEE SHEE MOT-123
(1) EPOXY PAVEMENT MARKING - LINE 4" (6' SKIP-2' DASH, WHITE) (78005110) $(2) EPOXY PAVEMENT MARKING - LINE 4" (SOLID, YELLOW) (78005110)$ $(3) EPOXY PAVEMENT MARKING - LINE 4" (SOLID, YELLOW) (78005110)$ $(3) EPOXY PAVEMENT MARKING - LINE 5" (30' SKIP-10' DASH, WHITE) (78005120)$ $(4) EPOXY PAVEMENT MARKING - LINE 8" (SOLID, WHITE) (78005140)$ $(5) EPOXY PAVEMENT MARKING - LINE 12" (CHEVRONS, WHITE) (78005150)$ $(6) EPOXY PAVEMENT MARKING - LINE 12" (CHEVRONS, WHITE) (78005150)$ $(6) EPOXY PAVEMENT MARKING - LINE 24" (STOP BAR, WHITE) (78005180)$ $(7) PAVEMENT MARKING PLACED IN PREVIOUS STAGE OR BY OTHERS$ $(5)110)$ $CTION & TRAFFIC CONTROL$ $FAP: SECTION COUNTY SIGNAL FAPETS (1862) (7) PAVEMENT PAVEMENT PLACED IN PREVIOUS STAGE OR BY OTHERS (5)110) CTION & TRAFFIC CONTROL FAP: SECTION COUNTY SIGNAL FAPETS (1862) (7) PAVEMENT PLACED PLACE P$	12.0'	
(1) EPOXY PAVEMENT MARKING - LINE 4" (6' SKIP-2' DASH, WHITE) (78005110) (2) EPOXY PAVEMENT MARKING - LINE 4" (SOLID, YELLOW) (78005110) (3) EPOXY PAVEMENT MARKING - LINE 5" (30' SKIP-10' DASH, WHITE) (78005120) (4) EPOXY PAVEMENT MARKING - LINE 5" (30' SKIP-10' DASH, WHITE) (78005120) (5) EPOXY PAVEMENT MARKING - LINE 5" (SOLID, WHITE) (78005140) (5) EPOXY PAVEMENT MARKING - LINE 8" (SOLID, WHITE) (78005150) (6) EPOXY PAVEMENT MARKING - LINE 12" (CHEVRONS, WHITE) (78005180) (6) EPOXY PAVEMENT MARKING - LINE 24" (STOP BAR, WHITE) (78005180) (7) PAVEMENT MARKING PLACED IN PREVIOUS STAGE OR BY OTHERS 051100 CTION & TRAFFIC CONTROL FAPP: SECTION COUNTY RAMPS G1&G2) DRAWING NO. MOT-122	, JA	——— ¥C ————
(1) EPOXY PAVEMENT MARKING - LINE 4" (6' SKIP-2' DASH, WHITE) (78005110) (2) EPOXY PAVEMENT MARKING - LINE 4" (SOLID, YELLOW) (78005110) (3) EPOXY PAVEMENT MARKING - LINE 5" (30' SKIP-10' DASH, WHITE) (78005120) (4) EPOXY PAVEMENT MARKING - LINE 5" (30' SKIP-10' DASH, WHITE) (78005120) (5) EPOXY PAVEMENT MARKING - LINE 5" (SOLID, WHITE) (78005140) (5) EPOXY PAVEMENT MARKING - LINE 8" (SOLID, WHITE) (78005150) (6) EPOXY PAVEMENT MARKING - LINE 12" (CHEVRONS, WHITE) (78005180) (6) EPOXY PAVEMENT MARKING - LINE 24" (STOP BAR, WHITE) (78005180) (7) PAVEMENT MARKING PLACED IN PREVIOUS STAGE OR BY OTHERS 051100 CTION & TRAFFIC CONTROL FAPP: SECTION COUNTY RAMPS G1&G2) DRAWING NO. MOT-122		
(2) EPOXY PAVEMENT MARKING - LINE 4" (SOLID, YELLOW) (78005110) (3) EPOXY PAVEMENT MARKING - LINE 5" (30' SKIP-10' DASH, WHITE) (78005120) (4) EPOXY PAVEMENT MARKING - LINE 8" (SOLID, WHITE) (78005140) (5) EPOXY PAVEMENT MARKING - LINE 8" (SOLID, WHITE) (78005150) (6) EPOXY PAVEMENT MARKING - LINE 12" (CHEVRONS, WHITE) (78005150) (6) EPOXY PAVEMENT MARKING - LINE 24" (STOP BAR, WHITE) (78005180) (7) PAVEMENT MARKING PLACED IN PREVIOUS STAGE OR BY OTHERS 051100 CTION & TRAFFIC CONTROL FAP: SECTION COUNTY SHEETS MARKING G1&G2) DRAWING NO. MOT-122		
CTION & TRAFFIC CONTROL RTE. SECTION COUNT SHEETS NO. RAMPS G1&G2) 345 2013-083-R&B DUPAGE 759 184 DRAWING NO. MOT-122 CONTRACT NO. 60Y95	 2 EPOXY PAVEMENT MARKIN 13 EPOXY PAVEMENT MARKIN 14 EPOXY PAVEMENT MARKIN 15 EPOXY PAVEMENT MARKIN 16 EPOXY PAVEMENT MARKIN 	G - LINE 4" (SOLID, YELLOW) (78005110) G - LINE 5" (30' SKIP-10' DASH, WHITE) (78005120) G - LINE 8" (SOLID, WHITE) (78005140) G - LINE 12" (CHEVRONS, WHITE) (78005150) G - LINE 24" (STOP BAR, WHITE) (78005180)
DRAWING NO. MOT-122 CONTRACT NO. 60Y95	CTION & TRAFFIC CONTROL	RTE. SECTION COUNTY SHEETS NO.
		DRAWING NO. MOT-122 CONTRACT NO. 60Y95

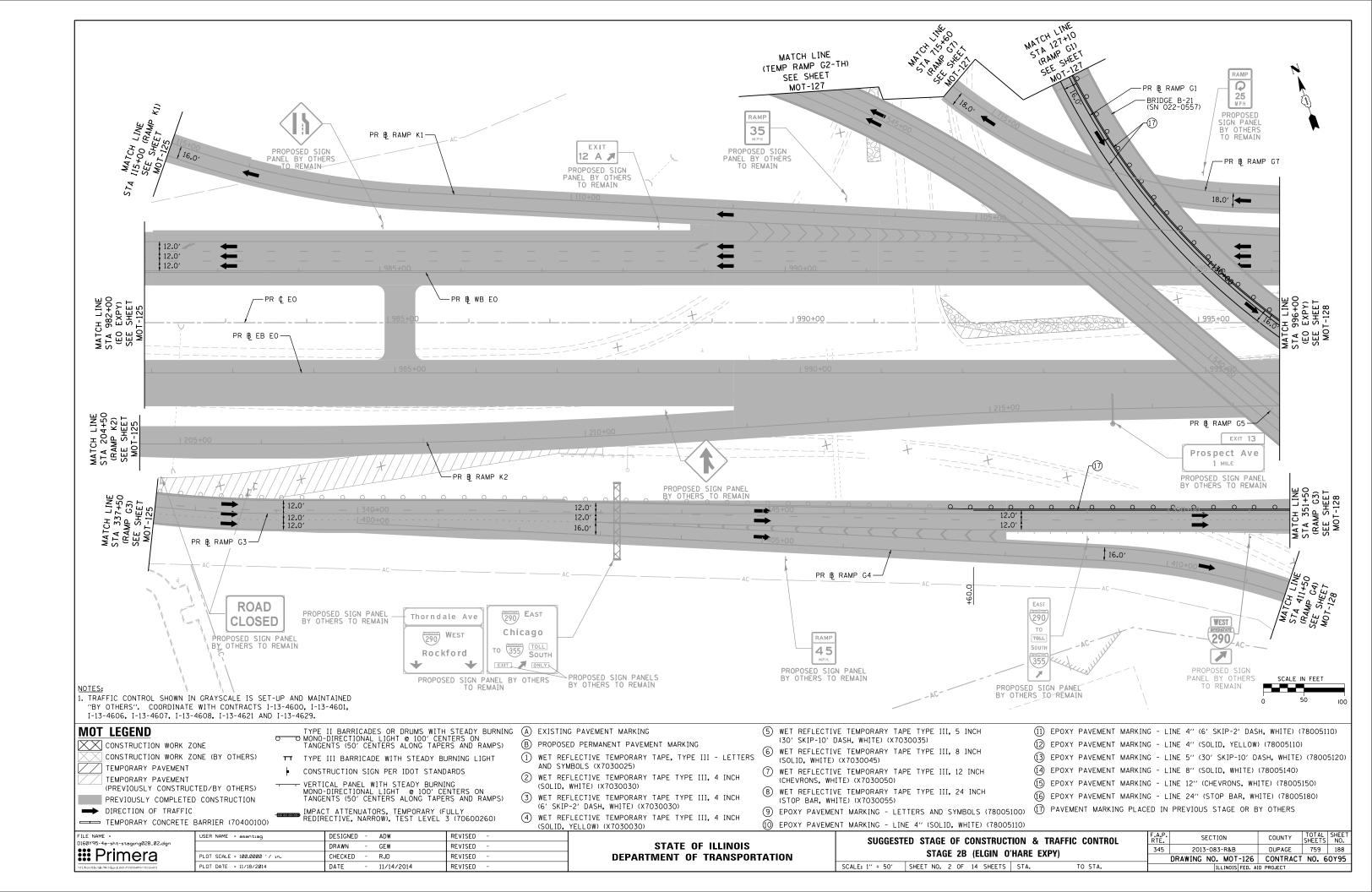
⋗⋲҈≻z

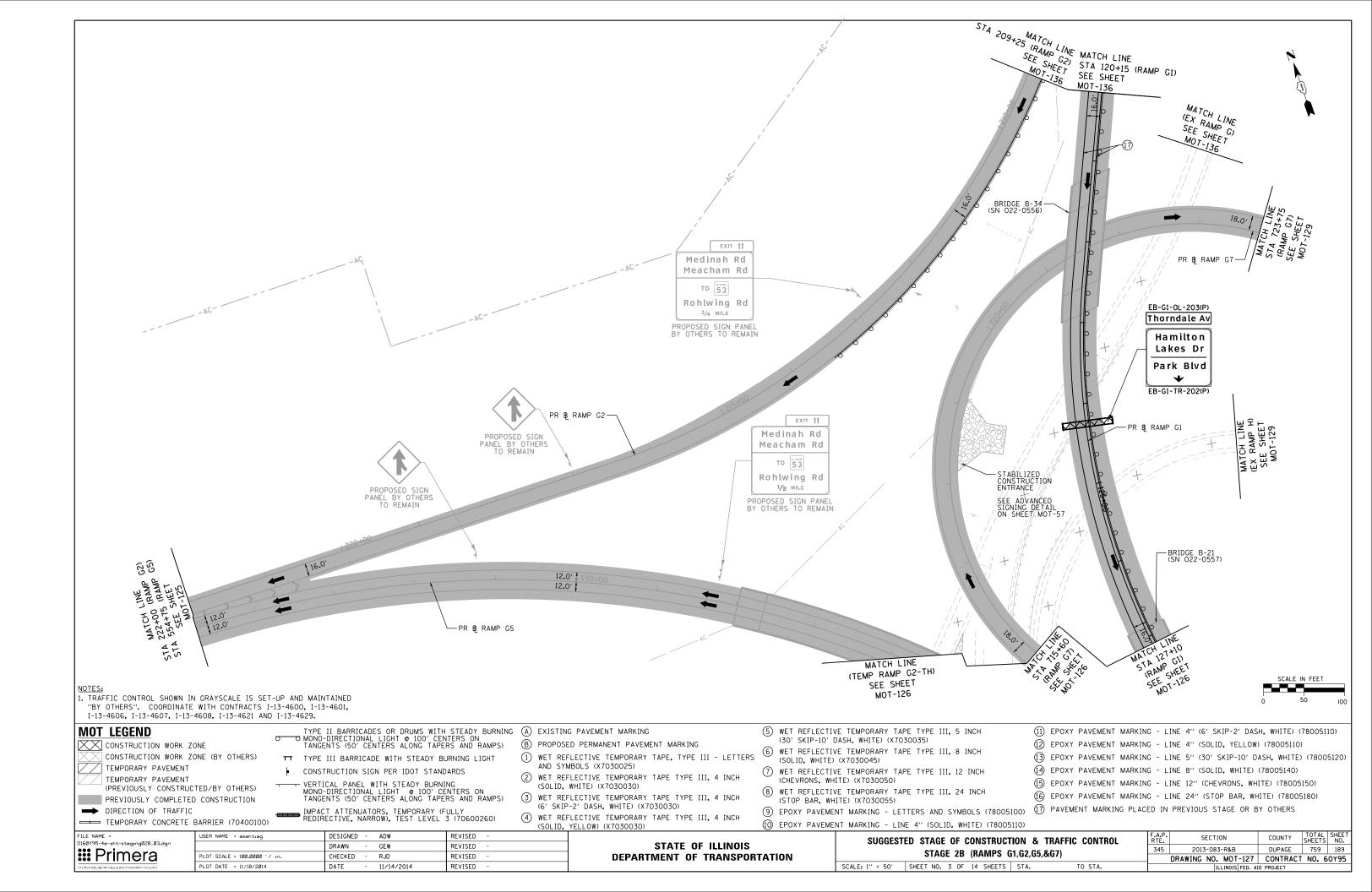


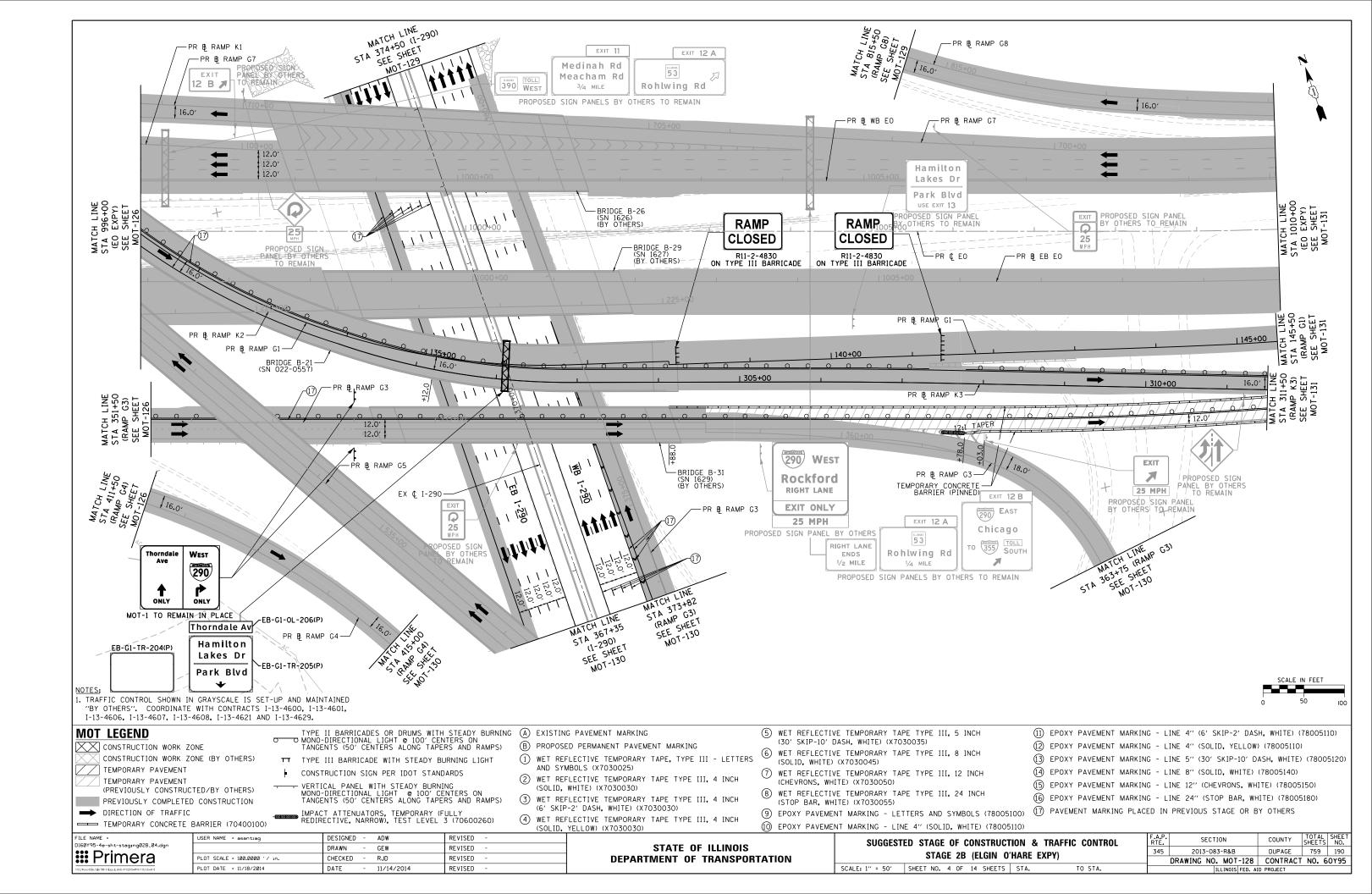
TO STA. ILLINOIS FED. AID PROJECT

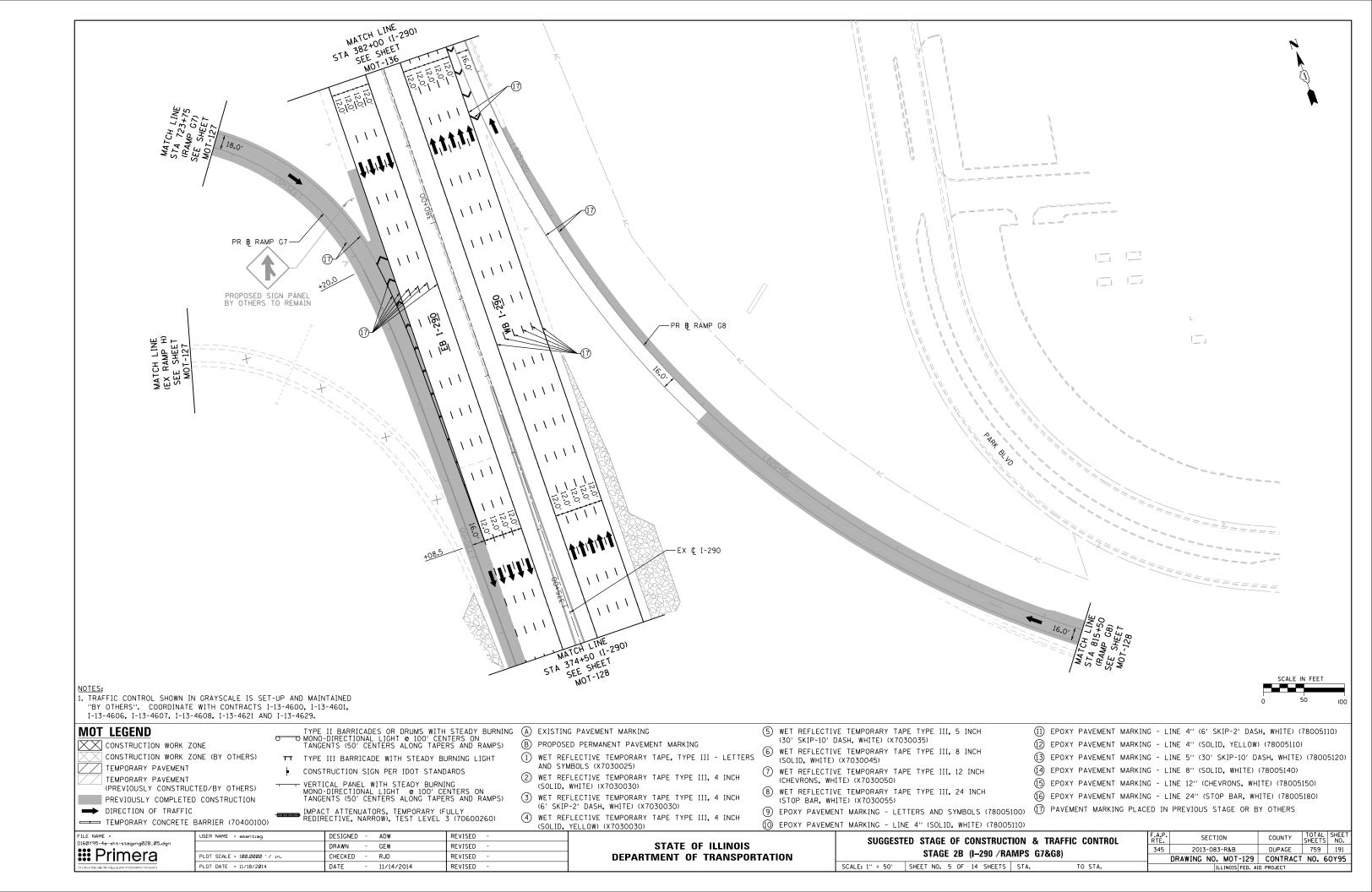


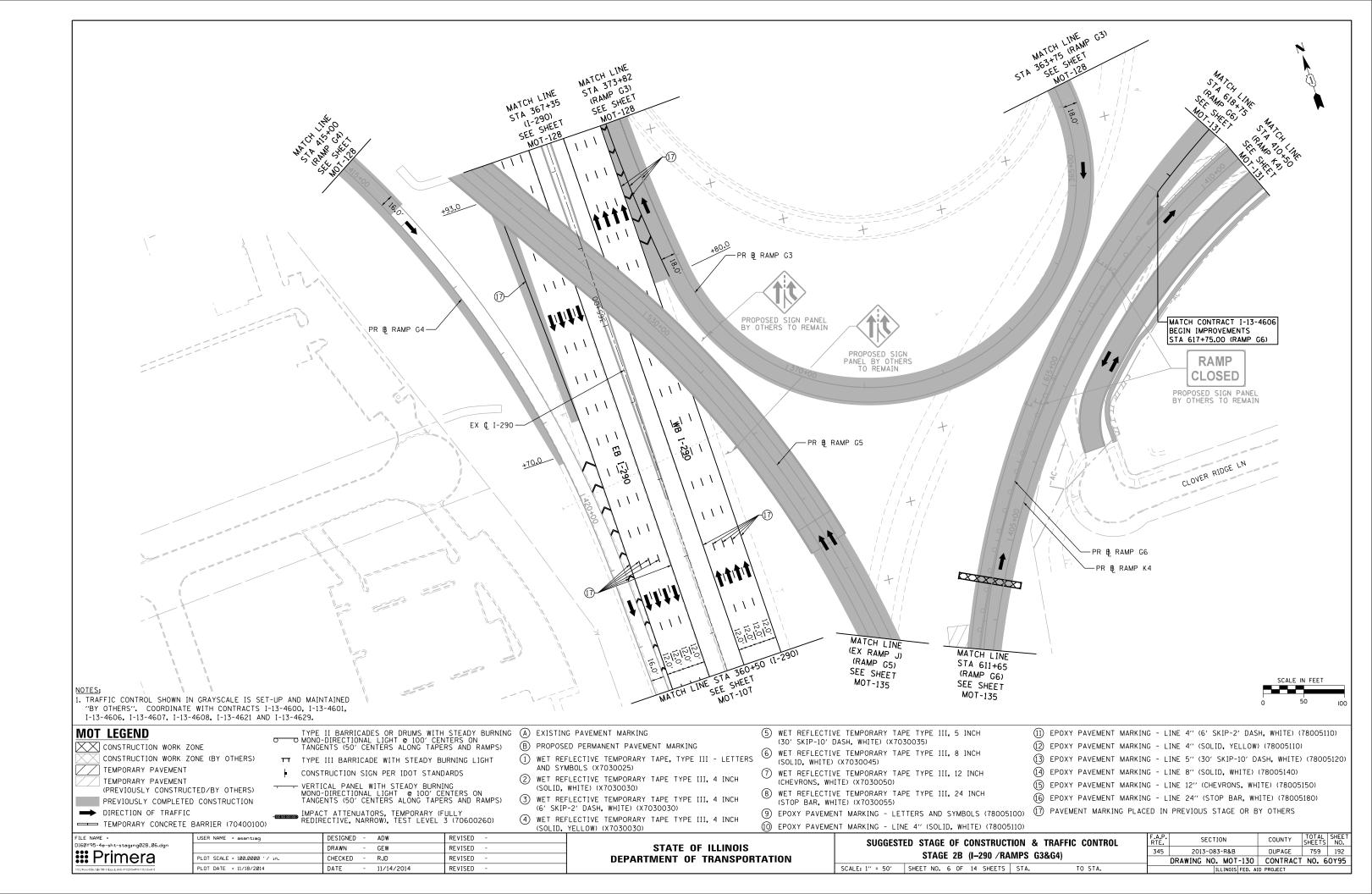


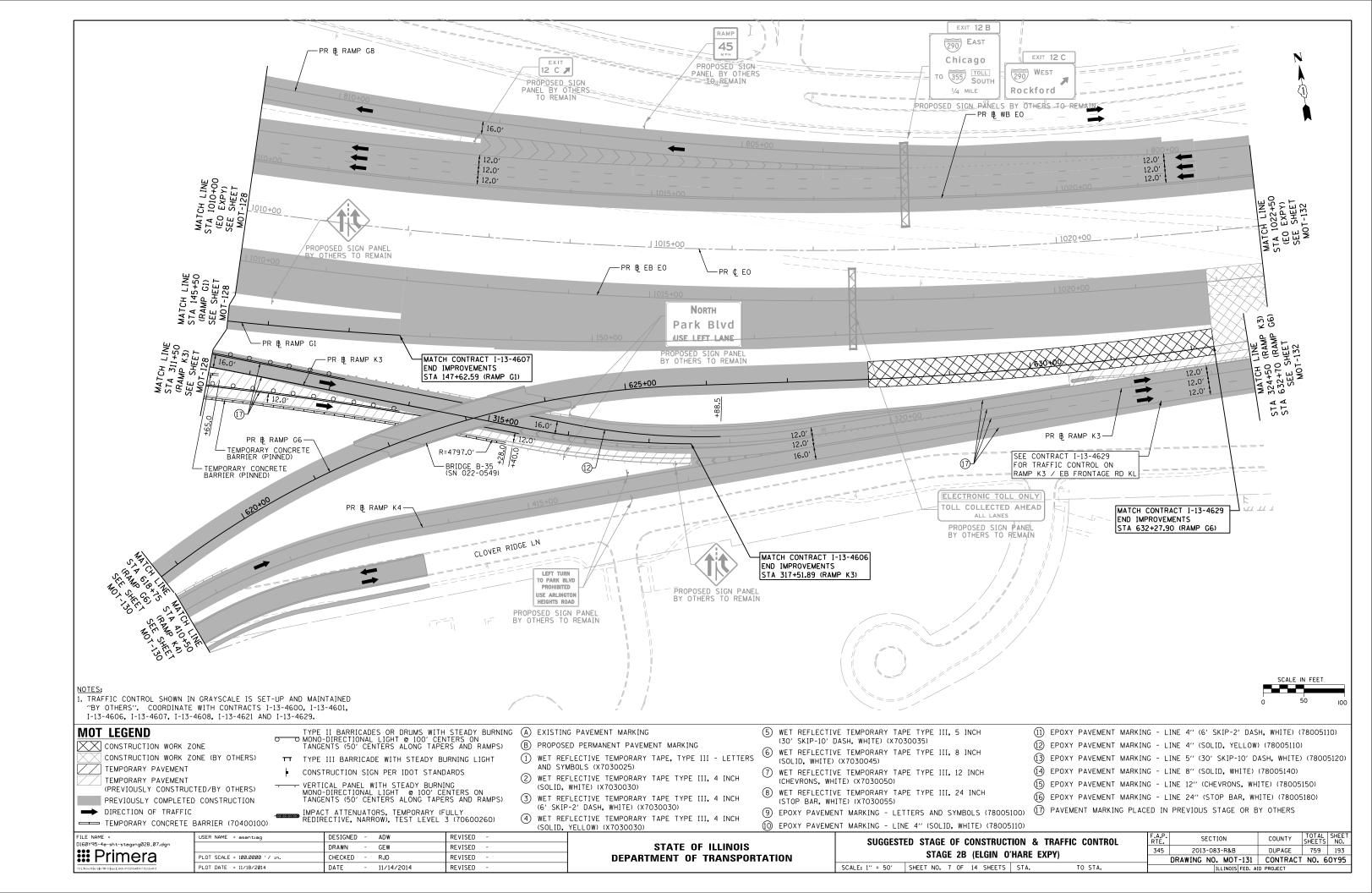


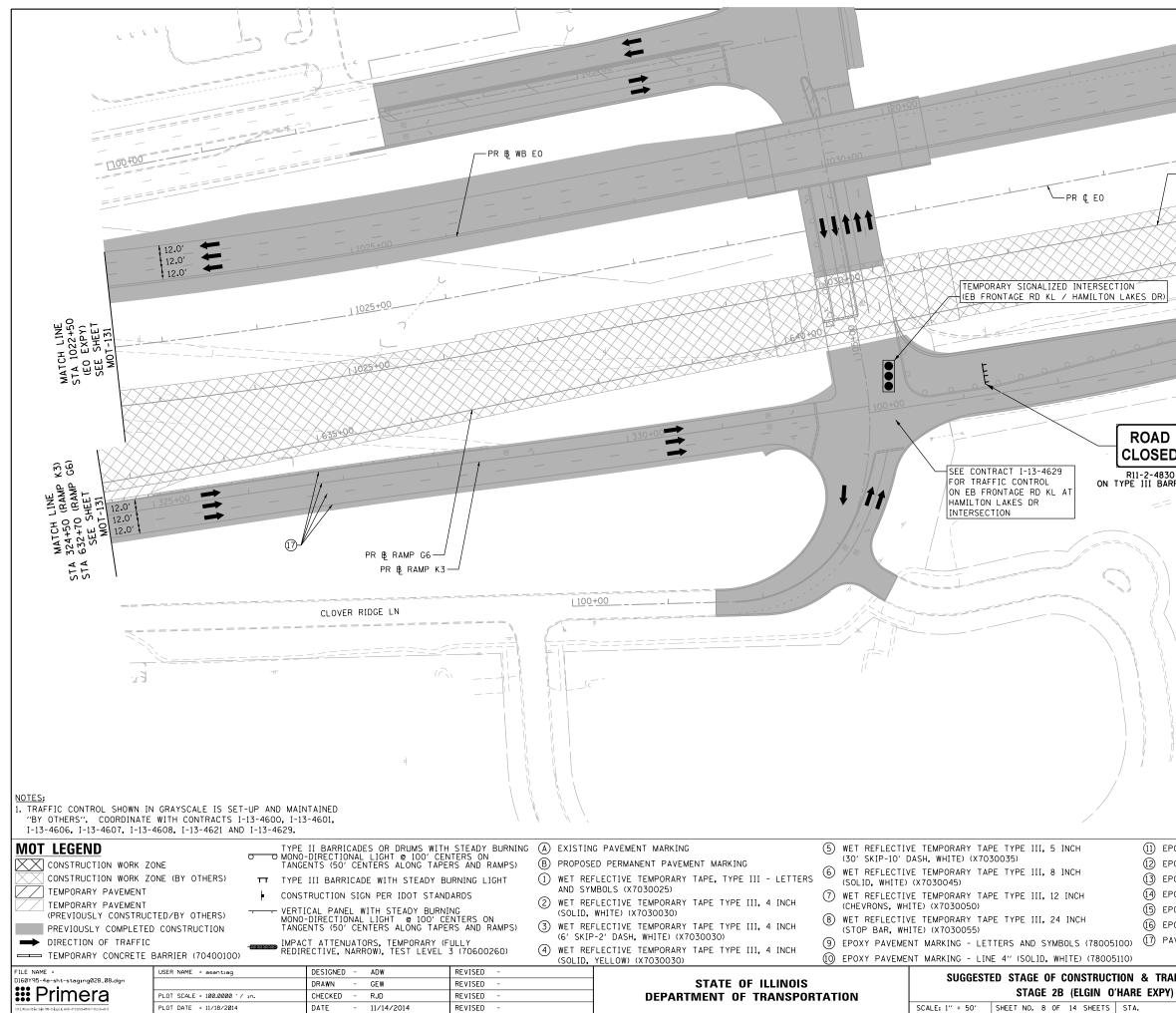




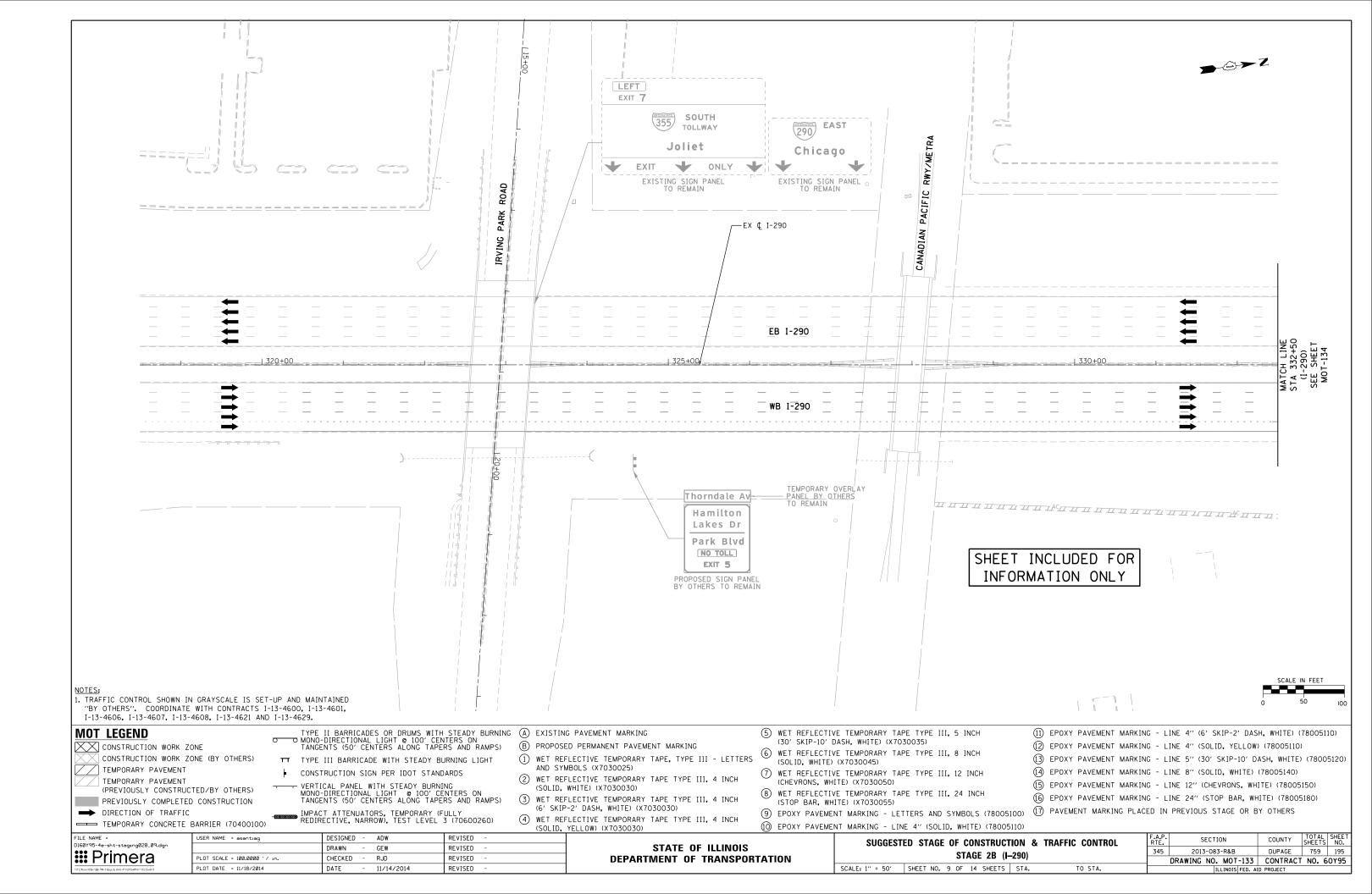


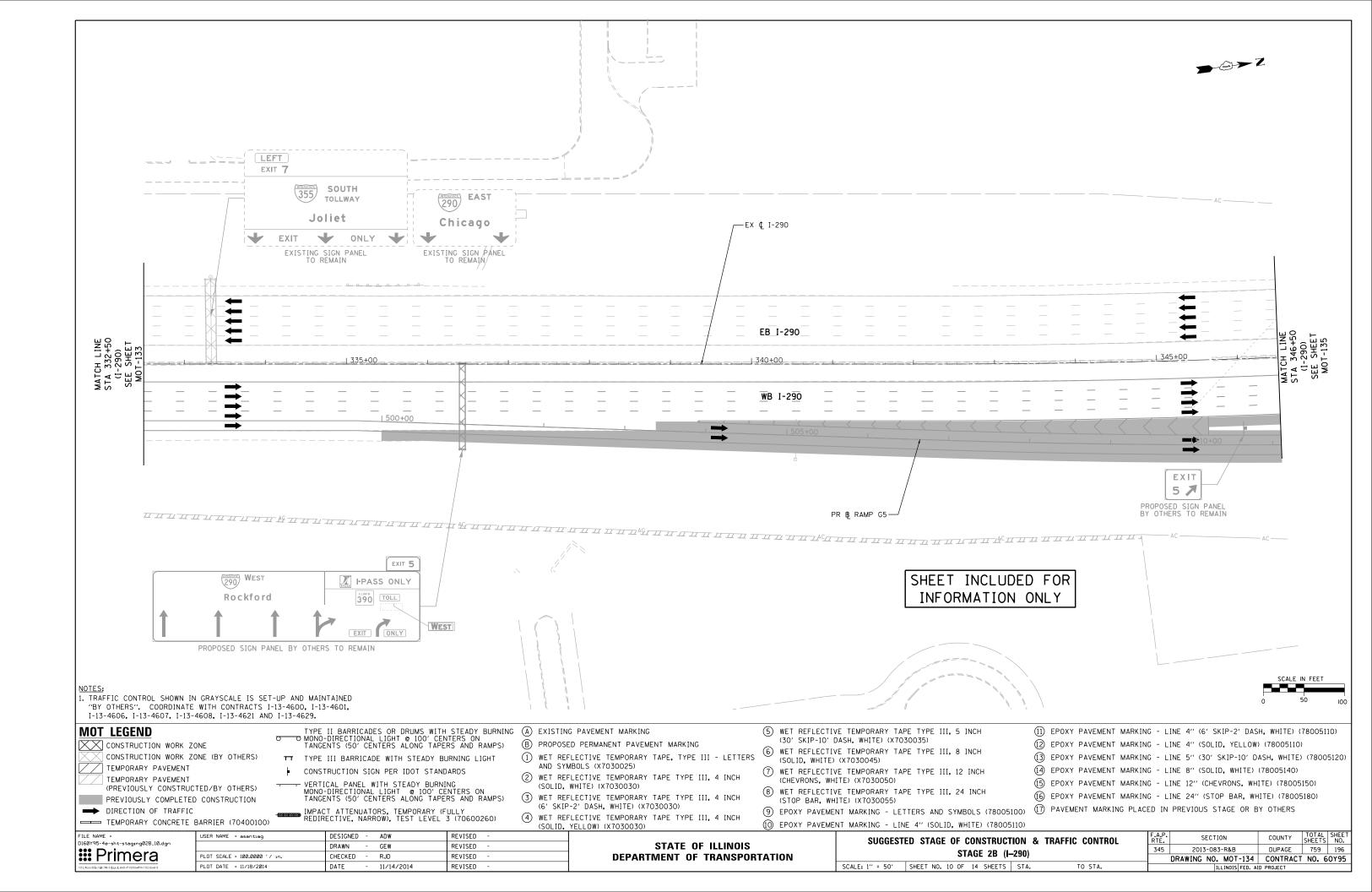


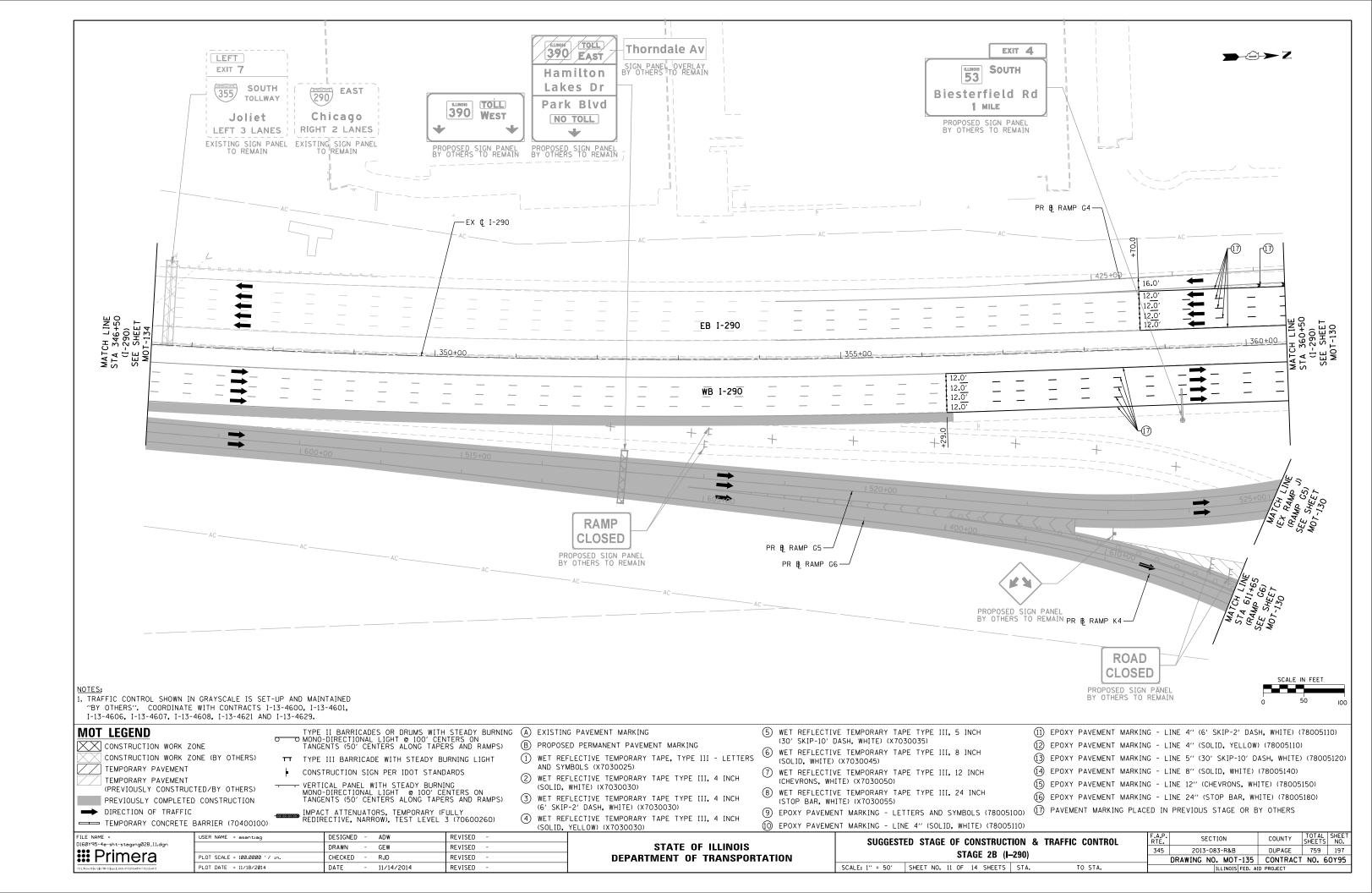


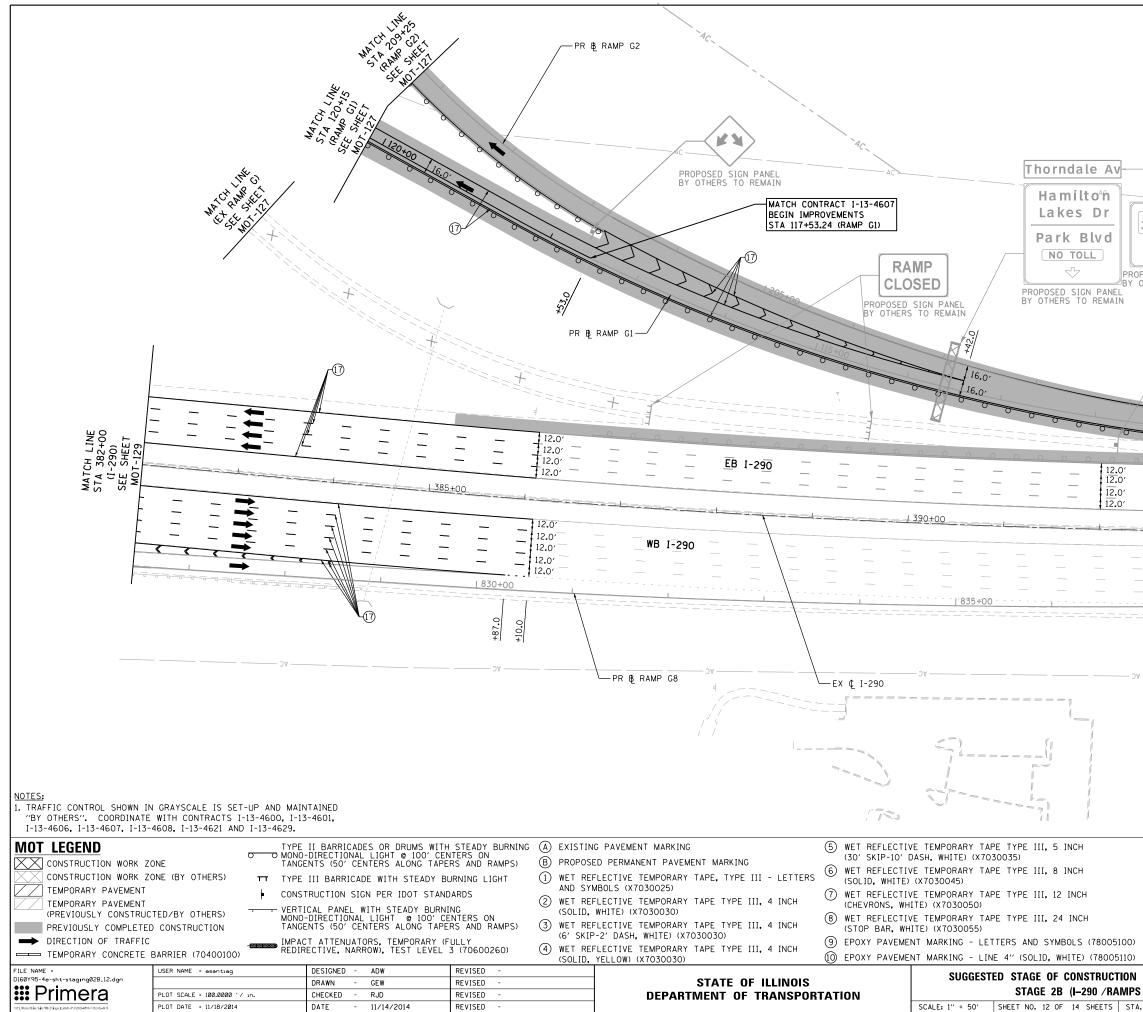


				11035					
				11035	+00	_1			
	PR E	EB EO		1035					
ECTION DN LAKES			645+0			d	× ×		
				A TA	1105+00 ×	-			
		l 1					SCALE	IN FEET	100
([] (2) (3) (4) (5) (5) (7) (7) (7) (7) (7) (7) (7) (7) (7) (7) EPOXY P) EPOXY P) EPOXY P) EPOXY P) EPOXY P	AVEMENT	MARKING MARKING MARKING MARKING MARKING	- LINE - LINE - LINE - LINE - LINE	4" (6' SKIP 4" (SOLID, 5" (30' SKI 8" (SOLID, 12" (CHEVRC 24" (STOP) EVIOUS STAC	YELLOW) P-1O' DA WHITE) ()NS, WHI BAR, WH]	(78005110 SH, WHITE 78005140) TE) (7800 TE) (7800)) (780051 5150)	
		CONTROL		A.P. TE. 345 DR	SECTION 2013-083-R8 AWING NO. M		COUNTY DUPAGE CONTRAC	SHEETS 759	HEET NO. 194 Y 95









AV PROPOSED SIGN P BY OTHERS TO RE I JUNE TOLL 390 WEST PROPOSED SIGN PANEL BY OTHERS TO REMAIN NEL IAIN	ANEL MAIN		
12.0'			
 (12) EPOXY PAVEMENT (13) EPOXY PAVEMENT (14) EPOXY PAVEMENT (15) EPOXY PAVEMENT (16) EPOXY PAVEMENT (16) EPOXY PAVEMENT MARKII (17) PAVEMENT MARKII (10) 	MARKING - LINE 4" (6' S MARKING - LINE 4" (SOL MARKING - LINE 4" (SOL MARKING - LINE 5" (30' MARKING - LINE 8" (SOL MARKING - LINE 12" (CHE MARKING - LINE 24" (ST NG PLACED IN PREVIOUS S	o SKIP-2' DASH, WHITE) ID, YELLOW) (7800511 SKIP-10' DASH, WHIT ID, WHITE) (78005140 EVRONS, WHITE) (7800 OP BAR, WHITE) (7800 STAGE OR BY OTHERS	0) E) (78005120))))5150) 05180)
CTION & TRAFFIC CONTROL RAMPS G1&G2) s sta. to sta.	345 2013-08 DRAWING NO	3-R&B DUPAGE	TOTAL SHEETS SHEET NO. 759 198 CT NO. 60Y95

