

F.A.I. RTE.  SECTION  COUNTY  TOTAL  SHEET    57  D3 I-57 PP 2020-12  FORD  9  1
LL NOIS CONTRACT NO. 66K91
D-93-029-20
CCALEST LIBRAIGC HAVERS 2 COVE HCF1444 140
ANTELEX III
CONTRACT RATE WALL ME
HOWED HALF OF THE OFFICE OFFIC
JUDIEN IN PUTON BALA
LA EM 0 8/20 POP - 10/20
( a land
LOCATION OF SECTION INDICATED THUS:
FUNCTION CLASSIFICATION
RURAL INTERSTATE 2019 ADT = 19500
P.V. = 65.2% S.U. = 3.0% M.U. = 31.8%
STATE OF ILLINOIS DEPARTMENT OF TRANSPORTATION
Mand 24
SUBMITTED March 24, 20 20
REGIONAL ENGINEER
May 8, 2020 San EA. ETC
ENGINEER OF DESIGN AND ENVIRONMENT
Jamp, Jun
DIRECTOR OF HIGHWAYS PROJECT IMPLEMENTATION
PRINTED BY THE AUTHORITY
OF THE STATE OF ILLINOIS

### GENERAL NOTES

FOR STABILIZATION, ALL TYPE III BARRICADES WILL REQUIRE A MINIMUM OF FOUR SAND BAGS PER BARRICADE.

ALL EXCAVATED MATERIAL, WHICH INCLUDES DIGGING OR GRADING OF ANY SOIL OR FILL MATERIAL, WITH THE EXCEPTION OF AGGREGATE FILLS, MUST BE INCORPORATED WITHIN THE IDOT RIGHT OF WAY DUE TO ENVIRONMENTAL DOCUMENTATION REQUIREMENTS.

ANY REFERENCE TO A STANDARD IN THESE PLANS SHALL BE INTERPRETED TO MEAN THE EDITION AS INDICATED BY THE SUBNUMBER SHOWN IN THE LIST OF STANDARDS OR THE COPY INCLUDED IN THESE PLANS.

THE CONTRACTOR SHALL CONTACT JULIE AT LEAST 48 HOURS PRIOR TO EXCAVATION TO DETERMINE WHICH UTILITIES ARE IN THE AREA.

> STATE OF ILLINOIS DEPARTMENT OF TRANSPORTATION DISTRICT THREE AS BUILT INFORMATION

SUPERVISING CONSTRUCTION FIELD ENGINEER

RESIDENT ENGINEER / TECHNICIAN

START & END DATES OF CONSTRUCTION:

INSPECTORS:

USER NAME = pletschtr DESIGNED -REVISED -STATE OF ILLINOIS GENERAL N DRAWN REVISED -PLOT SCALE = 100.0000 / in. CHECKED -REVISED **DEPARTMENT OF TRANSPORTATION** PLOT DATE = 3/23/2020 REVISED SCALE: SHEET OF \_\_\_\_\_SHEETS DATE

	_	DISTRI	ICT CONST	RUCTION E	ENGINEER		
	_ ī	DISTRI	CT MATERI	ALS ENGI	IEER		
	_ Ē	DISTRI	CT OPERAT	TONS ENG	INEER		
		F.A.I. RTE	SECT	FION	COUNTY	TOTAL SHEETS	SHEET NO.
OTES		57	D3 I-57 PF	P 2020-12	FORD	9	2
					CONTRACT	NO. 66	5K91
S STA.	TO STA			ILLINOIS FED. A	ID PROJECT		

PREPARED BY:

EXAMINED BY:

DATE:

## STATE OF ILLINOIS DEPARTMENT OF TRANSPORTATION DISTRICT THREE

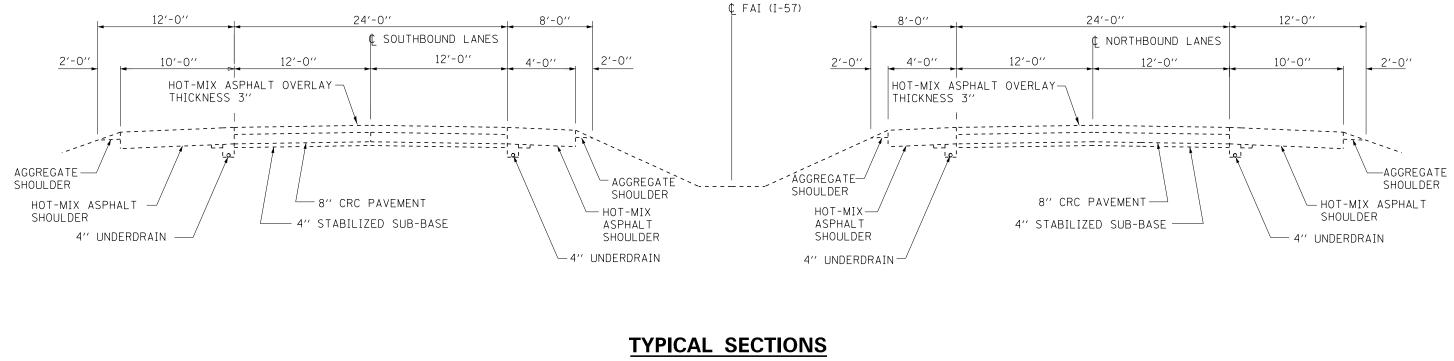
DISTRICT STUDIES & PLANS ENGINEER

CODE NO.	ITEM	UNIT	TOT QUANT
44200565	CLASS A PATCHES, TYPE II, 11 INCH	SQ YD	88
44213000	PATCHING REINFORCEMENT	SQ YD	88
44213200	SAW CUTS	FOOT	39
44213204	TIE BARS 3/4"	EACH	46
67100100	MOBILIZATION	L SUM	1
70100420	TRAFFIC CONTROL AND PROTECTION, STANDARD 701411	EACH	4
70100800	TRAFFIC CONTROL AND PROTECTION, STANDARD 701401	L SUM	1
70103815	TRAFFIC CONTROL SURVEILLANCE	CAL DA	5
70107025	CHANGEABLE MESSAGE SIGN	CAL DA	14
78008210	POLYUREA PAVEMENT MARKING TYPE I - LINE 4"	FOOT	61
78008230	POLYUREA PAVEMENT MARKING TYPE I - LINE 6"	FOOT	11

## \*= SPECIALTY ITEM

USER NAME = pletschtr	DESIGNED -	REVISED -				F.A.I. RTE	SECTION	COUNTY TOTA	AL SHEET ETS NO.
	DRAWN	REVISED -	STATE OF ILLINOIS		SUMMARY OF QUANTITIES		D3 I-57 PP 2020-12	FORD 9	3
PLOT SCALE = 100.0000 ' / in.	CHECKED -	REVISED -	DEPARTMENT OF TRANSPORTATION					CONTRACT NO.	. 66K91
PLOT DATE = 3/23/2020	DATE	REVISED		SCALE:	SHEET OF SHEETS STA TO STA		ILLINOIS FED. 4	ID PROJECT	

	CONSTR. CODE
	100% STATE ROADWAY
	0005
Y	RURAL
	88
	88
	396
	462
	1
	4
	1
	5
	14
	66
	110



TYPICAL SECTIONS M.P. 257.16 TO M.P. 263.51 FORD COUNTY

USER NAME = pletschtr	DESIGNED -	REVISED -		TYPICAL SECTIONS	F.A.I. BTE	SECTION	COUNTY	TOTAL SHEET
	DRAWN	REVISED	STATE OF ILLINOIS	TYPICAL SECTIONS	57	D3 I-57 PP 2020-12	FORD	9 4
PLOT SCALE = 100.0000 ' / in.	CHECKED	REVISED	DEPARTMENT OF TRANSPORTATION				CONTRACT	NO. 66K91
PLOT DATE = 3/24/2020	DATE	REVISED		SCALE  SHEET  OF  SHEETS  STA  TO STA		ILLINOIS FED. A	ID PROJECT	

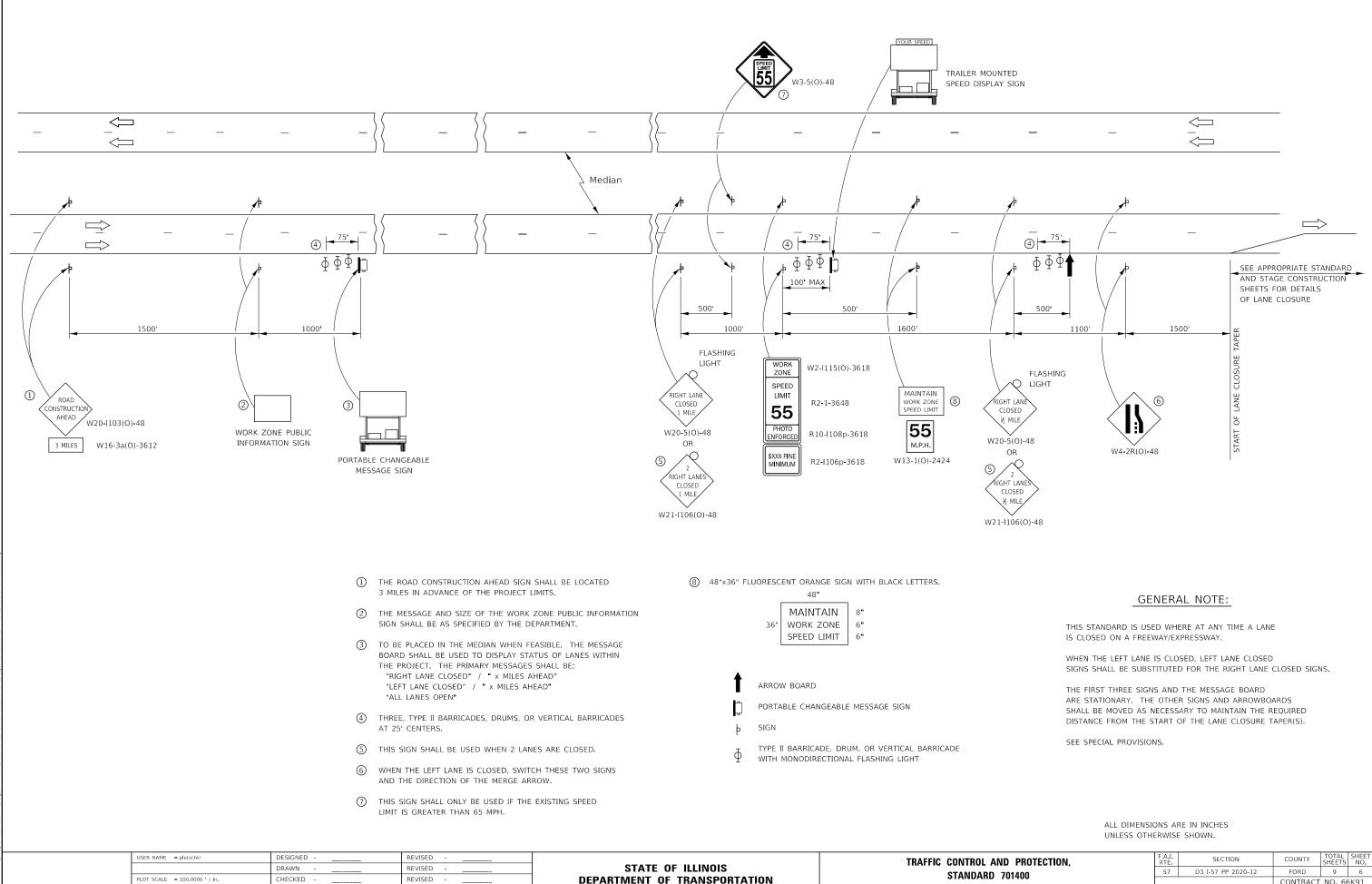
SCHEDUL	.E - PAVEMENT	MARKING
NC NC	ORTHBOUND LAN	VES
	POLYUREA	POLYUREA
	PAVEMENT	PAVEMENT
LOCATION	MARKING	MARKING
LOCATION	τγρε ι	TYPE I
	LINE 4"	LINE 6"
	FEET	FEET
MILE POST	WHITE (DL)	WHITE (CL)
259.3	6	10
260.3	6	10
260.5	6	10
262.3	6	10
262.6	6	10
TOTAL	30	50

SCHEDUL	E - PAVEMENT I	MARKING
SC	OUTHBOUND LAN	IES
	POLYUREA	POLYUREA
	PAVEMENT	PAVEMENT
LOCATION	MARKING	MARKING
LOCATION	TYPE I	TYPE I
	LINE 4"	LINE 6"
	FEET	FEET
MILE POST	WHITE (DL)	WHITE (CL)
262.9	6	10
262.8	6	10
262.4	6	10
262.1	6	10
261.5	6	10
258.7	6	10
TOTAL	36	60

		NORTHBOUND	DRIVING LA	NE	
LOCATION	PATCH LENGTH	CLASS A PATCH TYPE II, 11"	PATCH REINF.	SAW CUTS	TIE BARS 3/4"
MILE MARKER	FEET	SQ YD	SQ YD	FOOT	EACH
259.3	6	8	8	36	42
260.3	6	8	8	36	42
260.5	6	8	8	36	42
262.3	6	8	8	36	42
262.6	6	8	8	36	42
TOTAL		40	40	180	210

		SOUTHBOUND DRIVING LANE								
LOCATION	PATCH LENGTH	CLASS A PATCH TYPE II, 11"	PATCH REINF.	SAW CUTS	TIE BARS 3/4"					
MILE MARKER	FEET	SQ YD	SQ YD	FOOT	EACH					
262.9	6	8	8	36	42					
262.8	6	8	8	36	42					
262.4	6	8	8	36	42					
262.1	6	8	8	36	42					
261.5	6	8	8	36	42					
258.7	6	8	8	36	42					
TOTAL		48	48	216	252					

USE	SER NAME = pletschtr	DESIGNED -	REVISED	STATE OF ILLINOIS					F.A.I. RTE	SECTION	COUNTY TOTA	AL SHEET
		DRAWN CHECKED -	REVISED			SCHEDULES		57	D3 I-57 PP 2020-12	FORD 9	) 5	
PLC	LOT DATE = 3/23/2020	DATE	REVISED -	DEPARTMENT OF TRANSPORTATION	SCALE: SHEET OF SHEETS STA. TO STA.			<b> </b>	ILLINOIS FED. A	CONTRACT NO.	. 66K91	



PLOT DATE = 3/24/2020

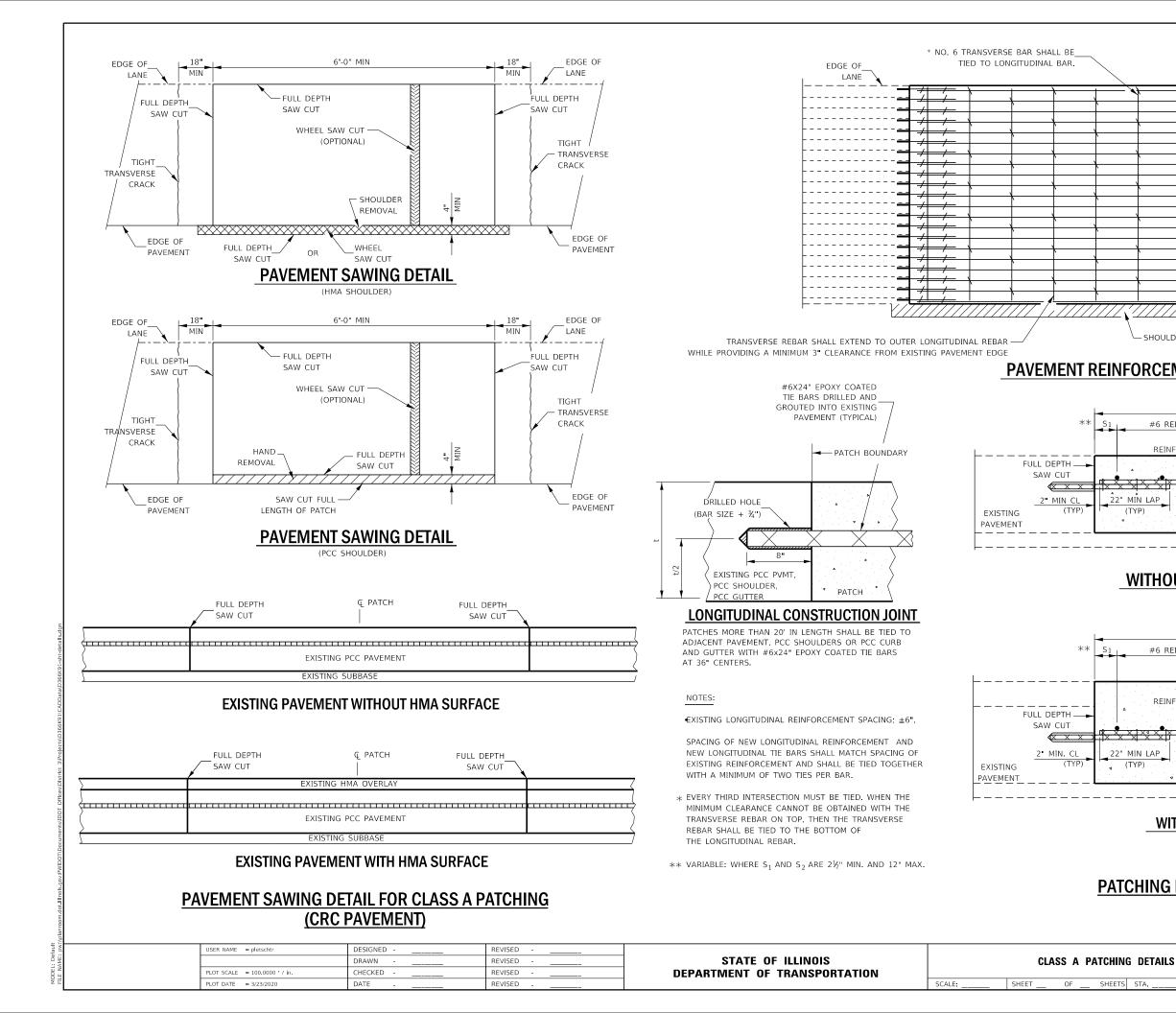
DATE

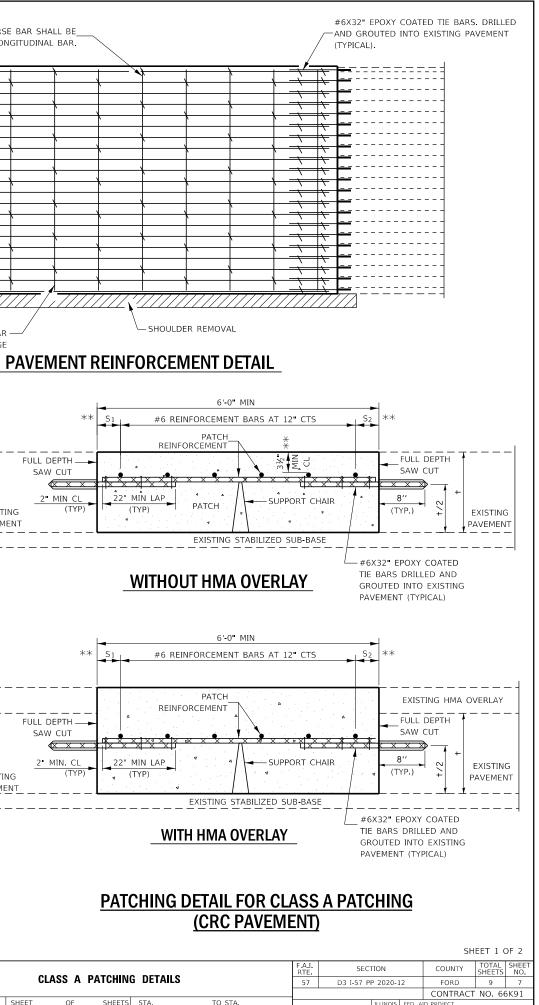
REVISED

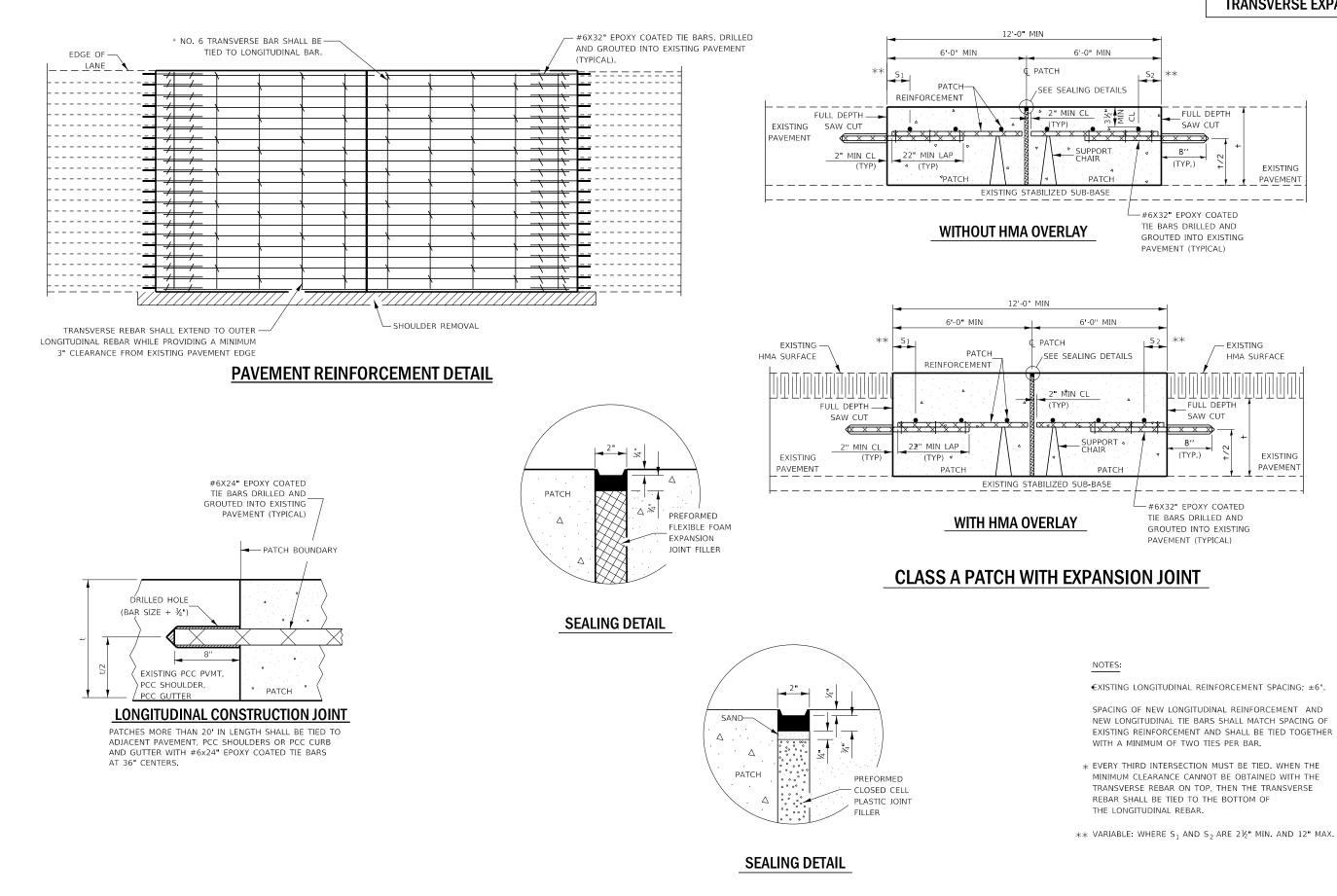
**DEPARTMENT OF TRANSPORTATION** SCALE: SHEET

OF

D3 I-57 PP 2020-12 CONTRACT NO. 66K91 SHEETS STA. TO STA.







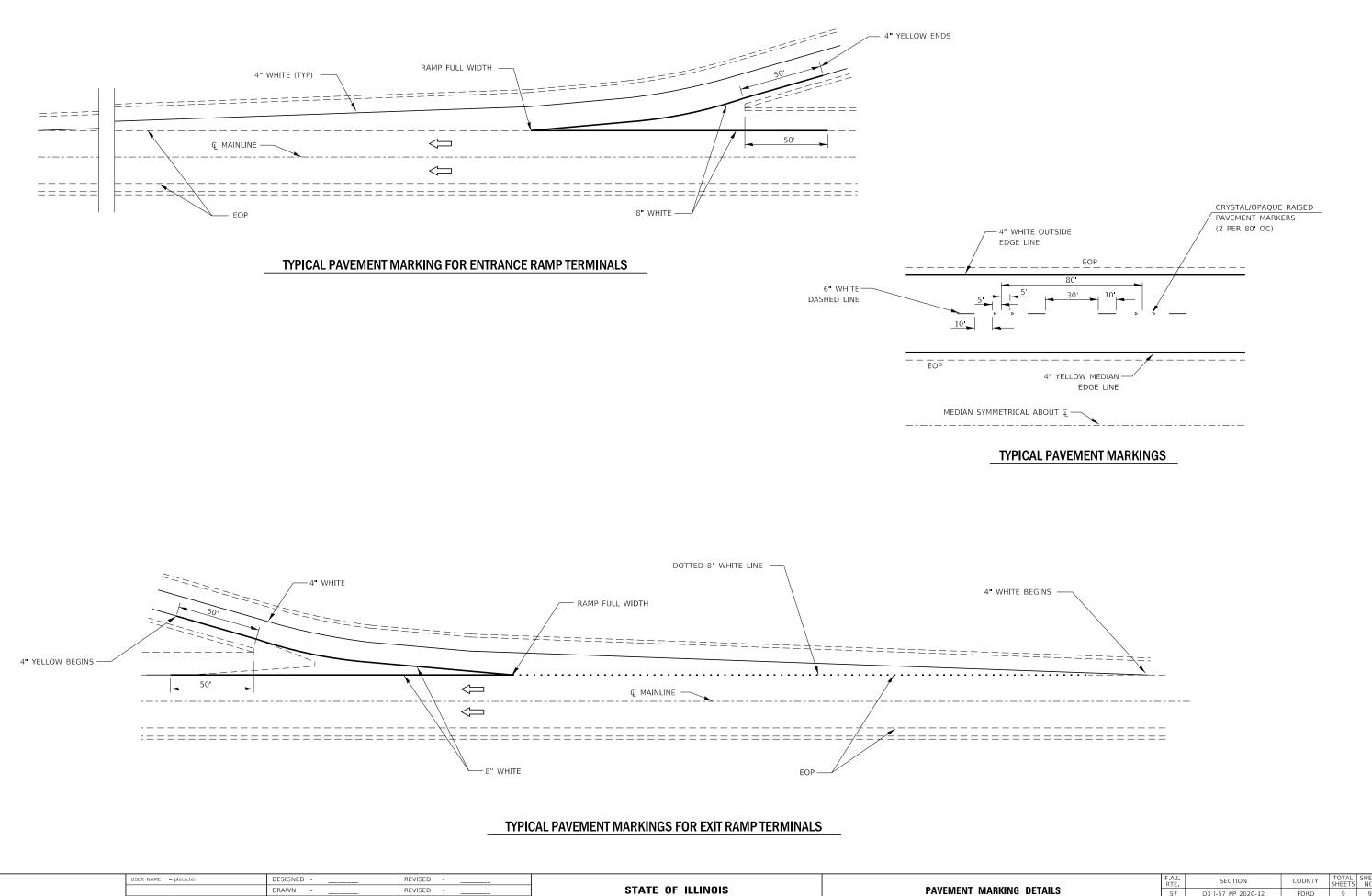
	USER NAME = pletschtr	DESIGNED -	REVISED -		CLASS A PATCHING DETAILS	F.A RT	I. SECTION	COUNTY T	FOTAL SHEET SHEETS NO.
		DRAWN	REVISED -	STATE OF ILLINOIS	CLASS A PATCHING DETAILS		7 D3 I-57 PP 2020-12	FORD	9 8
-	PLOT SCALE = 100.0000 / in.	CHECKED -	REVISED -	DEPARTMENT OF TRANSPORTATION				CONTRACT N	NO. 66K91
	PLOT DATE = 3/23/2020	DATE	REVISED		SCALE: SHEET OF SHEETS STA	TO STA	ILLINOIS FED.	AID PROJECT	

# TRANSVERSE EXPANSION JOINTS

NEW LONGITUDINAL TIE BARS SHALL MATCH SPACING OF EXISTING REINFORCEMENT AND SHALL BE TIED TOGETHER

- MINIMUM CLEARANCE CANNOT BE OBTAINED WITH THE TRANSVERSE REBAR ON TOP, THEN THE TRANSVERSE

SHEET 2 OF 2



REVISED - \_\_\_\_ DEPARTMENT OF TRANSPORTATION

\_\_\_\_\_\_SHEET \_\_\_\_\_OF \_\_\_\_SHEETS

PLOT SCALE = 100.0000 / in.

PLOT DATE = 3/23/2020

CHECKED

DATE

ING DETAILS		F.A.I. RTE	SECTION			COUNTY	TOTAL SHEETS	SHEET NO.	
		57	D3 I-57 PI	D3 I-57 PP 2020-12			9	9	
							CONTRACT NO. 66K91		
ΤS	STA	TO STA			ILLINOIS	FED. AID PROJECT			
			Itemolo Teornio Horeet						