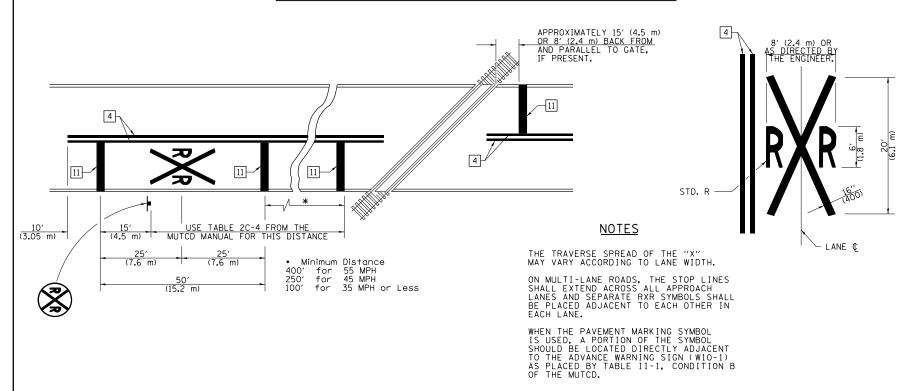
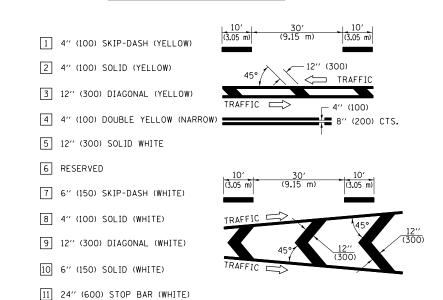
## PAVEMENT MARKINGS AT RAILROAD-HIGHWAY GRADE CROSSING



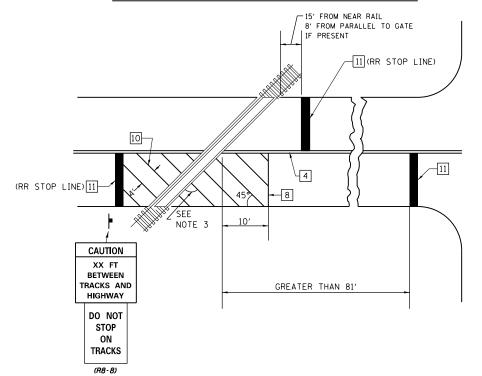
#### PAVEMENT MARKING LEGEND

12 8" (200) SOLID (WHITE)

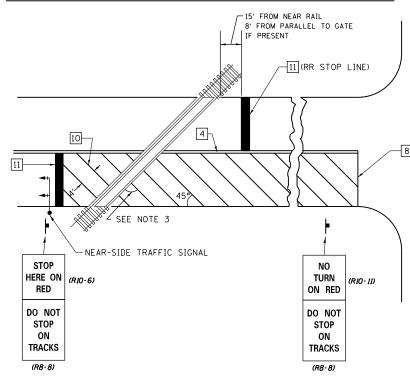
13 4" (100) PARKING WHITE



### RAILROAD CROSSING WITH INTERCONNECT ONLY



### RAILROAD CROSSING WITH INTERCONNECT AND PRE-SIGNALS



# SUPPLEMENTAL PAVEMENT MARKING TREATMENT FOR RAILROAD-HIGHWAY GRADE CROSSING

## **GENERAL NOTES**

- SUPPLEMENTAL PAVEMENT MARKINGS TO BE INSTALLED ONLY ON APPROACHES TO INTERSECTIONS CONTROLLED BY TRAFFIC SIGNALS WHICH ARE INTERCONNECTED WITH THE RAILROAD WARNING SIGNALS.
- 2. EXTEND PAVEMENT MARKINGS TO THE INTERSECTION ONLY WHERE NEAR-SIDE TRAFFIC SIGNALS ARE USED.
- 3. WHERE THE ANGLE BETWEEN THE DIAGONAL PAVEMENT MARKINGS AND THE TRACK WOULD BE LESS THAN 20°, THE PAVEMENT MARKINGS SHOULD BE PLACED IN THE OPPOSITE DIRECTION FROM THAT SHOWN.

NOT TO SCALE

Note: All dimensions are in INCHES (millimeters) unless otherwise shown.

									DISTRICT 7 DETAIL NO. 78000001			
FILE NAME =	USER NAME = steffenmk	DESIGNED -	REVISED -		PAVEMENT MARKING AND RAISED REFLECTIVE PAVEMENT MARKERS (RURAL & URBAN APPLICATIONS)			F.A.P.	SECTION	COUNTY S	TOTAL SHEET SHEETS NO.	
c:\pw_work\pwidot\steffenmk\d0282300\D	74554-sht-details.dgn	DRAWN -	REVISED -	STATE OF ILLINOIS				781	(1Z,17Z)RS-1	CRAWFORD	60 60	
	PLOT SCALE = 100.00000 '/ in.	CHECKED -	REVISED -	DEPARTMENT OF TRANSPORTATION					CONTRACT NO. 745		NO. 74554	
	PLOT DATE = 4/5/2013	DATE -	REVISED -	SCA	SCALE: NA	SHEET NO. 4 OF 4 SHEETS	STA. TO STA.		ILLINOIS FED	D. AID PROJECT		