11-06-2020 LETTING ITEM 052

# STATE OF ILLINOIS **DEPARTMENT OF TRANSPORTATION**

## WASHINGTON 7 1 CONTRACT NO. 76N97

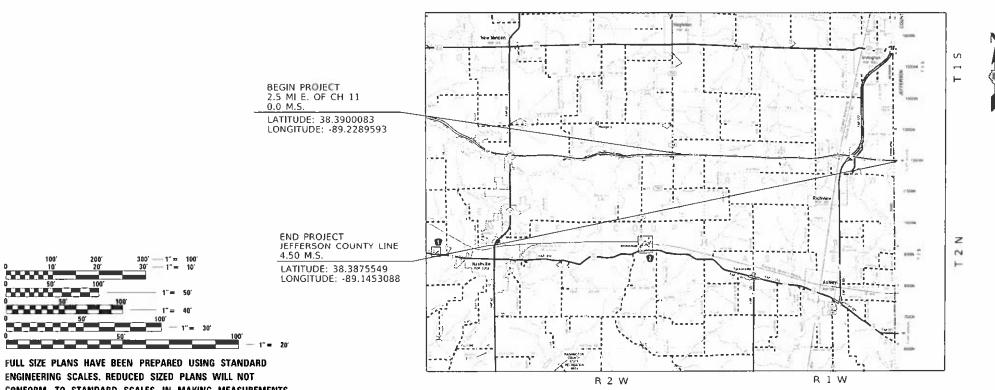
#### FOR INDEX OF SHEETS, SEE SHEET NO. 2

	TRAFFIC DATA	
	IL 127 - I-51	1.51 JEFFERSON COUNTY LINE
ADT (CONSTRUCTION YR - 2020):	28100	26700
MU%	28.1	24.6
SU%	2.9	3.1

# **PROPOSED** HIGHWAY PLANS

FAI 64 (I-64) **SECTION** 95–(5,6)PP–1 PATCHING - CM **WASHINGTON COUNTY** 

C-98-136-20



CONFORM TO STANDARD SCALES. IN MAKING MEASUREMENTS ON REDUCED PLANS, THE ABOVE SCALES MAY BE USED.

JOINT UTILITY LOCATION INFORMATION FOR EXCAVATION 1-800-892-0123 OR 811

PROJECT ENGINEER: TIFFANY BRASE (618)346-3325 PROJECT MANAGER: DIANA MURRAY (618)346-3207 1" = 1 MILE

**LOCATION MAP** 

GROSS LENGTH = 23,760.00 FT. = 4.50 MILE NET LENGTH = 23,760.00 FT. = 4.50 MILE


CONTRACT NO. 76N97

0

0

#### D-98-126-20





PRINTED BY THE AUTHORITY OF THE STATE OF ILLINOIS

#### **INDEX OF SHEETS**

- COVER SHEET INDEX OF SHEETS, HIGHWAY STANDARDS, GENERAL NOTES & COMMITMENTS SUMMARY OF QUANTITIES
- LOCATION MAP
  TYPICAL SECTIONS
- SCHEDULE OF QUANTITIES

#### **HIGHWAY STANDARDS**

000001-07	STANDARD SYMBOLS, ABBREVIATIONS AND PATTERNS
001006	DECIMAL OF AN INCH AND OF A FOOT
442001-04	CLASS A PATCHES
701101-05	OFF-RD OPERATIONS, MULTILANE, 15' (4.5m) TO 24"(600mm) FROM PAVEMENT EDGE
701106-02	OFF-RD OPERATIONS, MULTILANE, MORE THAN 15' (4.5m) AWAY
701400-09	APPROACH TO LANE CLOSURE, FREEWAY/EXPRESSWAY
701401-12	LANE CLOSURE, FREEWAY/EXPRESSWAY
701406-12	LANE CLOSURE, FREEWAY/EXPRESSWAY, DAY OPERATIONS ONLY
701411-09	LANE CLOSURE, MULTILANE, AT ENTRANCE OR EXIT RAMP FOR SPEEDS $\geq$ 45MPH
701426-09	LANE CLOSURE, MULTILANE, INTERMITTENT OR MOVING OPER., FOR SPEEDS $\geq$ 45MPH
701428-01	TRAFFIC CONTROL SETUP AND REMOVAL FREEWAY/EXPRESSWAY
701901-08	TRAFFIC CONTROL DEVICES

#### **GENERAL NOTES**

780001-05 TYPICAL PAVEMENT MARKINGS

1. UTILITIES KNOWN TO HAVE FACILITIES WITHIN THE PROJECT AREA ARE AS FOLLOWS:

781001-04 TYPICAL APPLICATION RAISED REFLECTIVE PAVEMENT MARKERS

UTILITY	ABOVE GROUND	BELOW GROUND
*AMEREN ILLINOIS (GAS & ELECTRIC)	X	X
*AT& T ILLINOIS (COMMUNICATIONS)	X	X
*CHARTER COMMUNICATIONS, INC. (CABLE TV)	Х	X
*CLEARWAVE COMMUNICATIONS (COMMUNICATIONS)	X	Х
*COUNTYMARK COOPERATIVE, LLP (PIPELINE)		X
*VILLAGE OF RICHVIEW (WATER)		Х
*FRONTIER COMMUNICATIONS (COMMUNICATION)	X	X
*TRI-COUNTY ELECTRIC COOPERATIVE, INC. (ELECTRIC TRANSMISSION)	X	Х

MEMBERS OF J.U.L.I.E. (800-892-0123 OR 811) ARE INDICATED BY AN \*. NON-JULIE MEMBERS MUST BE NOTIFIED INDIVIDUALLY.

- 2. THE CONTRACTOR AND THE ENGINEER SHALL BE AWARE THAT NO SURVEY WAS PERFORMED FOR THIS PROJECT, THE STATIONING, TOPOGRAPHY AND QUANTITIES SHOWN ON THESE PLANS WERE CREATED USING MICROFILM AND FIELD MEASUREMENTS. ALL SHALL BE ASSUMED TO BE APPROXIMATE. THE CONTRACTOR SHALL VERIFY DIMENSIONS AND CONDITIONS IN THE FIELD PRIOR TO CONSTRUCTION AND ORDERING OF MATERIALS.
- 3. HIGH EARLY STRENGTH CONCRETE FOR PAVEMENT PATCHING WILL BE ALLOWED.
- 4. ALL PATCHES 100 FT. LONG OR MORE SHALL INCLUDE PROPOSED PAINT PAVEMENT MARKING, 4" WHITE AT THE EDGELINE AND CENTERLINE. PAINT PAVEMENT MARKING SHALL BE PAID FOR SEPARATELY AND IS NOT INCLUDED AS A PART OF THE PATCH. THE PLAN QUANTITY IS ESTIMATED
- 5. AN ESTIMATED QUANTITY OF 16 EACH OF RRPM HAS BEEN INCLUDED IN THE PLANS BASED ON PATCHES 100 FT. LONG OR MORE.
- 6. THE 4" DEPTH OF THE PARTIAL DEPTH PATCHING SHALL BE CONSTRUCTED IN ONE 2-1/2" LIFT OF BINDER AND ONE 1-1/2" LIFT OF POLY SURFACE.

#### MIXTURE REQUIREMENTS

ROUTE	FAI 64 (I-64)
SECTION	95-(5.6)PP-1
COUNTY	WASHINGTON
CONTRACT	76N97

ADT (CONSRUCTION YR):	28100
MU %	28.1
SU%	2.9
20 YR. ESAL'S:	47.42

	PARTIAL DEPTH PATCHING				
MIXTURE USE	POLY SURFACE	BINDER			
AC/PG	SBS PG 76-22	SBS PG 64-22			
DESIGN AIR VOIDS	SEE SPECIAL PROVISION	SEE SPECIAL PROVISION			
RAP% (MAX)	4.0% @ Ndes=90	4.0% @ Ndes=90			
MIX COMPOSITION	IL 9.5	IL 19.0			
(GRADATION MIXTURE)	MIXTURE "E"	MIXTURE "B"			
FRICTION AGG	QC/QA	QC/QA			

**INDEX** 

SHEET 1

SCALE:

GEN

PATCHING - CM - I-64 FROM 2.5 MI E OF CH 11 TO JEFFERSON COUNTY LINE.

Plan quantities for HMA items are calculated using a unit weight of

112 lb/sq yd/in (59.8 kg/sq m/25 mm thickness).

#### **COMMITMENTS**

DESCRIPTION

NONE

USER NAME = murrayda DESIGNED REVISED DRAWN REVISED PLOT SCALE = 2.0000 ' / in. CHECKED REVISED PLOT DATE = 8/10/2020 DATE REVISED

STATE OF ILLINOIS **DEPARTMENT OF TRANSPORTATION** 

OF SHEETS, HIGHWAY STANDARDS	F.A.I.	SECTION	COUNTY	TOTAL SHEETS	SHEET NO.
NERAL NOTES & COMMITMENTS		95-(5,6)PP-1	WASHINGTON	7	2
TENAL NOTED & COMMITTIMENTO			CONTRACT	NO. 76	5N97
OF 1 CHEFTE CTA TO CTA					

REV. - MS

100% CONSTR. CODE
STATE

				ROADWAY	
CODE			TOTAL	0006	
NO.	ITEM	UNIT	QUANTITY	RURAL	
44200577	CLASS A PATCHES, TYPE II, 12 INCH	SQ YD	99	99	
44200581	CLASS A PATCHES, TYPE III, 12 INCH	SQ YD	20	20	
44200583	CLASS A PATCHES, TYPE IV, 12 INCH	SQ YD	516	516	
44213000	PATCHING REINFORCEMENT	SQ YD	635	635	
44213200	SAW CUTS	FOOT	2134	2134	
44213204	TIE BARS 3/4"	EACH	245	245	
67100100	MOBILIZATION	L SUM	1	1	
70100420	TRAFFIC CONTROL AND PROTECTION, STANDARD 701411	EACH	4	4	
70100700	TRAFFIC CONTROL AND PROTECTION, STANDARD 701406	L SUM	1	1	
70100800	TRAFFIC CONTROL AND PROTECTION, STANDARD 701401	L SUM	1	1	
70200100	NIGHTTIME WORK ZONE LIGHTING	L SUM	1	1	
78001110	PAINT PAVEMENT MARKING - LINE 4"	FOOT	2440	2440	
78100100	RAISED REFLECTIVE PAVEMENT MARKER	EACH	16	16	
X4406240	PARTIAL DEPTH REMOVAL, TYPE II, 4"	SQ YD	594	594	
	I.				

		100%	CONSTR. CODE
ITEM	UNIT	TOTAL	ROADWAY 0006 RURAL
PARTIAL DEPTH REMOVAL, TYPE III, 4"	SQ YD	188	188
PARTIAL DEPTH REMOVAL, TYPE IV, 4"	SQ YD	614	614
PARTIAL DEPTH PATCHING	TON	312.1	312.1
	PARTIAL DEPTH REMOVAL, TYPE III, 4"  PARTIAL DEPTH REMOVAL, TYPE IV, 4"	PARTIAL DEPTH REMOVAL, TYPE III, 4"  SQ YD  PARTIAL DEPTH REMOVAL, TYPE IV, 4"  SQ YD	ITEM UNIT TOTAL QUANTITY  PARTIAL DEPTH REMOVAL, TYPE III, 4" SQ YD 188  PARTIAL DEPTH REMOVAL, TYPE IV, 4" SQ YD 614

Ø 0042

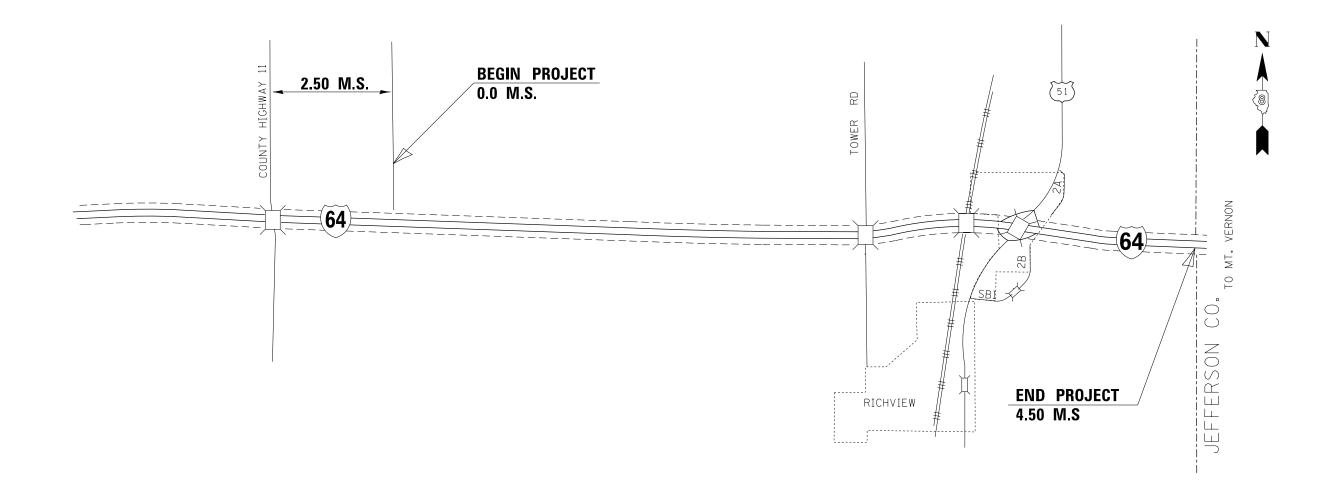
\* SPECIALTY ITEM

REV. - MS

SCALE:

STATE OF ILLINOIS
DEPARTMENT OF TRANSPORTATION

					F.A.I.	SECT	ION		COUNTY	TOTAL SHEETS	SHEET NO.
SUMMARY OF QUANTITIES				64	95-(5,6	5)PP-1		WASHINGTON	7	3	
									CONTRACT	NO. 76	5N97
SHEET 1	OF 1	SHEETS	STA.	TO STA.			ILLINOIS	FED. A	ID PROJECT		



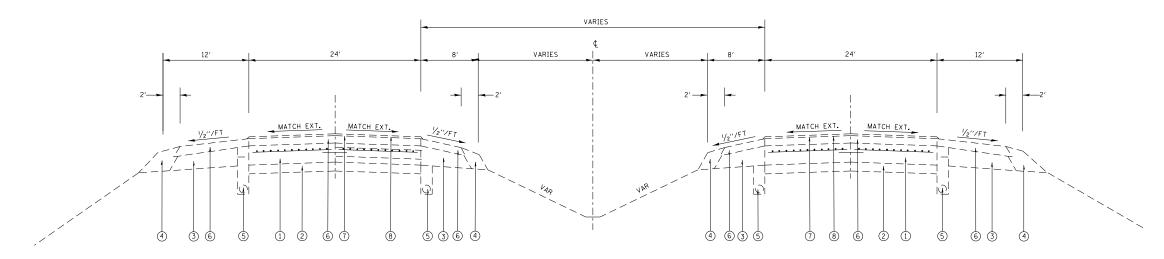
LOCATION MAP

NOT TO SCALE

USER NAME = murrayda	DESIGNED -	REVISED -
	DRAWN -	REVISED -
PLOT SCALE = 2.0000 / in.	CHECKED -	REVISED -
PLOT DATE = 8/10/2020	DATE -	REVISED -

STATI	E OI	F ILLINOIS
DEPARTMENT	0F	TRANSPORTATION

	LOCATION MAD							F.A.I. SECTION		TOTAL SHEETS	SHEET NO.
								64 95-(5,6)PP-1 WASHING		7	4
									CONTRACT	NO. 76	5N97
	SCALE:	SHEET 1	OF 1	SHEETS	STA.	TO STA.	ILLINOIS FED. AID PROJECT				



FAI ROUTE 64 0.00 M.S. TO 4.50 M.S.

### LEGEND

- (1) EXISTING CRPCC PAVEMENT, 8"
- (2) EXISTING STABILIZED SUB-BASE, 4"
- (3) EXISTING STABILIZED SHOULDER, 8"
- (4) EXISTING AGGREGATE SHOULDER
- (5) EXISTING PIPE UNDERDRAINS, 4"
- (6) EXISTING HOT-MIX ASPHALT OVERLAY 3 1/4"
- (7) EXISTING BITUMINOUS MATERIALS (PRIME COAT)
- 8 EXISTING MICRO-SURFACING, 2 PASSES

USER NAME = murrayda	DESIGNED -	REVISED -
	DRAWN -	REVISED -
PLOT SCALE = 2.0000 / in.	CHECKED -	REVISED -
PLOT DATE = 8/10/2020	DATE -	REVISED -

STATE OF ILLINOIS
DEPARTMENT OF TRANSPORTATION

		TYPICA	L SECT	IONS		F.A.I.	SECT	ION	COUNTY	TOTAL SHEETS	SHEET NO.
						64	95-(5,6	5)PP-1	WASHINGTON	7	5
									CONTRACT	NO. 76	5N97
SCALE:	SHEET 1	OF 1	SHEETS	STA.	TO STA.			ILLINOIS FED. AI	ID PROJECT		

	FULL DEPTH PATCHING SCHEDULE										
MILE			DIMENSIONS		SAW CUTS TIE	TIE BARS	PATCHING	CLASS A PATCHES, 12 INCH			
STATION	EB / WB	DL/PL	DIWEN	DIMENSIONS		3/4"	REINFORCEMENT	TYPE II	TYPE III	TYPE IV	
			LENGTH	WIDTH	FOOT	EACH	SQ YD	SQ YD	SQ YD	SQ YD	
1.9	EB	DL	15	12	78		20		20		
1.9	EB	DL	150	6	324	75	100			100	
1.9	EB	DL	60	6	144	30	40			40	
3.5	EB	DL	6	12	60		8	8			
3.6	EB	DL	6	12	60		8	8			
4.3	EB	DL	8	12	64		11	11			
4.4	EB	DL	40	12	128	20	54			54	
4.4	EB	DL	20	12	88		27			27	
4.4	EB	DL	25	12	98	13	34			34	
4.5	WB	PL	6	12	60		8	8			
4.5	WB	DL	150	12	348	75	200			200	
4.5	WB	DL	6	12	60		8	8			
3.8	WB	DL	6	12	60		8	8			
3.2	WB	PL	6	12	60		8	8			
3.2	WB	DL	6	12	60		8	8			
2.9	WB	DL	6	12	60		8	8			
2.9	WB	DL	6	12	60		8	8			
1.9	WB	DL	40	6	104	20	27			27	
1.9	WB	DL	25	12	98	13	34			34	
1.4	WB	DL	6	12	60		8	8			
1.4	WB	DL	6	12	60		8	8			
		TOTAL:			2134	245	635	99	20	516	

USER NAME = murrayda	DESIGNED -	REVISED -
	DRAWN -	REVISED -
PLOT SCALE = 2.0000 ' / in.	CHECKED -	REVISED -
PLOT DATE = 8/10/2020	DATE -	REVISED -

STATE OF ILLINOIS
DEPARTMENT OF TRANSPORTATION

SCALE:

F.A.I.	SECTION	COUNTY	TOTAL SHEETS		
64	95-(5,6)PP-1	WASHINGTON	7	6	
		CONTRACT	NO. 76	5N97	
	ILLINOIS FED. AID PROJECT				
		64 95-(5,6)PP-1	64 95-(5,6)PP-1 WASHINGTON CONTRACT	64 95-(5,6)PP-1 WASHINGTON 7  CONTRACT NO. 76	

naun. pw://planroom.dot.llllnols.gov.PWIDOT\Documents\IDOT Offices\District 8\Proje

	PARTIAL DEPTH PATCHING SCHEDULE										
MILE			DIMENSIONS		PARTIAL DEPTH	PARTIAL DEPTH	PARTIAL DEPTH	PARTIAL DEPTH			
STATION	EB/WB	DL/PL	DIIVILIN	REMOVAL, TY II, 4" REMOVAL, TY III	REMOVAL, TY III, 4"	REMOVAL, TY IV, 4"	PATCHING				
STATION			LENGTH	WIDTH	SQ YD	SQ YD	SQ YD	TON			
2.0	EB	DL	50	6	34			7.5			
2.6	EB	PL	30	12	40			9.0			
2.6	EB	DL	30	12	40			9.0			
2.7	EB	PL	30	12	40			9.0			
2.7	EB	DL	30	12	40			9.0			
3.0	EB	PL	30	12	40			9.0			
3.0	EB	DL	30	12	40			9.0			
3.0	EB	PL	50	12		67		14.9			
3.0	EB	DL	50	12		67		14.9			
4.2	EB	DL	80	6		54		11.9			
3.2	WB	PL	30	12	40			9.0			
3.2	WB	DL	30	12	40			9.0			
3.2	WB	PL	30	12	40			9.0			
3.2	WB	DL	30	12	40			9.0			
2.8	WB	DL	30	12	40			9.0			
2.8	WB	PL	30	12	40			9.0			
2.8	WB	DL	30	12	40			9.0			
2.8	WB	PL	30	12	40			9.0			
2.2	WB	DL	720	6			480	107.5			
1.8	WB	DL	200	6			134	29.9			
		TOTAL:			594	188	614	312.1			

USER NAME = murrayda

PLOT SCALE = 2.0000 ' / in

PLOT DATE = 8/10/2020

 DESIGNED REVISED 

 DRAWN REVISED 

 CHECKED REVISED 

 DATE REVISED

STATE OF ILLINOIS
DEPARTMENT OF TRANSPORTATION

SCHEDULE OF QUANTITIES

 F.A.I.
 SECTION
 COUNTY SHEETS NO.

 64
 95-(5,6)PP-1
 WASHINGTON 7 7

 CONTRACT NO. 76N97

 ILLINOIS FED. AID PROJECT

PLOT SCALE = 2.0000 / in. CHECKED - REVISED - DEPARTMENT OF TRANSPORTATION

PLOT DATE = 8/10/2020 DATE - REVISED - DEPARTMENT OF TRANSPORTATION

SCALE: SHEET 2 OF 2 SHEETS STA. TO STA. ILLINOIS FED. A