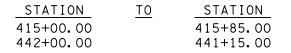
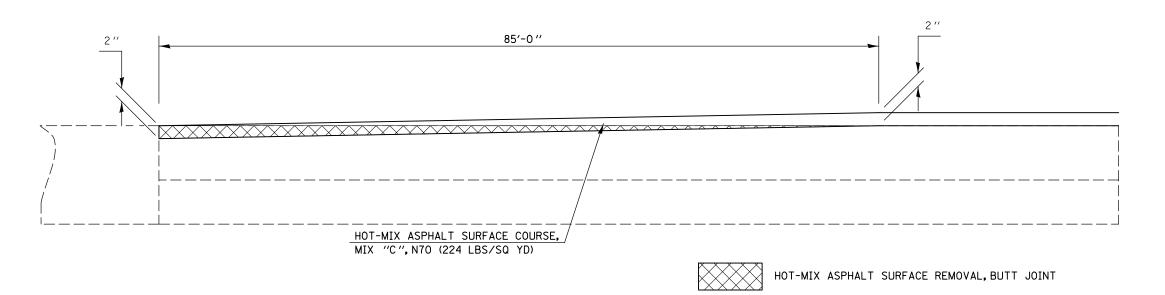
DETAIL FOR F.A.P. 315 MILLING AND PAVING TRANSITIONS AT EAST AND WEST ENDS OF JOB



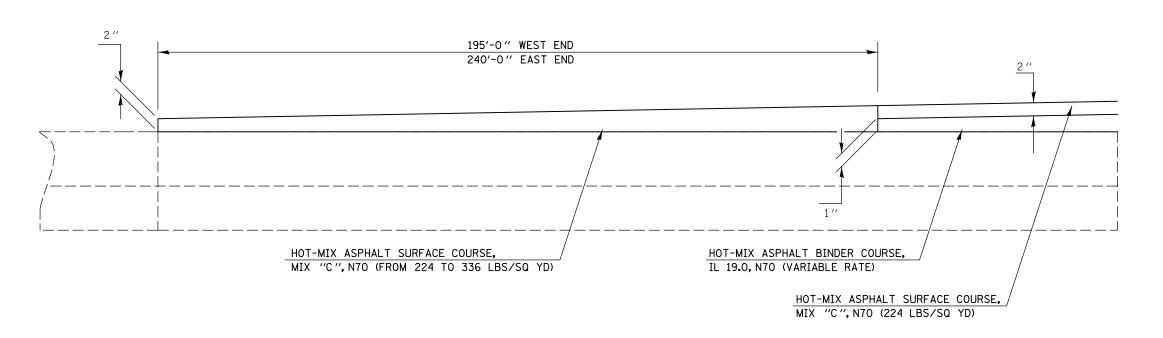


DETAIL FOR F.A.P. 315 PAVING TRANSITIONS AT EAST AND WEST ENDS OF JOB

 STATION
 TO
 STATION

 415+85.00
 417+80.00

 441+15.00
 438+75.00



FILE NAME =	USER NAME = hoganbj	DESIGNED - BJH	REVISED				F.A.P. RTE.	SECTION	COUNTY TOTAL SHEET SHEETS NO.	
c:\pw_work\pwidot\hoganbj\d0142533\D570\$52-sht-details.CEL		DRAWN - 3/15/2011	REVISED	STATE OF ILLINOIS	MILLING AND PAVING TRANSITION DETAILS			315	121BR-2	MCLEAN 144 93
	PLOT SCALE = 40.0000 '/ in.	CHECKED	REVISED	DEPARTMENT OF TRANSPORTATION S						CONTRACT NO. 70552
	PLOT DATE = 8/22/2011	DATE	REVISED		SCALE:	SHEET NOOF SHEETS	STATO STA		ILLINOIS FED. AID PROJECT	