01-15-2021 LETTING ITEM 119

INDEX OF SHEETS

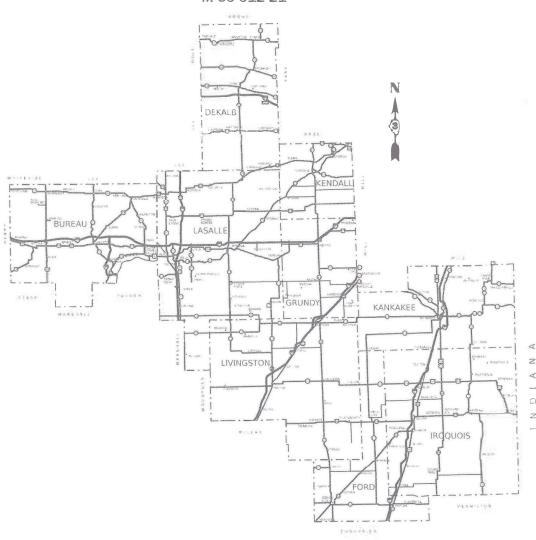
- 1. COVER SHEET
- 2. GENERAL NOTES
 3 5. SUMMARY OF QUANTITIES
- 6. EXAMPLE WORK SHEET
- 7. PAVEMENT MARKING SUMMARY
- 8 15. PAVEMENT MARKING DETAILS

STATE OF ILLINOIS DEPARTMENT OF TRANSPORTATION

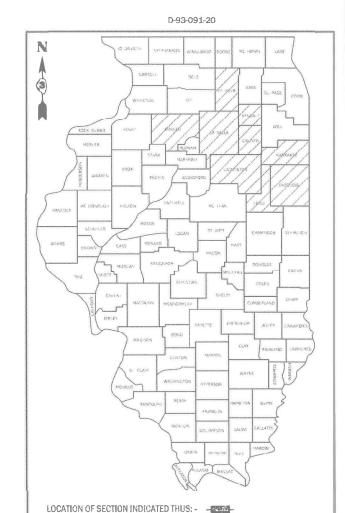
PROPOSED HIGHWAY PLANS


VARIOUS ROUTES
SECTION D3 HT PVMNT MRK RPR 21-13
HIGH TYPE PAVEMENT MARKING
VARIOUS COUNTIES

M-60-012-21









PRINTED BY THE AUTHORITY OF THE STATE OF ILLINOIS

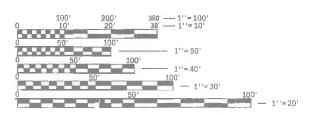
STANDARDS

0

0

0

701006-05	OFF-ROAD OPERATIONS 2L, 2W, 15' (4.5 m) TO 24" (600 mm) FROM PAVEMENT FORF
701101-05	OFF-ROAD OPERATIONS, MULTILANE, 15' (4.5 m) TO 24" (600 mm) FROM PAYEMENT EDGE
701106-02	OFF-RD OPERATIONS, MULTILANE, MORE THAN 15' (4.5 m) AWAY
701201-05	LANE CLOSURE, 2L, 2W, DAY ONLY, FOR SPEEDS ≥ 45 MPH
701301-04	LANE CLOSURE, 2L, 2W, SHORT TIME OPERATIONS
701311-03	LANE CLOSURE 2L, 2W MOVING OPERATIONS-DAY ONLY
701400-10	APPROACH TO LANE CLOSURE, FREEWAY/EXPRESSWAY
701401-12	LANE CLOSURE, FREEWAY/EXPRESSWAY
701406-12	LANE CLOSURE, FREEWAY/EXPRESSWAY, DAY OPERATIONS ONLY
701411-09	LANE CLOSURE, MULTILANE, AT ENTRANCE OR EXIT RAMP
	FOR SPEEDS ≥ 45 MPH
701426-09	LANE CLOSURE, MULTILANE INTERMITTENT OR MOVING OPERATION,
	FOR SPEEDS ≥ 45 MPH
701427-05	LANE CLOSURE, MULTILANE INTERMITTENT OR MOVING OPERATION,
	FOR SPEEDS ≤ 40 MPH
701428-01	TRAFFIC CONTROL, SETUP AND REMOVAL, FREEWAY/EXPRESSWAY
701501-06	URBAN LANE CLOSURE, 2L, 2W. UNDIVIDED
701502-09	URBAN LANE CLOSURE, 2L, 2W, WITH BIDIRECTIONAL LEFT TURN LANE
701601-09	URBAN LANE CLOSURE, MULTILANE, 1W OR 2W WITH NONTRAVERSABLE
	MEDIAN
701602-10	URBAN LANE CLOSURE, MULTILANE. 2W WITH BIDIRECTIONAL LEFT TURN LANE
701701-10	URBAN LANE CLOSURE, MULTILANE INTERSECTION
701901-08	TRAFFIC CONTROL DEVICES



FULL SIZE PLANS HAVE BEEN PREPARED USING STANDARD ENGINEERING SCALES. REDUCED SIZED PLANS WILL NOT CONFORM TO STANDARD SCALES. IN MAKING MEASUREMENTS ON REDUCED PLANS, THE ABOVE SCALES MAY BE USED.

J.U.L.I.E.
JOINT UTILITY LOCATION INFORMATION FOR EXCAVATION
1-800-892-0123
OR 811

PROJECT ENGINEER: THOMAS SCHAEFER, P.E. UNIT CHIEF: RON WOODSHANK DISTRICT 3 NO. (815) 434-6131 CONTRACT NO. 46560

GENERAL NOTES

PLAN DIMENSIONS AND DETAILS RELATIVE TO EXISTING PLANS ARE SUBJECT TO NOMINAL CONSTRUCTION VARIATIONS. THE CONTRACTOR SHALL FIELD VERIFY EXISTING DIMENSIONS AND DETAILS AFFECTING NEW CONSTRUCTION AND MAKE NECESSARY APPROVED ADJUSTMENTS PRIOR TO CONSTRUCTION OR ORDERING OF MATERIALS. SUCH VARIATIONS SHALL NOT BE CAUSE FOR ADDITIONAL COMPENSATION FOR A CHANGE IN SCOPE OF WORK; HOWEVER, THE CONTRACTOR WILL BE PAID FOR THE QUANTITY ACTUALLY FURNISHED AT THE UNIT PRICE BID FOR THE WORK.

FOR STABILIZATION, ALL TYPE III BARRICADES WILL REQUIRE A MINIMUM OF FOUR SAND BAGS PER BARRICADE.

ANY REFERENCE TO A STANDARD IN THESE PLANS SHALL BE INTERPRETED TO MEAN THE EDITION AS INDICATED BY THE SUBNUMBER SHOWN IN THE LIST OF STANDARDS OR THE COPY INCLUDED IN THESE PLANS.

COMMITMENTS

STATE OF ILLINOIS
DEPARTMENT OF TRANSPORTATION
DISTRICT THREE
AS BUILT INFORMATION

STATE OF ILLINOIS
DEPARTMENT OF TRANSPORTATION
DISTRICT THREE

			DISTRICT THREE
	SUPERVISING CONSTRUCTION FIELD ENGINEER		
		PREPARED BY:	
	DECIDENT ENGINEED / TECHNICIAN		DISTRICT STUDIES & PLANS ENGINEER
	RESIDENT ENGINEER / TECHNICIAN	DATE:	
START & END DATES		DATE.	
OF CONSTRUCTION:			
		EXAMINED BY:	
INSPECTORS:			DISTRICT CONSTRUCTION ENGINEER
			DISTRICT MATERIALS ENGINEER
			DISTRICT OPERATIONS ENGINEER

FILE NAME =	USER NAME = WOODSHANKRL	DESIGNED - EM	REVISED -		1			
pw:\\planroom.dot.ıllınoıs.gov:PWIDOT\Docu	ments\IDOT Offices\District 3\Projects\D3465	33 100040004t a\D346533 -Tol liver.dgn	REVISED -	STATE OF ILLINOIS		G'	ENER/	AL NOT
	PLOT SCALE = 100.0000 ' / in.	CHECKED - RW	REVISED -	DEPARTMENT OF TRANSPORTATION				
Default	PLOT DATE = 6/24/2020	DATE - 7/2/19	REVISED -		SCALE:	SHEET 1	OF 1	SHEETS

CENEDAL NOTES			ROUTE		SE	CTION		COUNTY	TOTAL SHEETS	SHEET NO.			
GENERAL NOTES		VARIOUS	D3 HT	PVMNT	MRK RPR	21-13	VARIOUS	15	2				
											CONTRACT	NO. 46	560
1	OF	1	SHEETS	STA.	TO STA.				ILLINOIS	FED. A	D PROJECT		

				CONSTRUCTION CODE
				100% STATE
				PAVEMENT MARKING
CODE			TOTAL	0021
NO.	ITEM	UNIT	QUANTITY	
78000200	THERMOPLASTIC PAVEMENT MARKING - LINE 4"	FOOT	5000	5000
78000400	THERMOPLASTIC PAVEMENT MARKING - LINE 6"	FOOT	1000	1000
78000500	THERMOPLASTIC PAVEMENT MARKING - LINE 8"	FOOT	3000	3000
78000600	THERMOPLASTIC PAVEMENT MARKING - LINE 12"	FOOT	1000	1000
78000000	THERMOFIASTIC PAVEMENT MARKING - LINE 12	1001	1000	1000
			1000	
78000650	THERMOPLASTIC PAVEMENT MARKING - LINE 24"	FOOT	1000	1000
78001110	PAINT PAVEMENT MARKING - LINE 4"	FOOT	135000	135000
78001130	PAINT PAVEMENT MARKING - LINE 6"	FOOT	50000	50000
78003130	PREFORMED PLASTIC PAVEMENT MARKING, TYPE B - LINE 6"	FOOT	3000	3000
78003180	PREFORMED PLASTIC PAVEMENT MARKING, TYPE B - LINE 24"	FOOT	1000	1000
78008210	POLYUREA PAVEMENT MARKING TYPE I - LINE 4"	FOOT	950000	950000
78008230	POLYUREA PAVEMENT MARKING TYPE I - LINE 6"	FOOT	125000	125000
78008240	POLYUREA PAVEMENT MARKING TYPE I - LINE 8"	FOOT	35000	35000
78009000	MODIFIED URETHANE PAVEMENT MARKING - LETTERS AND SYMBOLS	SQ FT	8000	8000
78009004	MODIFIED URETHANE PAVEMENT MARKING - LINE 4"	FOOT	750000	750000
, 55555004	MODITIED ONE HAVEHENT MANNING - LINE 4	1001	, 50000	7,50000

FILE NAME =	USER NAME = WOODSHANKRL	DESIGNED - EM	REVISED -
pw:\\planroom.dot.illinois.gov:PWIDOT\Docu	ments\IDOT Offices\District 3\Projects\D3465	33 100040004t a\D346533 -Tol liver.dgn	REVISED -
	PLOT SCALE = 100.0000 '/ in.	CHECKED - RW	REVISED -
Default	PLOT DATE = 6/24/2020	DATE - 7/2/19	REVISED -

	OLINANA DVOE OLIANITITIE		ROUTE	SECTION	COUNT	TOTAL SHEETS	SHEET NO.
SUMMARY OF QUANTITIES				D3 HT PVMNT MRK RPR 2	1-13 VARIOU	S 15	3
					CONTRA	ACT NO. 4	6560
	SHEET 1 OF 3 SHEETS STA	TO STA		ILLINOIS E	ED AID PROJECT		

				CONSTRUCTION CODE
			_	100% STATE
				PAVEMENT MARKING
CODE			TOTAL	0021
NO.	ITEM	UNIT	QUANTITY	
78009006	MODIFIED URETHANE PAVEMENT MARKING - LINE 6"	FOOT	80000	80000
78009008	MODIFIED URETHANE PAVEMENT MARKING - LINE 8"	FOOT	60000	60000
78009012	MODIFIED URETHANE PAVEMENT MARKING - LINE 12"	FOOT	8000	8000
78009024	MODIFIED URETHANE PAVEMENT MARKING - LINE 24"	FOOT	3000	3000
X0327979	PAVEMENT MARKING REMOVAL - GRINDING	SQ FT	500	500
X0327373	TAVERENT PARKTING REMOVAL GRANDING	30 11	300	
X0327980	PAVEMENT MARKING REMOVAL - WATER BLASTING	SQ FT	4000	4000
X2700027	PREFORMED PLASTIC PAVEMENT MARKING, TYPE D - LINE 8" CONTRAST	FOOT	24000	24000
X7800815	HOT SPRAY THERMOPLASTIC PAVEMENT MARKING LINE - 4 INCH	FOOT	200000	200000
X7800835	HOT SPRAY THERMOPLASTIC PAVEMENT MARKING LINE - 6 INCH	FOOT	30000	30000
X7800845	HOT SPRAY THERMOPLASTIC PAVEMENT MARKING LINE - 8 INCH	FOOT	5000	5000
X7830068	GROOVING FOR RECESSED PAVEMENT MARKING, LETTERS, NUMBERS AND SYMBOLS	SQ FT	4000	4000
X7830070	GROOVING FOR RECESSED PAVEMENT MARKING 5"	FOOT	30000	30000
,,,,,,,,,,,,,,,,,,,,,,,,,,,,,,,,,,,,,,,	CASSTING FOR RECESSED FAVERENT MAINTING S	1001	30000	50000
X7830074	GROOVING FOR RECESSED PAVEMENT MARKING 7"	FOOT	25000	25000
X7830076	GROOVING FOR RECESSED PAVEMENT MARKING 9"	FOOT	3000	3000

FILE NAME =	USER NAME = WOODSHANKRL	DESIGNED -		EM	REVISED -
pw:\\planroom.dot.illinois.gov:PWIDOT\Documents\I	DOT Offices\District 3\Projects\D346533\CADData\D3465	33ÐR₀AANMin –	-	EM	REVISED -
	PLOT SCALE = 100,0000 ' / in.	CHECKED -	-	RW	REVISED -
Default	PLOT DATE = 6/24/2020	DATE -		7/2/19	REVISED -

CLIMANA DV OF OLIANITITIC	ROUTE	SECT	ПОИ		COUNTY	TOTAL SHEETS	SHEET NO.
SUMMARY OF QUANTITIES	VARIOUS	RIOUS D3 HT PVMNT MRK RPR 21-13		VARIOUS	15	4	
					CONTRACT	NO. 46	560
SHEET 2 OF 3 SHEETS STA. T	O STA.		ILLINOIS	FED. AI	D PROJECT		

CONSTRUCTION CODE

				CONSTRUCTION CODE
				100% STATE
				PAVEMENT MARKING
CODE			TOTAL	0021
NO.	ITEM	UNIT	QUANTITY	
X7830078	GROOVING FOR RECESSED PAVEMENT MARKING 13"	FOOT	500	500
X7830090	GROOVING FOR RECESSED PAVEMENT MARKING 25"	FOOT	1000	1000
Z0008758	AERIAL SPEED CHECK MARKING	FOOT	200	200

FILE NAME =	USER NAME = WOODSHANKRL	DESIGNED -	EM	REVISED -
pw:\\planroom.dot.illinois.gov:PWIDOT\Documents\I	DOT Offices\District 3\Projects\D346533\CADData\D3465	33DRoAANMgn –	EM	REVISED -
	PLOT SCALE = 100.0000 / in.	CHECKED -	RW	REVISED -
Default	PLOT DATE = 6/24/2020	DATE -	7/2/19	REVISED -

		ROUTE	SECTION	COUNTY	TOTAL SHEETS	SHEET NO.
SUMMARY OF QUANTITIES	5	VARIOUS	D3 HT PVMNT MRK RPR 21-13	VARIOUS	15	5
				CONTRACT	NO. 46	560
SHEET 3 OF 3 SHEETS STA.	TO STA.		TILLINOIS FED A	ID PROJECT		

WORK ORDER D3 HT PVMNT MRK RPR 21-13

WORK ORDER NUMBER		DA	ATE OF ISSUE_		ROUTE	
LOCATION DESCRIPTION						
CONTRACT NO.	46560		JOB NO.	M-60-012-21		

CODE				UNIT	ITEM
NUMBER	ITEM	UNIT	QUANT I TY	PRICE	COST
78000100	THERMOPLASTIC PAVEMENT MARKING - LETTERS AND SYMBOLS	SQ FT	4,000		
78000200	THERMOPLASTIC PAVEMENT MARKING - LINE 4"	FOOT	5,000		
78000400	THERMOPLASTIC PAVEMENT MARKING - LINE 6"	FOOT	1,000		
78000500	THERMOPLASTIC PAVEMENT MARKING - LINE 8"	FOOT	3,000		
78000600	THERMOPLASTIC PAVEMENT MARKING - LINE 12"	FOOT	1,000		
78000650	THERMOPLASTIC PAVEMENT MARKING - LINE 24"	FOOT	1,000		
78001110	PAINT PAVEMENT MARKING - LINE 4"	FOOT	135,000		
78001130	PAINT PAVEMENT MARKING - LINE 6"	FOOT	50,000		
78003130	PREFORMED PLASTIC PAVEMENT MARKING, TYPE B - LINE 6"	FOOT	3,000		
78003180	PREFORMED PLASTIC PAVEMENT MARKING, TYPE B - LINE 24"	FOOT	1,000		
78008210	POLYUREA PAVEMENT MARKING TYPE I - LINE 4"	FOOT	950,000		
78008230	POLYUREA PAVEMENT MARKING TYPE I - LINE 6"	FOOT	125,000		
78008240	POLYUREA PAVEMENT MARKING TYPE I - LINE 8"	FOOT	35,000		
78009000	MODIFIED URETHANE PAVEMENT MARKING - LETTERS AND SYMBOLS	SQ FT	8,000		
78009004	MODIFIED URETHANE PAVEMENT MARKING - LINE 4"	FOOT	750,000		
78009006	MODIFIED URETHANE PAVEMENT MARKING - LINE 6"	FOOT	80,000		
78009008	MODIFIED URETHANE PAVEMENT MARKING - LINE 8"	FOOT	60,000		
78009012	MODIFIED URETHANE PAVEMENT MARKING - LINE 12"	FOOT	8,000		
78009024	MODIFIED URETHANE PAVEMENT MARKING - LINE 24"	FOOT	3,000		
X0327979	PAVEMENT MARKING REMOVAL - GRINDING	SQ FT	500		
X0327980	PAVEMENT MARKING REMOVAL - WATER BLASTING	SQ FT	4,000		
X2700027	PREFORMED PLASTIC PAVEMENT MARKING, TYPE D - LINE 8", CONTRAST	FOOT	24,000		
X7800815	HOT SPRAY THERMOPLASTIC PAVEMENT MARKING LINE - 4 INCH	FOOT	200,000		
X7800835	HOT SPRAY THERMOPLASTIC PAVEMENT MARKING LINE - 6 INCH	FOOT	30,000		
X7800845	HOT SPRAY THERMOPLASTIC PAVEMENT MARKING LINE - 8 INCH	FOOT	5,000		
X7830068	GROOVING FOR RECESSED PAVEMENT MARKING, LETTERS, NUMBERS & SYMBOLS	SQ FT	4,000		
X7830070	GROOVING FOR RECESSED PAVEMENT MARKING 5"	FOOT	30,000		
X7830074	GROOVING FOR RECESSED PAVEMENT MARKING 7"	FOOT	25,000		
X7830076	GROOVING FOR RECESSED PAVEMENT MARKING 9"	FOOT	3,000		
X7830078	GROOVING FOR RECESSED PAVEMENT MARKING 13"	FOOT	500		
X7830090	GROOVING FOR RECESSED PAVEMENT MARKING 25"	FOOT	1,000		
Z0008758	AERIAL SPEED CHECK MARKING	FOOT	200		

DISTRICT CONTACT

	SUBMITTED BY:	NAME:	NAME :
REGIONAL ENGINEE			
	DATE :	PHONE NO.	TELEPHONE NO.
	APPROVED BY:	PHONE NO.	CELL PHONE NO.
TRAFFIC ENGINEER OF OPERATION			
	DATE:		

Default	PLOT DATE = 6/24/2020	DATE	-	7/2/19	REVISED	-
	PLOT SCALE = 100.0000'/in.	CHECKED	-	RW	REVISED	-
pw:\\planroom.dot.llllnols.gov:PWIDOT\Documents\IDOT.	ffices\District 3\Projects\D346533\CADData\D346533-cover.dgn	DRAWN	-	EM	REVISED	-
FILE NAME =	USER NAME = WOODSHANKRL	DESIGNED	-	EM	REVISED	-

STATE OF ILLINOIS DEPARTMENT OF TRANSPORTATION

		- \/ a		. –	WODI			ROUTE	SEC ⁻	TION		COUNTY	TOTAL SHEETS	SHEE NO.
		EXA	MP	LE	WORK	ORDER		VARIOUS	D3 HT PVMNT M	1RK RPR	21-13	VARIOUS	15	6
												CONTRACT	NO. 46	560
CALE:	SHEET 1		OF	1	SHEETS	STA.	TO STA.			ILLINOIS	FED. AI	D PROJECT		

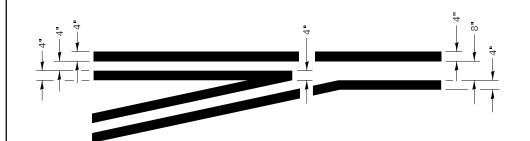
PAVEMENT MARKING SUMMARY

ATION		SUMM	ATION OF QU	JANTITIES:	46560 (M	-60-012-21	1)		Work Order #		
ROUTE (LOCAL DESCRIPTION) COUNTY	LETTERS & SYMBOLS	4"	4"	6"	8"	12"	12"	24"	PAVEMENT GROOVING L&S	PAVEMENT GROOVING	AERIAL SPEED CHECK MARKING
	SQ FT	FOOT (WHITE)	FOOT (YELLOW)	FOOT	FOOT	FOOT (WHITE)	FOOT (YELLOW)	FOOT	SQ FT	FOOT	Foot
USER NAME = WOODSHANKRL	DESIGNED - EM	REVISED -								ROUTE	SECTION COUNT

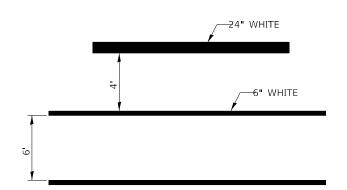
FILE NAME =	USER NAME = WOODSHANKRL	DESIGNED	-	EM	REVISED -
pw:\\planroom.dot.llllnols.gov:PWIDOT\Documents\IDOT	ffices\District 3\Projects\D346533\CADData\D346533-cover.dgn	DRAWN	-	EM	REVISED -
	PLOT SCALE = 100.0000 '/in.	CHECKED	-	RW	REVISED -
Default	PLOT DATE = 6/24/2020	DATE	_	7/2/19	REVISED -

STATE OF ILLINOIS
DEPARTMENT OF TRANSPORTATION

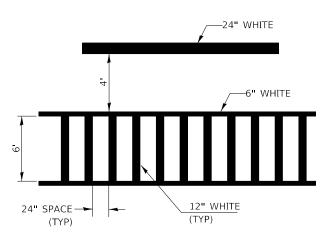
DAVENA			4 DI (11)		IADV	ROUTE	SECTION		COUNTY	TOTAL SHEETS	SHEET NO.
PAVEM	ENI	IVI/	ARKING	i SUMIN	IARY	VARIOUS	D3 HT PVMNT MRK RPR	21-13	VARIOUS	15	7
									CONTRACT	NO. 46	560
SHEET 1	OF	1	SHEETS	STA.	TO STA.		TILLINOIS	EED A	ID PROJECT		



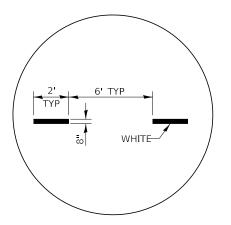
<u>LEFT TURN LANE</u> TYPICAL APPLICATION



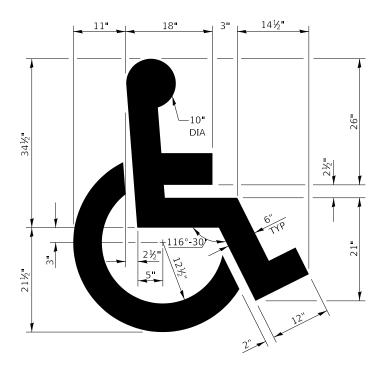
TYPICAL SPACING DETAIL FOR CROSSWALKS AND STOP BARS



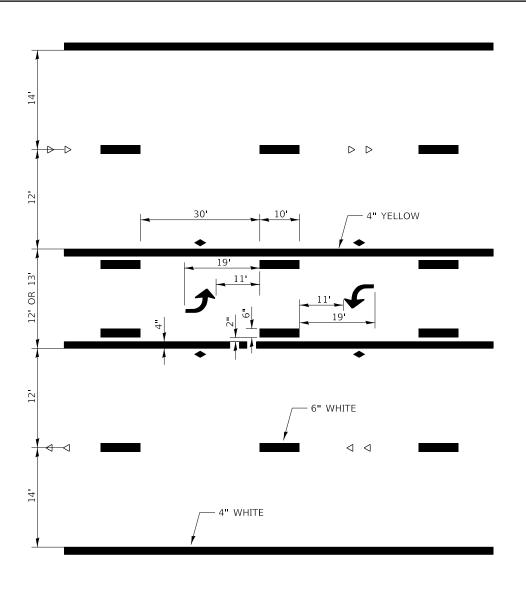
TYPICAL SPACING DETAIL FOR CROSSWALKS AND STOP BARS



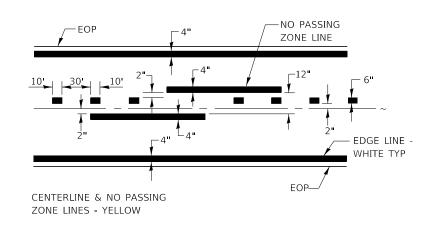
ADVANCE AND INTERSECTION LANE
DIVIDER, INTERSTATE RAMP
TRANSITION LINES LINES



TYPICAL DETAIL FOR PAINTING HANDICAP MARKINGS

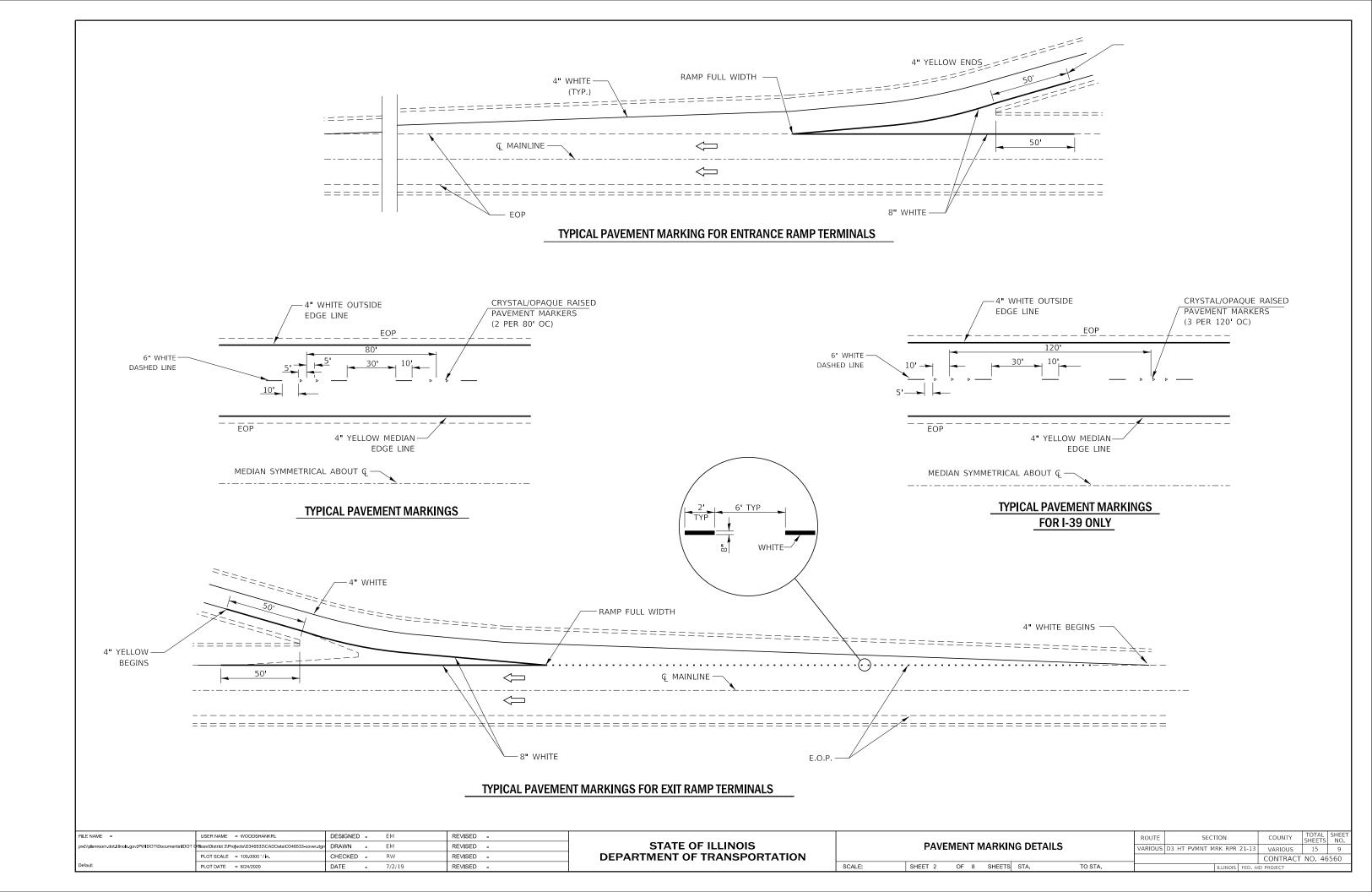


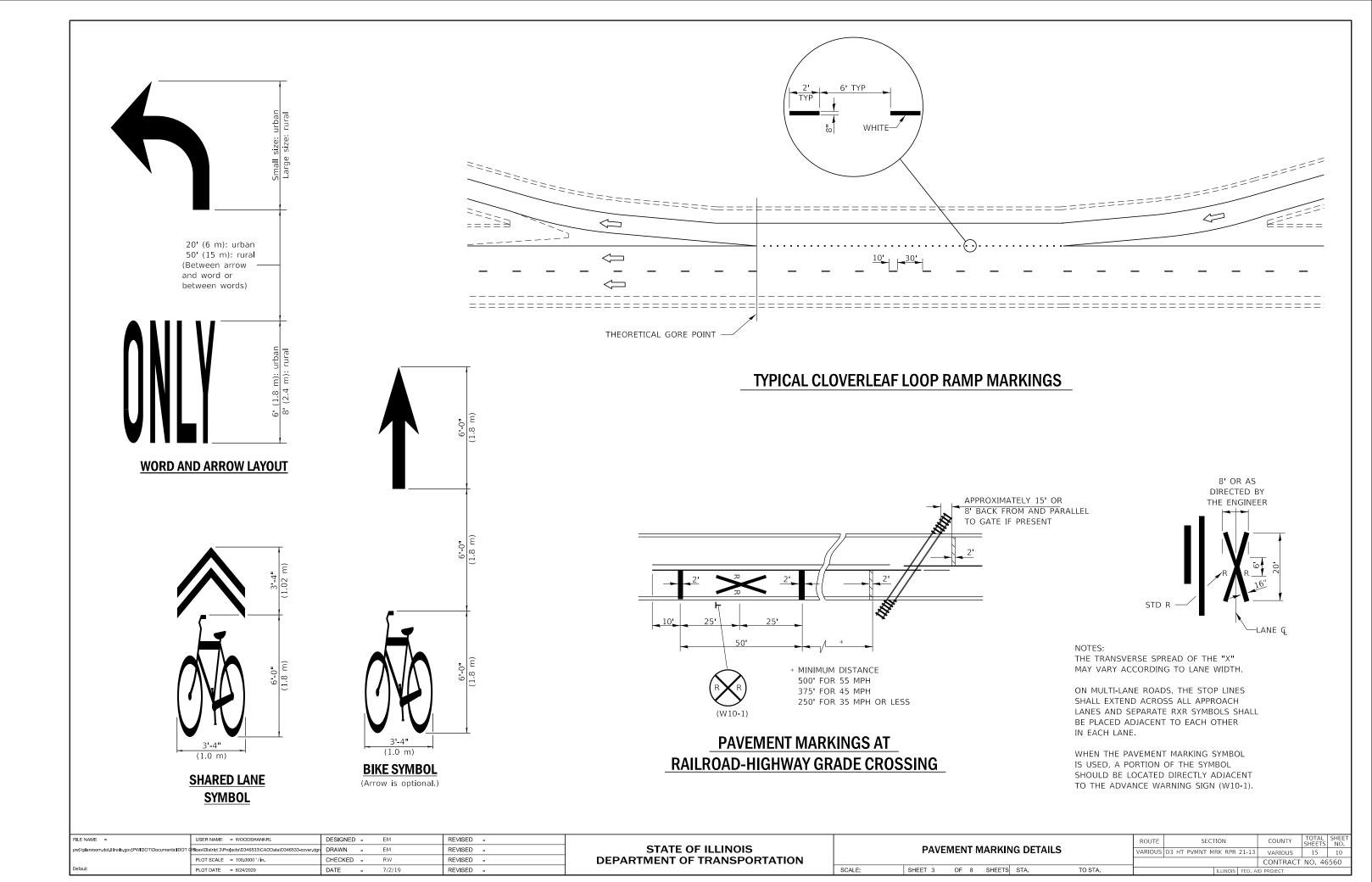
TYPICAL APPLICATION @ TWO WAY LEFT TURN LANE (TWLTL)

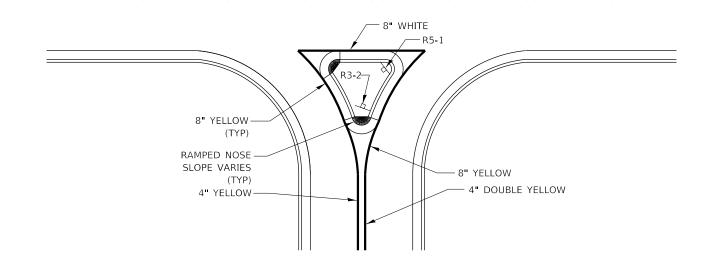


PAVEMENT MARKING

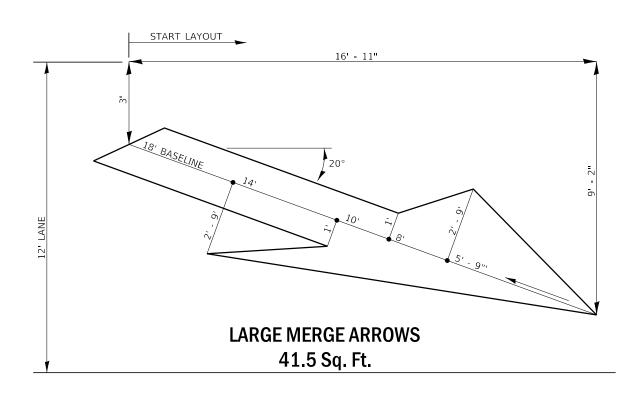
FILE NAME =	USER NAME = WOODSHANKRL	DESIGNED - EM	REVISED -				ROUTE	SECTION	COUNTY	TOTAL SHEET
pw:\\planroom.dot.llllnols.gov:PWIDOT	r\Documents\IDOT offices\District 3\Projects\D346533\CADData\D3465	33-cover.dgn DRAWN - EM	REVISED -	STATE OF ILLINOIS		PAVEMENT MARKING DETAILS	VARIOUS D3 HT	F PVMNT MRK RPR 21-13	VARIOUS	15 8
	PLOT SCALE = 100.0000 '/in.	CHECKED - RW	REVISED -	DEPARTMENT OF TRANSPORTATION					CONTRACT	NO. 46560
Default	PLOT DATE = 6/24/2020	DATE - 7/2/19	REVISED -		SCALE:	SHEET 1 OF 8 SHEETS STA. TO STA.		ILLINOIS FED. A	ID PROJECT	

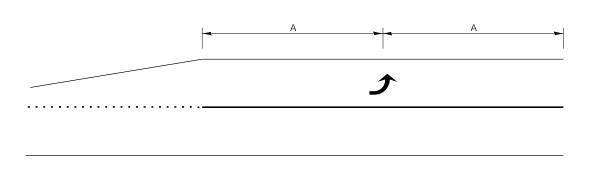




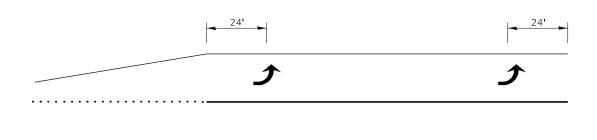


RIGHT IN RIGHT OUT ACCESS PAVEMENT MARKING

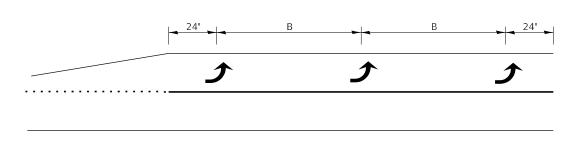




99' AND UNDER



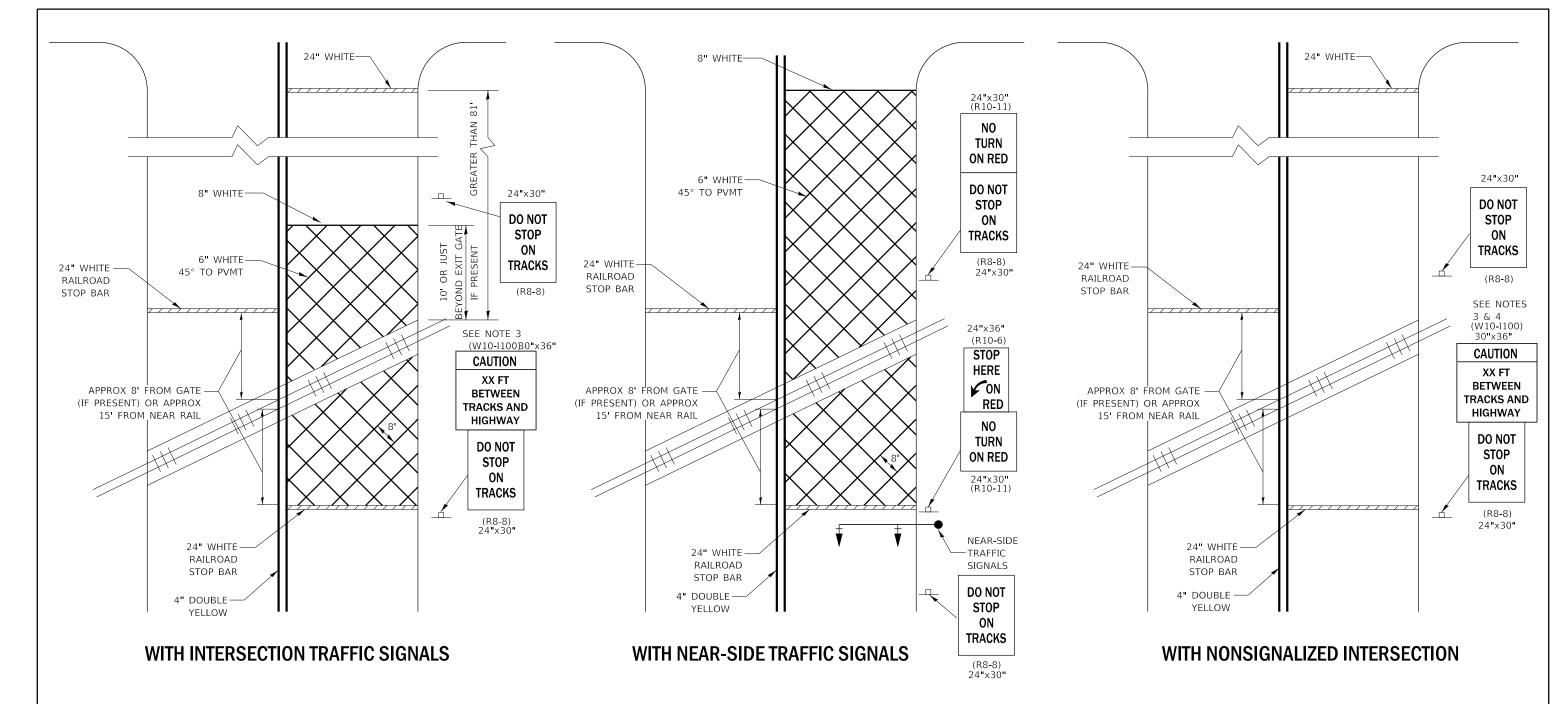
100' TO 149'



150' AND LONGER

TYPICAL PLACEMENT OF ARROWS IN TURN LANES

FILE NAME =	USER NAME = WOODSHANKRL	DESIGNED -	EM	REVISED -			R			SECTION	COUNTY TO	FTS NO
pw:\\planroom.dot.lllinois.gov:PWIDOT\Documents\IDOT	offices\District 3\Projects\D346533\CADData\D346533-cover.de	n DRAWN -	EM	REVISED -	STATE OF ILLINOIS		PAVEMENT MARKING DETAILS		VARIOUS [D3 HT PVMNT MRK RPR 21-13	VARIOUS 1	.5 11
	PLOT SCALE = 100.0000'/in.	CHECKED -	RW	REVISED -	DEPARTMENT OF TRANSPORTATION				,		CONTRACT NO	. 46560
Default	PLOT DATE = 6/24/2020	DATE -	7/2/19	REVISED -		SCALE:	SHEET 4 OF 8 SHEETS STA.	TO STA.		ILLINOIS FED. AII	PROJECT	



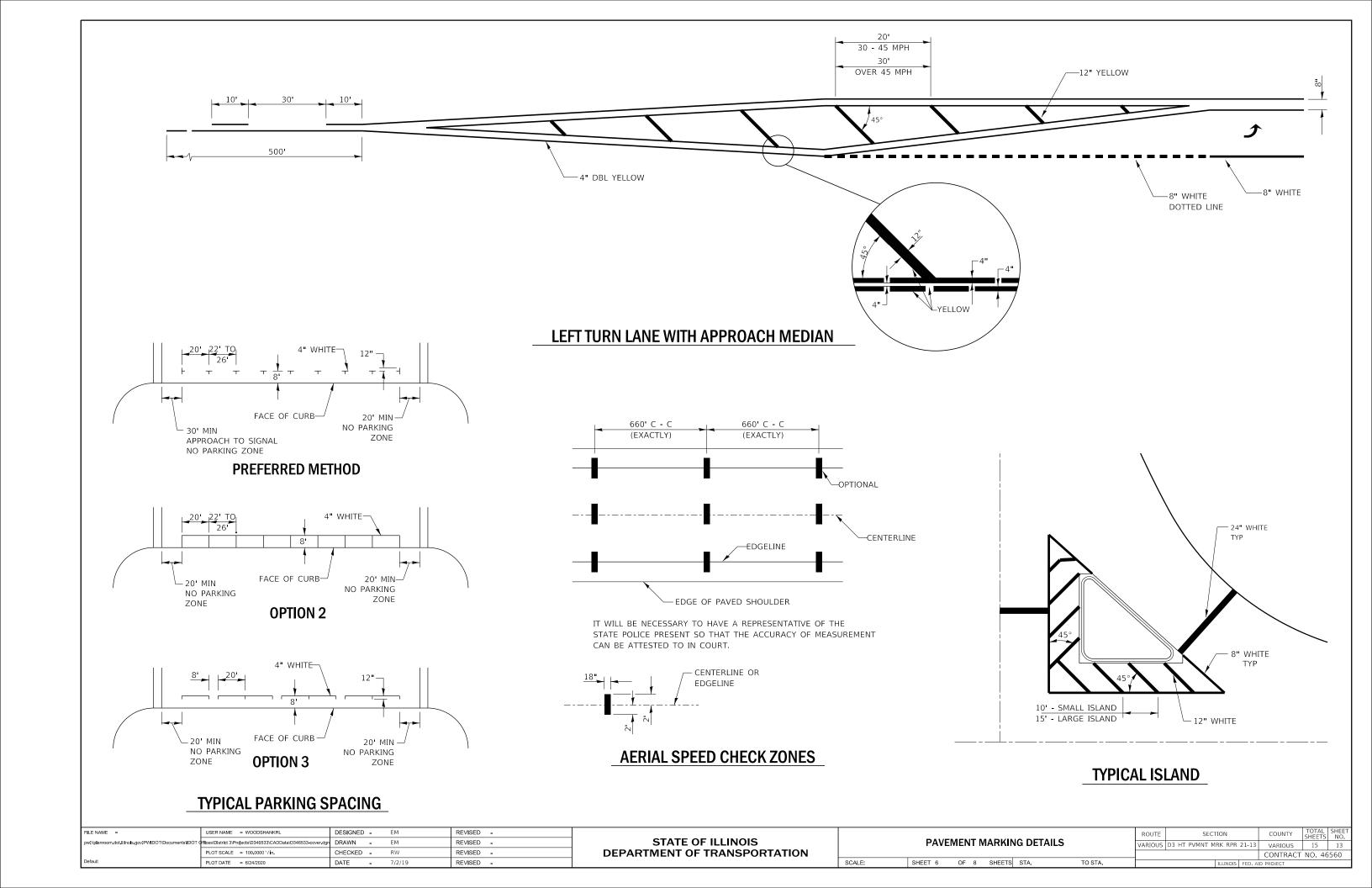
- NOTE: 1. PAVEMENT MARKINGS TO BE INSTALLED ONLY ON APPROACHES TO INTERSECTIONS CONTROLLED BY TRAFFIC SIGNALS WHICH ARE INTERCONNECTED WITH THE RAILROAD WARNING SIGNALS.
 - 2. WHERE NEAR-SIDE TRAFFIC SIGNALS ARE USED THE PAVEMENT MARKINGS EXTEND TO THE INTERSECTION.
 - 3. DISTANCE TO BE SHOWN ON SIGN MEASURED FROM A POINT 6 FEET FROM THE RAIL CLOSEST TO THE INTERSECTION OR FROM THE CLOSEST POINT ALONG THE EXIT GATE IF PRESENT OVER THE ROADWAY WHEN IN THE LOWERED POSITION TO THE STOP BAR OR CROSSWALK, WHICH EVER IS CLOSEST, ROUNDED DOWN TO NEAREST 5 FEET. WHERE THERE IS NO STOP LINE, MEASURE TO POINT WHERE DRIVER HAS A VIEW OF APPROACHING TRAFFIC.

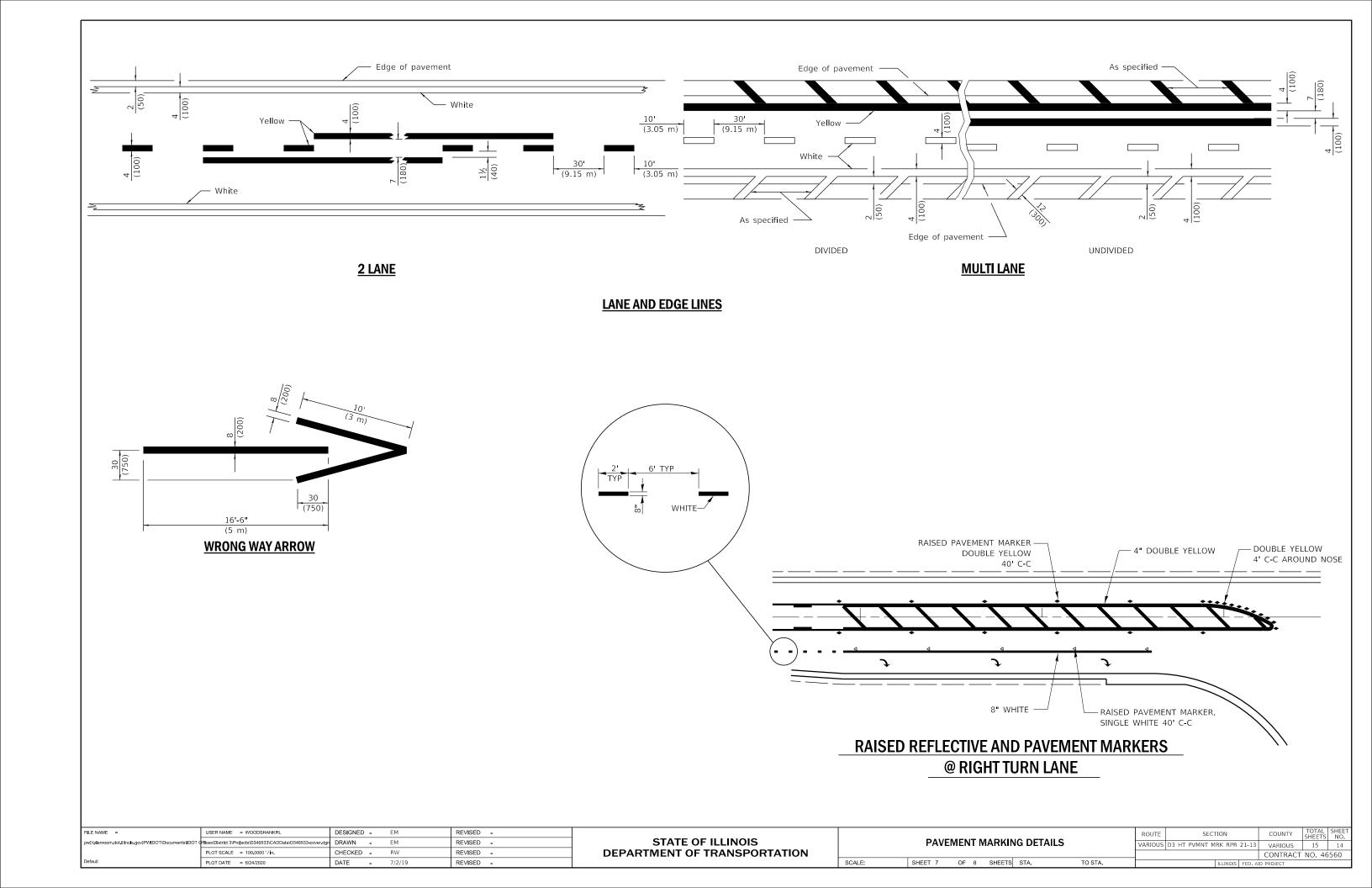
4. THE CLEARANCE SIGN IS ALSO TO BE USED AS AN INTERIM MEASURE AT LOCATIONS WITH INTERCONNECTED INTERSECTION TRAFFIC SIGNALS WHERE IT IS PLANNED TO CHANGE THEM TO NEAR-SIDE SIGNALS AT A FUTURE TIME. IN THIS CASE, THE DISTANCE TO BE SHOWN ON THE SIGN IS MEASURED FROM THE EDGE OF THE STRIPED-OUT AREA INSTEAD OF 6 FEET FROM THE RAIL. THE SIGN IS TO BE REMOVED WHEN THE NEAR-SIDE SIGNALS ARE INSTALLED AND THE PAVEMENT MARKINGS EXTEND TO THE INTERSECTION.

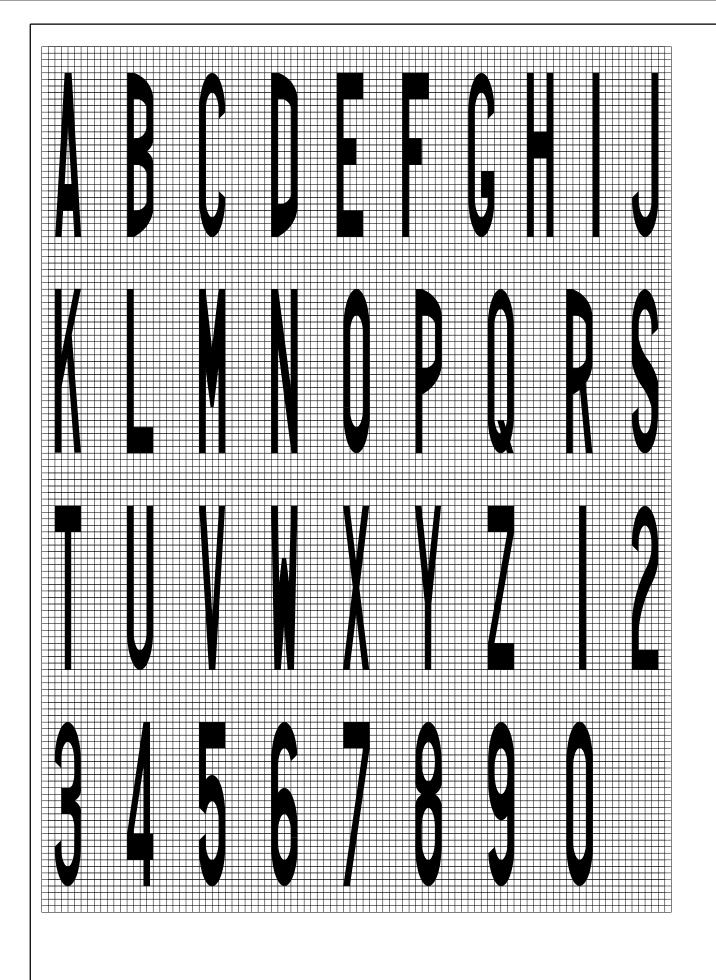
FILE NAME =	USER NAME = WOODSHANKRL	DESIGNED -	EM	REVISED -	
pw:\\planroom.dot.llllnols.gov:PWIDOT\Documents\IDOT	ffices\District 3\Projects\D346533\CADData\D346533-cover.dgn	DRAWN -	EM	REVISED -	
	PLOT SCALE = 100.0000'/in.	CHECKED -	RW	REVISED -	
Default	PLOT DATE = 6/24/2020	DATE -	7/2/19	REVISED -	


STATE OF ILLINOIS DEPARTMENT OF TRANSPORTATION

DAVEMENT MARKING RETAIL O	ROUTE	SECTION	COUNTY	TOTAL SHEET SHEETS NO.	
PAVEMENT MARKING DETAILS	VARIOUS	D3 HT PVMNT MRK RPR 21	l-13 VARIOUS	15	12
			CONTRACT	NO. 46	560
SHEET 5 OF 8 SHEETS STA. TO STA.		ILLINOIS FED. AID PROJECT			









	a	
		a

Legend Height	Arrow Size	а			
6' (1.8 m)	Small	2.9 (74)			
8' (2.4 m)	Large	3.8 (96)			

The space between adjacent letters or numerals should be approximately 3 (75) for 6' (1.8 m) legend and 4 (100) for 8' (2.4 m) legend.

LETTER AND ARROW GRID SCALE

FILE NAME =	USER NAME = WOODSHANKRL	DESIGNED -	EM	REVISED -		PAVEMENT MARKING DETAILS		ROUTE	SECTION	COUNTY	TOTAL SHEET SHEETS NO.
pw:\\planroom.dot.lillinois.gov:PWIDOT\Documents\IDOT	Offices\District 3\Projects\D346533\CADData\D346533-cover.dgn	DRAWN -	EM	REVISED -	STATE OF ILLINOIS			VARIOU	S D3 HT PVMNT MRK RPR 21-13	VARIOUS	15 15
	PLOT SCALE = 100.0000 '/in.	CHECKED -	RW	REVISED -	DEPARTMENT OF TRANSPORTATION	SCALE: SHEET 8 OF 8 SHEETS STA. TO STA.				CONTRAC	T NO. 46560
Default	PLOT DATE = 6/24/2020	DATE -	7/2/19	REVISED -				ILLINOIS FED. A	AID PROJECT		