01-19-2024 LETTING ITEM 071

INDEX OF SHEETS

- COVER
- GENERAL NOTES AND HIGHWAY STANDARDS
- SUMMARY OF QUANTITIES
- SCHEDULES OF QUANTITIES 5-6
- **EXISTING TYPICAL SECTIONS**
- PROPOSED TYPICAL SECTIONS 9-10
- 11-14 **DOUBLE ROADWAY PLANS**
- SPECIAL DETAILS

SOUTHERN ILLINOIS ELECTRIC CO-OP 7420 OLD US HIGHWAY 51 DONGOLA, ILLINOIS 62926 FRONTIER COMMUNICATIONS 614 FERRY STREET METROPOLIS, ILLINOIS 62960

VILLAGE OF BELKNAP 200 EAST MAIN STREET BELKNAP, ILLINOIS 62908

MILLSTONE WATER DISTRICT 110 MAIN STREET EDDYVILLE, ILLINOIS 62928

COMMUNICATIONS

CLEARWAYE COMMUNICATIONS 2 NORTH VINE STREET HARRISBURG, ILLINOIS 62946

MARATHON 539 SOUTH MAIN STREET FINDLAY, OHIO 45840

STATE OF ILLINOIS **DEPARTMENT OF TRANSPORTATION PLANS FOR PROPOSED** SURFACE TRANSPORTATION RURAL PROGRAM / REBUILD ILLINOIS PROGRAM

JOHNSON COUNTY HIGHWAY

DEPARTMENT

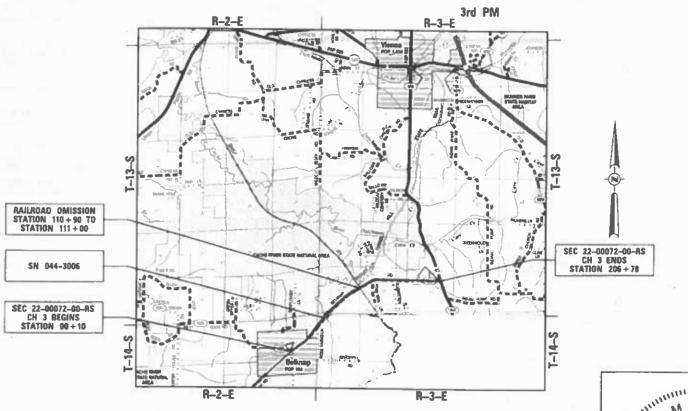
SECTION 22-00072-00-RS

F.A.S. ROUTE 928

PROJECT NO. 7YLX(091) CH 3 (BELKNAP RD.) RESURFACING

FROM MAIN ST TO US 45

JOB NO. C-99-004-24



SECTION

22-00072-00-RS

CONTRACT NO. 99723

JOHNSON

15

CONTRACT NO. 99723

928

LOCATION OF SECTION INDICATED THUS: --

DESCRIPTION OF WORK

THIS PROJECT CONSISTS OF IMPROVING CH 3 (BELKNAP RD.) FROM MAIN ST. IN BELKNAP TO US 45. THIS PROJECT SHALL CONSIST OF HOT-MIX ASPHALT OVERLAY FOR THE ENTIRE LENGTH OF THE PROJECT. ALSO INCLUDED SHALL BE AGGREGATE WEDGE SHOULDERS, ENTRANCE AND SIDEROAD IMPROVEMENTS, GUARDRAIL REMOVAL AND REPLACEMENT, LOCALIZED PAVEMENT PATCHING, HMA MILLING, PAVEMENT MARKING, AND ASSOCIATED WORK

1.5 MILES APPROXIMATE SCALE

GROSS LENGTH = 20668 FT. = 3.91 MILE NET LENGTH = 20658 FT. = 3.91 MILE

> Hutchison Engineering, Inc.

062-058271
REGISTERED
PROFESSIONAL
ENGINEER
OF ILLINITIAL
PROPERTY OF ILLINITIAL
REGISTERED
PROFESSIONAL
ENGINEER SIGNATURE ENGINEER'S SEAL EXPIRES 11/30/2023

APPROVED JOHNSON COUNTY ENGINEER PASSED 2023 LOCAL ROADS & STREETS Released Fo Bid Based on Limited Revi

REGION FIVE ENGINEER

STATE OF ILLINOIS

DEPARTMENT OF TRANSPORTATION

3R GUIDELINES

DESIGN SPEED = 50 MPH

SCALE - DOUBLE PLAN -

1-800-892-0123

ADT (2023): 550

JOINT UTILITY LOCATION INFORMATION FOR EXCAVATION

FUNCTIONAL CLASSIFICATION: MAJOR COLLECTOR

GENERAL NOTES

- 1. THE LOCATION OF UNDERGROUND UTILITIES SHOWN ON THE PLANS REPRESENTS THE BEST KNOWLEDGE OF THE COUNTY AND THE INDICATED ADJUSTMENTS OR RECONSTRUCTION ARE CONSIDERED TO BE REASONABLY ACCURATE. IT SHALL BE THE CONTRACTOR'S RESPONSIBILITY TO VERIFY LOCATIONS OF UNDERGROUND INSTALLATIONS BEFORE STARTING CONSTRUCTION OPERATIONS. THE CONTRACTOR SHALL INDEMNIFY THE COUNTY, ITS OFFICERS, AND EMPLOYEES AGAINST ALL CLAIMS DUE TO DAMAGE TO CORPORATE OR PRIVATE PROPERTY RESULTING FROM HIS CONSTRUCTION OPERATIONS AS DESCRIBED IN ARTICLE 107.20 AND 107.26 OF THE STANDARD SPECIFICATIONS FOR ROAD AND BRIDGE CONSTRUCTION.
- THE CONTRACTOR MAY BE REQUIRED TO CONDUCT SOME OF HIS GRADING OPERATIONS AROUND TRANSMISSION POLES AND UNDER TRANSMISSION LINES. THE ADDED COST OF DOING SO SHALL BE INCLUDED WITH THE COST OF THE CONTRACT.
- WHERE SECTION OR SUB-SECTION MONUMENTS ARE ENCOUNTERED, THE ENGINEER SHALL BE NOTIFIED
 BEFORE SUCH MONUMENTS ARE REMOVED. THE CONTRACTOR SHALL PROTECT AND PRESERVE PROPERTY
 MARKERS AND MONUMENTS UNTIL THE OWNER, AN AUTHORIZED SURVEYOR OR AGENT HAS WITNESSED OR
 OTHERWISE REFERENCED THEIR LOCATION.
- WHEREVER IN THESE PLANS REFERENCE IS MADE TO THE "STANDARD SPECIFICATIONS", IT IS UNDERSTOOD TO INCLUDE THE "SUPPLEMENTAL SPECIFICATIONS" INCLUDED IN THE PROPOSAL.
- THE CONTRACTOR WILL BE REQUIRED TO COMPLY WITH ALL STATE REGULATIONS REGARDING AIR, WATER AND NOISE POLLUTION. THE CONTRACTOR WILL NOT BE ALLOWED TO BUILD FIRES ON THE SITE
- 6. IT IS THE CONTRACTOR'S RESPONSIBILITY TO ASCERTAIN EXISTING FIELD CONDITIONS BEFORE BIDDING ON THIS PROJECT, SPECIFICALLY AS THEY RELATE TO THE LUMP SUM PAY ITEMS.
- 7. THE CONTRACTOR SHALL NOTIFY THE AGENCIES AND UTILITIES AT LEAST 10 (TEN) DAYS PRIOR TO ANY CONSTRUCTION IN THE AREA AND SHALL COMPLY WITH ALL RESTRICTIONS FOR EQUIPMENT MOVEMENTS AND CLEARANCES AS REGARDS TO THEIR FACILITIES.
- B. BEFORE STARTING ANY EXCAVATION, THE CONTRACTOR MUST CALL J.U.L.I.E. AT 1-800-892-0123 or 811 FOR FIELD LOCATIONS OF BURIED ELECTRICAL, TELEPHONE, GAS FACILITIES, AND ALL PUBLIC UTILITIES. A 48 HOUR NOTIFICATION IS REQUIRED.
- VERIFICATION OF DIMENSIONS: IT IS THE CONTRACTOR'S RESPONSIBILITY TO VERIFY ALL DIMENSIONS AND CONDITIONS EXISTING IN THE FIELD PRIOR TO CONSTRUCTION AND ORDERING MATERIALS.
- THE CONTRACTOR SHALL BE REQUIRED TO PROVIDE ACCESS TO ABUTTING PROPERTY OWNERS AT ALL TIMES DURING CONSTRUCTION OF THE PROJECT.
- 11. DURING CONSTRUCTION OPERATIONS, IF ANY LOOSE MATERIAL IS DEPOSITED IN THE FLOW LINE OF DITCHES, GUTTERS OR DRAINAGE STRUCTURES SO THAT THE NATURAL FLOW OF WATER IS OBSTRUCTED, IT SHALL BE REMOVED AT THE CLOSE OF EACH WORKING DAY. AT THE CONCLUSION OF CONSTRUCTION OPERATIONS, ALL DRAINAGE STRUCTURES SO AFFECTED SHALL BE FREE FROM ALL DEBRIS. THIS WORK SHALL BE INCLUDED WITH THE COST OF THE CONTRACT.
- 12. TRAFFIC SIGNS REMOVED MUST BE RESET AT THEIR PERMANENT LOCATIONS IN A WORKMANLIKE MANNER AND VISIBLE TO TRAFFIC ON THE ROADWAY AS DIRECTED BY THE ENGINEER. THESE SIGNS SHALL BE RESET BEFORE THE ROADWAY IS OPEN TO TRAFFIC. COST OF SUCH WORK SHALL BE INCLUDED WITH THE COST OF THE CONTRACT.
- 13. ALL PROPOSED PAVEMENT WIDTHS ARE MEASURED EDGE TO EDGE OF PAVEMENT UNLESS OTHERWISE SHOWN ON THE PLANS
- 14. ANY REFERENCE TO STANDARDS THROUGHOUT THE PLANS SHALL BE INTERPRETED TO REFER TO THE LATEST STANDARDS OF THE ILLINOIS DEPARTMENT OF TRANSPORTATION AS SHOWN ON THE TABULATION OF REQUIRED STANDARDS SHOWN IN THE PLANS.
- 15. ALL EXISTING PRIVATELY OWNED UTILITIES REQUIRING ADJUSTMENT WILL BE MADE BY THE UTILITY COMPANY INVOLVED. WHERE NO PROVISIONS HAVE BEEN MADE FOR ADJUSTMENTS ON THE PLANS, NO ADDITIONAL COMPENSATION WILL BE ALLOWED DUE TO DELAYS OR INCONVENIENCES CAUSED BY THE UTILITY ADJUSTMENTS.
- 16. ALL DISTURBED TURF AREAS SHALL BE SEEDED WITH A CLASS 2 SEED MIXTURE, FERTILIZED, AND MULCHED IN ACCORDANCE WITH SECTIONS 250 AND 251 OF THE STANDARD SPECIFICATIONS. THIS WORK SHALL BE CONSIDERED INCLUDED IN THE COST OF THE CONTRACT.
- 17. EROSION CONTROL SHALL BE IN ACCORDANCE WITH SECTION 280 OF THE STANDARD SPECIFICATIONS, THE HIGHWAY STANDARDS CONTAINED HEREIN, AND AS DIRECTED BY THE ENGINEER. THIS WORK SHALL BE INCLUDED IN THE COST OF THE CONTRACT.

THE FOLLOWING RATES OF APPLICATION HAVE BEEN ASSUMED IN CALCULATING PLAN QUANTITIES:

AGGREGATE	2.05	TON/CY
HOT-MIX ASPHALT	0.056	TON/SY-IN
BITUMINOUS MATERIALS (TACK COAT) (ON EX PAVEMENT)	0.05	LB/SF
BITUMINOUS MATERIALS (TACK COAT) (BETWEEN LIFTS)	0.025	LB/SF

HIGHWAY STANDARDS

000001-08	STANDARD SYMBOLS, ABBREVIATIONS AND PATTERNS
001006	DECIMAL OF AN INCH AND OF A FOOT
280001-07	TEMPORARY EROSION CONTROL SYSTEMS
442201-03	CLASS C AND D PATCHES
630001-13	STEEL PLATE BEAM GUARDRAIL
630301-09	SHOULDER WIDENING FOR TYPE 1 (SPECIAL) GUARDRAIL TERMINAL
631011-10	TRAFFIC BARRIER TERMINAL, TYPE 2
631032-10	TRAFFIC BARRIER TERMINAL, TYPE 6A
701006-05	OFF-RD OPERATIONS, 2L, 2W, 15' TO 24" FROM PAVEMENT EDGE
701201-05	LANE CLOSURE, 2L, 2W, DAY ONLY, FOR SPEEDS > 45 MPH
701301-04	LANE CLOSURE, 2L, 2W, SHORT TIME OPERATIONS
701306-04	LANE CLOSURE, 2L, 2W, SLOW MOVING OPERATIONS DAY ONLY, FOR SPEEDS > 45 MPH
701311-03	LANE CLOSURE, 2L, 2W MOVING OPERATIONS - DAY ONLY
701901-09	TRAFFIC CONTROL DEVICES
725001-01	OBJECT AND TERMINAL MARKERS
780001-05	TYPICAL PAVEMENT MARKINGS
781001-04	TYPICAL APPLICATIONS RAISED REFLECTIVE PAVEMENT MARKERS
782006-01	GUARDRAIL AND BARRIER WALL REFLECTOR MOUNTING DETAILS
BLR 18-6	TRAFFIC CONTROL DEVICES - DAY LABOR MAINTENANCE
BLR 24-2	MAILBOX TURNOUT FOR LOCAL ROADS

HMA MIX TABLE

MIXTURE USE(S):	SURFACE	BINDER
AC/PG:	PG 64-22	PG 64-22
DESIGN AIR VOIDS	4% @ NDES=50	4% @ NDES=50
MIXTURE COMP		
(GRADATION)	IL-9.5	IL-9.5
FRICTION		
AGGREGATE	MIX "C"	N/A
MIXTURE WEIGHT	112	112
QUALITY MANAGE-		
MENT PROGRAM	QC/QA	QC/QA
SUBLOT SIZE	N/A	N/A
MATERIAL TRANSFER DEVICE		
(REQUIRED?)	N/A	N/A

_			
	USER NAME = CBurke	DESIGNED CMB	REVISED =
		DRAWN CJB	REVISED =
	PLOT SCALE = 40.0000 ' / in	CHECKED - BMB	REVISED =
0	PLOT DATE = 10/5/2023	DATE 8/2023	REVISED -

COUNTY HIGHWAY 3 (BELKNAP ROAD) GENERAL NOTES AND HIGHWAY STANDARDS	F.A.S RTE.	SECTION	COUNTY	TOTAL SHEETS	SHEET NO.
CENEDAL NOTES AND HIGHWAY STANDARDS		22-00072-00-RS	JOHNSON	15	2
GENERAL NOTES AND INGINVAL STANDARDS			CONTRACT	NO. 99	723
SHEET 1 OF 1 SHEETS		LILLINOIS EED AT	D BBOIECT		

				COUNTY
				ROADW AY
CODE			TOTAL	0005
NO .	ΠΕΜ	UNIT	QUANT ITY	RURAL
40600290	BITUMINOUS MATERIALS (TACK COAT)	POUND	34840	34840
40600370	LONGITUDINAL JOINT SEALANT	FOOT	20658	20658
40600982	HOT-MIX ASPHALT SURFACE REMOVAL - BUTT JOINT	SQ YD	1015	1015
10000302	THE THE VICTORIAL SOUTHER SOUT	34 15		
40600990	TEMPORARY RAMP	SQ YD	179	179
40602978	HOT-MIX ASPHALT BINDER COURSE, IL- 9.5, N50	TON	4295	4295
	· · · ·			
40604050	HOT-MIX ASPHALT SURFACE COURSE, IL-9.5, MIX "C", N50	TON	4440	4440
44000161	HOT-MIX ASPHALT SURFACE REMOVAL, 3"	SQ YD	1573	1573
44201329	CLASS C PATCHES, TYPE II, 8 INCH	SQ YD	100	100
48102100	AGGREGATE WEDGE SHOULDER, TYPE B	TON	3086	3086
63000003	STEEL PLATE BEAM GUARDRAIL, TYPE A, 9 FOOT POSTS	FOOT	237.5	237.5
63100045	TRAFFIC BARRIER TERMINAL, TYPE 2	EACH	2	2
63100167	TRAFFIC BARRIER TERMINAL, TYPE 1 (SPECIAL) TANGENT	EACH	2	2
63200310	GUARDRAIL REMOVAL	FOOT	478	478
67100100	MOBILIZATION	L SUM	1	1
70300100	SHORT TERM PAVEMENT MARKING	FOOT	2066	2066
	-	-	-	

* SPECIALTY ITEMS

USER NAME = CBurke	DESIGNED -	CMB	REVISED -
	DRAWN -	CJB	REVISED -
PLOT SCALE = 100.0000 ' / In.	CHECKED -	вмв	REVISED -
PLOT DATE = 10/3/2023	DATE -	7/2023	REVISED -

SCALE: N/A

COUNTY	HIGHWAY 3 (BELKNAP ROAD)	F.A.S. RTE.	SECTION	COUNTY
SUMMARY OF QUANTITIES		928	22-00072-00-RS	JOHNSON
30	JUMANI OF GOANTITIES			CONTRA
LICET 1	OE 3 CHEETC			

JOHNSON

ME: V:\5170 - CH 3 Resurfacing (Johnson)\CADD\CADD

* SPECIALTY ITEMS



USER NAME = CBurke	DESIGNED -	CMB	REVISED -
	DRAWN -	CJB	REVISED -
PLOT SCALE = 100.0000 / In.	CHECKED -	BMB	REVISED -
PLOT DATE = 10/3/2023	DATE -	7/2023	REVISED -

COUNTY	HIGHWA	Y 3 (B	ELKNAP	ROAD)	
SU	MMARY	OF QU	ANTITIES	S	
SHEET 2	OF 2	SHEETS			

SCALE: N/A

JOHNSON COUNTY ROADW AY

F.A.S. SECTION		COUNTY	TOTAL SHEETS	SHE		
928 22-00072-00-RS		JOHNSON	15	4		
				CONTRAC	T NO. 9	972
		ILLINOIS				

MAILBOX TURNOUT SCHEDULE

		40604050
STATION	SIDE	HOT-MIX ASPHALT SURFACE COURSE, IL-9.5, MIX "C", N50
		TON
116+20	RT	2.5
130+90	RT	2.5
153+35	RT	2.5
195+70	RT	2.5
203+15	RT	2.5
TOTAL		12.5
USE		13

SHORT TERM PAVEMENT MARKING SCHEDULE

SHORT TERRIT AVEINERT WARRING SCHEDOLE							
		70300100	70300150				
		SHORT TERM	SHORT TERM				
STATION T	O STATION	PAVEMENT	PAVEMENT				
		MARKING	MARKING REMOVAL				
		FOOT	SQ FT				
00+10	110+90	1108.0	369.3				
RAILROAD C	MISSION ST	A 110+90 TO ST	A 111+00				
111+00	206+78	957.8	319.3				
TOTAL		2065.8	688.6				
USE		2066	689				
	•	•	·				

SIDEROAD SCHEDULE

			· ·		
			40604050		
			HOT-MIX ASPHALT		
STATION	ROAD NAME	SIDE	SURFACE COURSE,		
			IL-9.5, MIX "C", N50		
			TON		
42+15	ROSE FARMS LN	RT	40.0		
128+05	FORMAN LN	RT	20.6		
128+60	HERON POND LN	LT	16.1		
152+50	ALLBRITTEN LN	RT	15.1		
TOTAL			91.9		
USE	·		92		
		•			

REFLECTIVE PAVEMENT MARKER SCHEDULE

REFI	LECTIVE PAV	EMENT MAR	KER SCHEDULE
STATION TO STATION		78100100	78300200
		RAISED REFLECTIVE PAVEMENT MARKER RAISED REFLECTIV PAVEMENT MARKE	
		EACH	
00+10	110+90	139	139
RAILROAD C	MISSION ST	TA 110+90 TO	STA 111+00
111+00	126+45	20	20
126+45	133+95	19	19
133+95	206+78	92	92
TOTAL		270	270
USE		270	270

				40604050	
STATION	SIDE	ТҮРЕ	WIDTH	HOT-MIX ASPHALT SURFACE COURSE, IL-9.5, MIX "C", N50	
			FOOT	TON	
1+60	RT	PE	16	1.1	
1+90	LT	PE	20	1.4	
6+35	RT	FE	22	1.5	
6+75	LT	FE	14	1.0	
46+30	RT	FE	20	1.4	
47+80	LT	PE	18	1.2	
57+40	RT	FE	14	1.0	
58+10	LT	FE	14	1.0	
65+45	LT	FE	12	0.9	
65+45	RT	PE	18	1.2	
75+75	LT	FE	14	1.0	
83+50	RT	FE	14	1.0	
93+75	RT	FE	24	2.4	
96+25	LT	FE	22	1.5	
101+95	RT	FE	18	1.2	
109+30	LT	FE	24	1.7	
116+05	RT	FE	20	1.4	
116+20	LT	PE	18	1.2	
131+05	LT	PE	18	1.2	
136+65	RT	FE	16	1.1	
149+90	RT	FE	14	1.0	
151+35	LT	FE	16	1.1	
152+90	LT	PE	24	2.0	
153+15	LT	PE	18	1.2	
155+20	LT	FE	14	1.0	
170+10	RT	FE	14	1.0	
170+35	LT	FE	12	0.9	
180+80	RT	FE	12	0.9	
181+85	LT	FE	12	0.9	
193+80	LT	FE	14	1.0	
195+45	LT	PE	12	0.9	
203+10	LT	FE	18	1.2	
205+80	LT	FE	18	1.2	
TOTAL				39.8	
USE				40	

PAVEMENT MARKING SCHEDULE

				78001100		78001110		78001180
			PAINT PAVEMENT MARKING					
	STATION TO STATION SIDE DESCRIPTION		LETTERS & SYMBOLS		4"		24"	
STATION	TO STATION	SIDE	DESCRIPTION	SOLID WHIT	·c	SOLID	SKIP-DASH	COLID WILLIEF
				30LID WHIT	Е.	YELLOW	YELLOW	SOLID WHITE
				SQ FT			FOOT	
00+10	42+15	RT	EDGE LINE		4205.0			
00+10	110+90	LT	EDGE LINE		11080.0			
00+43	110+90	CL	CLSKIP-DASH				2761.8	
00+43 LT STOP BAR		STOP BAR					11.0	
42+15	110+90	RT	EDGE LINE		6875.0			
73+60	77+70	CL	EB NO PASSING			410.0		
82+50	86+60	CL	WB NO PASSING			410.0		
101+90	110+90	CL	EB NO PASSING			900.0		
10	7+20	RT	STOP BAR					11.0
10	7+45	RT	RAILROAD XING	61.2				
10	7+70	RT	STOP BAR					11.0
11	110+75 RT		STOP BAR					11.0
RAILROAD	OMISSION - S	STA 110+90	TO STA 111+00					
111+00	120+10	CL	WB NO PASSING			910.0		
111+00	129+00	CL	CLSKIP-DASH				450.0	
111+00	128+05	RT	EDGE LINE		1705.0			
111+00	128+60	LT	EDGE LINE		1760.0			
11	1+15	LT	STOP BAR					11.0
11	4+40	LT	STOP BAR					11.0
11	4+65	LT	RAILROAD XING	61.2				
11	4+90	LT	STOP BAR					11.0
120+90	130+00	CL	EB NO PASSING			910.0		
128+05	152+50	RT	EDGE LINE		2445.0			
128+60	206+78	LT	EDGE LINE		7818.0			
129+00	139+10	CL	WB NO PASSING			1010.0		
130+00	204+50	CL	CLSKIP-DASH				1862.5	
152+50	206+78	RT	EDGE LINE		5428.0			
175+55	183+40	CL	EB NO PASSING			785.0		
184+40	191+40	CL	WB NO PASSING			700.0		
196+00	206+50	CL	EB NO PASSING			1050.0		
204+50	206+50	CL	WB NO PASSING			200.0		
20	6+50	RT	STOP BAR					11.0
TOTAL				122.4	41316.0	7285.0	5074.3	88.0
USE				123		53676		88
								FΔS

SCALE: N/A

Hutchison Engineering, Inc.

	OSER WARE = COURSE	DESIGNED -	CMB	INEVISED -
		DRAWN -	CJB	REVISED -
	PLOT SCALE = 100.0000 ' / In.	CHECKED -	вмв	REVISED -
)	PLOT DATE = 10/3/2023	DATE -	7/2023	REVISED -

COUNTY HIGHWAY 3 (BELKNAP ROAD)	F.A.S. RTE	SECTION	COUNTY	TOTAL SHEETS	-
SCHEDULES OF QUANTITIES	928	22-00072-00-RS	JOHNSON	15	Ī
SOILEDOLES OF GOARTITIES			CONTRACT	NO. 99)
SHEET 1 OF 2 SHEETS		TUTNOS	•		_

PAVEMENT SCHEDULE

				PAVEMENT	SCHEDULE				
		40600290	40600370	40602978	40604050	X4401198	44000161	40600982	40600990
STATION TO STATION		BITUMINOUS	LONGITUDINAL	HOT-MIX ASPHALT	HOT-MIX ASPHALT	нот-мі	X ASPHALT	SURFACE	TEMPODARY
		MATERIALS	LONGITUDINAL	BINDER COURSE,	SURFACE COURSE,	REMOVAL			TEMPORARY
		(TACK COAT)	JOINT SEALANT	IL-9.5, N50	IL-9.5, MIX "C", N50	VAR.	3"	BUTT JOINT	RAMP
		POUND	FOOT	TON					
00+10	00+50	99.5	40.0	12.6	12.5		147.4		54.5
00+50	05+50	1026.8	500.0	127.8	126.6		1425.0	83.8	
05+50	16+45	1838.0	1095.0	228.7	226.2			79.6	
16+45	30+40	2341.5	1395.0	291.4	288.1				
30+40	58+80	4766.9	2840.0	593.2	586.6			146.7	
58+80	61+10	253.0	230.0		47.2	562.2			
61+10	63+50	402.8	240.0	50.1	49.6			146.7	
63+50	71+50	1342.8	800.0	167.1	165.2				
71+50	91+75	3399.0	2025.0	423.0	418.3				
91+75	99+80	1351.2	805.0	168.1	166.3				
99+80	110+90	1863.1	1110.0	231.9	229.3			146.7	24.4
RAILRO	AD OMIS	SSION STA 110+90	TO STA 111+00						
111+00	126+45	2593.3	1545.0	322.7	319.1			146.7	24.4
126+45	133+95	1258.9	750.0	156.7	154.9				
133+95	206+18	12123.8	7223.0	1508.7	1491.9				
206+18	206+78	178.5	60.0	12.5	12.4			264.5	75.1
TOTAL		34839.1	20658.0	4294.6	4294.1	562.2	1572.4	1014.5	178.6
USE		34840	20658	4295	4295	563	1573	1015	179

SHOULDER SCHEDULE

02+20 58+80 42+15	SIDE RT LT	48102100 AGGREGATE WEDGE SHOULDER, TYPE B TON 15.9		
02+20 58+80	RT	WEDGE SHOULDER, TYPE B TON		
02+20 58+80	RT	TYPE B TON		
58+80		TON		
58+80				
58+80		15.9		
	1.7			
42+15	LI	445.7		
72 1 13	RT	286.6		
58+80	RT	126.4		
110+90	RT	378.1		
61+10 110+90		378.1		
SSION ST	A 110+90 TO	O STA 111+00		
128+05	RT	129.5		
128+60	LT	133.6		
152+50	RT	185.6		
206+78	LT	593.6		
206+78	RT	412.1		
		3085.3		
USE				
	110+90 110+90 SSION ST 128+05 128+60 152+50	L10+90 RT L10+90 LT SSION STA 110+90 TO L28+05 RT L28+60 LT L52+50 RT 206+78 LT		

GUARDRAIL SCHEDULE

			63000003	63200310	72501000	78200005	63100167	63100045	X6310088	
STATION TO STATION		SIDE	STEEL PLATE BEAM GUARDRAIL, TYPE A,	I GUARDRAIL I		ER - GUARDRAIL REFLECTORS,	TRAFFIC BARRIER TERMINAL			
			9 FOOT POSTS	REIVIOVAL	DIRECT APPLIED	TYPE A	TYPE 1 (SPECIAL) TANGENT	TYPE 2	TYPE 6A (SPECIAL)	
			FOOT			EACH				
57+54	58+82	RT	50.0	128.9	1	4	1		1	
58+29	58+82	LT		53.7		2		1	1	
61+06	62+94	LT	112.5	178.6	1	5	1		1	
61+06	62+31	RT	75.0	116.0		3		1	1	
TOTAL			237.5	477.2	2	14	2	2	4	
USE			237.5	478	2	14	2	2	4	

ESTIMATED QUANTITIES SCHEDULE

PAY ITEM NO.	PAY ITEM DESCRIPTION	UNIT	QUANTITY
44201329	CLASS C PATCHES, TYPE II, 8 INCH	SQ YD	100

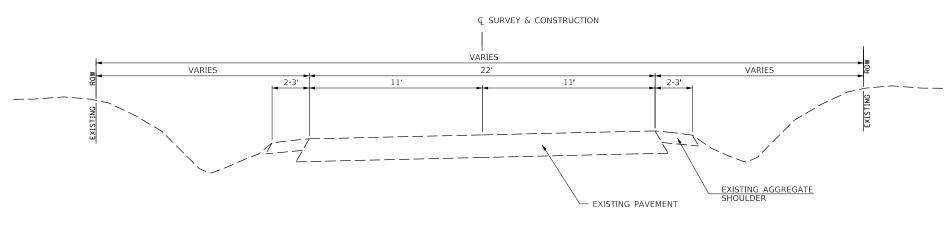
	chison eering, Inc.
--	------------------------

USER NAME = CBurke	DESIGNED -	СМВ	REVISED -	
	DRAWN -	CJB	REVISED -	
PLOT SCALE = 100.0000 ' / In.	CHECKED -	BMB	REVISED -	
PLOT DATE = 10/3/2023	DATE -	7/2023	REVISED -	

COUNTY HIGHWAY 3 (BELKNAP ROAD)	F.A.S RTE	SECTION	COUNTY	TOTAL SHEETS	
SCHEDULES OF QUANTITIES	928	22-00072-00-RS	JOHNSON	15	6
			CONTRAC	T NO. 99	9723
SHEET 2 OF 2 SHEETS		ILLINOIS	•		

EXISTING TYPICAL SECTION CH 3 (BELKNAP ROAD)

STATION 04+40 TO 16+45 STATION 30+40 TO 58+80 STATION 61+10 TO 63+50 STATION 71+50 TO 91+75 STATION 99+80 TO 110+90 RAILROAD OMISSION STATION 110+90 TO 111+00 STATION 111+00 TO 126+45 STATION 133+95 TO 206+80



EXISTING TYPICAL SECTION CH 3 (BELKNAP ROAD)

STATION 16+45 TO 30+40 STATION 63+50 TO 71+50 STATION 91+75 TO 99+80 STATION 126+45 TO 133+95

	Hutchison	
(UED	Engineering, Inc.	
2023	JOB# 5170	

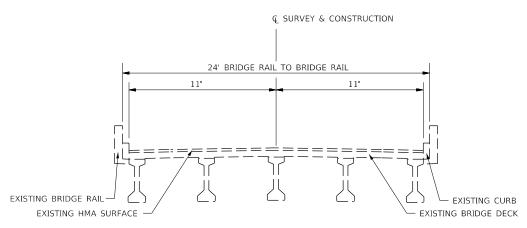
USER NAME = CBurke	DESIGNED -	CMB	REVISED -
	DRAWN -	HRC	REVISED -
PLOT SCALE = 10.0000 / In.	CHECKED -	вмв	REVISED -
PLOT DATE = 10/5/2023	DATE -	5/2023	REVISED -

STATE OF ILLINOIS	
DEPARTMENT OF TRANSPORTATION	

COUNTY HIGHWAY 3 (BELKNAP ROAD)	F.A.S. RTE	SECTION		COUNTY	TOTAL SHEETS	SHEET NO.
EXISTING TYPICAL SECTIONS	928	22-00072-00-RS		JOHNSON	15	7
EXISTING TITIOAL SECTIONS				CONTRACT	NO. 99	723
SHEET 1 OF 2 SHEETS		ILLINOIS	FED. AID	PROJECT		

EXISTING TYPICAL SECTION CH 3 (BELKNAP ROAD)

STATION 00+10 TO 04+40



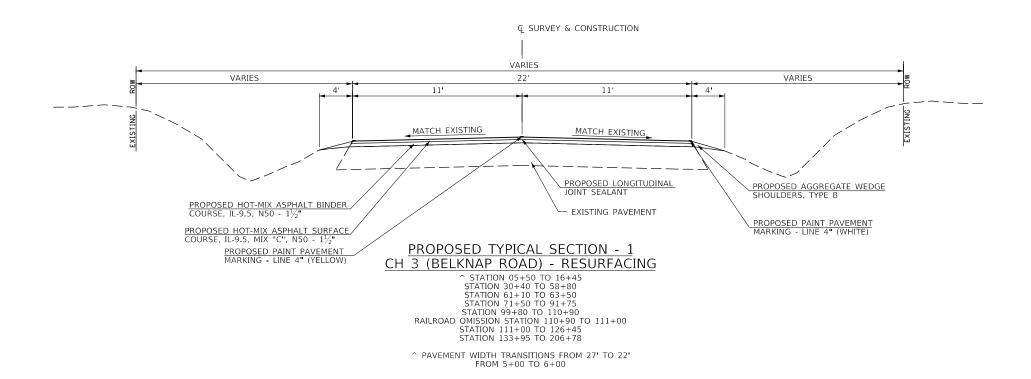
EXISTING TYPICAL SECTION CH 3 (BELKNAP ROAD) - BRIDGE SECTION

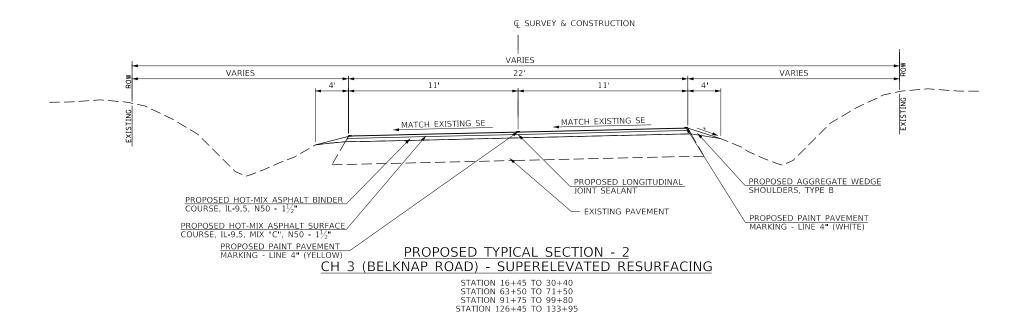
SN 044-3006 CH 3 OVER POST CREEK CUTOFF STA 58+80 TO STA 61+10

1		ι
(HEI)	Hutchison Engineering, Inc.	P
2023	JOB# 5170	Р

0	PLOT DATE = 10/3/2023	DATE -	5/2023	REVISED -
	PLOT SCALE = 10.0000 / In.	CHECKED -	BMB	REVISED -
		DRAWN -	HRC	REVISED -
	USER NAME = CBurke	DESIGNED -	CMB	REVISED -

COUNTY HIGHWAY 3 (BELKNAP ROAD)		SECTION	COUNTY	TOTAL SHEETS	SHEET NO.
EXISTING TYPICAL SECTIONS	928	22-00072-00-RS	JOHNSON	15	8
EXISTING TITIOAL SECTIONS			CONTRACT	NO. 99	9723
HEFT 2 OF 2 SHEFTS		TILINOIS FED AT	PROJECT		





* MAXIMUM ROLLOVER - 12%

	Hutchison
	Engineering, Inc.
2023	JOB# 5170

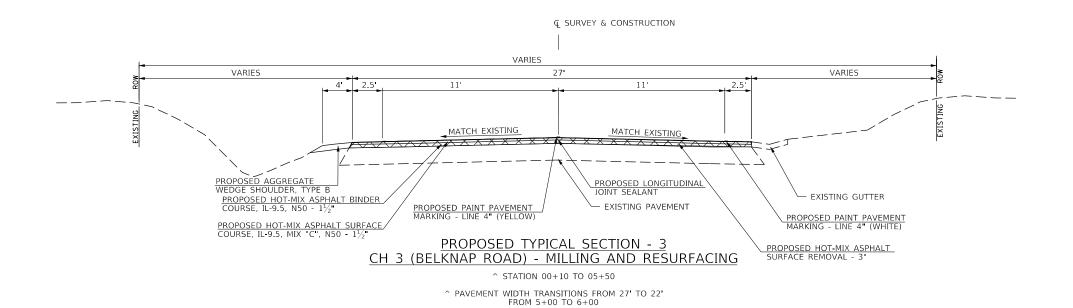
ı	USER NAME = CBurke	DESIGNED -	CMB	REVISED -
ı		DRAWN -	HRC	REVISED -
ı	PLOT SCALE = 10.0000 / In	CHECKED -	BMB	REVISED -
,	PLOT DATE = 10/3/2023	DATE -	5/2023	REVISED -

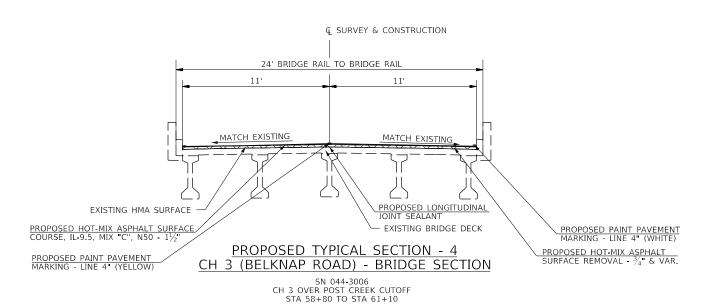
STATE OF	ILLINOIS
DEPARTMENT OF T	RANSPORTATION

SCALE: N/A

COUNTY HIGHWAY 3 (BELKNAP ROAD) PROPOSED TYPICAL SECTIONS		SECTION	COUNTY	TOTAL SHEETS	SHEET NO.
		22-00072-00-RS	JOHNSON	15	9
			CONTRACT	NO. 99	723
SHEET 1 OF 2 SHEETS	ILLINOIS FED. AID PROJECT				

FILE NAME: V:\5170 - CH 3 Resurfacing (Johnson)\CAD





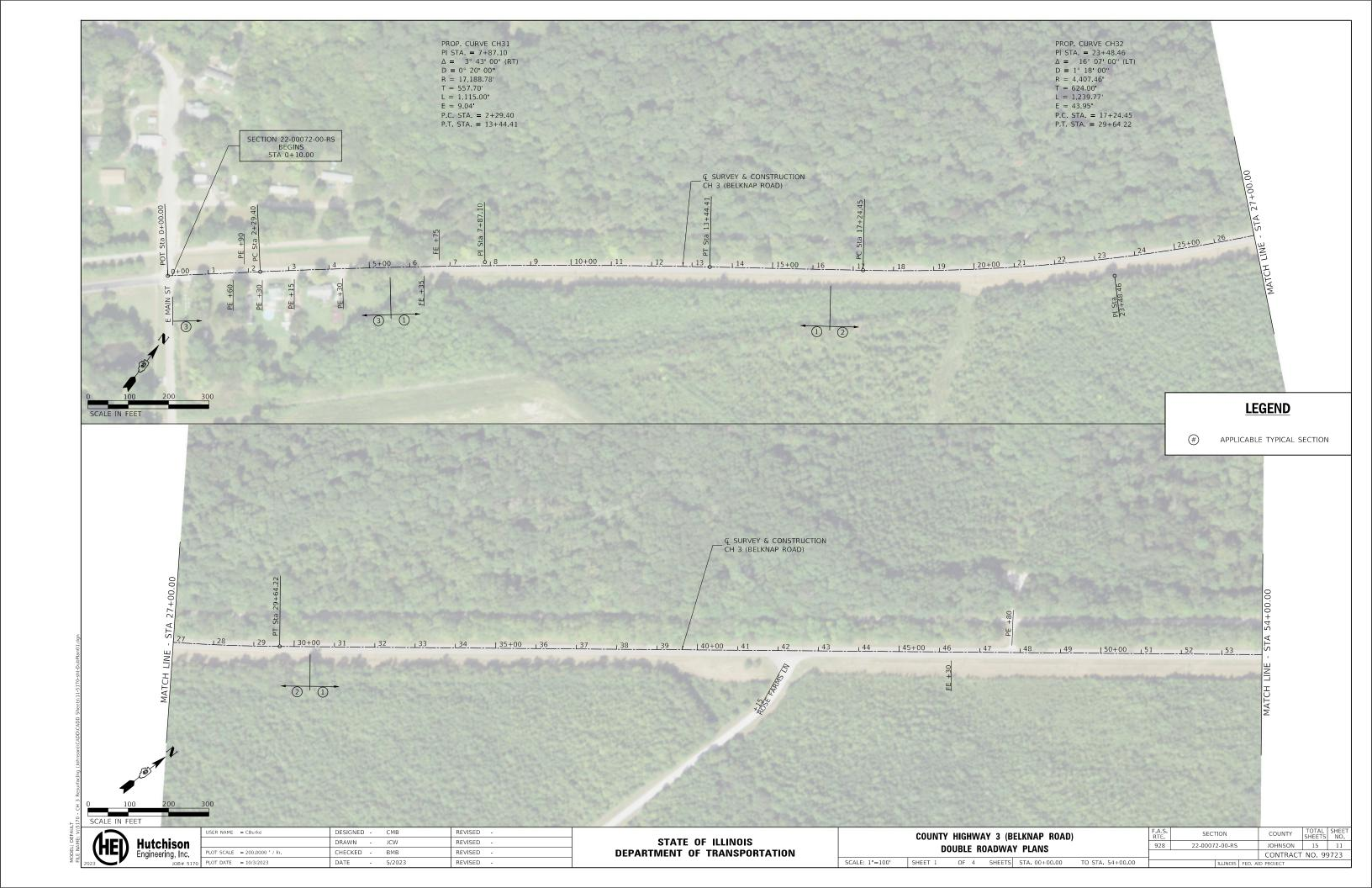
	Hutchison	
(UED	Engineering, Inc.	
2023	JOB# 5170	
		_

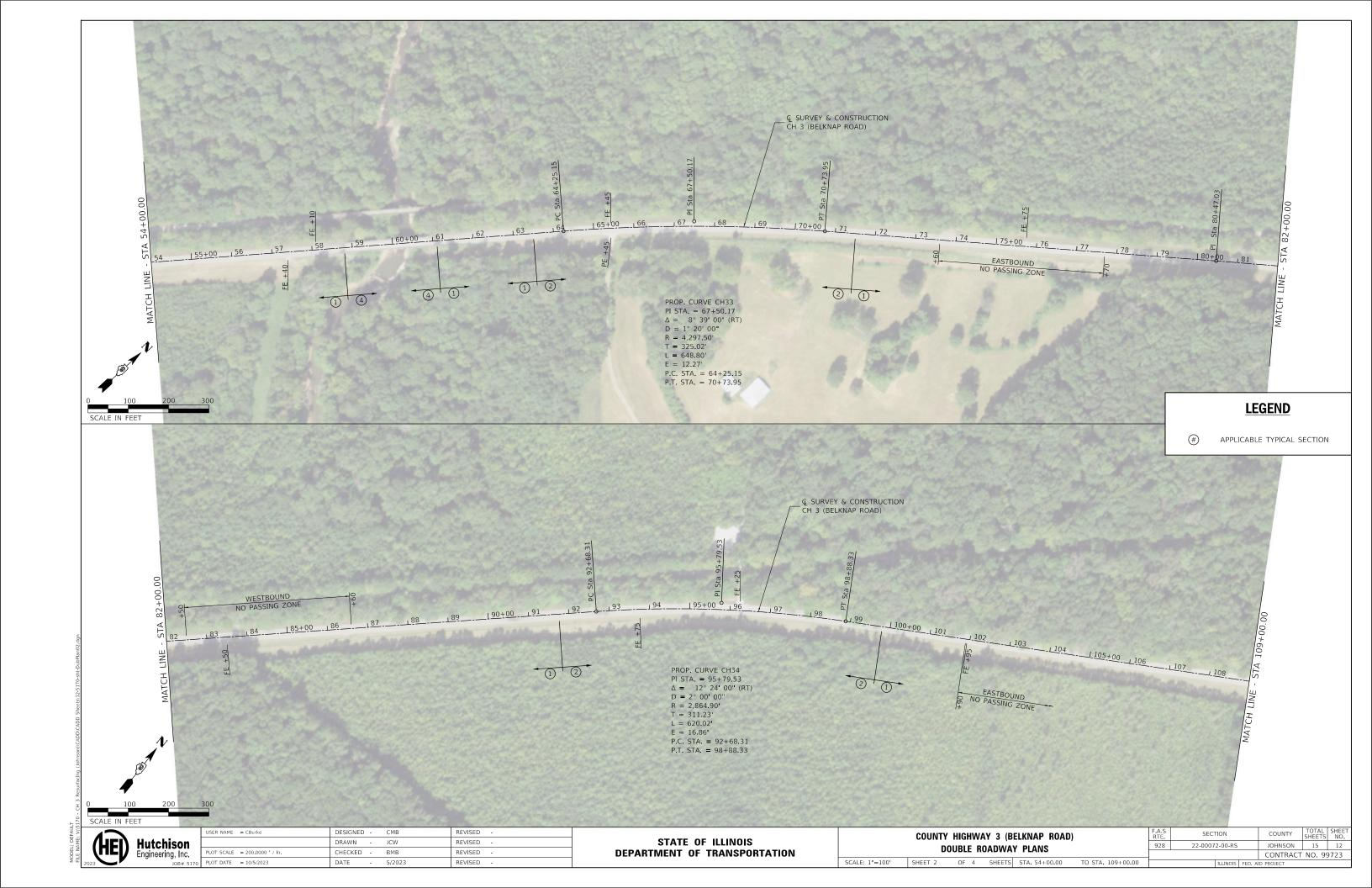
USER NAME = CBurke DESIGNED -REVISED DRAWN HRC REVISED REVISED PLOT DATE = 10/3/2023 REVISED

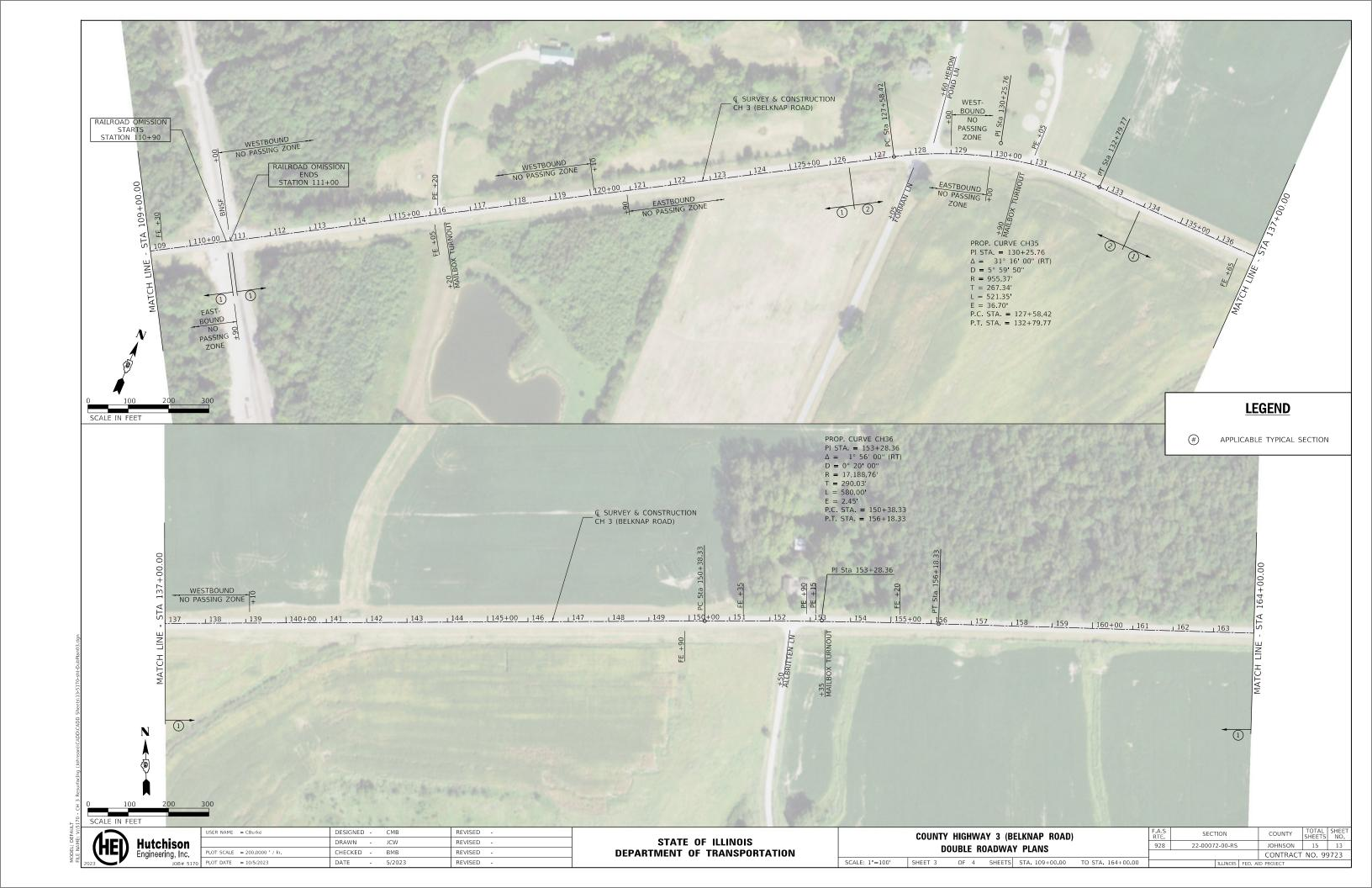
STATE OF ILLINOIS **DEPARTMENT OF TRANSPORTATION**

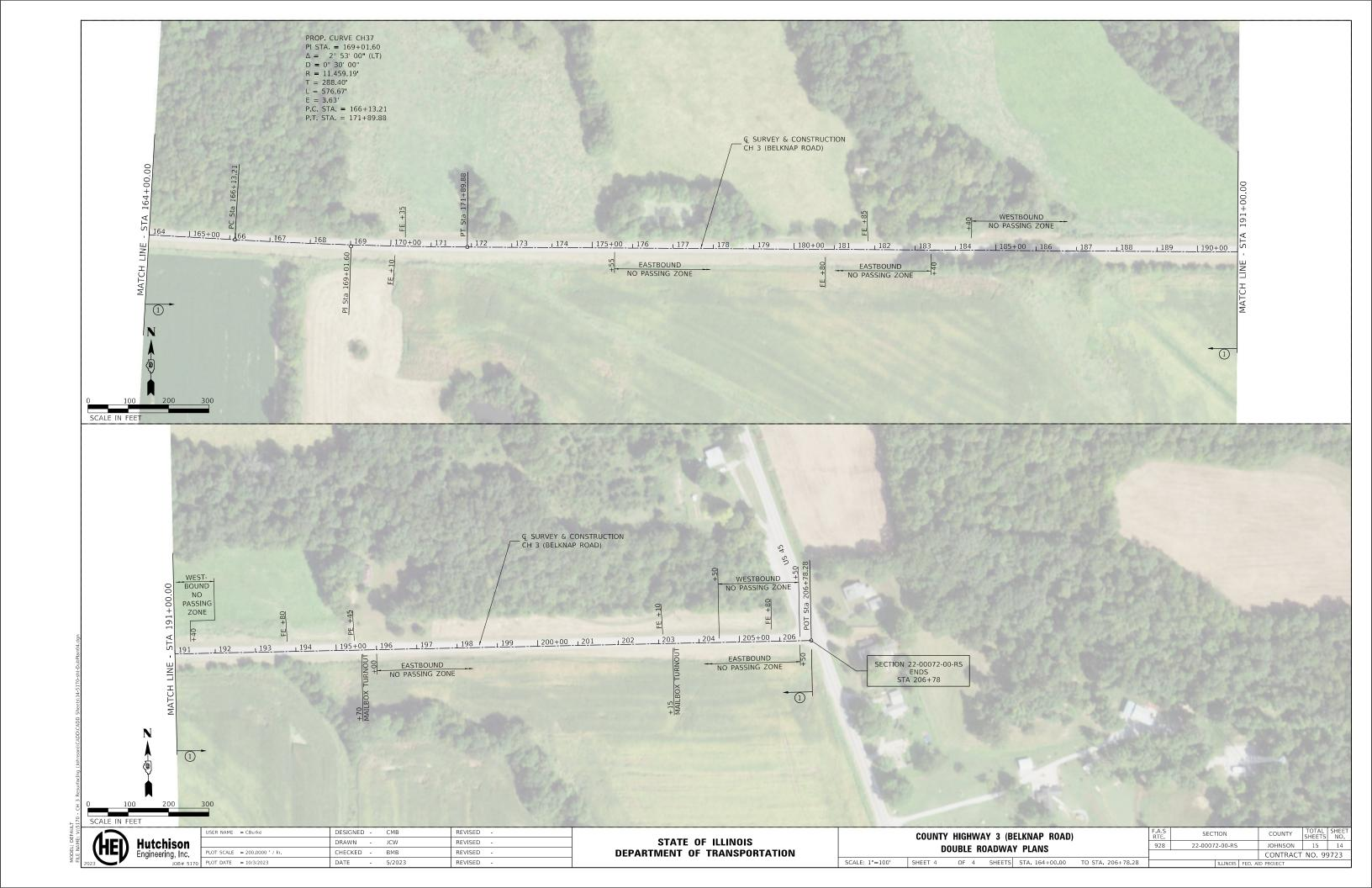
COUNTY HIGHWAY 3 (BELKNAP ROAD)				F.A.S. RTE			
PROPOSED TYPICAL SECTIONS						928	22-
	SHEET :	2 OF	2	SHEETS			

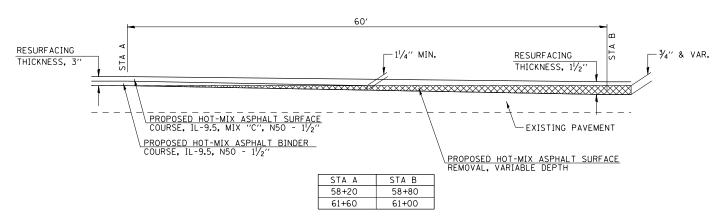
SECTION 2-00072-00-RS JOHNSON CONTRACT NO. 99723





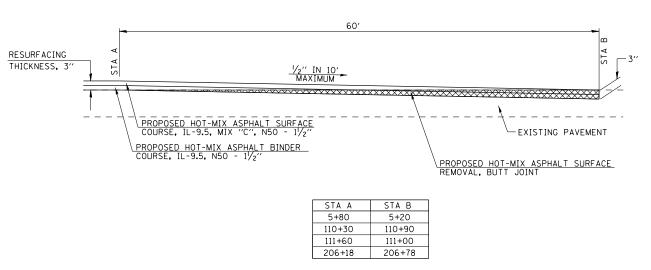






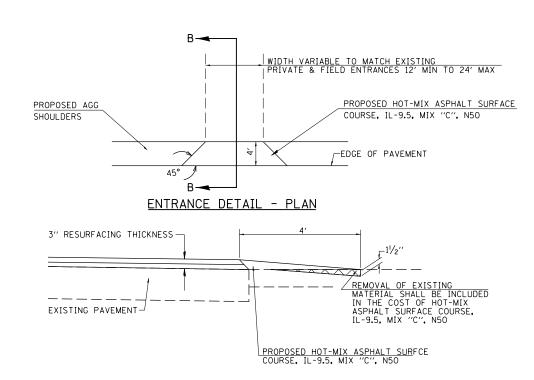
PAVEMENT TRANSITION DETAIL

TYPICAL 4 TO TYPICAL 1 TRANSITION

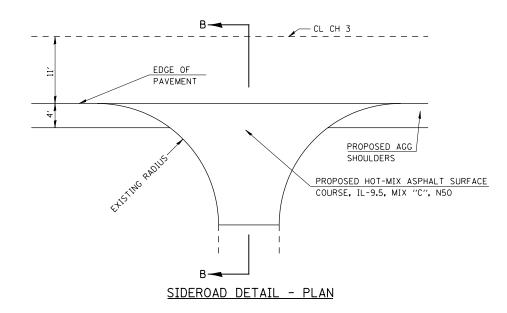


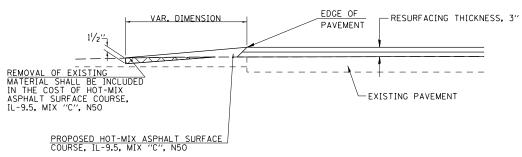
BUTT JOINT AND PAVEMENT TRANSITION DETAIL

EAST PROJECT LIMIT, RAILROAD CROSSING, AND TYPICAL 3 TO TYPICAL 1 TRANSITION



ENTRANCE DETAIL - SECTION B-B





<u>SIDEROAD DETAIL - SECTION B-B</u>



	USER NAME = CBurke	DESIGNED -	CMB	REVISED -	_
		DRAWN -	СМВ	REVISED -	
	PLOT SCALE = 100.000 / In.	CHECKED -	вмв	REVISED -	
)	PLOT DATE = 10/3/2023	DATE -	5/2023	REVISED -	

COUNTY HIGHWAY 3 (BELKNAP ROAD) SPECIAL DETAILS		F.A.S RTE	SECTION		COUNTY	TOTAL SHEETS	
		928	22-00072-00-RS		JOHNSON	15	15
		CONTRACT NO. 99				9723	
	SHEET 1 OF 1 SHEETS		ILLINOIS	FED. A	D PROJECT		