#### 03-06-2020 LETTING ITEM 051

INDEX OF SHEETS

- 1. COVER SHEET SIGNATURE BLOCK
- 2. GENERAL NOTES, STANDARDS, SIGNATURE BLOCK
- 3. SUMMARY OF QUANTITIES
- 4. SMART TRAFFIC MONITORING SYSTEM SET UP DETAIL
- 5. REAL TIME TRAFFIC CONTROL SET UP DETAIL
- 6. RTTC SIGN DETAIL

### STATE OF ILLINOIS

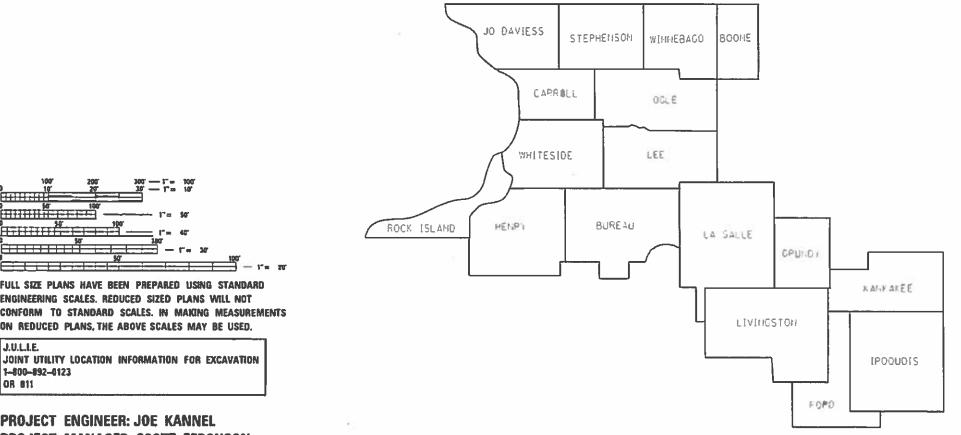
### DEPARTMENT OF TRANSPORTATION

**DIVISION OF HIGHWAYS** 

# PROPOSED **HIGHWAY PLANS**

**VARIOUS ROUTES** SECTION R2-TRAFFIC CONTROL 2020-1 **PROJECT: HSIP-MP1H(170) ITS-SMART WORK ZONE TECHNOLOGY TRAFFIC MANAGEMENT VARIOUS COUNTIES** 

C-93-054-20



FULL SIZE PLANS HAVE BEEN PREPARED USING STANDARD ENGINEERING SCALES. REDUCED SIZED PLANS WILL NOT CONFORM TO STANDARD SCALES. IN MAKING MEASUREMENTS ON REDUCED PLANS, THE ABOVE SCALES MAY BE USED.

J.U.L.I.E. 1-800-892-0123

OR 811

**PROJECT ENGINEER: JOE KANNEL PROJECT MANAGER: SCOTT FERGUSON** 

CONTRACT NO. 66K83


0

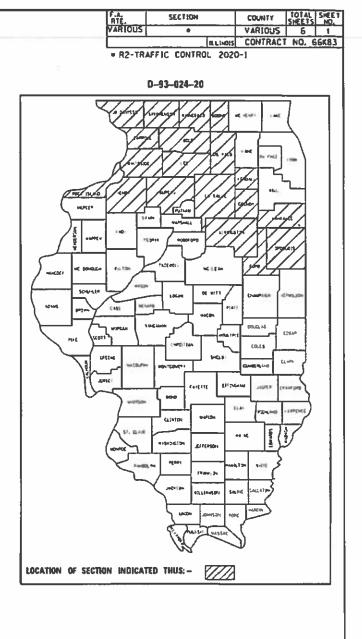
O

 $\bigcirc$ 

REV. 1/13/20

### **PRINTED BY THE AUTHORITY** OF THE STATE OF ILLINOIS





#### GENERAL NOTES

FOR STABILIZATION, ALL TYPE III BARRICADES WILL REQUIRE A MINIMUM OF FOUR SAND BAGS PER BARRICADE.

ANY REFERENCE TO A STANDARD IN THESE PLANS SHALL BE INTERPRETED TO MEAN THE EDITION AS INDICATED BY THE SUBNUMBER SHOWN IN THE LIST OF STANDARDS OR THE COPY INCLUDED IN THESE PLANS.

MEMBERS OF JULIE KNOWN TO BE WITHIN THE LIMITS OF THE IMPROVEMENT ARE: None

NON-MEMBERS OF JULIE KNOWN TO BE WITHIN THE LIMITS OF THE IMPROVEMENT ARE: None

THE CONTRACTOR SHALL CONTACT JULIE AT LEAST 48 HOURS PRIOR TO EXCAVATION TO DETERMINE WHICH UTILITIES ARE IN THE AREA.

THE LOCATIONS OF THE DELIVERY, SETUP, MAINTENANCE, AND REMOVAL OF THE SMART TRAFFIC MONITORING SYSTEM SHALL BE DETERMINED BY THE DISTRICT 3 CONSTRUCTION OFFICE (815-434-6131)

ANY WORK ORDER MAY BE CANCELLED AT THE DEPARTMENT'S DISCRETION.

#### LIST OF ILLINOIS DOT HIGHWAY STANDARDS

000001-07 STANDARD SYMBOLS, ABBREVIATIONS AND PATTERNS 701001-02 OFF-ROAD OPERATIONS 2L, 2W, MORE THAN 15' (4.5 m) AWAY 701101-05 OFF-ROAD OPERATIONS, MULTILANE, 15' (4.5 m) TO 24'' (600 mm) FROM PAVEMENT EDGE 701106-02 OFF-ROAD OPERATIONS, MULTILANE, MORE THAN 15' (4.5 m) AWAY 701426-09 LANE CLOSURE, MULTILANE INTERMITTENT OR MOVING OPERATION, FOR SPEEDS • 45 MPH 701901-0-β TRAFFIC CONTROL DEVICES

STATE OF ILLINOIS DEPARTMENT OF TRANSPORTATION DISTRICT THREE AS BUILT INFORMATION

SUPERVISING CONSTRUCTION FIELD ENGINE

14

RESIDENT ENGINEER / TECHNICIAN

START & END DATES OF CONSTRUCTION:

INSPECTORS: -

	USER NAME = fergusotia	DESIGNED =	REVISED						_
· plan-com.dot.illinois.gov:PWIDDI \Docum	ents/1007 Offices/District 3/Projects/0366K	BORANN LANCAR HAR STORES OF KANNA HAR LOAD AND LANCAR HAR STORES	REVISED	STATE OF ILLINOIS	GENERAL	. NOTE	S &	i SII	Ы
	PLOT SCALE = 100.0000 1/ in.	CHECKED -	REVISED	DEPARTMENT OF TRANSPORTATION					
Foult	PLOT DATE = 12/13/2019	DATE -	REVISED -		SCALE:	SHEET	DF	SHEETS	\$T
•	\\ <b>p]or-oo</b> m.dot.l]]nols.gov:PWIDDT\Docu	<pre>&gt;&gt;plerroom.dot.illinois.gov:PWIODT\Documents'IDOT Offices'District 3\Projects'D366K PLOT SCALE = 100.0000 1/ in.</pre>	<pre>\plorcoom.dot.illinois.govPWIDDT\Documents\IDDT Offices\District 3\Projects\D366K\$DRAWMita\C+Rinheets\D3xxxxx=sht=cover.dy PLDT SCALE = 100.0000 // in. CHECKED =</pre>	Nplenroen.dot.illinois.gov:PMID07\Documents\ID07_Offices\District_3\Projects\D3666         IDRAWD+talC+Reheets\D3xxxxx********************************	Nplorroom.dot.illinois.gov:PHIDDT \Documents \DDT Offices\District 3\Projects\DB6K #DRAWNto\CHEwheets\DBxxxxx+shticover.donREVISED     STATE OF ILLINOIS       PLOT SCALE = 100.0000 // in.     CHECKED =     REVISED	STATE OF ILLINOIS DEPARTMENT OF TRANSPORTATION	Nplorroom.dot.illinois.gov.PHIDDT Documents IDDT Offices District 3/Projects/D366K 3DRAWD to CAReheats 03xxxxx = ht roover.dop REVISED     STATE OF ILLINOIS       PLDT SCALE = 100.0000 // in     CHECKED =     REVISED	No log room.dot.illinois.gov:PVIDDT/Documents/IDDT Offices/District 3/Projects/DIS6K #DRAXINto/CHEARED     STATE OF ILLINOIS       PLDT SCALE = 100.0000 // in.     CHECKED =     REVISED	() plan room.dot.illinois.gov.PHIDDT \Documents \DDT Offices\District 3\Projects\DD566K DRAWN to \CHEWheets\DDXxxxxx*******************************

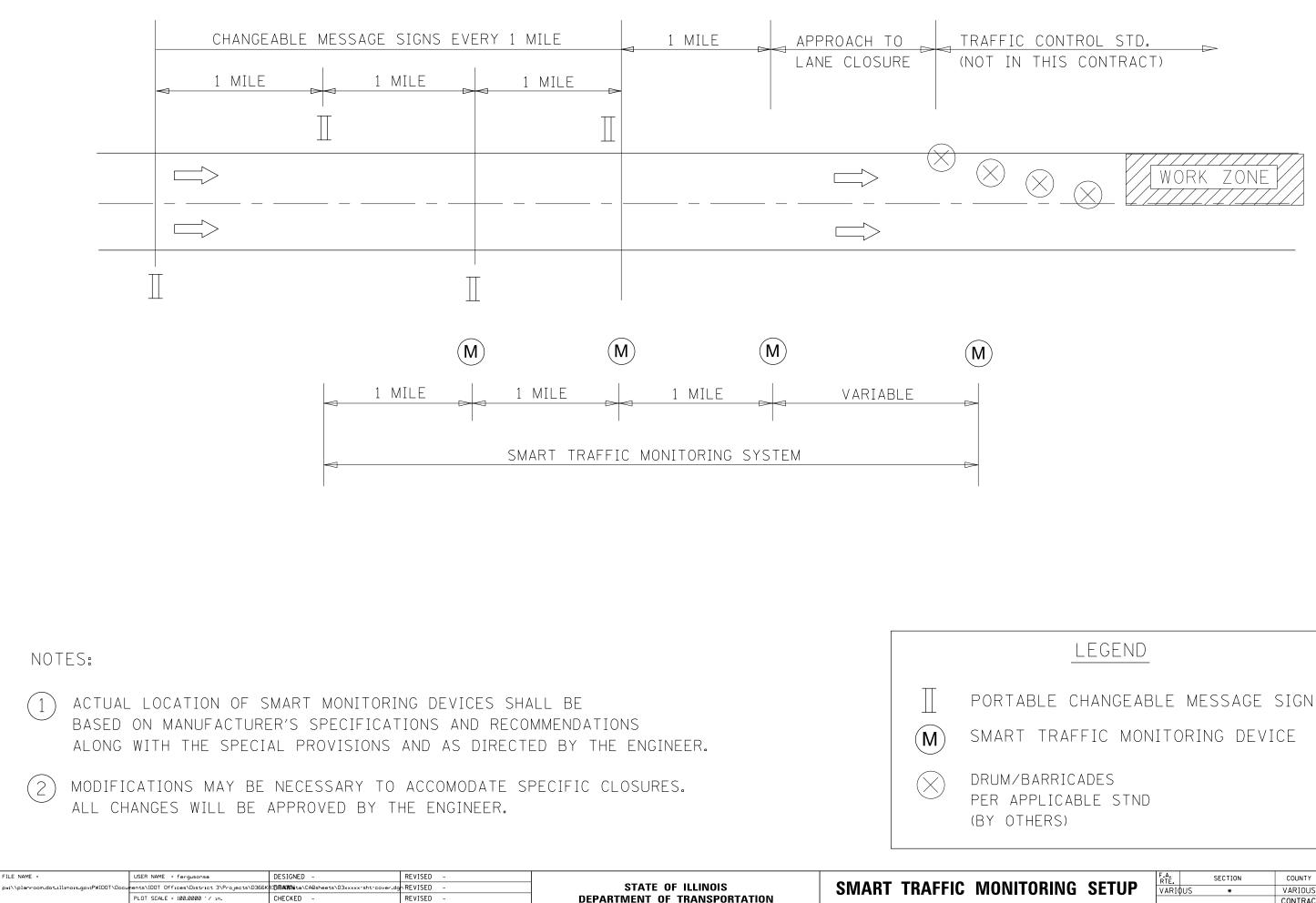
IGNATURE SHEET	IGNAIURE SHEEI VARIQUS • VARIOUS 6 2		PREPARED BY; DATE: EXAMINED BY:	DISTRICT DISTRICT DISTRICT DISTRICT	TOF ILLINOI OF TRANSP RICT THREE STUDIES & 13 CONSTRUCTI CONSTRUCTI CONSTRUCTI	ON ENGINEE		
CONTRACT NO. 66K83	S STA. TO STA. CONTRACT NO. 66K83	IGNATUR	F SHFFT					NO.
	S STA, TO STA, IILLINDIS/FED, AID PROJECT			COMINAN	•			
		SI STA	TO STA	-			140, 60	LOVC

CODF			τοται	
NO.	ITEM	UNIT	QUANTITY	
X0328003	REAL-TIME TRAFFIC CONTROL SYSTEM	WEEK	85	
X0328004	REAL-TIME TRAFFIC CONTROL SENSOR UNIT	WEEK	255	
X7010239	CHANGEABLE MESSAGE SIGN, SPECIAL	CAL WEEK	1 30	
X8570002	SMART TRAFFIC MONITORING SYSTEM	CAL WEEK	25	
X8570004	SMART TRAFFIC MONITORING DEVICE	CAL WEEK	75	
	X0328003 X0328004 X7010239 X8570002	NO.       ITEM         x0328003       REAL-TIME TRAFFIC CONTROL SYSTEM         x0328004       REAL-TIME TRAFFIC CONTROL SENSOR UNIT         x0328004       REAL-TIME TRAFFIC CONTROL SENSOR UNIT         x7010239       CHANGEABLE MESSAGE SIGN, SPECIAL         x8570002       SMART TRAFFIC MONITORING SYSTEM	NO.       ITEM       UNIT         x0328003       REAL-TIME TRAFFIC CONTROL SYSTEM       WEEK         x0328004       REAL-TIME TRAFFIC CONTROL SENSOR UNIT       WEEK         x00228004       REAL-TIME TRAFFIC CONTROL SENSOR UNIT       WEEK         x00002       CHANGEABLE MESSAGE SIGN, SPECIAL       CAL WEEK         x8570002       SMART TRAFFIC MONITORING SYSTEM       CAL WEEK	NO.ITEMUNITQUANTITYX0328003REAL-TIME TRAFFIC CONTROL SYSTEMWEEK85X0328004REAL-TIME TRAFFIC CONTROL SENSOR UNITWEEK255X0328004CHANGEABLE MESSAGE SIGN, SPECIALCAL WEEK130X7010239CHANGEABLE MESSAGE SIGN, SPECIALCAL WEEK255X8570002SMART TRAFFIC MONITORING SYSTEMCAL WEEK25

\*

FILE NAME =	USER NAME = fergusonsa	DESIGNED -	REVISED -				DV			F.A.	SECTION	COUNTY TOT	TAL SHEET
pw:\\planroom.dot.illinois.gov:PWIDOT\Docu	nents\IDOT_Offices\District_3\Projects\D366K	33DRAMNita\CAÐsheets\D3xxxxx-sht-cover.d	REVISED -	STATE OF ILLINOIS		SUMMA	<b>NKY</b>	<b>OF QUANT</b>	IIIES	VARIQUS	*	VARIOUS 6	6 3
	PLOT SCALE = 100.0000 '/ in.	CHECKED -	REVISED -	DEPARTMENT OF TRANSPORTATION								CONTRACT NO.	D. 66K83
Default	PLOT DATE = 12/17/2019	= 12/17/2019 DATE - REVISED -			SCALE:	SHEET	OF	SHEETS STA.	TO STA.		ILLINOIS FED. 4		
	* R2_TRAFFIC_CONTROL_2020-1							20-1					

CONSTR. CC	DE
90% FED 10% STATE	
ROADWAY	
0021	
RURAL	
85	
255	
1 30	
25	
75	



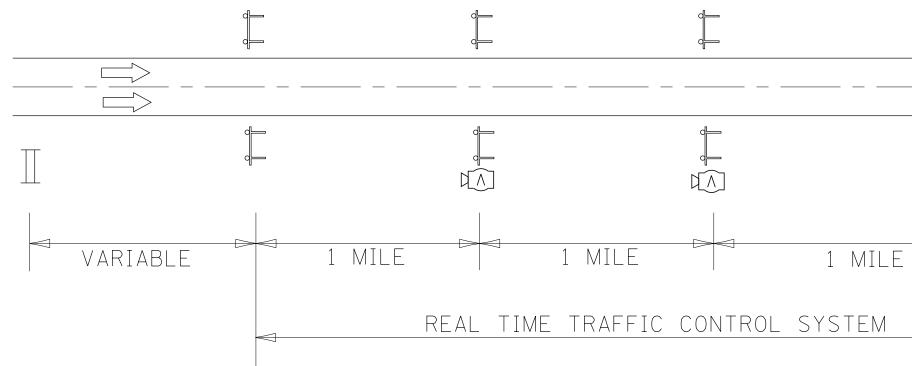
PLOT DATE = 12/13/2019

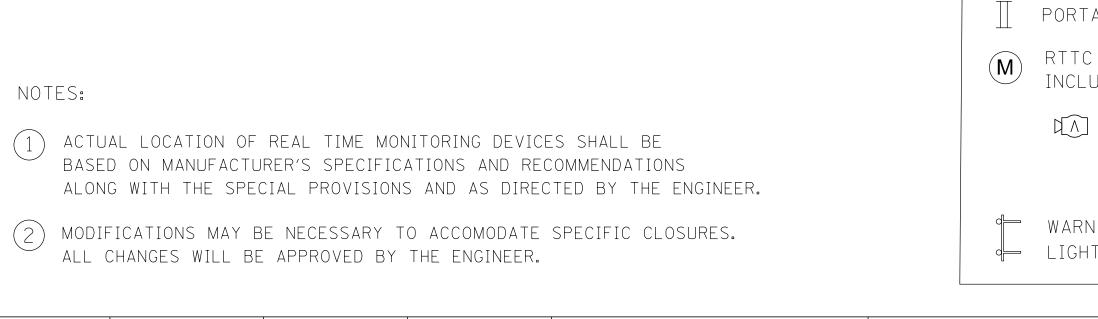
DATE

REVISED

SCALE:

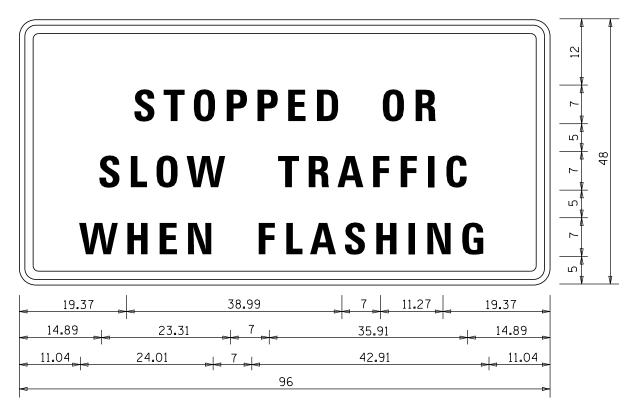
T TRAFFIC		MONITORING SETUP				SECTION	COUNTY TOTAL SH SHEETS N							
		IVIUN	IIIUKING	SEIUP	VARIO	)US *	VARIOUS	6	4					
								CONTRACT	NO. 6	6K83				
	SHEET	OF	SHEETS	STA.	TO STA.	ILLINOIS FED. AID PROJECT								
						* R2 TRAFFIC CONTROL 2020-1								





FILE NAME = pw:\\planroom.dot.illinois.gov:PWIDOT\Docu	USER NAME = fergusonsa ments\IDDT Offices\District 3\Projects\D366K	DESIGNED - CADRADING to \CADsheets\D3xxxxx-sht-cover.dc	REVISED - REVISED -	STATE OF ILLINOIS	RFΔI	TIME	TRAFFI	c co
	PLOT SCALE = 100.0000 ' / in.	CHECKED -	REVISED -	DEPARTMENT OF TRANSPORTATION	ПЕЛЕ			0 00
Default	PLOT DATE = 12/13/2019	DATE -	REVISED -		SCALE:	SHEET	OF S	SHEETS S

(NOT IN THIS CONTRACT)
WORK ZONE
LEGEND
RTABLE CHANGEABLE MESSAGE SIGN TC SENSOR UNIT DEVICE CLUSIVE OF THE FOLLOWING
REAL TIME TRAFFIC SENSOR
CONTROL SETUP



Stopped Or Slow Traffic When Flashing; 2.25" Radius, 1.00" Border, 0.63" Indent, Black on Orange; "STOPPED OR" D 2K; "SLOW TRAFFIC" D 2K; "WHEN FLASHING" D 2K;

#### TABLE OF LETTER AND OBJECT LEFTS

S 19.37	T 24.69	0 29.94	P 36.45	P 42.26	E 48.07	D 53.60	0 65.36	R 71.87			
S	L	0	W	T	R	A	F	F	I	C	
14.89	20.84	26 <b>.</b> 09	31.97	45.20	50 <b>.</b> 59	55.91	62.91	68.30	73 <b>.</b> 69	76.35	
W	Н	E	N	F	L	A	S	Н	I	N	G
11.04	18.32	24.76	30.29	42.05	47 <b>.</b> 44	52.20	58.71	64 <b>.</b> 66	71 <b>.</b> 10	73 <b>.</b> 90	80.20

## **RTTC SIGN DETAIL**

EXACT LOCATIONS OF SIGNS AND OTHER RTTC SENSOR UNIT EQUIPMENT SHALL BE DETERMINED AS DETAILED IN SPECIAL PROVISION FOR REAL-TIME TRAFFIC CONTROL SYSTEM

SIGNS TO BE EQUIPPED WITH FLASHERS (SEE SPECIAL PROVISION)

FILE NAME =	USER NAME = fergusonsa	DESIGNED -	REVISED -							F.A. RTE.	SECTION	COUNTY	TOTAL SHEET
p#://planroom.dot.illinois.gov:PWIDDT/Documents/IDDT_Offices/District_3/Projects/D366K33RAWNto/CADsheets/D3xxxxx-sht-cover.do			er REVISED -	STATE OF ILLINOIS	REAL TIME TRAFFIC CO			<b>CONTROL SI</b>	GN DETAIL	VARIOUS	*	VARIOUS	6 6
	PLOT SCALE = 100.0000 ' / in.	CHECKED -	REVISED -	DEPARTMENT OF TRANSPORTATION								CONTRACT	NO. 66K83
Default	PLOT DATE = 12/13/2019	DATE -	REVISED -		SCALE:	SHEET	OF	SHEETS STA.	TO STA.		ILLINOIS FED.	AID PROJECT	
										*R2 TRAFE	IC CONTROL 202		