STATE OF ILLINOIS

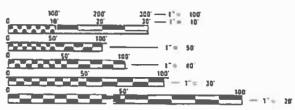
DEPARTMENT OF TRANSPORTATION

FOR INDEX OF SHEETS, SEE SHEET NO.

PROPOSED HIGHWAY PLANS

FAI ROUTE 55: 1–55 I-355 TO REED RD SECTION: 2019-174-I EXPRESSWAY HIGHWAY CLEANING (LITTER/DEBRIS REMOVAL) **COUNTY: WILL** C-91-141-20





FULL SIZE PLANS HAVE BEEN PREPARED USING STANDARD ENGINEERING SCALES. REDUCED SIZED PLANS WILL NOT CONFORM TO STANDARD SCALES. IN MAKING MEASUREMENTS ON REDUCED PLANS THE ABOVE SCALES MAY BE USED.

JOINT UTILITY LOCATION INFORMATION FOR EXCAVATION 1-800-892-0123 OR 811

PROJECT ENGINEER: J. ALAIN MIDY (847) 221-3056 PROJECT MANAGER: FAWAD AQUEEL (847) 705-4247 LOCATION MAP - SEE INDEX OF SHEETS

GROSS LENGTH = 375,936 FT. = 71.2 MILE

NET LENGTH = 375,936 FT. = 71.2 MILE

STATE OF ILLINOIS DEPARTMENT OF TRANSPORTATION

PRINTED BY THE AUTHORITY OF THE STATE OF ILLINOIS

CONTRACT NO. 62K48

INDEX OF SHEETS

- 1. TITLE SHEET
- 2. INDEX OF SHEETS
 APPLICABLE STATE STANDARDS
- 3. SUMMARY OF QUANTITIES SCHEDULE OF CLEANING STARTING DATES
- 4. EXPRESSWAY CLEANING: I-55 (I-355 TO REED RD)
- 5. TRAFFIC CONTROL DETAILS FOR FREEWAY SHOULDER CLOSURES AND PARTIAL RAMP CLOSURES (TC-17)

STATE STANDARDS

701101-05 OFF-ROAD OPERATION MULTILANE, 15' TO 24" FROM PAVEMENT EDGE

701106-02 OFF-ROAD OPERATION MULTILANE, MORE THAN 15' AWAY

701428-01 TRAFFIC CONTROL SETUP AND REMOVAL FREEWAY/EXPRESSWAY

701901-08 TRAFFIC CONTROL DEVICES

CONTRACT NO. 62K48

REVISIONS		THE INOIS DEPARTMENT OF TRANSPORTATION			
NAME	DATE	ILLINOIS DEPARTMENT OF TRANSPORTATION			
		I INDEX OF SHEETS AND STATE STANDARDS			
		SCALE: VERT. DRAWN BY			
		SCALE: HORIZ. DRAWN BY			
	1	DATE CHECKED BY			

DI DATE = 276/2020 NAME = partyblanroamdotullinois.govPMIDOT\Documents\IDOT Offices\District INProjects\Sweeping Contracts\CADData\Design\SweepingContrac DI SCALE = 185.8824 // nr. RR NAME = robtyp

NOTES:

- 1. SCHEDULE MAY VARY AS DIRECTED BY THE ENGINEER.
- 3. NO WORK WILL BE ALLOWED DURING ANY LEGAL HOLIDAY PERIOD.
- 4. ALL SCHEDULES OF ANTICIPATED STARTING DATES SHOWN ARE TENTATIVE AS DETERMINED BY THE DEPARTMENT'S OPERATIONAL NEEDS.
- 5. NO DAILY CONTRACTOR WORK REQUESTS/ SCHEDULING SHALL BE AUTORIZED OR APPROVED TO START WHEN IT IS DETERMINED BY THE ENGINEER THAT WEATHER CONDITIONS WILL BE UNFAVORABLE. APPROVAL OF ALL DAILY CONTRACTOR WORK SCHEDULE REQUEST SHALL BE SOLELY DETERMINED BY THE ENGINEER AND OR PROJECT SUPERVISOR.
- 6. ALL SHOULDER CLOSURES SHALL BE IMMEDIATELY REMOVED DURING
 ALL ADVERSE WEATHER CONDITIONS <u>WITHOUT EXCEPTION</u>, INCLUDING BUT NOT
 LIMITED TO RAIN, WET ROAD SURFACE (SPRAY FROM TIRES), MIST, DRIZZLE,
 SLEET, SNOW, FOG AND ANY OTHER CIRCUMSTANCE DETERMINED UNSAFE BY THE ENGINEER.
 THE CONTRACTOR SHALL IMPLEMENT THIS CONTRACT REQUIREMENT IMMEDIATELY WITHOUT
 WAITING FOR DEPARTMENT INSTRUCTIONS.
- 8. NO WORK WILL BE ALLOWED DAY OR NIGHT ON THE FOLLOWING DATES UNLESS IT IS CONSIDERED AN EMERGENCY, IMMEDIATE HAZARD OR ANY WORK AS DESIGNATED BY THE DEPARTMENT THAT REQUIRES FIRST PRIORITY CORRECTIVE ACTION:

2020: APRIL 10 - APRIL 13 MAY 22 - MAY 26 JULY 2 - JULY 6 SEPTEMBER 4 - SEPTEMBER 8 NOVEMBER 23 - DECEMBER 1 DECEMBER 23 - JANUARY 1/2021

EASTER HOLIDAY
MEMORIAL DAY HOLIDAY
INDEPENDENCE DAY HOLIDAY
LABOR DAY HOLIDAY
THANKSGIVING HOLIDAY
CHRISTMAS/NEW YEAR'S HOLIDAY

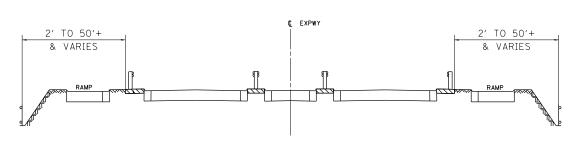
SUMMARY OF QUANTITIES

			URBAN	0044
CODE NO.	ITEM	UNIT	TOTAL QUANTITIES	EXPRESSWAY
x0326643	LITTER PICKING	MILE	180	180

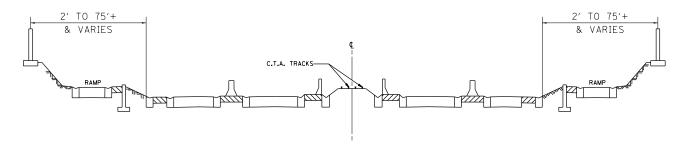
REVISIONS
NAME DATE
SUMMARY OF QUANTITIES
AND
SCHEDULE OF STARTING DATES

SCALE: VERT.
HORIZ.
DATE

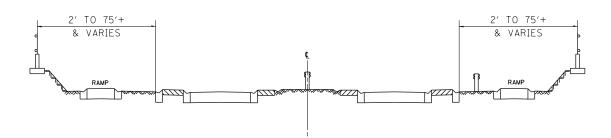
REVISIONS
ILLINOIS DEPARTMENT OF TRANSPORTATION
OF TRANS



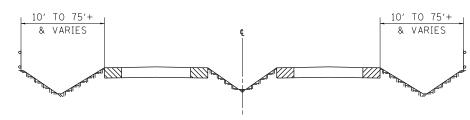
TYPICAL EXPRESSWAY CROSS-SECTION NO. 1



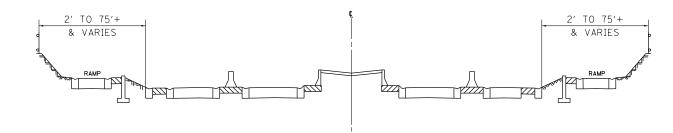
TYPICAL EXPRESSWAY CROSS-SECTION NO. 2



TYPICAL EXPRESSWAY CROSS-SECTION NO. 3



TYPICAL EXPRESSWAY CROSS-SECTION NO. 4



TYPICAL EXPRESSWAY CROSS-SECTION NO. 5

COUNTY TOTAL SHEETS SECTION 55 2019-175-I WILL STA. TO STA. FED. ROAD DIST. NO. ILLINOIS FED. AID PROJECT DISTRICT NO. 1 STATE HIGHWAYS & EXPRESSWAYS WITHIN STATE JURISDICTION (EXCEPT TOLLWAYS) STATE HIGHWAYS & EXPRESSWAYS
TO BE CLEANED ROMEO-VILLE :== FUTURE HIGHWAYS ---- VARIOUS AGENCIES HIGHWAYS LOCKPORT STATEVILLE RD. TINLEY PARK CANTON 179TH ST. ||CREST HILL MARLEY MOKENA 7 JEFFERSON JOLÍET SHOREWOOD NEW LENOX 15TH ST. CHICAGO FRANKFORT PRESTON HEIGHTS PARK FOREST 3<u>0ТН ST. || ||</u> STEGER RD. MANHATTAN MONEE ELWOOD GOODENOW BLODGETT • ANDRES WILTON CENTER BEECHER LORENZO PEOTONE SYMERTON WILMINGTON BRAIDWOOD REVISIONS DATE ILLINOIS DEPARTMENT OF TRANSPORTATION GODLEY EXPRESSWAY CLEANING LOCATION MAP I-55 DATE NAME SCALE NAME SCALE: VERT. HORIZ. DRAWN BY DATE CHECKED BY

