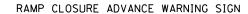
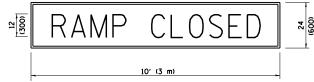


DETAIL FOR REQUIRED BARRICADES & SIGNS

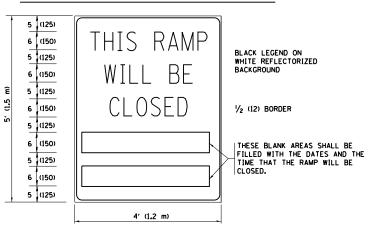




BLACK LEGEND ON ORANGE REFLECTORIZED BACKGROUND 1 (25) BORDER

THESE SIGNS ARE REQUIRED ON ALL THE EXIT GUIDE SIGNS FOR THE CLOSED EXIT RAMPS.

RAMP CLOSURE ADVANCE INFORMATION SIGN



THESE SIGNS ARE REQUIRED ON BOTH SIDES OF THE RAMP, MINIMUM OF 1 WEEK IN ADVANCE OF THE CLOSURE.

GENERAL NOTES:

- (1) CONES MAY BE SUBSTITUTED FOR DRUMS OR TYPE II BARRICADES DURING DAY OPERATIONS. CONES SHALL BE A MINIMUM OF 28 (700) HIGH.
- 2 STEADY BURN LIGHTS WILL NOT BE REQUIRED FOR DAY OPERATIONS.
- (3) A FLAGGER SHALL BE POSITIONED AT EACH CLOSED RAMP THAT IS OPEN TO CONSTRUCTION VEHICLES.
- 4 ALL ROUTE MARKERS AND TRAILBLAZER ASSEMBLIES WHICH DIRECT MOTORISTS TO A CLOSED ENTRANCE RAMP SHALL BE COVERED.
- (5) THE SIGNING AND BARRICADING WHICH IS REQUIRED BY THIS DETAIL SHALL BE INCLUDED IN THE COST OF TRAFFIC CONTROL AND PROTECTION (EXPRESSWAYS).

- (6) AUTHORIZATION FROM THE DISTRICT'S BUREAU OF TRAFFIC IS REQUIRED FOR ALL RAMP CLOSURES.
- (7) THE RAMP CLOSURE ADVANCE INFORMATION SIGNS SHALL BE ERECTED IF THE CLOSURE TIME EXCEEDS TWENTY- FOUR 24 HOURS, ADDITIONAL ADVANCE WARNING SIGNS ON EXIT GUIDE SIGNING WILL BE REQUIRED FOR EXIT RAMP CLOSURES THAT EXCEED TWENTY FOUR 24 HOURS IN LENGTH
- (8) ROAD CONSTRUCTION AHEAD SIGNS MAY BE OMITTED WHEN THIS DETAIL IS USED IN CONJUNCTION WITH OTHER TRAFFIC CONTROL THAT ALREADY INCLUDES A ROAD CONSTRUCTION AHEAD SIGN.
- (9) ARTERIAL ROAD CONSTRUCTION AHEAD SIGNS MAY BE OMITTED ON CLOSURES LESS THAN 24 HOURS IN DURATION,

ALL DIMENSIONS ARE IN INCHES (MILLIMETERS)
UNLESS OTHERWISE SHOWN.

| FILE NAME = | USER NAME = pyrzanowskirb | DESIGNED - DWS | REVISED - DWS/JAF 12-0 | | FREEWAY ENTRANCE AND EXIT RAMP | F.A.I. | SECTION | COUNTY | TOTAL SH | IEET |
|--|------------------------------|----------------|------------------------|------------------------------|--|--------------|-----------|----------|----------|------|
| c:\pw_work\pwidot\pyrzanowskirb\d0318843 | D106813-sht-plan.dgn | DRAWN - | REVISED - JAF 02-06 | STATE OF ILLINOIS | I F | 80 | 2012-0651 | соок | 25 I | 19 |
| | PLOT SCALE = 100.0000 '/ in. | CHECKED - | REVISED - SPB 01-07 | DEPARTMENT OF TRANSPORTATION | CLOSURE DETAILS | | | CONTRACT | NO. 60V | /78 |
| | PLOT DATE = 11/26/2012 | DATE - 02-83 | REVISED - SPB 12-09 | 1 | SCALE: NONE SHEET NO. 1 OF 1 SHEETS STA. TO STA. | FED BOAD DIS | | | | _ |

D106813-sht-plan.dgn 11/26/2012 10:46:40 AM User=pyrzanowskirl