03-08-2019 LETTING ITEM 050

INDEX OF SHEETS

- COVER SHEET GENERAL NOTES
- SUMMARY OF QUANTITIES
- TYPICAL SECTION
- ADVANCE SIGNING FOR TRAFFIC CONTROL AND PROTECTION **STANDARD 701321**
- STAGING DETAILS FOR TRAFFIC CONTROL AND PROTECTION. STANDARD 701321
- EXISTING STRUCTURE DETAILS: FOR INFORMATION ONLY

782006

0

0

0

STANDARDS

STANDARD SYMBOLS, ABBREVIATIONS AND PATTERNS 000001-07 DECIMAL OF AN INCH AND OF A FOOT 001006 OFF-ROAD OPERATIONS 2L, 2W, MORE THAN 15' (4.5 m) AWAY 701001-02 OFF-ROAD OPERATIONS 2L, 2W, 15' (4.5 m) TO 24" (600 mm) FROM 701006-05 PAVEMENT EDGE LANE CLOSURE, 2L, 2W, DAY ONLY, FOR SPEEDS ≥≥ 45 MPH 701201-05 701206-05 LANE CLOSURE, 2L, 2W, NIGHT ONLY, FOR SPEEDS ≥ 45 MPH LANE CLOSURE, 2L, 2W, SHORT TIME OPERATIONS 701301-04 701311-03 LANE CLOSURE, 2L, 2W, MOVING OPERATIONS - DAY ONLY 701901-08 TRAFFIC CONTROL DEVICES TEMPORARY CONCRETE BARRIER 704001-08

GUARDRAIL AND BARRIER WALL REFLECTOR MOUNTING DETAILS

STATE OF ILLINOIS **DEPARTMENT OF TRANSPORTATION**

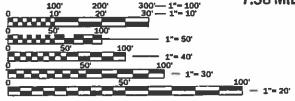
PROPOSED HIGHWAY PLANS

F.A.P. ROUTE 627 (IL 71) SECTION [NR&N(V)BR]BP PROJECT STP-S5UN(261) **BRIDGE PAINTING** LASALLE COUNTY

C-93-094-18

PROJECT LOCATION

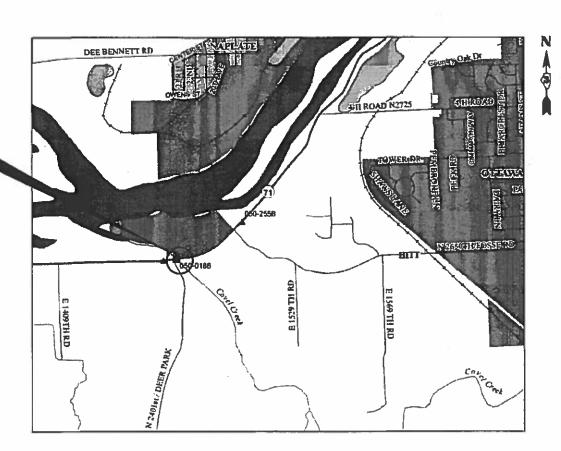
STRUCTURE NO. 050-0188 CARRYING F.A.P. 627 (IL 71) OVER COVEL CREEK 7.38 MILES EAST OF IL 178



FULL SIZE PLANS HAVE BEEN PREPARED USING STANDARD ENGINEERING SCALES. REDUCED SIZED PLANS WILL NOT CONFORM TO STANDARD SCALES, IN MAKING MEASUREMENTS ON REDUCED PLANS. THE ABOVE SCALES MAY BE USED.

JOINT UTILITY LOCATION INFORMATION FOR EXCAVATION 1-800-892-0123 OR 811

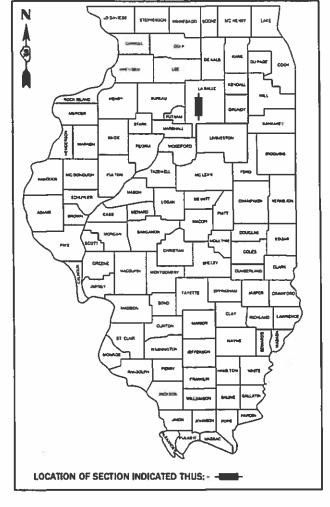
PROJECT ENGINEER: JOE KANNEL, P.E. **UNIT CHIEF: RON WOODSHANK DISTRICT 3 NO. (815) 434-6131** CONTRACT NO. 66J44



GROSS LENGTH = 192 FT. = 0.036 MILE NET LENGTH = 192 FT. = 0.036 MILE

LASALLE 13 1 SLINOIS CONTRACT NO. 66J44

D-93-089-18



FUNCTIONAL CLASSIFICATION

RURAL - MINOR ARTERIAL F.A.P. ROUTE 627 (IL 71)

P.V. 91.8%

2017 ADT = 1900 S.U. 3.5%

M.U. 4.7%

STATE OF ILLINOIS **DEPARTMENT OF TRANSPORTATION**

PRINTED BY THE AUTHORITY OF THE STATE OF ILLINOIS

GENERAL NOTES

- 1. PLAN DIMENSIONS AND DETAILS RELATIVE TO EXISTING PLANS ARE SUBJECT TO NOMINAL CONSTRUCTION VARIATIONS. THE CONTRACTOR SHALL FIELD VERIFY EXISTING DIMENSIONS AND DETAILS AFFECTING NEW CONSTRUCTION AND MAKE NECESSARY APPROVED ADJUSTMENTS PRIOR TO CONSTRUCTION OR ORDERING OF MATERIALS. SUCH VARIATIONS SHALL NOT BE CAUSE FOR ADDITIONAL COMPENSATION FOR A CHANGE IN SCOPE OF WORK; HOWEVER, THE CONTRACTOR WILL BE PAID FOR THE QUANTITY ACTUALLY FURNISHED AT THE UNIT PRICE BID FOR THE WORK.
- 2. STRUCTURE NO. 050-0188 SHALL BE DESIGNATED AS "LOCATION 1".
- THE EXISTING STRUCTURAL STEEL CONTAINS LEAD. THE CONTRACTOR SHALL TAKE APPROPRIATE PRECAUTIONS TO DEAL WITH THE PRESENCE
- 4. THE SSPC-QP1 AND SSPC-QP2 "PAINTING CONTRACTOR CERTIFICATIONS" WILL BE REQUIRED FOR THIS PROJECT.
- 5. A MINIMUM OF TWO AIR MONITORS SHALL BE REQUIRED FOR EACH STRUCTURE. THE CONTRACTOR SHALL FURNISH AND INSTALL THE MONITORS AS SHOWN ON PLAN DETAILS. (SEE THE SPECIAL PROVISION FOR "CONTAINMENT AND DISPOSAL OF LEAD PAINT CLEANING RESIDUES".)
- 6. CLEANING AND PAINTING OF EXISTING STRUCTURAL STEEL SHALL BE AS SPECIFIED IN THE SPECIAL PROVISION FOR "CLEANING AND PAINTING EXISTING STEEL STRUCTURES" AND AS SPECIFIED BELOW.
 - a) ALL EXISTING STRUCTURAL STEEL, (INCLUDING BEAMS, DIPHRAGMS, CROSS/LATERAL FRAMING WHEN PRESENT, BEARING ASSEMBLIES AND ALL OTHER ASSOCIATED STEEL COMPONENTS SHALL BE CLEANED PER THE REQUIREMENTS OF "NEAR WHITE BLAST CLEANING - SSPC-SP-10".
 - b) ALL EXISTING STRUCTURAL STEEL, (INCLUDING BEAMS, DIPHRAGMS, CROSS/LATERAL FRAMING WHEN PRESENT, BEARING ASSEMBLIES AND ALL OTHER ASSOCIATED STEEL COMPONENTS SHALL BE PAINTED PER THE REQUIREMENTS OF "PAINT SYSTEM 1 - OZ/E/U".
 - 1) THE FINAL FINISH COAT FOR ALL INTERIOR STRUCTURAL STEEL SHALL BE "GRAY, MUNSELL NO. 5B 7/1".
 - 2) FINISH COAT FOR EXTERIOR FACE, BOTTOM FLANGE AND BEARING ASSEMBLIES OF THE FASCIA BEAMS SHALL BE "GREEN, MUNSELL NO. 7.5G 1/2".
- 7. THE CONTRACTOR SHALL BE REQUIRED TO SECURE WASTE CONTAINERS THAT REMAIN ON THE JOB SITE. THIS WILL ENTAIL THAT ALL WASTE CONTAINERS CAN NOT BE MOVED OR OPENED DURING NON-WORKING HOURS.
- 8. WORKING DAYS SHALL BE CHARGED UNTIL THE CONTRACTOR/SUBCONTRACTOR LISCENSED TO DISPOSE OF LEAD PAINT RESIDUES HAS REMOVED THE WASTE MATERIAL FROM THE JOB SITE ACCORDING TO ALL FEDERAL, STATE AND LOCAL LAWS AND ORDINANCES. IF THE LISCENSED CONTRACTOR OR SUBCONTRACTOR FAILS TO DISPOSE OF THE LEAD PAINT RESIDUES ON OR BEFORE THE SPECIFIED COMPLETION DATE, LIQUIDATED DAMAGES SHALL BE CHARGED PER CALENDAR DAY ACCORDING TO ARTICLE 108.09 OF THE STANDARD SPECIFICATIONS UNTIL SUCH TIME THAT ALL PAINT RESIDUE MATERIALS HAVE BEEN PROPERLY REMOVED AND DISPOSED OF.

COMMITMENTS

STATE OF ILLINOIS DEPARTMENT OF TRANSPORTATION DISTRICT THREE AS BUILT INFORMATION

SUPERVISING CONSTRUCTION FIELD ENGINEER PREPARED BY:

TO STA.

DATE:

STUDIES & PLANS ENGINEER 12-11-18

STATE OF ILLINOIS

DEPARTMENT OF TRANSPORTATION

RESIDENT ENGINEER / TECHNICIAN

EXAMINED BY:

ONS ENGINEER

REVISED -FILE NAME = USER NAME = woodshankri DESIGNED - JW Offices\District 3\Projects\D366J44\CADDa DRAWN -REVISED -PLOT SCALE = 100.0000 '/ in. CHECKED - RW REVISED -PLOT DATE # 10/24/2018 - 05/16/2018 REVISED

STATE OF ILLINOIS **DEPARTMENT OF TRANSPORTATION**

START & END DATES OF CONSTRUCTION:

INSPECTORS:

SCALE:

GENERAL NOTES SHEET 1 OF 1 SHEETS STA.

SECTION COUNTY 627 LASALLE 13 2 INR&N(V)BRIBP CONTRACT NO. 66J44

CONS	STRUC	OITC	CODE
BR I	DGE	PAIN	ITING
80%	FED	20%	STATE

				DD IDCE
				BR I DGE
CODE			TOTAL	0047
NO.	ITEM	UNIT	QUANTITY	S.N. 050-0188
67100100	MOBILIZATION	L SUM	1	1
70100405	TRAFFIC CONTROL AND PROTECTION, STANDARD 701321	EACH	1	1
70100450	TRAFFIC CONTROL AND PROTECTION, STANDARD 701201	L SUM	1	1
70100455	TRAFFIC CONTROL AND PROTECTION, STANDARD 701206	L SUM	1	1
70106500	TEMPORARY BRIDGE TRAFFIC SIGNALS	EACH	1	1
70400100	TEMPORARY CONCRETE BARRIER	FOOT	275	275
70400300	DELOCATE TEMPORARY CONCRETE RARRIER	5007	275	275
70400200	RELOCATE TEMPORARY CONCRETE BARRIER	FOOT	275	275
70600251	IMPACT ATTENUATORS, TEMPORARY (NON- REDIRECTIVE, NARROW), TEST LEVEL 3	EACH	2	2
70600352	IMPACT ATTENUATORS, RELOCATE (NON- REDIRECTIVE, NARROW), TEST LEVEL 3	EACH	2	2
78008230	POLYUREA PAVEMENT MARKING TYPE I - LINE 6"	FOOT	150	150
X0327980	PAVEMENT MARKING REMOVAL - WATER BLASTING	SQ FT	74	74
X2700001	TEMPORARY RUMBLE STRIPS (SPECIAL)	EACH	6	6
X5067501	BRIDGE CLEANING AND PAINTING WARRANTY NUMBER 1	L SUM	1	1
Z0007101	CONTAINMENT AND DISPOSAL OF LEAD PAINT CLEANING RESIDUES NO. 1	L SUM	1	1

FILE NAME =	USER NAME = woodshankri	DESIGNED -	JW	REVISED -
pw:\\IL084EBIDINTEG.IIInols.gov:PWIDOT\Documents\\D	DT Offices\District 3\Projects\D366J44\CADData\66J44-cover.dg	n DRAWN -	JW	REVISED -
	PLOT SCALE = 100.0000'/in.	CHECKED -	RW	REVISED -
Default	PLOT DATE = 10/24/2018	DATE -	05/22/2018	REVISED -

STATE OF ILLINOIS DEPARTMENT OF TRANSPORTATION

	F.A.P. RTE	SEC	TION		COUNTY	TOTAL SHEETS	SHEET NO.					
	627	[NR&N(V)BR]BP		LASALLE	13	3						
										CONTRA	ACT NO.	66J44
SCALE: S	SHEET 1	OF 2	SHEETS	STA.	TO STA.		ILLINOIS FED. AID PROJECT					

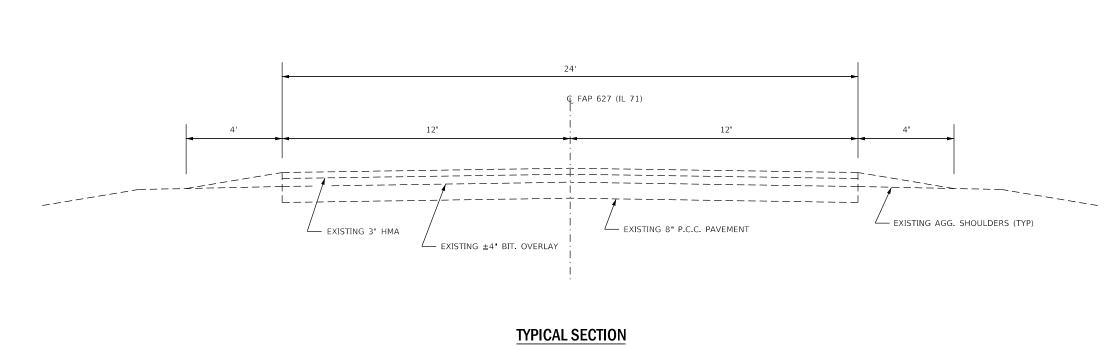
				BRIDGE PAINTING	
				80% FED 20% STATE	
				BR I DGE	
CODE			TOTAL	0047	
NO.	ITEM	UNIT	QUANTITY	S.N. 050-0188	
Z0010501	CLEANING AND PAINTING STEEL BRIDGE NO. 1	L SUM	1	1	
Z0030850	TEMPORARY INFORMATION SIGNING	SQ FT	42	42	

FILE NAME =	USER NAME = woodshankri	DESIGNED	-	JW	REVISED -
pw:\\IL084EBIDINTEG.IIInols.gov:PWIDOT\Documents\\D	DT Offices\District 3\Projects\D366J44\CADData\66J44-cover.dg	n DRAWN	-	JW	REVISED -
	PLOT SCALE = 100.0000 '/in.	CHECKED	-	RW	REVISED -
Default	PLOT DATE = 10/24/2018	DATE	-	05/22/2018	REVISED -

SCALE:

OUMANA DV OF QUANTITIES	F.A.P. RTE	SECTION	COUNTY	TOTAL SHEETS	SHEET NO.
SUMMARY OF QUANTITIES	627	[NR&N(V)BR]BP	LASALLE	13	4
			CONTRA	ACT NO.	66J44
SHEET 2 OF 2 SHEETS STA. TO STA.		ILLINOIS FED AL	D DDO IECT		-

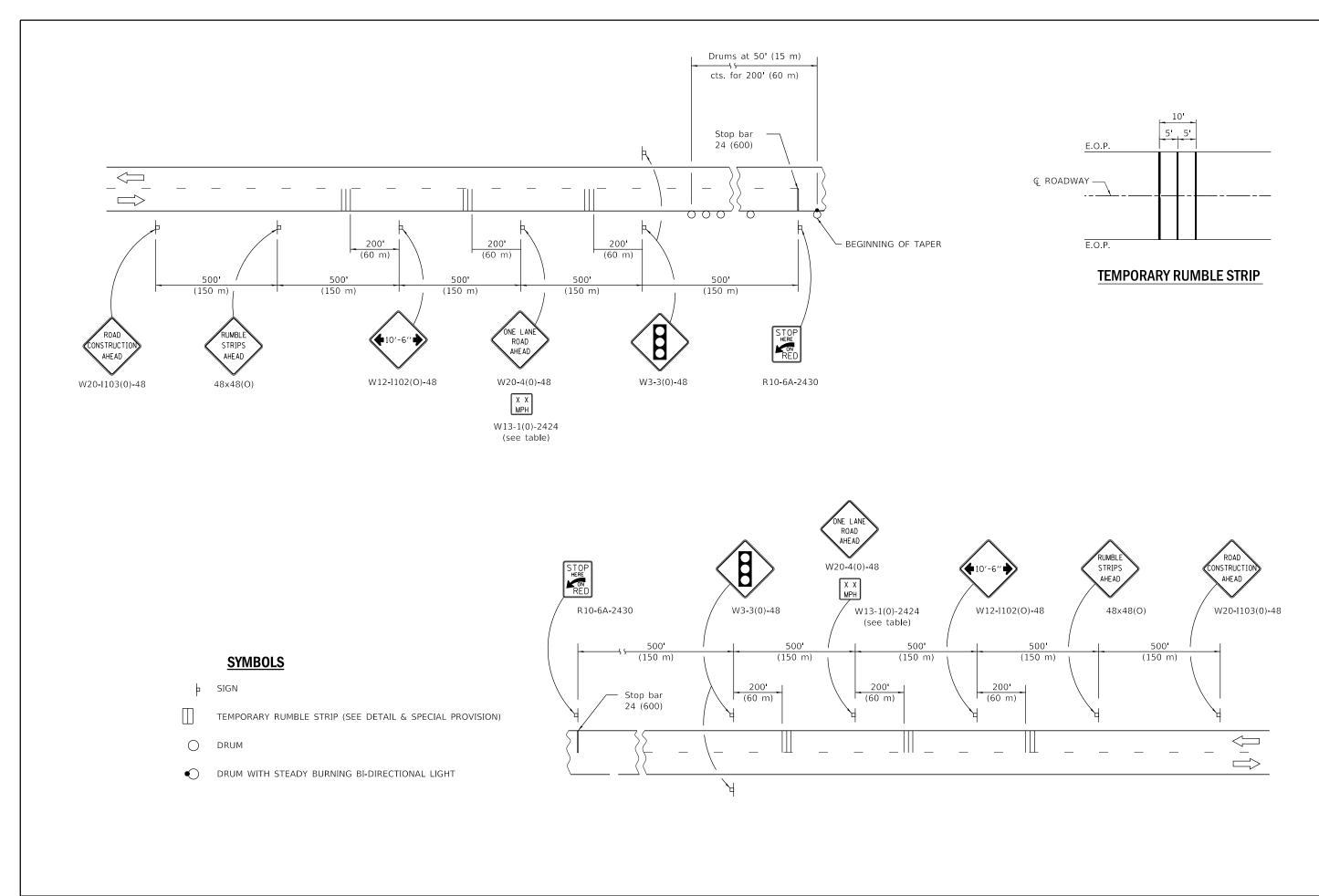
CONSTRUCTION CODE



FILE NAME =	USER NAME = woodshankri	DESIGNED -	JW	REVISED -	
pw:\\IL084EBIDINTEG.IIInols.gov:PWIDOT\Documents\ID	DT Offices\District 3\Projects\D366J44\CADData\66J44-cover.dg	n DRAWN -	JW	REVISED -	ĺ
	PLOT SCALE = 100.0000 '/in.	CHECKED -	RW	REVISED -	ĺ
Default	PLOT DATE = 10/24/2018	DATE -	05/17/2018	REVISED -	

STATE OF ILLINOIS
DEPARTMENT OF TRANSPORTATION

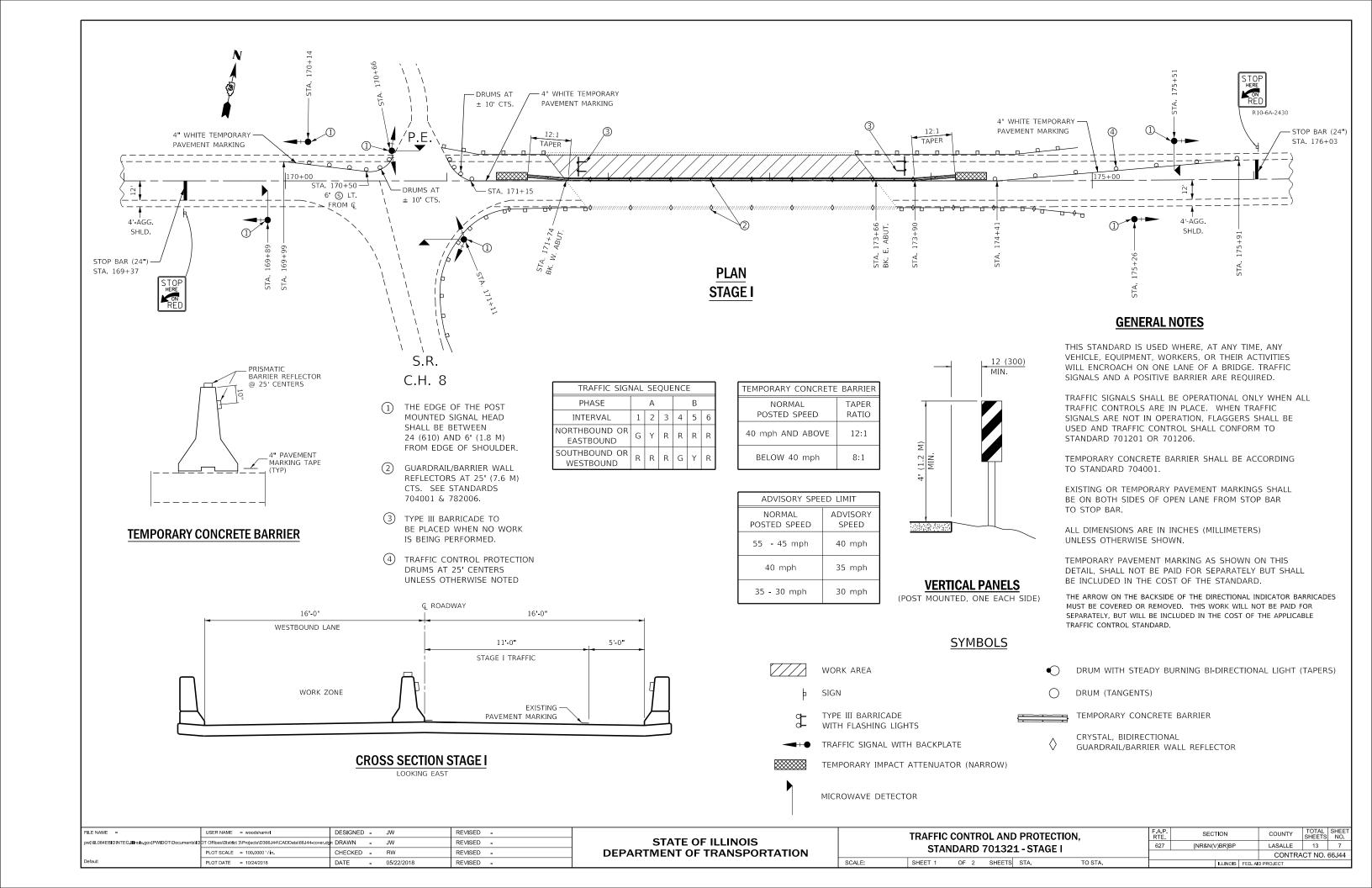
	F.A.P. RTE	SEC.				TOTAL SHEETS	SHEET NO.						
				L SECT	10110		627	[NR&N(V)BR]BP		LASALLE	13	5	
											CONTRA	CT NO.	66J44
SCALE:	SHEET 1	OF	1	SHEETS	STA.	TO STA.	ILLINOIS FED. AID PROJECT						

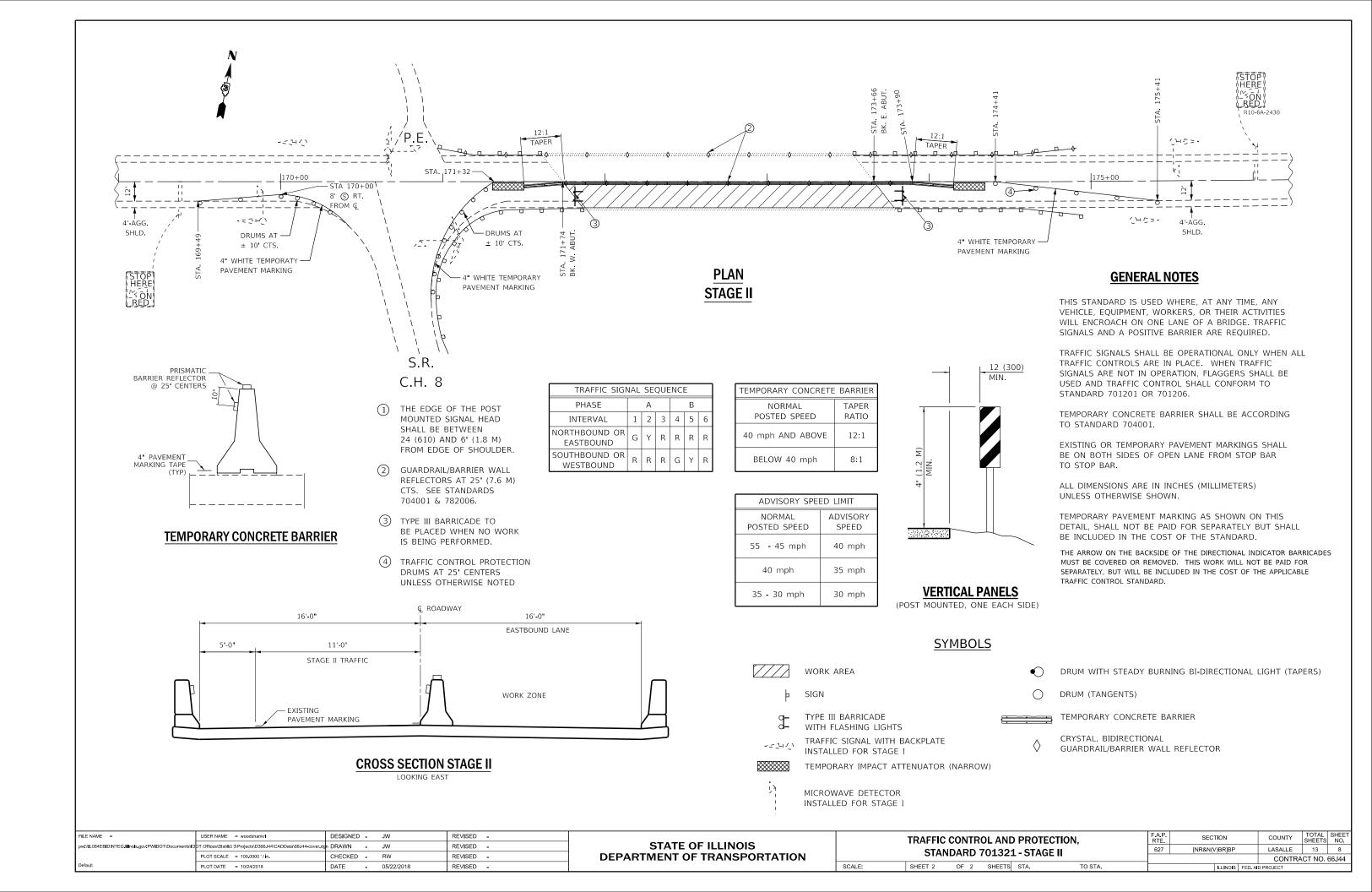


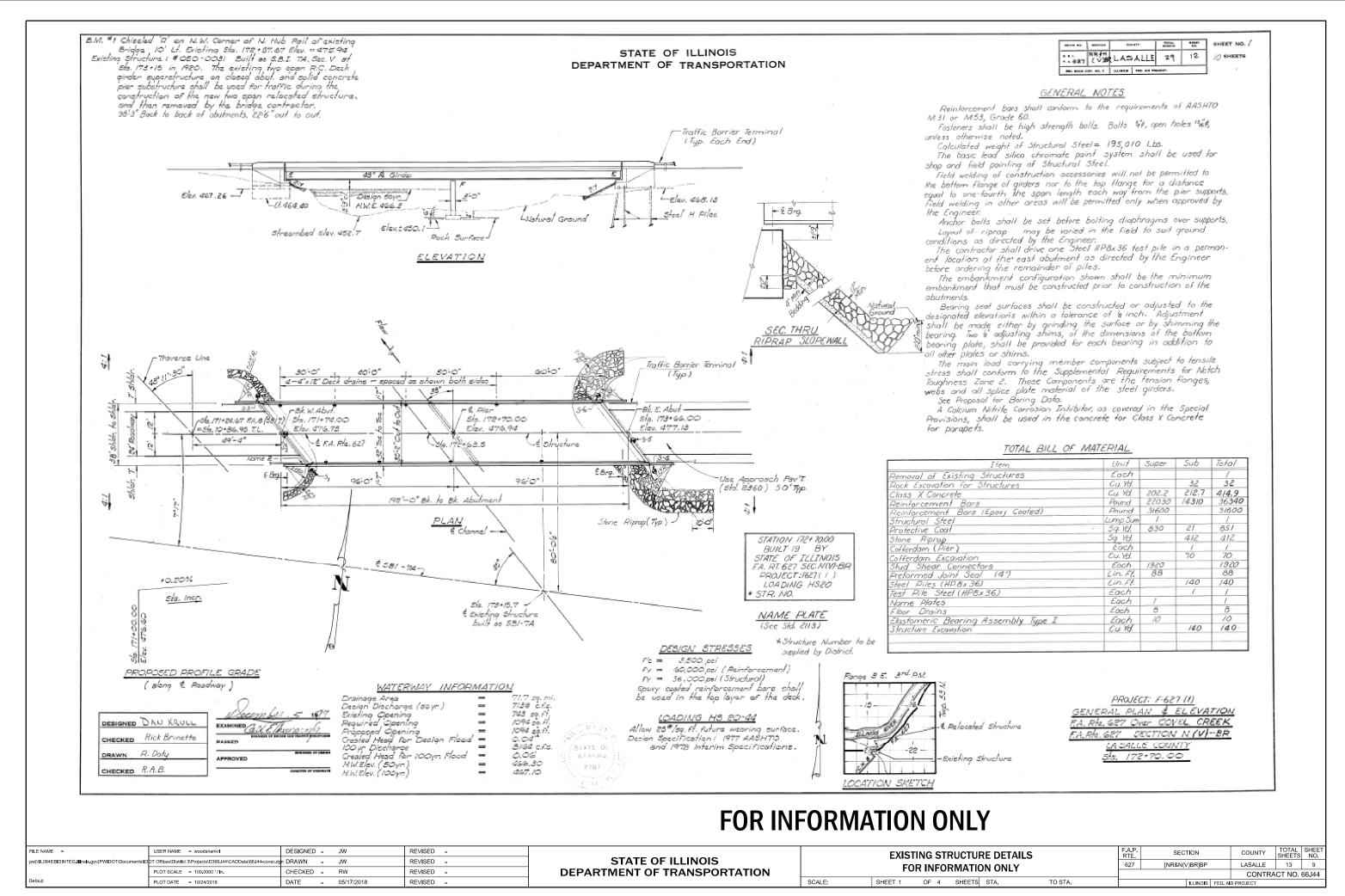
FILE NAME -	USER NAME - WOODSHANKI	DESIGNED	-	300	KEVISED -	Ĺ
pw:\\IL084EBIDINTEG.IIIinols.gov:PWIDOT\Documents\ID	DT Offices\District 3\Projects\D366J44\CADData\66J44-cover.dg	n DRAWN	-	JW	REVISED -	ĺ
	PLOT SCALE = 100.0000'/in.	CHECKED	-	RW	REVISED -	ĺ
Default	PLOT DATE = 10/24/2018	DATE	-	05/17/2018	REVISED -	ĺ

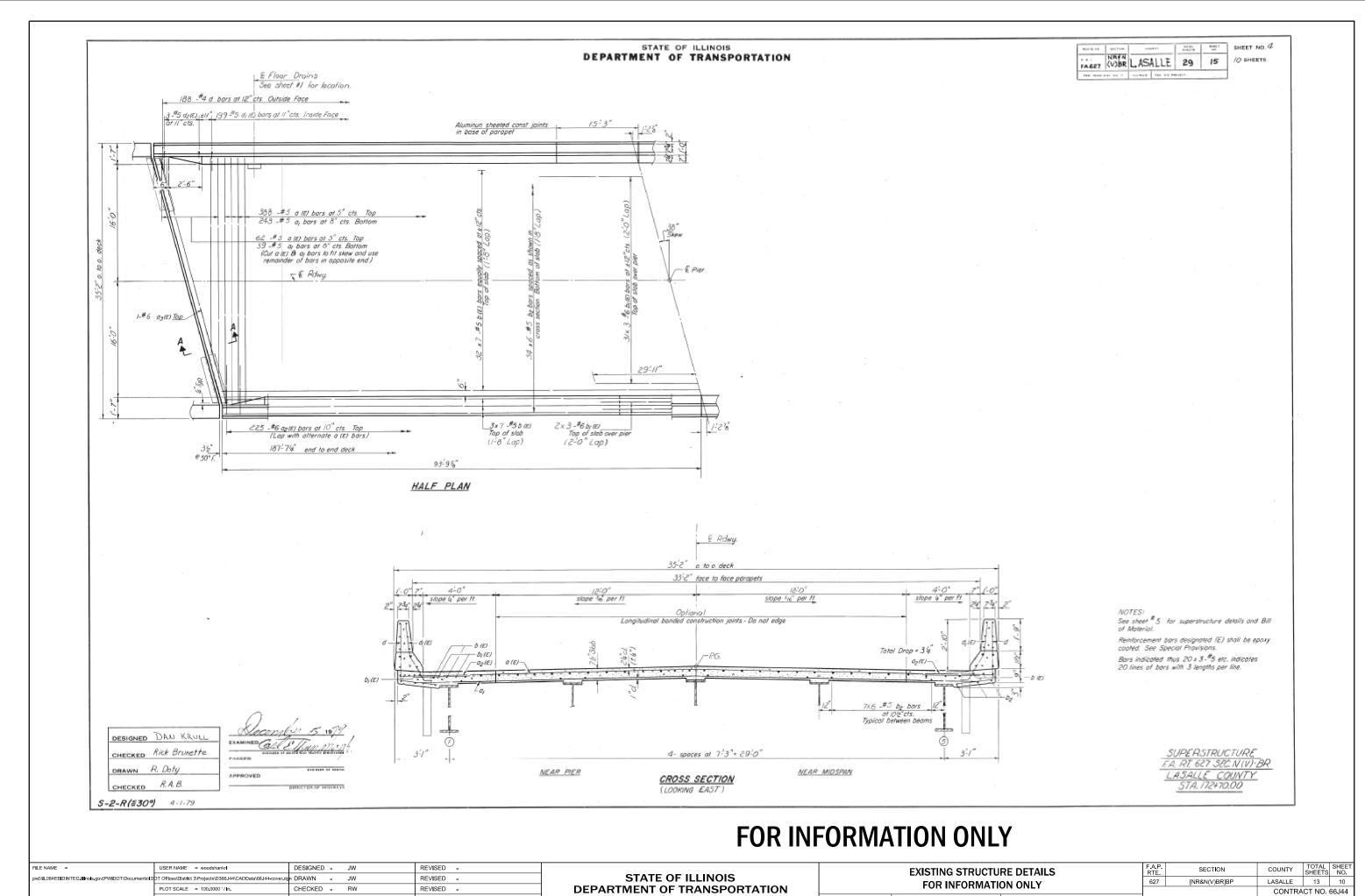
SCALE:

ΑĽ	OVANCE S	IGNING	FOR TI	RAFFIC	CONTROL	F.A.P. RTE.	SECTION	COUNTY	TOTAL SHEETS	SHEET NO.
	AND PROTECTION, STANDARD 701321						[NR&N(V)BR]BP	LASALLE	13	6
	AND I NO	ILONO	II, JIAN	שואסוו	101321			CONTRA	CT NO.	66J44
	SHEET 1	OF 1	SHEETS	STA.	TO STA.		ILLINOIS FED. AI	D PROJECT		









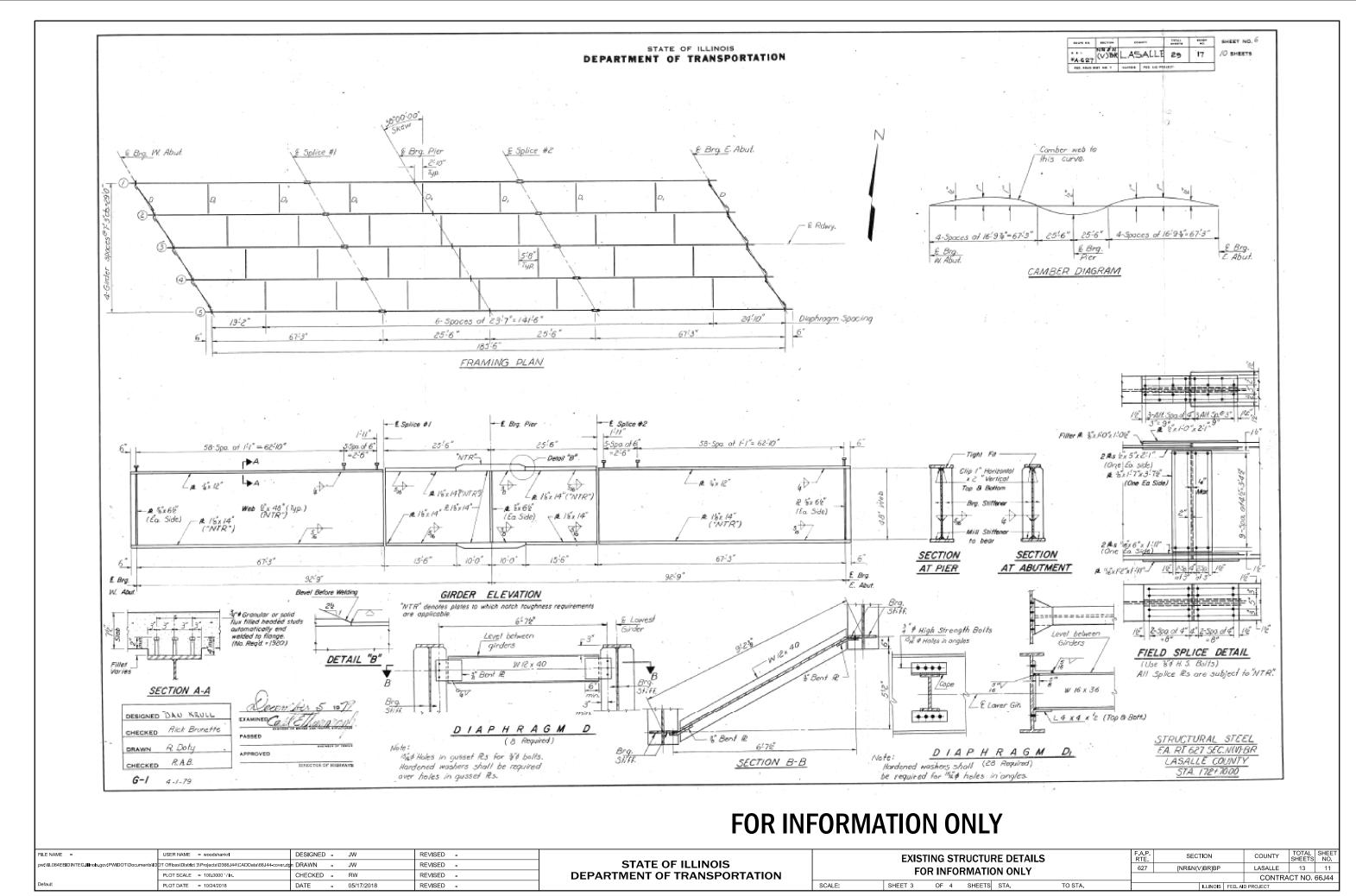
DATE

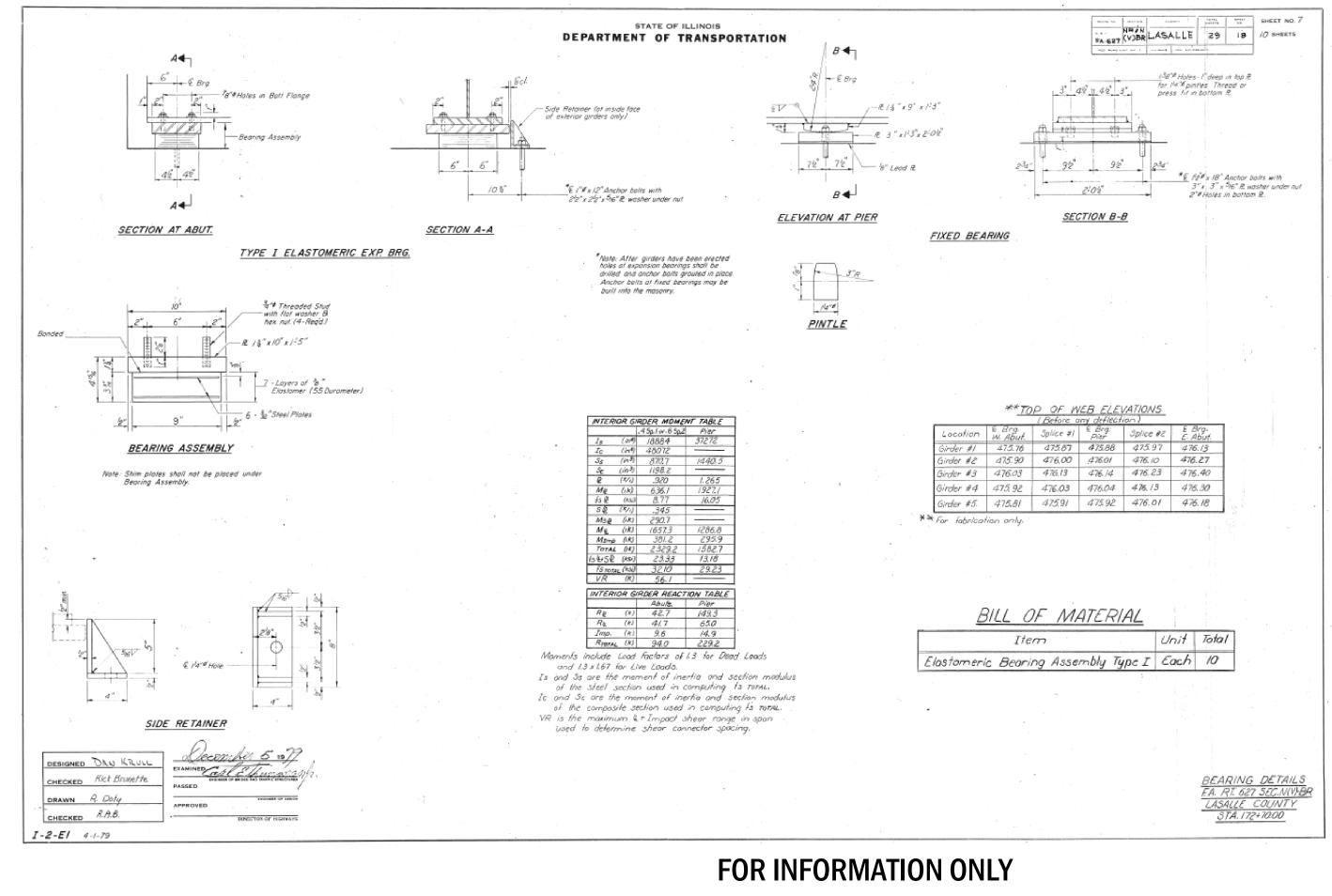
- 05/17/2018

REVISED -

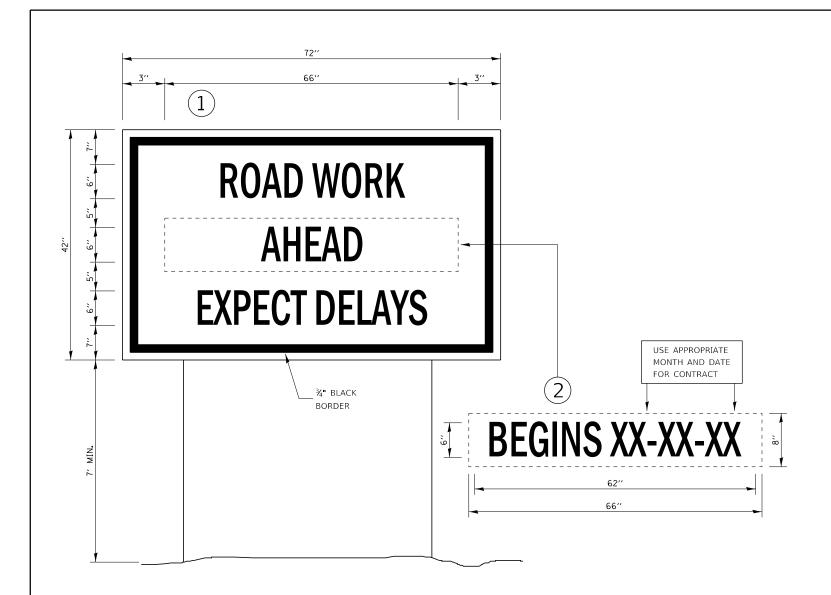
SHEET 2 OF 4 SHEETS STA.

TO STA.





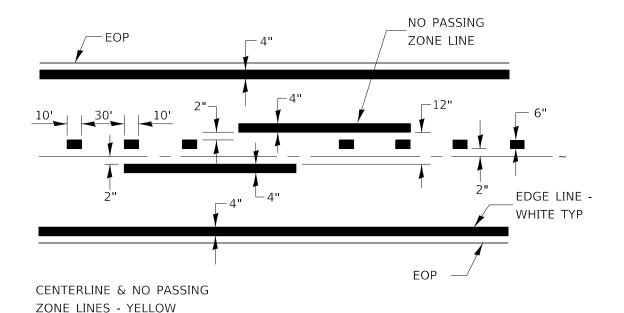
FILE NAME =	USER NAME = woodshankrii	DESIGNED -	JW	REVISED -			EXISTING STRUCTURE DETAILS	F.A.P.	SECTION	COUNTY	TOTAL SHEETS	SHEET
pw:\\IL084EBIDINTEG.IIInols.gov:PWIDOT\Documents\ID	DT Offices\District 3\Projects\D366J44\CADData\66J44-cover.de	n DRAWN -	JW	REVISED -	STATE OF ILLINOIS		FOR INFORMATION ONLY	627	[NR&N(V)BR]BP	LASALLE	13	12
	PLOT SCALE = 100.0000 '/in.	CHECKED -	RW	REVISED -	DEPARTMENT OF TRANSPORTATION		FOR INFORMATION UNLY			CONTRA	ACT NO. 6	6J44
Default	PLOT DATE = 10/24/2018	DATE -	05/17/2018	REVISED -		SCALE:	SHEET 4 OF 4 SHEETS STA. TO STA.		ILLINOIS F	ED. AID PROJECT		



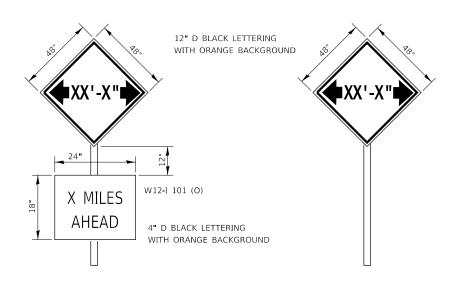
TEMPORARY INFORMATION SIGNING

NOTES:

- 1. USE 6" D BLACK LETTERING ON FLUORESCENT ORANGE BACKGROUND.
- ERECT SIGNS AT LOCATIONS IN ADVANCE OF THE "ROAD CONSTRUCTION AHEAD" SIGNS AS DIRECTED BY THE ENGINEER.
- 3. ERECT SIGN () WITH INSTALLED PANEL (2) A MINIMUM OF ONE WEEK PRIOR TO THE START OF THE LANE CLOSURE.
- 4. REMOVE PANEL ON THAT DATE.
- 5. SEE SPECIAL PROVISION "TEMPORARY INFORMATION SIGNING" FOR ADDITIONAL INFORMATION.
- 6. WILL BE PAID FOR PER SQ FT AS "TEMPORARY INFORMATION SIGNING". EACH SIGN = 21 SQ FT AND THE DATE PANEL WILL NOT BE MEASURED SEPARATELY FOR PAYMENT.



PAVEMENT MARKING



TO BE POST MOUNTED AS SHOWN ELSEWHERE IN THE PLANS.

COST OF SUPPLYING, INSTALLING, MAINTAINING AND REMOVING WIDTH RESTRICTION SIGNS SHALL BE INCLUDED IN THE COST OF THE TRAFFIC CONTROL AND PROTECTION PAY ITEMS.

WIDTH RESTRICTION SIGNING DETAILS

FILE NAME =	USER NAME = woodshankri	DESIGNED - JW	REVISED -						F.A.P. RTE	SECTION	COUNTY	TOTAL S	HEET NO.	
pw:\\IL084EBIDINTEG.IIInols.gov.PWIDOT\Documents\IDDT Offices\District 3\Projects\D366J44\CADData\66J44-cover.dsn DRAWN - JW		REVISED -	STATE OF ILLINOIS	DETAILS					627	[NR&N(V)BR]BP	LASALLE	13	13	
	PLOT SCALE = 100.0000 '/in.	CHECKED - RW	REVISED -	DEPARTMENT OF TRANSPORTATION						ACT NO. 66	3J44			
Default	PLOT DATE = 10/24/2018	DATE - 05/17/2018	REVISED -		SCALE:	SHEET 1 (OF 1 SHEETS	STA.	TO STA.	ILLINOIS FED. AID PROJECT				