on

0

0

INDEX OF SHEETS

COVER SHEET

GENERAL NOTES
SUMMARY OF QUANTITIES

TYPICAL SECTION SCHEDULES

**STANDARDS** 

PAVEMENT EDGE

DISTRICT 3 NO. (815) 434-6131 CONTRACT NO. 66J59

TRAFFIC CONTROL DEVICES

**DETAILS** 

000001-07

542306-03

701001-02

701006-05

701201-05

701301-04

701901-08

001006

EXISTING CULVERT DETAILS PROPOSED DETAILS CLASS B PATCH DETAILS

STANDARD SYMBOLS, ABBREVIATIONS AND PATTERNS

LANE CLOSURE, 2L, 2W, SHORT TIME OPERATIONS

PRECAST REINFORCED CONCRETE ELLIPTICAL FLARED END SECTION

OFF-ROAD OPERATIONS 2L, 2W, 15' (4.5 m) TO 24" (600 mm) FROM

OFF-ROAD OPERATIONS 2L, 2W, MORE THAN 15' (4.5 m) AWAY

LANE CLOSURE, 2L. 2W, DAY ONLY, FOR SPEEDS > 45 MPH

DECIMAL OF AN INCH AND OF A FOOT

03-08-2019 LETTING ITEM 092

STATE OF ILLINOIS
DEPARTMENT OF TRANSPORTATION

# PROPOSED HIGHWAY PLANS

F.A.P. ROUTE 796 (IL 115)
SECTION (103)CR
CULVERT REMOVAL & REPLACEMENT
KANKAKEE COUNTY

C-93-037-19

**PPOINT LOCATION** 

#### 046-2011 **PROJECT LOCATION** 046-0108 **EXISTING 2' X 1.5' CONCRETE** 046-2014 W 4000S Rd 18" Ø CLAY PIPE WITH ENDSECTIONS PROPOSED RCCP ERS 24" W/ENDSECTIONS 0.4 MILES NORTH OF 5000S RD. STA, 870+00 BUCKINGHAM D46-3454 046-3310 W 5000S Rd 046-3356 FULL SIZE PLANS HAVE BEEN PREPARED USING STANDARD 046-3482 **ENGINEERING SCALES. REDUCED SIZED PLANS WILL NOT** CONFORM TO STANDARD SCALES. IN MAKING MEASUREMENTS ON REDUCED PLANS, THE ABOVE SCALES MAY BE USED. W 5500S Rd JOINT UTILITY LOCATION INFORMATION FOR EXCAVATION 1-800-892-0123 OR 811 646-3431 PROJECT ENGINEER JOE KANNEL P.E. W 6000S Rd 046-3494 **UNIT CHIEF: RON WOODSHANK**


D-93-017-19



FUNCTIONAL CLASSIFICATION RURAL

MAJOR COLLECTOR F.A.P. ROUTE 796 (IL 115) 2017 ADT = 675

P.V. 85.7% S.U. 4.4% M.U. 5.9%



PRINTED BY THE AUTHORITY OF THE STATE OF ILLINOIS

#### **GENERAL NOTES**

PLAN DIMENSIONS AND DETAILS RELATIVE TO EXISTING PLANS ARE SUBJECT TO NOMINAL CONSTRUCTION VARIATIONS. THE CONTRACTOR SHALL FIELD VERIFY EXISTING DIMENSIONS AND DETAILS AFFECTING NEW CONSTRUCTION AND MAKE NECESSARY APPROVED ADJUSTMENTS PRIOR TO CONSTRUCTION OR ORDERING OF MATERIALS. SUCH VARIATIONS SHALL NOT BE CAUSE FOR ADDITIONAL COMPENSATION FOR A CHANGE IN SCOPE OF WORK; HOWEVER, THE CONTRACTOR WILL BE PAID FOR THE QUANTITY ACTUALLY FURNISHED AT THE UNIT PRICE BID FOR THE WORK.

EXCEPT AS NOTED ON THE PLANS, PAVEMENT GRADES SHOWN ARE AT THE TOP OF PAVEMENT SURFACES.

BEFORE ORDERING PIPE CULVERTS OR PIPE DRAINS, THE CONTRACTOR SHALL CONSULT THE ENGINEER FOR EXACT LENGTHS.

FOR STABILIZATION, ALL TYPE III BARRICADES WILL REQUIRE A MINIMUM OF FOUR SAND BAGS PER BARRICADE.

PERMANENT SEEDING WILL NOT BE PERMITTED AT ANY TIME WHEN THE GROUND IS FROZEN, WET, OR IN AN UNTILLABLE CONDITION.

THE FINISHED EARTHWORK SHALL HAVE A VEGETATION SUSTAINING SOIL COVERING THE TOP FOUR INCHES ( 100 MILLIMETERS) IN AREAS TO BE SEEDED OR SODDED. THE VEGETATION SUSTAINING SOIL REQUIRED WILL NOT BE PAID FOR SEPARATELY BUT WILL BE INCLUDED IN THE COST OF FURNISHED EXCAVATION.

ALL ELEVATIONS REFERRING TO U.S.G.S. MEAN SEA LEVEL DATUM.

ABANDONED UNDERGROUND UTILITIES THAT CONFLICT WITH CONSTRUCTION SHALL BE DISPOSED OF OUTSIDE THE LIMITS OF THE RIGHT OF WAY ACCORDING TO ARTICLE 202.03 OF THE STANDARD SPECIFICATIONS AND AS DIRECTED BY THE ENGINEER. THIS WORK WILL NOT BE PAID FOR SEPARATELY, BUT WILL BE INCLUDED IN THE COST OF EARTH EXCAVATION.

THE FOLLOWING RATES OF APPLICATION HAVE BEEN USED IN CALCULATING PLAN QUANTITIES:

				_
GRANIII AR	MATERIALS	2.05	TONS / CIL YD	П

#### COMMITMENTS

STATE OF ILLINOIS
DEPARTMENT OF TRANSPORTATION
DISTRICT THREE
AS BUILT INFORMATION

SCALE:

SUPERVISING CONSTRUCTION FIELD ENGINEER

RESIDENT ENGINEER / TECHNICIAN

START & END DATES
OF CONSTRUCTION:

INSPECTORS:

DISTRICT THREE

DIST

					_
FILE NAME =	USER NAME = woodshankrl	DESIGNED -	RW	REVISED -	
pw:\\IL084EBIDINTEG.Illfinols.gov:PWIDOT\Documents\ID	OT Offices\District 3\Projects\D366J59\CADData\66J59-cover.de	n DRAWN -	RW	REVISED -	
	PLOT SCALE = 100.0000 1/In.	CHECKED -	EP	REVISED -	
Default	PLOT DATE = 12/6/2018	DATE -	9/5/2018	REVISED -	

STATE OF ILLINOIS
DEPARTMENT OF TRANSPORTATION

	OFNEDAL	IOTEO		F.A.P. RTE.	SECTION	COUNTY	TOTAL SHEETS	SHEET NO.
	GENERAL I	NOTES		796	(103)CR	KANKAKEE	10	2
						CONTRACT	г no. 6	6J <b>5</b> 9
SHEET 1	OF 1 SHEE	rs sta.	TO STA.		ILLINOIS FED. AII	PROJECT		

STATE OF ILLINOIS
DEPARTMENT OF TRANSPORTATION

CONSTRUCTION CODE
CONTRACT MAINTENANCE
100% STATE

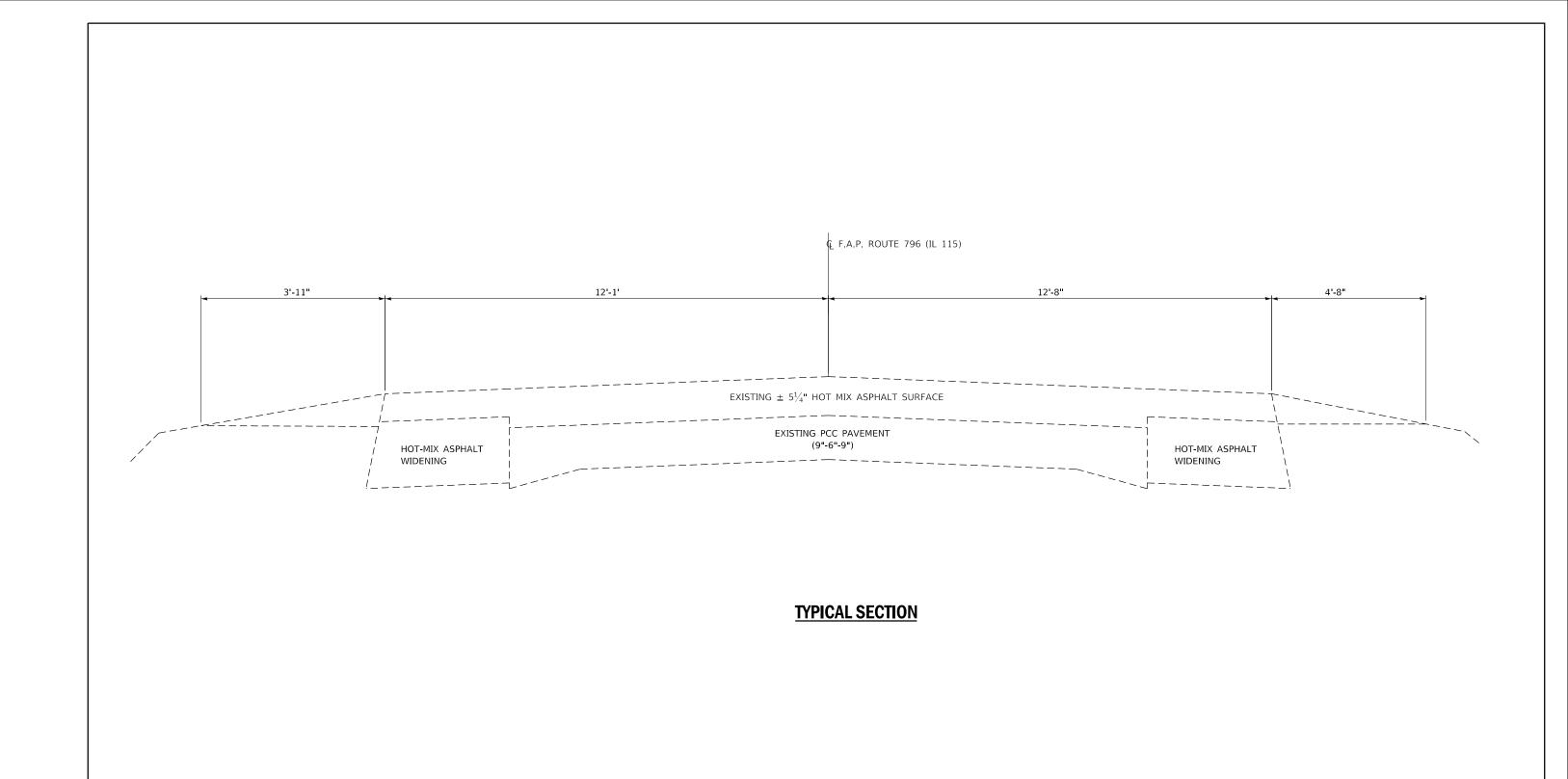
				PIPE CULVERT
CODE			TOTAL	0004
NO.	ITEM	UNIT	QUANTITY	RURAL
20400800	FURNISHED EXCAVATION	CU YD	4	4
20800150	TRENCH BACKFILL	CU YD	3.2	3.2
44201019	CLASS B PATCHES, TYPE II, 14 INCH	SQ YD	16	16
44201299	DOWEL BARS 1 1/2"	EACH	40	40
44213200	SAW CUTS	FOOT	81	81
48101200	AGGREGATE SHOULDERS, TYPE B	TON	10	10
50100100	REMOVAL OF EXISTING STRUCTURES	EACH	1	1
54214509	PRECAST REINFORCED CONCRETE FLARED END SECTIONS, EQUIVALENT ROUND-SIZE 24"	EACH	2	2
542A5479	PIPE CULVERTS, CLASS A, TYPE 1 EQUIVALENT ROUND-SIZE 24"	FOOT	32	32
67100100	MOBILIZATION	L SUM	1	1
70100450	TRAFFIC CONTROL AND PROTECTION, STANDARD 701201	L SUM	1	1
Z0030850	TEMPORARY INFORMATION SIGNING	SQ FT	42	42

SCALE:

FILE NAME =	USER NAME = woodshankrl	DESIGNED	-	RW	REVISED -
pw:\\IL084EBIDINTEG.IIInols.gov:PWIDOT\Documents\ID	OT Offices\District 3\Projects\D366J59\CADData\66J59-cover.dg	DRAWN	-	RW	REVISED -
	PLOT SCALE = 100.0000'/in.	CHECKED	-	EP	REVISED -
Default	PLOT DATE = 12/6/2018	DATE	-	9/5/2018	REVISED -

STATE OF ILLINOIS
DEPARTMENT OF TRANSPORTATION

							F.A.P. RTE	SEC <sup>-</sup>	ПОМ		COUNTY	TOTAL SHEETS	SHEET NO.
	SUI	MIM <i>F</i>	<b>ARY</b>	OF QU	ANTITIE	:S	796	(103	B)CR		KANKAKEE	10	3
											CONTRACT	NO. 6	6J59
SHEET	1	OF	1	SHEETS	STA.	TO STA.			ILLINOIS	FED. AID	PROJECT		



FILE NAME =	USER NAME = woodshankri	DESIGNED -	RW	REVISED -								F.A.P. RTF
pw:\\IL084EBIDINTEG.IIInols.gov:PWIDOT\Documents\ID	DT Offices\District 3\Projects\D366J59\CADData\66J59-cover.do	n DRAWN -	RW	REVISED -	STATE OF ILLINOIS			TYPIC	CAL SECT	ΓΙΟΝ		706
	PLOT SCALE = 100.0000 '/in.	CHECKED -	EP	REVISED -	DEPARTMENT OF TRANSPORTATION							750
Default	PLOT DATE = 12/6/2018	DATE -	9/5/2018	REVISED -		SCALE:	SHEET 1	OF 1	SHEETS	STA.	TO STA.	

COUNTY TOTAL SHEET NO.

KANKAKEE 10 4

CONTRACT NO. 66J59

SECTION (103)CR

#### **SCHEDULE - EXCAVATION**

LOCATION	FURNISHED EXCAVATION CU. YD.
LOCATION 1	
STA. 870+00 LT	1
STA. 870+00 RT	1
TOTAL	2

#### SCHEDULE - TRENCH BACKFILL

LOCATION	TRENCH BACKFILL CU. YD.
LOCATION 1	
STA. 870+00 LT	1.9
STA. 870+00 RT	1.9
TOTAL	3.8

## **SCHEDULE - PATCHING**

LOCATION	CLASS B PATCH TYPE II	DOWEL BARS 1 1/2"	SAW CUTS
_	14" SQ. YD.	EACH	FOOT
STA. 870+00 LT	8	20	43.5
STA. 870+00 RT	8	20	37.5
TOTAL	16	40	81

## SCHEDULE - DRAINAGE

LOCATION	PIPE CULVERT CLASS A TYPE 1 EQUIVALENT ROUND-SIZE 24" FOOT	PRECAST REINFORCED CONCRETE FLARED END SECTION ERS 24" FOOT					
STA. 870+00 LT	16	1					
STA. 870+00 RT	16	1					
TOTAL	32	2					

## SCHEDULE - REMOVAL

LOCATION	REMOVAL OF EXISTING STRUCTURES EACH					
STA. 870+00	0.5					
STA. 870+00	0.5					
TOTAL	1					

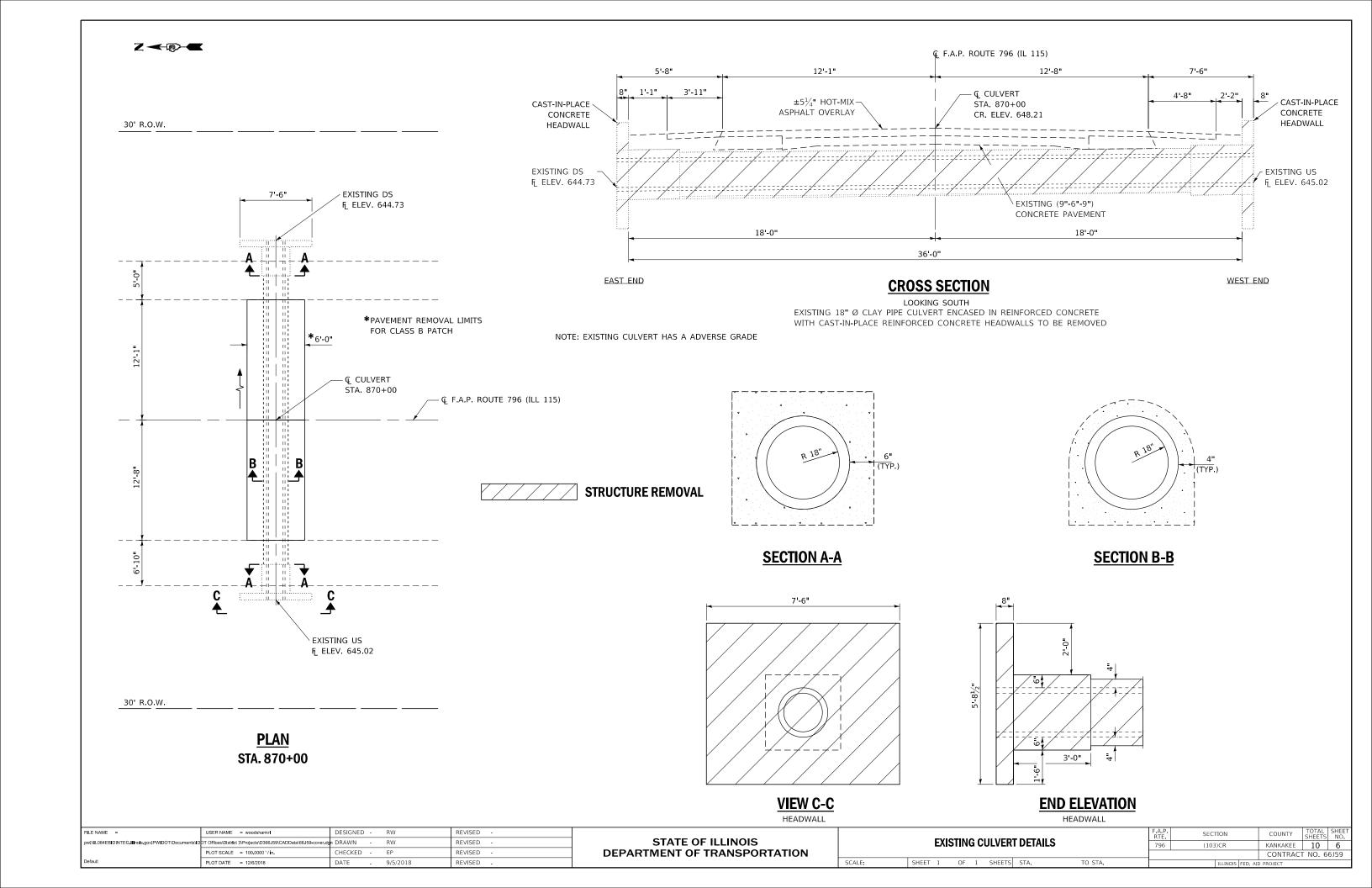
## **SCHEDULE - AGGREGATE SHOULDERS**

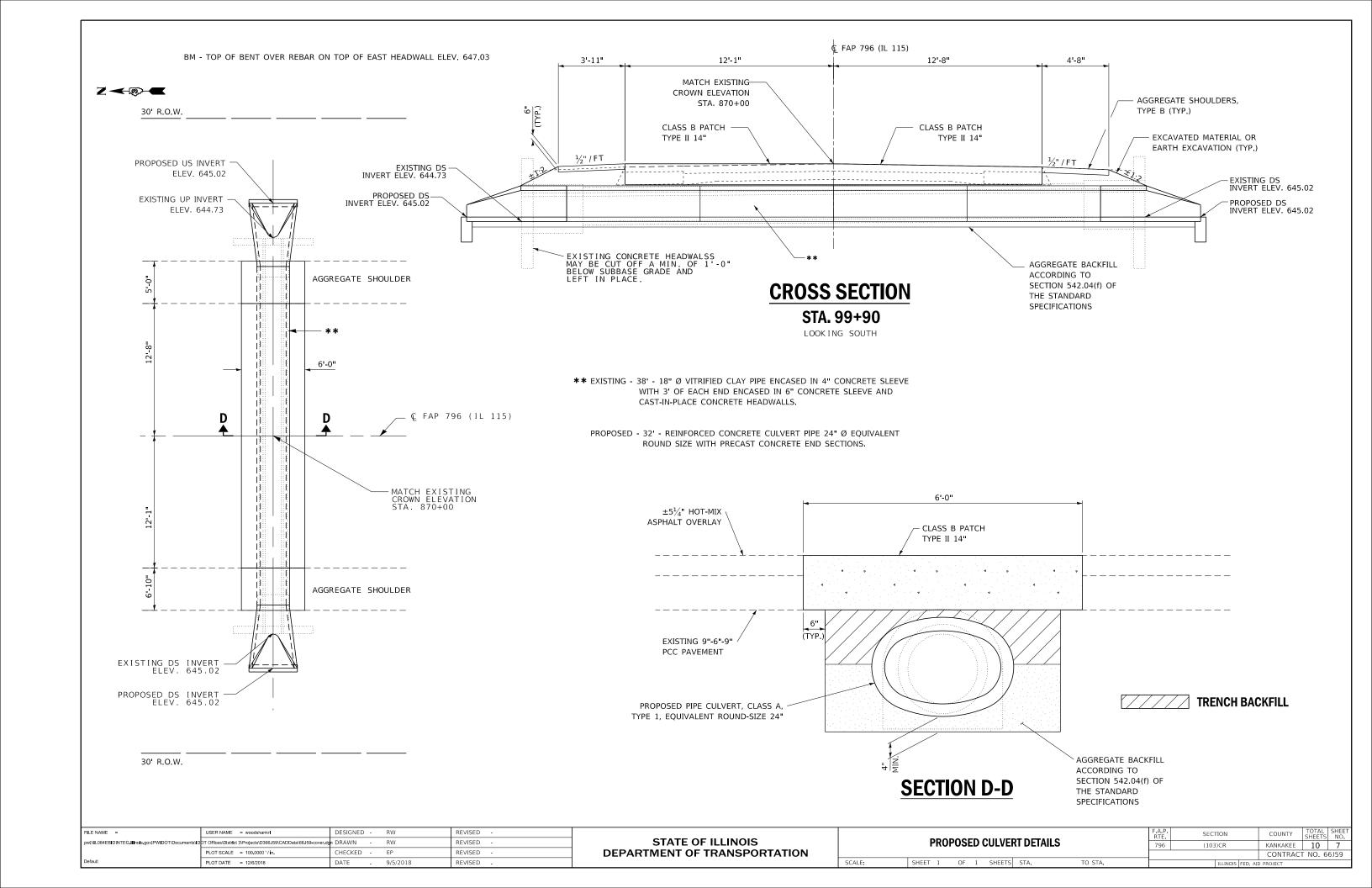
LOCATION	AGGREGATE SHOULDERS TYPE B
	TON
STA. 870+00 LT	1
STA. 870+00 RT	1
TOTAL	2

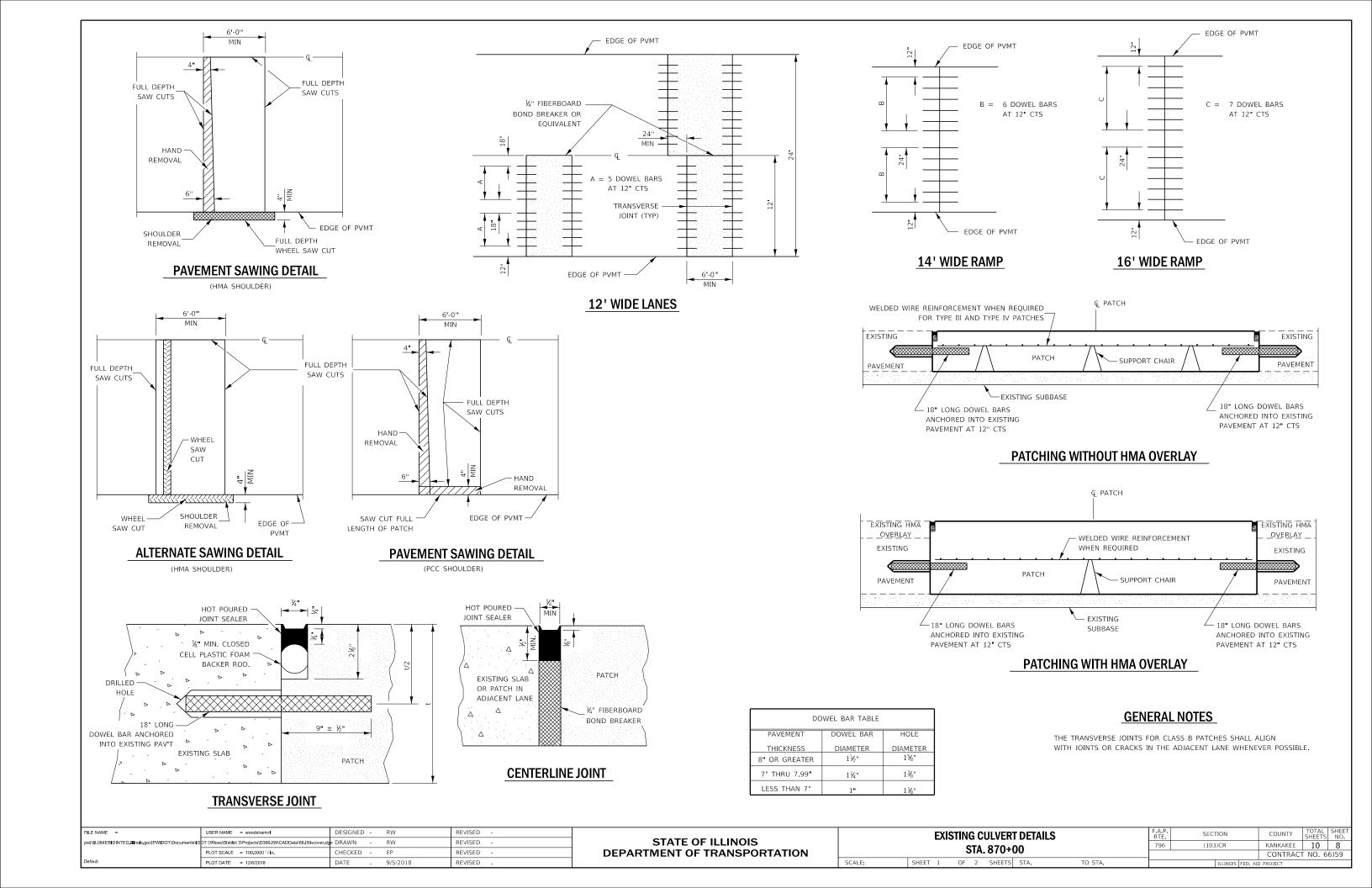
- 1	FILE NAME =	USER NAME = woodshankri	DESIGNED -	RW	REVISED -	
	pw:\\IL084EBIDINTEG.IIInols.gov:PWIDOT\Documents\ID	DT Offices\District 3\Projects\D366J59\CADData\66J59-cover.dg	DRAWN -	RW	REVISED -	
		PLOT SCALE = 100.0000'/in.	CHECKED -	EP	REVISED -	
	Default	PLOT DATE = 12/6/2018	DATE -	9/5/2018	REVISED -	

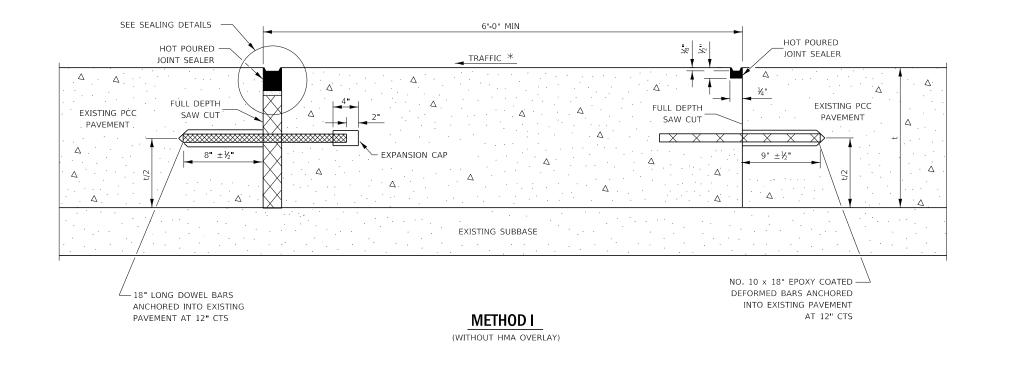
STATE OF ILLINOIS
DEPARTMENT OF TRANSPORTATION

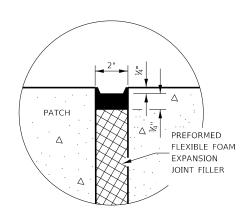
							F.A.P. RTE.	SECT	COUNTY	TOTAL SHEETS	SHEET NO.		
SCHEDULES						796	(103	)CR	CR KANKAKEE 1				
										CONTRAC	Г NO. 6	6J59	
LE:	SHEET 1	OF	1	SHEETS	STA.	TO STA.	TILLINOIS FED. AID PROJECT						



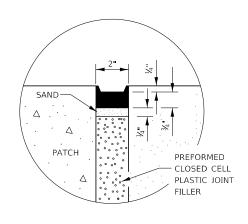








## **SEALING DETAIL**



## SEALING DETAIL

#### NOTE

\* WHEN RE-ESTABLISHING A TRANSVERSE EXPANSION JOINT ON A TWO-WAY ROAD, REVERSE THE ORIENTATION OF THE DOWEL BARS WITH RESPECT TO TRAFFIC FOR ONE OF THE PATCHES SUCH THAT THE JOINT WILL BE CONTINUOUS ACROSS BOTH LANES.

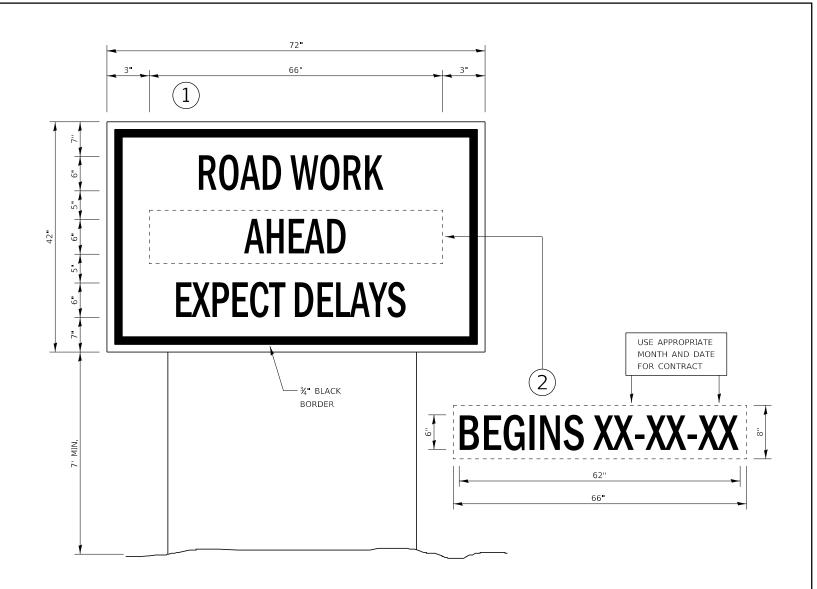
	<b>-</b>	6'-0" MIN	<b>→</b>
		▼ TRAFFIC *	HOT POURED JOINT SEALER
VARIES	2" JOINT FILLER  A A FULL DEPTH SAW CUT  EXISTING PCC PAVEMENT A 8" ±½" A	A A A A A A A A A A A A A A A A A A A	$\Delta$
	18" LONG DOWEL BARS ANCHORED INTO EXISTING PAVEMENT AT 12" CTS	METHOD II (WITH HMA OVERLAY)	NO. 10 × 18" EPOXY COATED  DEFORMED BARS ANCHORED  INTO EXISTING PAVEMENT  AT 12" CTS

FILE NAME =	USER NAME = woodshankri	DESIGNED -	RW	REVISED -
pw:\\IL084EBIDINTEG.IIIinols.gov:PWIDOT\Documents\ID	n DRAWN -	RW	REVISED -	
	PLOT SCALE = 100.0000'/in.	CHECKED -	EP	REVISED -
Default	PLOT DATE = 12/6/2018	DATE -	9/5/2018	REVISED -

STATE OF ILLINOIS
DEPARTMENT OF TRANSPORTATION

SCALE:

PROP	OSED (	T DETAILS	F.A.P. RTE						
	СΤΛ	970±0		796	(103	)CR		KANKAKEE	
STA. 870+00									CONTRAC
SHEET 2	OF 2	SHEETS	STA	TO STA			ILLINOIS SED	AIC	DROJECT



# TEMPORARY INFORMATION SIGNING

#### NOTES:

- 1. USE 6" D BLACK LETTERING ON FLUORESCENT ORANGE BACKGROUND.
- ERECT SIGNS AT LOCATIONS IN ADVANCE OF THE "ROAD CONSTRUCTION AHEAD" SIGNS AS DIRECTED BY THE ENGINEER.
- 3. ERECT SIGN () WITH INSTALLED PANEL (2) A MINIMUM OF ONE WEEK PRIOR TO THE START OF THE LANE CLOSURE.
- 4. REMOVE PANEL ON THAT DATE.
- 5. SEE SPECIAL PROVISION "TEMPORARY INFORMATION SIGNING" FOR ADDITIONAL INFORMATION.
- 6. WILL BE PAID FOR PER SQ FT AS "TEMPORARY INFORMATION SIGNING". EACH SIGN = 21 SQ FT AND THE DATE PANEL WILL NOT BE MEASURED SEPARATELY FOR PAYMENT.

FILE NAME =	USER NAME = woodshankri	DESIGNED -	RW	REVISED -						F.A.P.	SECTION	COUNTY	TOTAL S	HEET
pw:\\IL084EBIDINTEG.IIInols.gov:PWIDOT\Documents\	IDOT Offices\District 3\Projects\D366J59\CADData\66J59-cover.d	gn DRAWN -	RW	REVISED -	STATE OF ILLINOIS			DETAILS		796	(103)CR	KANKAKEE	10	10
	PLOT SCALE = 100.0000 '/in.	CHECKED -	EP	REVISED -	DEPARTMENT OF TRANSPORTATION							CONTRACT	F NO. 66	J59
Default	PLOT DATE = 12/6/2018	DATE -	9/5/2018	REVISED -		SCALE:	SHEET 1	OF 1 SHEETS STA.	TO STA.	-	ILLINOIS EED AII	D PROJECT		