03-09-2018 LETTING ITEM 016

FOR INDEX OF SHEETS, SEE SHEET NO. 2

Ο

0

0

0

## STATE OF ILLINOIS DEPARTMENT OF TRANSPORTATION

## PROPOSED HIGHWAY PLANS

ROUTE: VARIOUS SECTION: 2017–052DTR TREE REMOVAL VARIOUS COUNTIES

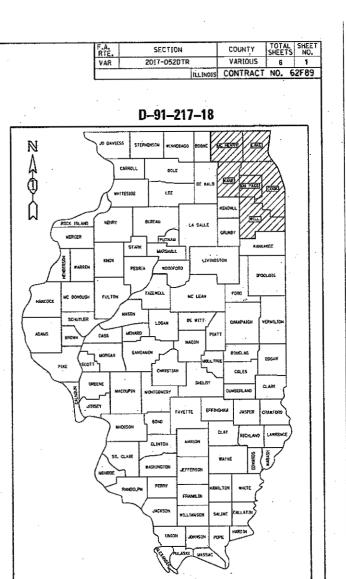
C-91-068-18


 Improvement is in various

 Interventions

 <t

CONTRACT NO. 62F89





OCATION OF SECTION INDICATED

N

INDE	EX OF SHEETS	STATE STANDARDS							
SHEET NO.	DESCRIPTION	STANDARD NO	DESCRIPTION						
		701001-02	OFF-RD OPERATIONS, 2L, 2W, MORE THAN 15' AWAY						
1.	TITLE SHEET	701006-05	OFF-RD OPERATIONS, 2L, 2W, 15' TO 24" FROM PAVEMENT EDGE						
2.	INDEX OF SHEETS, STATE STANDARDS, AND GENERAL NOTES	701101-05	OFF-RD OPERATIONS, MULTILANE, 15' TO 24" FROM PAVEMENT EDGE						
3.	SUMMARY OF QUANTITIES	701106-02	OFF-RD OPERATIONS, MULTILANE, MORE THAN 15' AWAY						
4.	SAMPLE STANDARD WORK ORDER	701201-04	LANE CLOSURE, 2L, 2W, DAY ONLY, FOR SPEEDS > 45 MPH						
5.	TRAFFIC CONTROL AND PROTECTION FOR SIDE ROADS, INTERSECTIONS,	701301-04	LANE CLOSURE, 2L, 2W, SHORT TIME OPERATIONS						
_	AND DRIVEWAYS (TC-10)	701421-08	LANE CLOSURE, MULTILANE, DAY OPERATIONS ONLY FOR SPEEDS ≥ 45 MPH TO 55 MPH						
6.	TRAFFIC CONTROL DETAIL FOR FREEWAY SHOULDER CLOSURES AND PARTIAL RAMP CLOSURE (TC-17)	701501-06	URBAN LANE CLOSURE, 2L, 2W, UNDIVIDED						
		701601-09	URBAN LANE CLOSURE, MULTILANE, 1W OR 2W WITH NONTRAVERSABLE MEDIAN						
		701901-07	TRAFFIC CONTROL DEVICES						

## **GENERAL NOTES:**

BEFORE STARTING ANY EXCAVATION, THE CONTRACTOR SHALL CALL "JULIE" AT 800-892-0123 OR 811 FOR FIELD LOCATIONS OF BURIED ELECTRIC, TELEPHONE AND GAS FACILITIES (48 HOUR NOTIFICATION IS REQUIRED).

THE CONTRACTOR SHALL CONTACT THE DISTRICT ONE TRAFFIC CONTROL SUPERVISOR AT (847) 705-4470. A MINIMUM OF 72 HOURS IN ADVANCE OF BEGINNING OF WORK.

FILE NAME =	FILE NAME : USER NAME = pgrzanowskirb DESIGNED - pw:\\IL@84EBIDINTEG.;llinois.gov:PWIDDT\Documenta\ID07 Offices\District I\Projecta\DI3 <b>PGRAMD</b> ata\Design\Di3406-Design\dgn				T	INDEX	OF SHE	ETS, STATE STANDA	RDS	F.A. RTF.	SECTION	COUNTY TOTAL SHEET SHEETS NO.
p#:\\IL884EBIDINTEG.1lltnots.gov:PWID8T\Do				STATE OF ILLINOIS	AND GENERAL NOTES				VAR	2017-052DTR	VARIOUS 6 2	
	PLOT SEALE = 100.0000 '/ in.	CHECKED -	REVISED -	DEPARTMENT OF TRANSPORTATION						CONTRACT NO. 62F89		
Default	PLOT DATE = 11/28/2017	DATE -	REVISED -		SCALE:	SHEET	OF	SHEETS STA.	TO STA.		ILLINDIS FED. A	ID PROJECT

	SUMMARY OF QUANTITIES		URBAN			ONSTRUCT	ION TYPE	CODE 0031	L		SUMMARY OF QUAN	NTITIES				CO	NSTRUCTI	ON TYPE C	ODE	
I	SUMMANT OF QUANTITIES		TOTAL	100% STATE									- 	TOTAL						
CODE NO	ITEM	UNIT	QUANTITIES	0031						CODE NO	ITEN	1	UNIT	QUANTITIES						
20100110	TREE REMOVAL (6 TO 15 UNITS DIAMETER)	UNIT	3000	3000																
20100210	TREE REMOVAL (OVER 15 UNITS DIAMETER)	UNIT	6000	6000																
20100500	TREE REMOVAL, ACRES	ACRE	2	2											-					
67100100	MOBILIZATION	LSUM	1	1																
x2010310	TREE REMOVAL (SPECIAL)	UNIT	300	300																
Z0064800	SELECTIVE CLEARING	UNIT	50	50																
									-											
									-											
					-															
				·													<u> </u>			
																-				
																-				
													_							
					-				~											
									*											
																:				
					**************************************								-							 
FILE NAME =	Illinols.gov/PWID0T\DacumentsVD0" Offices\District NProjects\DistributionDesign\DistributionDesign\Distribution PLDT SCALE = 1000000 '/ In.	CHECKED -	š	REVISED REVISED REVISED	D - D -			DEPARTN	STATE OF	ILLINOIS TRANSPORTAT	ION		Y OF QUANT		· · · · ·	F.A RTE. VAR	2017-0		VARIOUS CONTRACT	
		DATE -		REVISE	p -						SCALE:	SHEET NO. OF	SHEETS STA	ι. Τ	O STA.	FED. RO	DAD DIST. NO. 1	ILLINOIS FED. AID	PROJECT	

Illinois Dep of Transpo	artment rtation		Tree R Numb Page:	Removal Work Order er: of		
Standard – 30 Day						
Priority - 7 Day		Prepared By:	Contract:			
Cook DuPage	Kane	North		Team Section		
Lake McHenry	Will	South				

Marked Route:

Municipality:

Side of Road:

Location:

			EMOVAL		eter of the t	
Tree No.	<b>6" - 15"</b> (20100110)	> <b>15"</b> (20100210)	ACRES (20100500)			
Total						

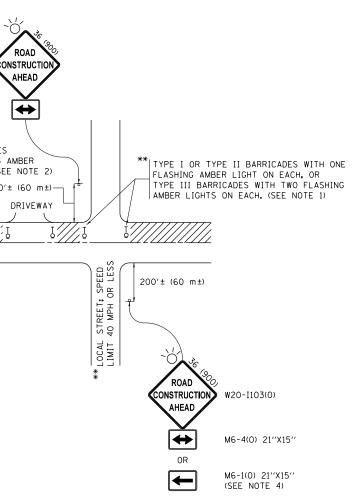
Special Instructions

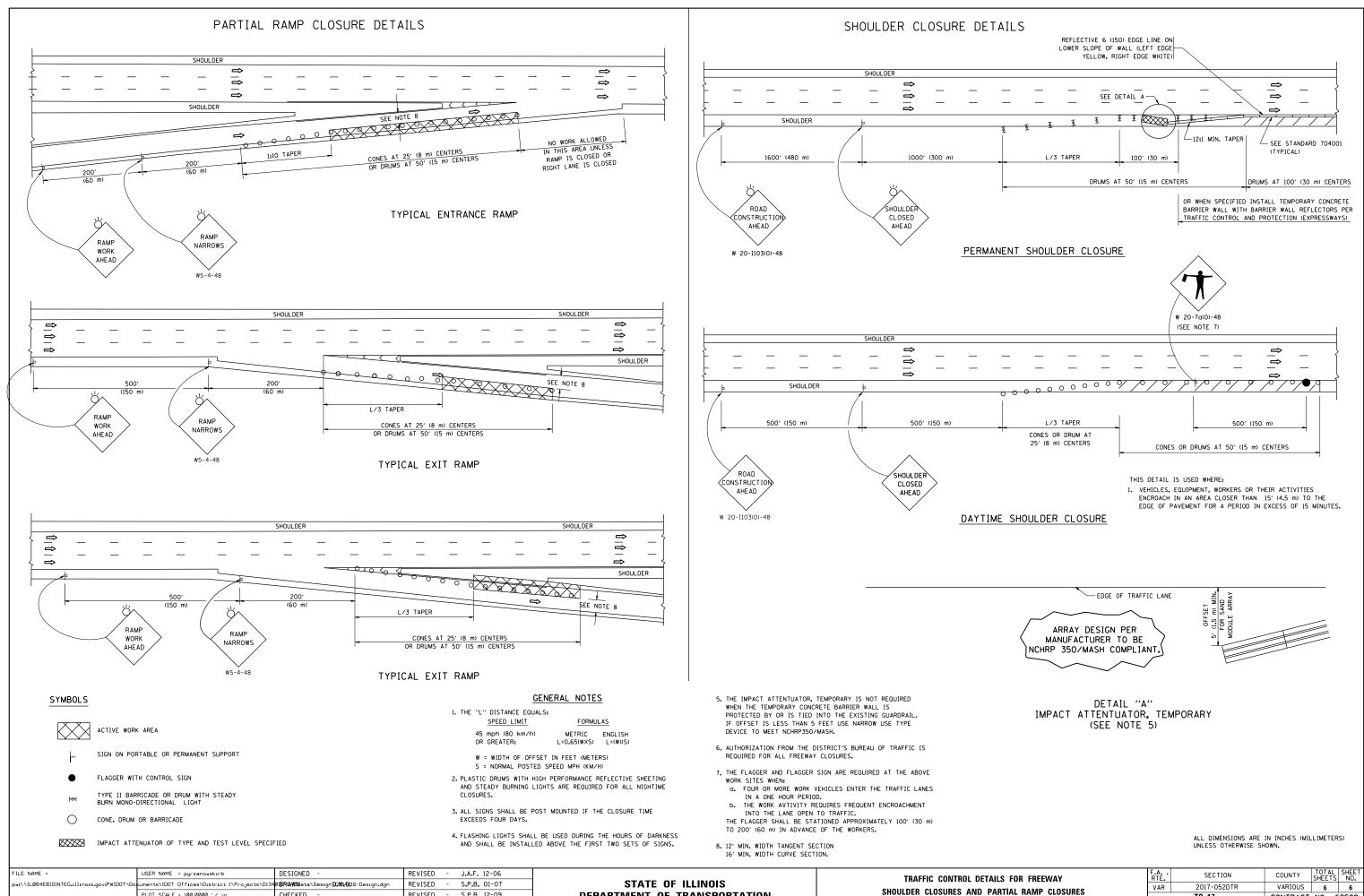
AUTHORIZA	TION OF WO	RK	CERTIFICATION OF COMPLETED WORK
Resident Enginee	r/Technician Signa	ture	Contractor Signature
Date work order issued	Contrac	tor Initials	Date work order completed
OFFICE	USE ONLY		INSPECTION AND ACCEPTANCE OF
	Initials(s)	Date	COMPLETED WORK
Measured in Place by: Calculated by:			Inspector Signature
Checked by:			Date work order Inspected and Accepted
			This is to certify that the work order has been completed.

This is to certif	y that the work orde	r has been completed

FILE NAME =	USER NAME = pyrzanowskirb	DESIGNED -	REVISED -		TREE REMOVAL				F.A. RTF.	SECTION	COUNTY	TOTAL SHEET	
pw:\\IL084EBIDINTEG.1111nois.gov:PWIDOT\Documents\IDOT Offices\District 1\Projects\D134018 <b>/DR/A4UN</b> ata\Design\D134016-Design.dgn			REVISED -	STATE OF ILLINOIS		SUMMARY OF QUANTITIES			VAR	2017-052DTR	VARIOUS	6 4	
	PLOT SCALE = 100.0000 ' / in.	CHECKED -	REVISED -	DEPARTMENT OF TRANSPORTATION						CONTRAC	T NO. 62F89		
Default	PLOT DATE = 8/24/2017	DATE -	REVISED -		SCALE:	SHEET	OF	SHEETS STA.	TO STA.		ILL INOIS FED.	AID PROJECT	

NOTES:      Subtraction of the Construction of the Main Source Studies of Market Studies (Studies) (S		TYPE LID AT THE LID ARRICADES WITH ONE S GOOD S GOOD
File NAME = pyrzenowskirb       DESIGNED - L.H.A.       REVISED - A. HOUSEH 10-15-96       STATE OF ILLINOIS       VAR       2017-052DTR       VAR       VARIOUS       Governoit       State of illinois       St	pwt\lL084EBIDINTEG.illinois.gov:PWIDDT\Documents\LDOT_Offices\District_l\Projects\DI340BRAMINata\Design\DI34016-Design.dgn REVISED -T. RAMMACHER 01-06-00	SUBE ROAD WITH A SPEED LIMIT OF 40 MPH KGO KM/MO OR LESS AS SHOWN ON THE DAMAINS AND AS DIRECTED BY THE ENGINEERS      ONE "ROAD CONSTRUCTION AREAD" SIGN 36 x 36 (900x900) WITH A FLASHER MOUNTED ON IT APPROXIMATELY 200 KG mi IN ADVANCE OF THE WAIN ROUT. DI THE C.OSED PORTION OF THE VAIN ROUTE SHALL BE PROTECTED BY BLOCKNOW WITH TYPE 1, TYPE II OR TYPE III BARRICADES, 1/3 OF THE CORSOS SECTION OF THE CONSTRUCTION AREAD" SIGN 36 x 36 (900x900) WITH A FLASHER MOUNTED ON IT APPROXIMATELY 200 KG mi IN ADVANCE OF THE WAIN ROUT. SIDE ROAD WITH A SPEED LIMIT GREATER THAN 40 MPH KGO KM/MD AS SHOWN ON THE OSES SECTION OF THE CONSTRUCTION PROTECTED BY BLOCKNOW WITH TYPE 1, TYPE II OR TYPE III BARRICADES, 1/3 OF THE CLOSED PORTION OF THE CLOSED PORTION. ONCE "ROAD CONSTRUCTION AREAD" SIGN 48 x 48 1;2;3;4; THE TRAFFIC CONTROL AND PROTECTION FOR SIDE ROADS, 00 HILLING OF THE CLOSED PORTION OF THE WAIN ROUTE SHALL BE PROTECTED BY BLOCKNOW WITH TYPE III BARRICADES, 1/2 OF THE CROSS SECTION OF THE CLOSED PORTION OF THE WAIN ROUTE SHALL BE PROTECTED BY BLOCKNOW WITH TYPE III BARRICADES, 1/2 OF THE CROSS SECTION OF THE CLOSED PORTION. THE PROTECTED BY BLOCKNOW WITH TYPE III BARRICADES ON DRIVENAYS WHEN WORK SIDE CONSTRUCTION FOR SIDE ROADS, ON THEMSE STACING DUMING DAY OFERATIONS, CONSS SHALL BE A MINIMUM OF 28 (TID) IN RECORT. OF THE CLOSED PORTION. CONSTRUCTIONS FOR SHALL BE AND/MINIM OF 28 (TID) IN RECORT. OF THE CLOSED ROAD TOWN. WITH TYPE III BARRICADES ON DRIVENAYS WEIGHT. STACEN DUMINE DAY OFER SIGN AND AS





	FILE NAME =	USER NAME = pyrzanowskirb	DESIGNED -	REVISED - J.A.F. 12-06						
pw:\\IL084EBIDINTEG.111:no15.gov:PWIDOT\		cuments\IDOT Offices\District 1\Projects\D134018RGMMBata\Design&DMA4216-Design.dgn		REVISED - S.P.B. 01-07	STATE OF ILLINOIS	TRAFFIC CONTROL DETAILS FOR FI				
		PLOT SCALE = 100.0000 '/ in.	CHECKED -	REVISED - S.P.B. 12-09	DEPARTMENT OF TRANSPORTATION	Sł	HOULDER CLOSURES AND PAR	FIAL RAN		
		PLOT DATE = 8/24/2017	DATE - 11-96	REVISED - M.D. 06-13		SCALE: NONE	SHEET NO. 1 OF 1 SHEETS	STA.		

TC-17 CONTRACT NO. 62F89 TO STA. FED. ROAD DIST. NO. 1 ILLINOIS FED. AID PROJECT