0

0

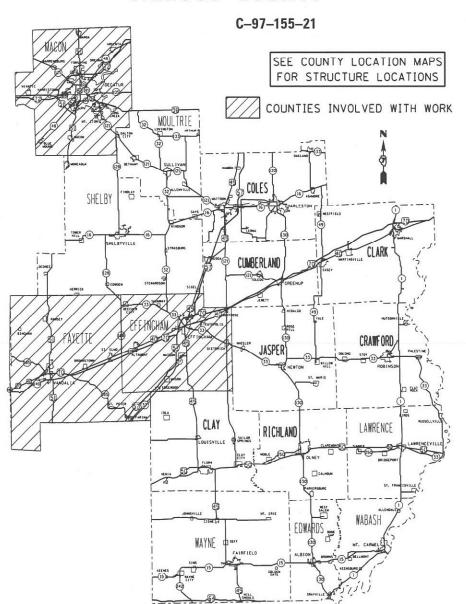
STATE OF ILLINOIS

DEPARTMENT OF TRANSPORTATION

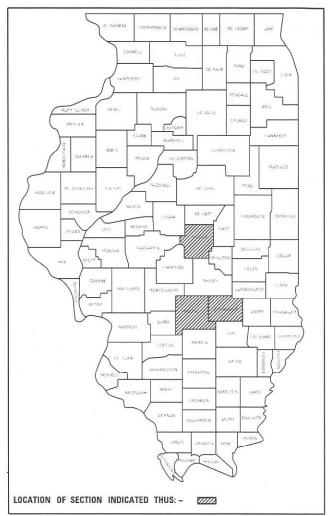
FOR INDEX OF SHEETS, SEE SHEET NO. 2


PROPOSED HIGHWAY PLANS

VARIOUS ROUTES
SECTION D7 BRIDGE DECK SEALING 2022-1
PROJECT STP-JBDN(260)
BRIDGE DECK SEALING
VARIOUS COUNTY

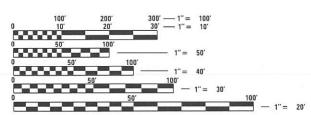


D-97-089-21





PRINTED BY THE AUTHORITY OF THE STATE OF ILLINOIS



FULL SIZE PLANS HAVE BEEN PREPARED USING STANDARD ENGINEERING SCALES. REDUCED SIZED PLANS WILL NOT CONFORM TO STANDARD SCALES. IN MAKING MEASUREMENTS ON REDUCED PLANS, THE ABOVE SCALES MAY BE USED.

J.U.L.I.E.
JOINT UTILITY LOCATION INFORMATION FOR EXCAVATORS
1-800-892-0123

PROJECT ENGINEER: MARK DAUGHERTY PROJECT MANAGER: DALTON LANE

PHONE: (217) 342–8241 CONTRACT NO. 74A58

INDEX OF SHEETS

1	COVER SHEET
2	INDEX OF SHEETS & GENERAL NOTES
3	SUMMARY OF QUANTITIES
4-5	SCHEDULE OF QUANTITIES & LOCATIONS
6-7	BRIDGE LOCATION MAPS
8	BRIDGE PLAN SHEET

THE FOLLOWING STANDARDS ARE A PART OF THESE PLANS AND ARE INCLUDED AFTER SHEET NO. 8:

000001-08	STANDARD SYMBOLS, ABBREVATIONS AND PATTERNS
001006	DECIMAL OF AN INCH AND OF A FOOT
701001-02	OFF-ROAD OPERATIONS, 2L, 2W, 15' MINIMUM AWAY FROM PAVEMENT EDGE
701006-05	OFF-ROAD OPERATONS, 2L, 2W, 15' AWAY TO EDGE OF PAVEMENT
701011-04	OFF-ROAD MOVING OPERATIONS, 2L, 2W, DAY ONLY
701101-05	OFF-ROAD OPERATIONS, MULTILANE, 15' AWAY TO EDGE OF PAVEMENT
701106-02	OFF-ROAD OPERATIONS, MULTILANE, 15' MINIMUM AWAY FROM PAVEMENT EDGE
701201-05	LANE CLOSURE, 2L, 2W, DAY ONLY, FOR SPEEDS 45 MPH
701411-09	LANE CLOSURE, MULTILANE, AT ENTRANCE OR EXIT RAMP FOR SPEEDS 45 MPH
701426-09	LANE CLOSURE, MULTILANE, INTERMITTENT OR MOVING OPERATION, FOR SPEEDS 45 MPH
701427-05	LANE CLOSURE, MULTILANE, INTERMITTENT OR MOVING OPERATION, FOR SPEEDS 40 MPH
701451-05	RAMP CLOSURE, FREEWAY/EXPRESSWAY
701601-09	URBAN LANE CLOSURE, MULTILANE, 1W OR 2W WITH NON-TRAVERSABLE MEDIAN
701602-10	URBAN LANE CLOSURE, MULTILANE, 2W WITH BI-DIRECTIONAL LEFT TURN LANE
701901-08	TRAFFIC CONTROL DEVICES

GENERAL NOTES

THE WORK INCLUDED IN THIS SECTION CONSISTS OF APPLYING CONCRETE SEALER TO THE ENTIRE TOP SURFACE OF THE BRIDGE DECKS INCLUDING THE INSIDE FACES AND TOPS OF THE PARAPETS, TRAFFIC CONTROL, AND ANY OTHER WORK NECESSARY AS DETERMINED BY THE RESIDENT TO COMPLETE THE SECTION.

EXISTING PAVEMENT MARKINGS AND RAISED REFLECTIVE PAVEMENT MARKERS SHALL BE TEMPORARILY COVERED PRIOR TO APPLICATION OF THE DECK SURFACE TREATMENT TO PREVENT THE MATERIAL FROM BEING APPLIED TO THE PAVEMENT MARKINGS AND RAISED REFLECTIVE PAVEMENT MARKERS. THE TEMPORARY COVERING SHALL BE REMOVED AFTER APPLICATION OF THE DECK SURFACE TREATMENT AND PRIOR TO OPENING TO TRAFFIC. COST IS INCLUDED WITH THE DECK SURFACE TREATMENT SPECIFIED.

WATER BASED CONCRETE SEALERS WILL NOT BE ALLOWED.

THE RESIDENT ENGINEER SHALL BE THE SOLE JUDGE CONCERNING THE CURING TIME FOR THE SEALER AND WHEN THE SEALED DECKS CAN BE OPENED TO TRAFFIC.

THE CONTRACTOR FOR THIS CONTRACT IS ADVISED THAT OTHER PROJECTS WITHIN OR ADJACENT TO THE LIMITS OF THIS CONTRACT SECTION MAY BE UNDER CONSTRUCTION DURING CONSTRUCTION OPERATIONS FOR THIS CONTRACT. THE CONTRACTOR FOR THIS SECTION SHALL COOOPERATE WITH THE CONTRACTORS FOR THE OTHER PROJECTS ACCORDING TO ARTICLE 105.08 OF THE STANDARD SPECIFICATIONS.

USER NAME = steffenmk	DESIGNED -	REVISED -	
	DRAWN -	REVISED -	
PLOT SCALE = 100.0000 / in.	CHECKED -	REVISED -	
PLOT DATE = 12/1/2021	DATE -	REVISED -	

STATE OF ILLINOIS
DEPARTMENT OF TRANSPORTATION

SCALE:

	INDEX OF SHEETS, GENERAL NOTES & HIGHWAY STANDARDS					F.A. RTE	SECTION	COUNTY	TOTAL SHEETS	SHEET NO.
						VAR.	D7 BR DECK SEALING 2022-:	VARIOUS	8	2
								CONTRACT	NO. 74	4A58
	SHEET 1	OF 1	SHEETS	STA.	TO STA.		ILLINOIS FED. A	ID PROJECT		

80% FED 20% STATE

	CUMMADY OF QUANTITIES	20/0 STATE	CONSTRUCTION TYPE CODE				
CODE NO	SUMMARY OF QUANTITIES	UNIT	TOTAL OUANTITIES	EFFINGHAM 0047	FAYETTE 0047	MACON 0047	
CODE NO	112.00	J. O.W.	JOANT TIES				
67100100	MOBILIZATION	L SUM	1	0.5	0.45	0.05	
70100420	TRAFFIC CONTROL AND PROTECTION, STANDARD	EACH	9	7		2	
	701411						
70100450	TRAFFIC CONTROL AND PROTECTION, STANDARD	L SUM	1	0.43	0.57		
	701201						
70100820	TRAFFIC CONTROL AND PROTECTION, STANDARD	L SUM	1	1			
	701451						
70102630	TRAFFIC CONTROL AND PROTECTION, STANDARD	L SUM	1	1			
	701601						
70102632	TRAFFIC CONTROL AND PROTECTION, STANDARD	L SUM	1	1			
	701602						
X5870015	BRIDGE DECK CONCRETE SEALER	SO FT	876273	485296	334501	56476	

MODEL: Default FILE NAME: overNildottow bentley com:PM

 USER NAME
 = steffenmk
 DESIGNED
 REVISED

 DRAWN
 REVISED

 PLOT SCALE
 = 100,0000 ° / in.
 CHECKED
 REVISED

 PLOT DATE
 = 12/1/2021
 DATE
 REVISED

STATE OF ILLINOIS
DEPARTMENT OF TRANSPORTATION

SCALE:

		0200007	FAI-70 E	Ь	2.7 IVII E BOND CO LIN
		0260008	FAI-70 W	/B	2.7 MI E BOND CO LN
USER NAME = steffenmk	DESIGNE	D -		REVISED	-
	DRAWN	-		REVISED	-
PLOT SCALE = 100.0000 / in.	CHECKEE) -		REVISED	-
PLOT DATE = 12/1/2021	DATE	-		REVISED	-

STATE OF ILLINOIS DEPARTMENT OF TRANSPORTATION

	SCHEDULE & L	OF QUA		3
SHEET 1	OF 2	SHEETS	STA.	TO STA.

SCALE:

Traffic Control Standard

F.A. RTE	SEC.	TION		COUNTY	TOTAL SHEETS	SHEET NO.
VAR.	D7 BR DECK S	EALING	2022-1	VARIOUS	8	4
				CONTRACT	NO. 74	1A58
		ILLINOIS	FED. A	D PROJECT		

									Traffic Co	ontroi Sta	andard		
SN	FacilityCarried	Location	FeatureCrossed	Length	Width	Area	701201	701426 SPL	701411	701601	701602	701451	70142
				Feet	Feet	Sq. Ft.							
		EFFINGH	IAM COUNTY										
0250001	FAI-57 SB	TRI-LEVEL SW EFF	FAI-70 EB	185.7	32.5	7396		х					
0250002	FAI-57 NB	TRI-LEVEL NE EFF	FAI-70 WB	210	32.8	8427		х					
0250007	FAI-70 EB	ALTAMONT INT	FAS-711	133	42.9	6681		х	х				
0250008	FAI-70 WB	ALTAMONT INT	FAS-711	133	52.6	7971		х	х				
0250018	FAI-70/RMP-1285	TRI-LEVEL SW EFFINGH	FAI-57 SB	260	22.5	7723						х	
0250019	FAI-70/RMP-1935	TRI-LEVEL NE EFFINGH	FAI-57 NB	272	22.1	8054						х	
0250030	FAP-774 (ILL-33)	2 MI E BEECHER CITY	WOLF CREEK	189.4	32	6913	х						
0250031	FAP-774 (ILL-33)	4.3 MI E BEECHER CTY	MORRIS CREEK	36.3	40	1615	х						
0250034	FAP-174 (ILL-32/33)	ILL-32/33 INT, EFF	FAI-70	262	70	13907				х			
0250042	FAS 2701	WATSON INT	FAI-57	256	40	11692						х	
0250067	FAI-57 NB	1 MI N CLAY CO LINE	CH-27 & RR ABANBON	224	39.9	10580		х					
0250068	FAI-57 SB	1 MI N CLAY CO LN	CH-27 & RR ABANDONED	224	39.9	10580		х					
0250069	FAI-57 NB	EDGEWOOD INT	FAS-2716	158	39.9	7462		x	х				
0250070	FAI-57 SB	EDGEWOOD INT	FAS-2716	158	39.9	7462		X	x				
0250070	FAI-57 NB	.5 MI S WATSON INT	LITTLE WABASH RIVER	446	30	17933		X	<u> </u>				
0250071	FAI-57 NB	.5 MI S WATSON INT	LITTLE WABASH RIVER	451	30	18134	\vdash	X	х				
0250072	FAP-774 (ILL-32,33)	1.75 MI NW EFFINGHAM	L WABASH RV OVERFLOW	225.7	78	19259					-		
0250077			LITTLE WABASH RIVER		78	22527	_				X		
	FAP-774 (ILL-32,33)	2 MI NW EFFINGHAM		264							Х		
0250079	FAS-1710 (US-40)	2 MI W EFFINGHAM	LITTLE WABASH RIVER	230	38.6	10564	Х	 	 	-			
0250080	FAP-328 (US-45)	5 MI S ILL-37 JCT	BISHOP CREEK	189	42.5	9418	Х				-		
0250081	FAP-328 (US-45)	5.25 MI S ILL-37 JCT	RAMSEY CREEK	179	42.5	8920	Х						
0250082	FAP-95 (ILL-33)	2.5 MI NW DIETRICH	LITTLE SALT CREEK	148	42.6	7554	Х						
0250086	FAS-1710 (US-40)	1.8 MI W EFFINGHAM	L WABASH RV OVERFLOW	231	38.5	10587	Х		<u> </u>				
0250087	FAS-1710 (US-40)	2.25 MI W EFFINGHAM	CSXT RR	183	38.5	8456	Х			<u> </u>			
0250089	FAS 2701 (ILL-37)	3 MI N MASON	LITTLE WABASH RIVER	376	30.7	14788	Х						
0250092	FAP-328 (US-45)	2 MI S ILL-37 JCT	WEST SALT CREEK	122	33.3	4896	х			<u> </u>			
0250093	FAS 2796 (US-40)	.75 MI E ALTAMONT	COON CREEK	54.6	33.4	2224	х						
0250096	FAU-8354 (US-40)	0.25 MI E EFFINGHAM	SALT CREEK	140.7	40.2	6687	х						
0250097	FAP(ILL 33)	1 M NW DIETERICH	BISHOP CREEK	54	40	2556	х						
0250098	FAP 95(ILL 33)	ECL DIETERICH	DIETERICH CREEK	49	40	2319	х						
0250099	170WB/157SB	.6 MI S FAY AV INT	US 40 & CSXT RR	247.8	60	16550		х					
0250100	170EB/157NB	.6 MI S FAY AV INT	US 40 & CSXT RR	247.8	60	16550		х					
0250101	FAP 95 - IL 33	SE CL EFFINGHAM	BIG SALT CREEK	177	40	8377	х						
0250102	FAU 8368 4TH ST	.5 MI W US 45INT/EFF	FAI 70	234.2	32	10441	х						
0250105	FAS 2801 (IL 128)	2.25 MI S IL 33	WOLF CREEK	191	32	7512	х						
0250106	FAU 8385/FAP 95	FAYETTE AVE INT, EFF	FAI 70	234.7	74	20789				х			
0250107	FAI-70 EB	8.8 MI E ALTAMNT INT	LITTLE WABASH RIVER	465.2	44	23879		х					
0250108	FAI-70 WB	8.8 MI E ALTAMNT INT	LITTLE WABASH RIVER	465.2	44	23879		х					
0250111	FAI57 SB / 70 WB	US 45 INTERCHANGE	US 45 & CN RR	380.2	73	31317		х	х				
0250112	FAI 57 NB / 70 EB	US 45 INTERCHANGE	US 45 & CN RR	380.2	82.7	33222		х	х				
0252022	FAS 2796 (US-40)	W OF ALTAMONT	BIG CREEK	22.5	31.8	317	х						
0256004	FAP 328 (US-45)	BANKER ST - EFFINGHM	CSXT RR	125.8	56	8680							х
	525 (55 15)												
					EFFINGHAM COUNTY TOTALS	485296							
+					III III III III III III III III III II	.55250							
		FAVET	TE COUNTY						 				
T		TATE	12 000111				\vdash	 	\vdash	-			
0260003	FAI-70 EB	1.69 MI E BOND CO LN	LICK CREEK	106	38.4	4847			 	_			
0260003					+		\vdash	X			-		
	FAI-70 WB	1.69 MI E BOND CO LN 2.54 MI E BOND CO LN	LICK CREEK	106	38.6	4869		X	├──	 			
		1 / 54 MU F BUIND (() L N	HURRICANE CK OVFL 1	114	38.1	5301		х					
0260005	FAI-70 EB		LILIDDICANE OF OVEL 4	111	20.2	F204	1					I	
	FAI-70 EB FAI-70 WB FAI-70 EB	2.54 MI E BOND CO LN 2.7 MI E BOND CO LN	HURRICANE CK OVFL 1 HURRICANE CK OVFL 2	114 179	38.2 39	5301 8324		x x					

BRIDGE DECK SEALING LIST

STRUCTURES 058-0102, 058-0105, & 058-0106 ONLY GET THE LEFT LANE, LEFT SHOULDER, & LEFT PARAPET SEALED THE RIGHT SIDE OF THESE STRUCTURES WAS SEALED IN 2021

BRIDGE DECK SEALING LIST

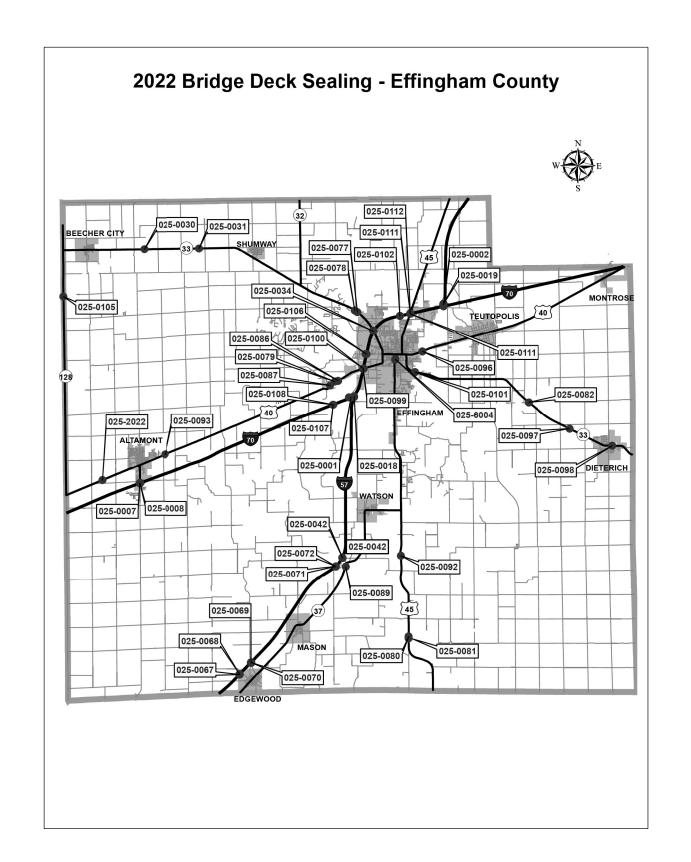
STRUCTURE 025-0034 OMIT LANES WITH POLYMER OVERLAY

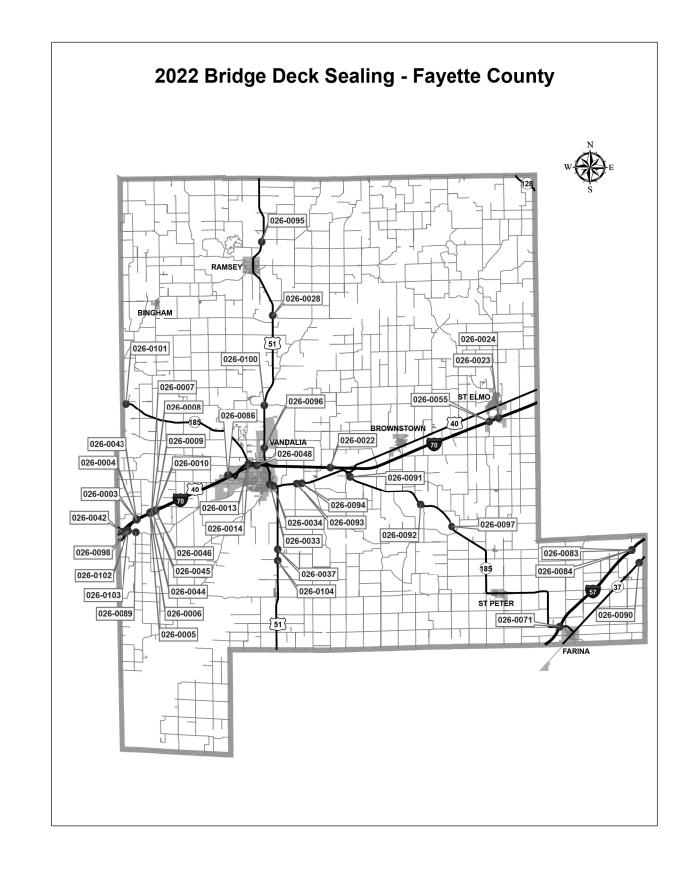
USER NAME = steffenmk	DESIGNED -	REVISED -
	DRAWN -	REVISED -
PLOT SCALE = 100.0000 / in.	CHECKED -	REVISED -
PLOT DATE = 12/1/2021	DATE -	REVISED -

STATE OF ILLINOIS DEPARTMENT OF TRANSPORTATION

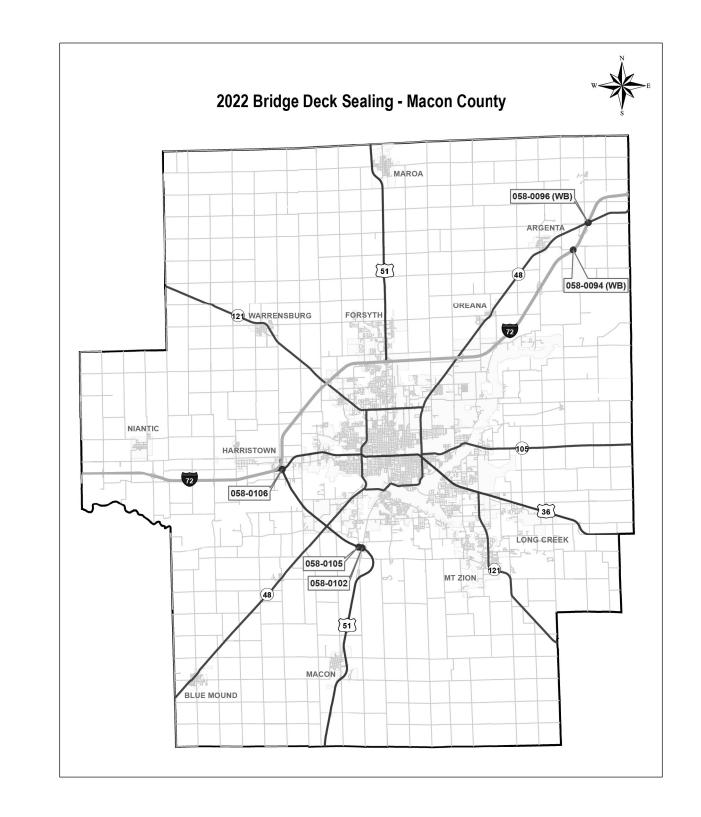
SCALE:

SCHEDULE OF QUANTITIES						F.A. RTE	SI	ECTION		COUNTY	TOTAL SHEETS	SHEET NO.
	& LOCATIONS						D7 BR DECK	SEALING	2022-1	VARIOUS	8	5
		Q L	JUATIO	10						CONTRACT	NO. 74	1A58
	SHEET 2	OF 2	SHEETS	STA.	TO STA.			ILLINOIS	FED. AI	D PROJECT		





STATE OF ILLINOIS
DEPARTMENT OF TRANSPORTATION

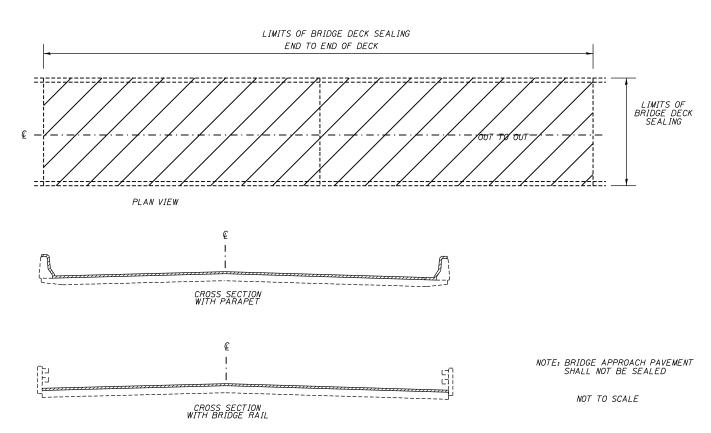


USER NAME = steffenmk	DESIGNED -	REVISED -
	DRAWN -	REVISED -
PLOT SCALE = 2000.0000 / in.	CHECKED -	REVISED -
PLOT DATE = 12/1/2021	DATE -	REVISED -

STATI	E 01	F ILLINOIS
DEPARTMENT	OF	TRANSPORTATION

BRIDGE LOCATION							SECTION	COUNTY	TOTAL SHEETS	SHEET NO.	
			MAPS			VAR.	D7 BR DECK SEALING 2022-	1 VARIOUS	8	7	
IVIAFS							CONTRACT NO. 74A58				
	SHEET 2	OF 2	SHEETS	STA.	TO STA.		ILLINOIS FED.	ID PROJECT			

BRIDGE PLAN SHEET



SCALE:

AREA TO BE SEALED

USER NAME = steffenmk	DESIGNED - DRAWN -	REVISED - REVISED -	STATE OF ILLINOIS
PLOT SCALE = 100.0000 / in.	CHECKED -	REVISED -	DEPARTMENT OF TRANSPORTATION
PLOT DATE = 12/1/2021	DATE -	REVISED -	

							F.A. RTE	SECTION		COUNTY	TOTAL SHEETS	SHEET NO.
BRIDGE PLAN SHEET						VAR.	D7 BR DECK SEALIN	G 2022	2-1 VARIOUS	8	8	
										CONTRACT	NO. 74	1A58
	SHEET 1	OF	1	SHEETS	STA.	TO STA.	ILLINOIS FED. AID PROJECT					