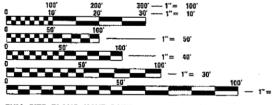
04-27-2018 LETTING ITEM 050

FOR INDEX OF SHEETS, SEE SHEET NO. 2

TRAFFIC DATA 2014 ADT = 750 (ACTUAL) 2017 ADT = 775 (ESTIMATED) 2037 ADT = 960 (ESTIMATED) SU = 3.7% MU = 3.3%

N

DESIGN DESIGNATION NA



FULL SIZE PLANS HAVE BEEN PREPARED USING STANDARD ENGINEERING SCALES. REDUCED SIZED PLANS WILL NOT CONFORM TO STANDARD SCALES. IN MAKING MEASUREMENTS ON REDUCED PLANS, THE ABOVE SCALES MAY BE USED.

J.U.L.I.E. JOINT UTILITY LOCATION INFORMATION FOR EXCAVATION 1-800-892-0123 OR 811

PROJECT ENGINEER: HERVE GELIN (618) 346-3179 PROJECT MANAGER: BILLIE OWEN (618) 346-3209

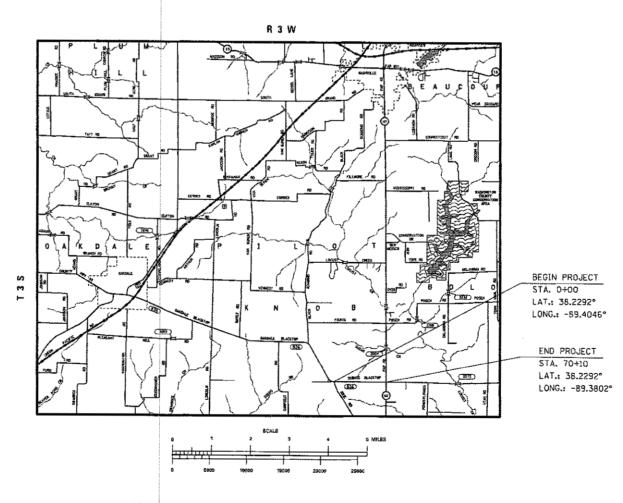
CONTRACT NO. 76L01

STATE OF ILLINOIS DEPARTMENT OF TRANSPORTATION

PROPOSED HIGHWAY PLANS

FAS ROUTE 836 (OAKDALE/DUBOIS ROAD) SECTION 10-3RS-4 MICROSURFACING WASHINGTON COUNTY

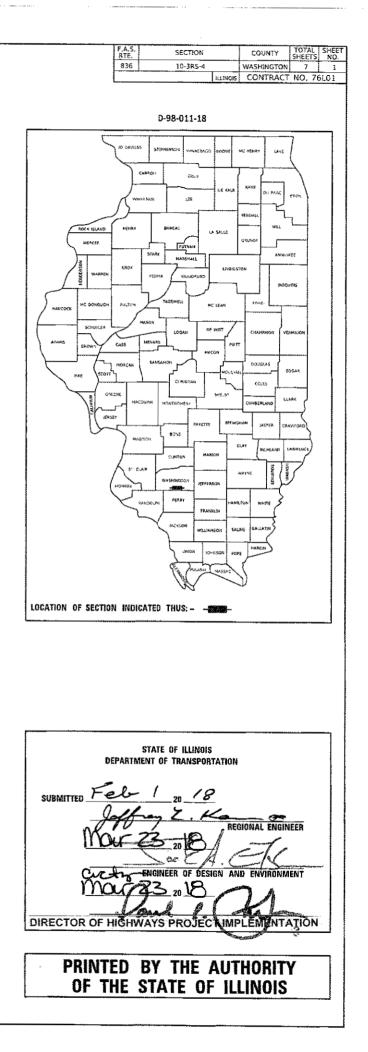
C-98-142-18





0

Ο



GENERAL NOTES

- INDEX OF SHEETS
- 1 COVER SHEET
- 2 INDEX OF SHEETS, HIGHWAY STANDARDS, GENERAL NOTES & COMMITMENTS
- SUMMARY OF QUANTITIES 3
- 4 TYPICAL SECTIONS
- 5 SCHEDULE OF QUANTITIES
- 6 TIE POINTS & LOCATION MAP
- MISCELLANEOUS DETAILS 7

- STANDARDS
- 000001-06 STANDARD SYMBOLS, ABBREVIATIONS AND PATTERNS
- 001006 DECIMAL OF AN INCH AND OF A FOOT
- 701011-04 OFF-ROAD MOVING OPERATIONS, 2L, 2W, DAY ONLY
- LANE CLOSURE, 2L, 2W, DAY ONLY, FOR SPEEDS \geq 45 MPH 701201-04
- LANE CLOSURE, 2L, 2W, SHORT TIME OPERATIONS 701301-04
- 701306-04 LANE CLOSURE, 2L, 2W, SLOW MOVING OPERATIONS DAY ONLY, FOR SPEEDS ≥ 45 MPH
- 701311-03 LANE CLOSURE, 2L, 2W, MOVING OPERATIONS - DAY ONLY
- TRAFFIC CONTROL DEVICES 701901-07
- TYPICAL PAVEMENT MARKINGS 780001-05

1. ILLINOIS STATE LAW REQUIRES A 48-HOUR NOTICE TO BE GIVEN TO ALL UTILITIES WITHIN THE PROJECT AREA BEFORE DIGGING. FIELD MARKING OF FACILITIES MAY BE OBTAINED BY CONTACTING J.U.L.I.E. OR FOR NON-MEMBERS, THE UTILITY COMPANY DIRECTLY. AGENCIES KNOWN TO HAVE FACILITIES WITHIN THE PROJECT AREA ARE AS FOLLOWS:

- * AMEREN ILLINOIS (GAS & ELECTRIC)
- * COUNTRYMARK COOPERATIVE, LLP (PIPELINE)
- EGYPTIAN TELEPHONE COOP. ASSN. (COMMUNICATIONS)
- TRI-COUNTY ELECTRIC COOPERATIVE, INC. (ELECTRIC)
- * WASHINGTON COUNTY WATER CO. (WATER)

MEMBERS OF J.U.L.I.E CALL TOLL FREE (800) 892-0123 OR 811 AND ARE INDICATED BY .. NON-J.U.L.I.E MEMBERS MUST BE NOTIFIED INDIVIDUALLY.

- 2. THE CONTRACTOR AND THE ENGINEER SHALL BE AWARE THAT NO SURVEY WAS PERFORMED FOR THIS PROJECT. THE STATIONING, TOPOGRAPHY, AND QUANTITIES SHOWN IN THE PLANS WERE CREATED USING MICROFILM AND FIELD MEASUREMENTS. ALL SHALL BE ASSUMED TO BE APPROXIMATE. THE CONTRACTOR SHALL VERIFY DIMENSIONS AND CONDITIONS IN THE FIELD PRIOR TO CONSTRUCTION AND ORDERING OF MATERIALS.
- 3. THE RESIDENT ENGINEER SHALL VERIFY THE EXISTENCE OF HIGHWAY LIGHTING AND/OR INTELLIGENT TRANSPORTATION SYSTEMS (I.T.S.) UTILITIES WITHIN THE PROJECT LIMITS. IF HIGHWAY LIGHTING AND/OR I.T.S. EXISTS WITHIN THE PROJECT LIMITS, AND IF THESE ITEMS REQUIRE LOCATING, THE CONTRACTOR SHALL BE DIRECTED TO DO SO ACCORDING TO SECTION 803 OF THE STANDARD SPECIFICATIONS. THIS WORK SHALL BE PAID FOR ACCORDING TO ARTICLE 109.04 OF THE STANDARD SPECIFICATIONS.
- 4. "ROAD CONSTRUCTION AHEAD" SIGNS SHALL BE PLACED AT EACH END OF THE PROJECT PLUS THE INTERSECTING SIDE ROADS, AND WILL BE CONSIDERED INCLUDED IN THE TRAFFIC CONTROL PAY ITEMS. ALL CONSTRUCTION SIGNS SHALL BE 48" X 48" FLUORESCENT ORANGE.
- 5. THE PROPOSED PAVEMENT MARKING SHALL MATCH THE LOCATIONS OF THE EXISTING PAVEMENT MARKING, AS DIRECTED BY THE ENGINEER.
- 6. AN ADDITIONAL 258 TONS OF AGGREGATE HAVE BEEN INCLUDED IN THE PLAN QUANTITY FOR AGGREGATE WEDGE SHOULDER TYPE B TO FILL LOW SHOULDER AREAS WITHIN THE LIMITS OF THE 3' WIDE AGGREGATE WEDGE.

COMMITMENTS

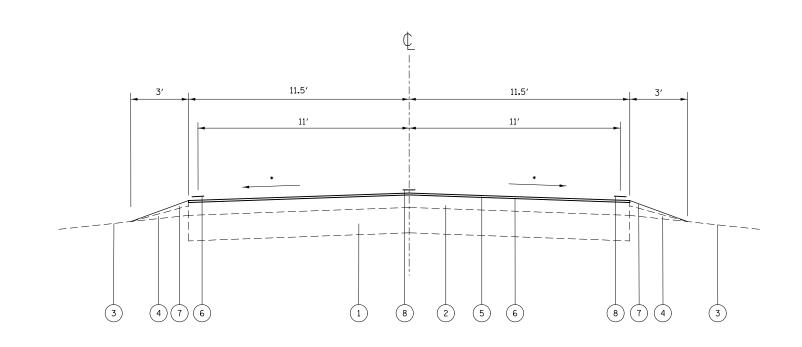
NA

USER NAME = harbaughrd DESIGNED REVISED INDEX OF SHEETS, HIGH STATE OF ILLINOIS DRAWN REVISED GENERAL NOTES, & C PLOT SCALE = 100.0000 ' / in. CHECKED REVISED **DEPARTMENT OF TRANSPORTATION** SCALE: NA SHEET 1 OF 1 SHEETS PLOT DATE = 1/30/2018 REVISED DATE

IWAY STANDARDS,	F.A.S. RTE. SECTION				COUNTY	TOTAL SHEETS	SHEET NO.
COMMITMENTS	836	10-3	RS-4		WASHINGTON	7	2
COMMITMENTS					CONTRACT	NO. 76	5L01
TS STA. TO STA.			FED. A	D PROJECT			

				CONSTR. C
			100% STATE	
CODE NO.	ITEM	UNIT	TOTAL QUANT I TY	ROADWAY 0005 RURAL
40400113	MICRO-SURFACING, SINGLE PASS, TYPE 11, MIXTURE C	SQ YD	18245	18245
40600290	BITUMINOUS MATERIALS (TACK COAT)	POUND	8210	8210
48102100	AGGREGATE WEDGE SHOULDER, -TYPE B	TON	258	258
67100100	MOBILIZATION	L SUM	1	1
70100450	TRAFFIC CONTROL AND PROTECTION, STANDARD 701201	L SUM	1	1
70100460	TRAFFIC CONTROL AND PROTECTION, STANDARD 701306	L SUM	1	1
70300100	SHORT TERM PAVEMENT MARKING	FOOT	1296	1296
70300150	SHORT TERM PAVEMENT MARKING REMOVAL	SQ FT	432	432
70300220	TEMPORARY PAVEMENT MARKING - LINE 4"	FOOT	18654	18654
78000200	THERMOPLASTIC PAVEMENT MARKING - LINE 4"	FOOT	18654	18654
X0327979	PAVEMENT MARKING REMOVAL - GRINDING	SQ FT	6218	6218
X7030005	TEMPORARY PAVEMENT MARKING REMOVAL	SQ FT	6218	6218
Z0070100	SURVEY MONUMENT COVER ASSEMBLY	EACH	1	1

* SPECIALTY ITEM						
 USER NAME = harbaughrd	DESIGNED -	REVISED -			F.A.S. SECTION	COUNTY TOTAL SHEET
	DRAWN -	REVISED -	STATE OF ILLINOIS	SUMMARY OF QUANTITIES	RTE. SECTION	COUNTY TOTAL SHEET SHEETS NO.
PLOT SCALE = 100.0000 ' / in.	CHECKED -	REV(SED -	DEPARTMENT OF TRANSPORTATION		836 10-3RS-4	WASHINGTON 7 3
PLOT DATE = 2/9/2018	DATE -	REVISED -		SCALE: NA SHEET 1 OF 1 SHEETS STA. TO STA.		CONTRACT NO. 76L01



PROPOSED TYPICAL SECTION

STA. 0+00 TO STA. 69+00

* MATCH EXISTING CROSS SLOPES

_	
	MIXTURE USE
Γ	AC/PG
	RAP % (MAX)
	DESIGN AIR VOIDS
	MIX COMPOSITION
	(GRADATION)
	FRICTION AGG
	QUALITY MGMT
	PROGRAM

USER NAME = harbaughrd	DESIGNED -	REVISED -				туріс	AL SECT	IONS		F.A.S. BTE	SECTION	COUNTY	TOTAL	SHEET
	DRAWN -	REVISED -	STATE OF ILLINOIS							836	10-3RS-4	WASHINGTO	JN 7	4
PLOT SCALE = 100.0000 / in.	CHECKED -	REVISED -	DEPARTMENT OF TRANSPORTATION									CONTRA	CT NO. 7	6L01
PLOT DATE = 1/30/2018	DATE -	REVISED -		SCALE: NA	SHEET 1	OF 1	SHEETS	STA.	TO STA.		ILLINOIS	FED. AID PROJECT		

LEGEND

EXISTING CRUSHED STONE, 8"
EXISTING HOT-MIX ASPHALT, ±4"
EXISTING EARTH SHOULDER
EXISTING AGGREGATE SHOULDER, TYPE B
PROPOSED MICRO-SURFACING SINGLE PASS, TYPE II, MIX C
PROPOSED BITUMINOUS MATERIALS (TACK COAT)
PROPOSED AGGREGATE WEDGE SHOULDER, TYPE B
PROPOSED THERMOPLASTIC PAVEMENT MARKING - LINE 4"

	FRICTION AGG TYPE
DS	
N	
	MIXTURE "C"

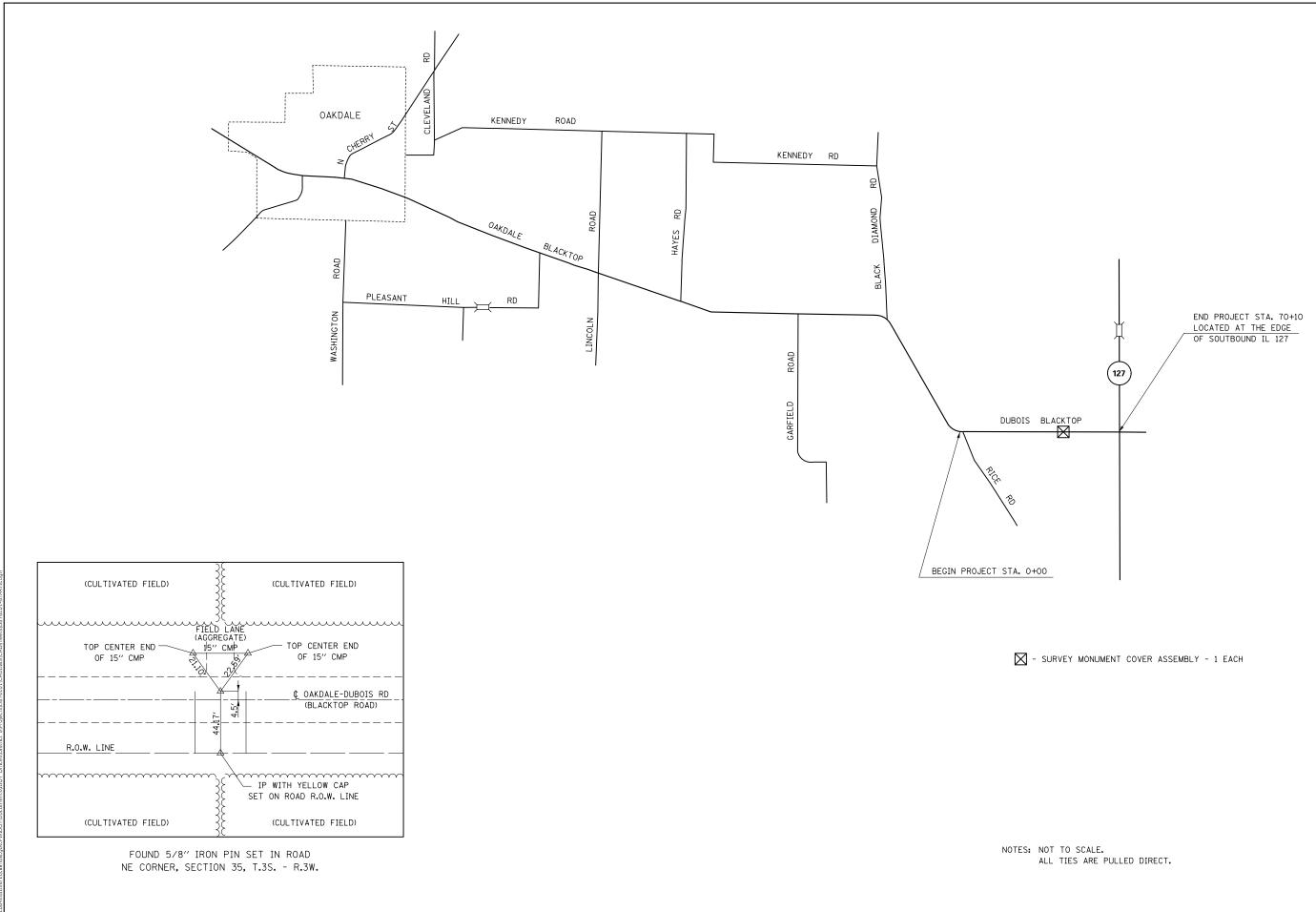
MICRO-SURFACING & SHOULDER SCHEDULE

					BITUMINOUS	MICRO-SURFACING.	AGGREGA	TE WEDGE	
L	OCATIO	ЛС	LENGTH	WIDTH	MATERIALS	SINGLE PASS		R, TYPE B	
					(ТАСК СОАТ)	TYPE II, MIXTURE C	LEFT	RIGHT	COMMENTS
STA.	ТО	STA.	FOOT	FOOT	POUND	SQ YD	TON	TON	
0+00	ТО	0+10	10	23	11.5	25.6	0.2	0.2	
0+10	то	0+83	73	23	83.9	186.6	1.4		
0+83	то	4+42	359	23	412.9	917.5	6.6	6.6	
4+42	то	4+83	41	23	47.1	104.8		0.8	
4+83	ΤO	16+92	1,209	23	1390.4	3,089.7	22.4	22.4	
16+92	ТО	17+35	43	23	49.4	109.9		0.8	
17+35	то	69+00	5,165	23	5939.8	13,199.5	95.7	95.7	
69+00	ΤO	70+10	110	23	126.5	281.2			
69+00	ΤO	70+10			95.7	212.8	2.7		SEE PAGE 7 OF 7 FOR DETAILS
69+00	ΤO	70+10			52.8	117.4		2.5	SEE PAGE 7 OF 7 FOR DETAILS
SI	JBTOT	AL					129	129	
	TOTAL		7,010		8210	18245	2	58	

PAVEMENT MARKING SCHEDULE

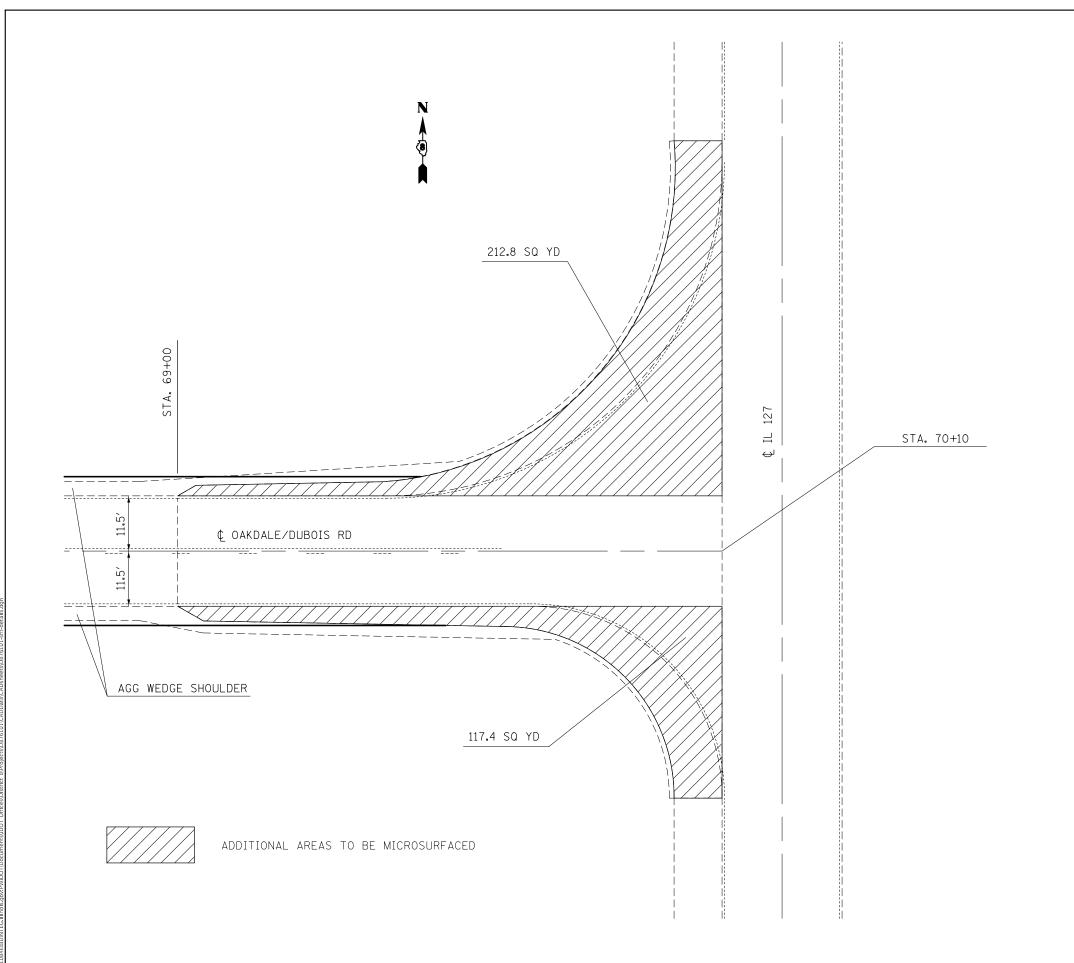
				PAVEMENT	SHORT	SHORT TERM	TEN	IPORARY P	AVEMENT MARK	ING - LINE	4''	TEMPORARY	THERN	IOPLASTIC	PAVEMENT MA	RKING - LI	NE 4''	
	00171			MARKING	TERM	PAVEMENT	CEN	TERLINE -	YELLOW	EDGE	LINE	PAVEMENT	CENTERLINE - YELLOW			EDGE	LINE	
L	OCATIO	N	LENGTH	REMOVAL -	PAVEMENT	MARKING	SOLID	(NPZ)	SKIP-DASH	SOLID	WHITE	MARKING	SOLID	(NPZ)	SKIP-DASH	H SOLID WHITE		COMMENTS
				GRINDING	MARKING	REMOVAL	EB	WB		EB	WB	REMOVAL	EB	WB		EB	WB	_
STA.	ΤO	STA.	FT	SQ FT	FOOT	SQ FT	FOOT	FOOT	FOOT	FOOT	FOOT	SQ FT	FOOT	FOOT	FOOT	FOOT	FOOT	
0+00	ΤO	0+17	17	22.6	8	2.7	17	17		17	17	22.6	17	17		17	17	
0+17	ΤO	0+83	66	66	16	5.3	66	66			66	66	66	66			66	RICE RD
0+83	ΤO	9+88	905	1206.7	168	56	905	905		905	905	1206.7	905	905		905	905	
9+88	TO	53+60	4372	3279	800	266.7			1093	4372	4372	3279			1093	4372	4372	
53+60	TO	59+77	617	669.3	120	40	617		157	617	617	669.3	617		157	617	617	
59+77	ΤO	65+47	570	426.7	104	34.7			140	570	570	426.7			140	570	570	
65+47	ΤO	69+00	353	383	64	21.3		353	90	353	353	383		353	90	353	353	
69+00	ΤO	69+66	66	72.7	16	5.3		66	20	66	66	72.7		66	20	66	66	
69+66	ΤO	70+10	44	92						130.5	145.5	92				130.5	145.5	
S	JB-TOT	AL					1605	1407	1500	7030.5	7111.5		1605	1407	1500	7030.5	7111.5	
	TOTAL		7010	6218	1296	432			18654	1	1	6218		1	18654		1	

USER NAME = harbaughrd	DESIGNED -	REVISED -				SCHEDI	JLE OF	οιιαν	ITITIES		F.A.S. BTE	SECTION	COUNTY	TOTAL	SHEET
	DRAWN -	REVISED -	STATE OF ILLINOIS		•	SUILE		UUAN			836	10-3RS-4	WASHINGTO	N 7	5
PLOT SCALE = 100.0000 ' / in.	CHECKED -	REVISED -	DEPARTMENT OF TRANSPORTATION										CONTRAC	T NO. 7	6L01
PLOT DATE = 1/30/2018	DATE -	REVISED -		SCALE: NA	SHEET 1	OF 3	SHEE	TS ST/	A.	TO STA.		ILLINOIS F	ED. AID PROJECT		



USER NAME = harbaughrd	DESIGNED -	REVISED -			TIE POINTS & LOCATION MAP	F.A.S. BTE	SECTION	COUNTY	TOTAL SHEET
	DRAWN -	REVISED -	STATE OF ILLINOIS			836	10-3RS-4	WASHINGTON	7 6
PLOT SCALE = 100.0000 / in.	CHECKED -	REVISED -	DEPARTMENT OF TRANSPORTATION					CONTRACT	NO. 76L01
PLOT DATE = 1/30/2018	DATE -	REVISED -	S	SCALE: NA	SHEET 1 OF 1 SHEETS STA. TO STA.		ILLINOIS FED. /	AID PROJECT	

Ν



USER NAME = harbaughrd	DESIGNED -	REVISED -			MISCELLANEOUS DETAILS	F.A.S. BTE	SECTION	COUNTY TOTAL SHEET
	DRAWN -	REVISED -	STATE OF ILLINOIS			836	10-3-RS-4	WASHINGTON 7 7
PLOT SCALE = 100.0000 ' / in.	CHECKED -	REVISED -	DEPARTMENT OF TRANSPORTATION					CONTRACT NO. 76L01
PLOT DATE = 1/30/2018	DATE -	REVISED -		SCALE: NA	SHEET 1 OF 1 SHEETS STA. TO STA.		ILLINOIS FED. A	ID PROJECT