06-12-2020 LETTING ITEM 113

FOR INDEX OF SHEETS, SEE SHEET NO. 3

FOR SUMMARY OF QUANTITIES, SEE SHEET NO. 5

FOR STRUCTURAL PAVEMENT DESIGN **INFORMATION, SEE SHEET NO. NA**

TRAFFIC DATA IL 37 JEFFERSON COUNTY

	IL 37 UND	ER I-64	
	MP 13.65	TO 14.3	
	2020	2030	2040
PV =	5,225	5,770	6,380
SU =	305	335	370
MU =	330	365	400
ADT =	5,860	6,470	7,150

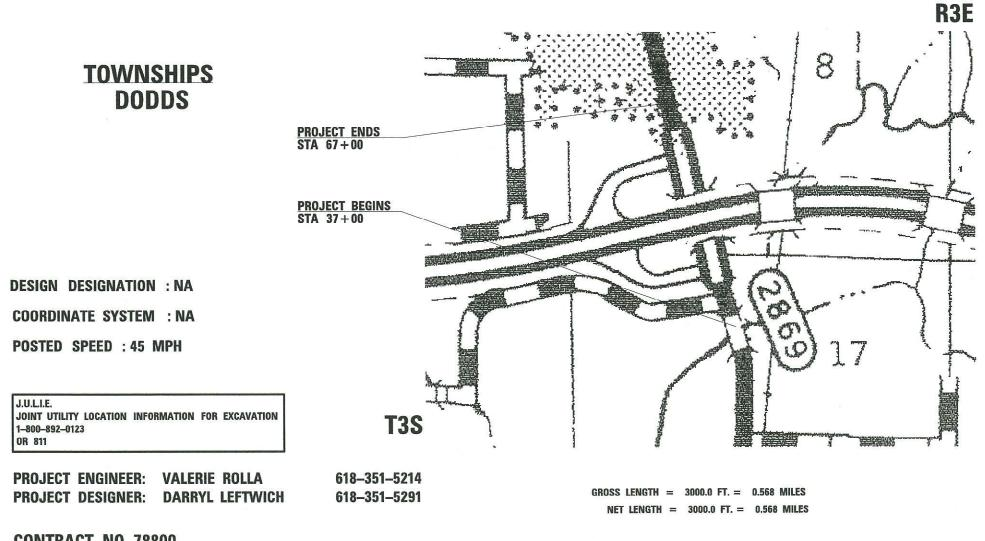
STATE OF ILLINOIS **DEPARTMENT OF TRANSPORTATION**

PROPOSED HIGHWAY PLANS

FAS ROUTE 2826 (IL 37) SECTION D9 PATCH 2020-4

PAVEMENT REPLACEMENT JEFFERSON COUNTY

C-99-073-20



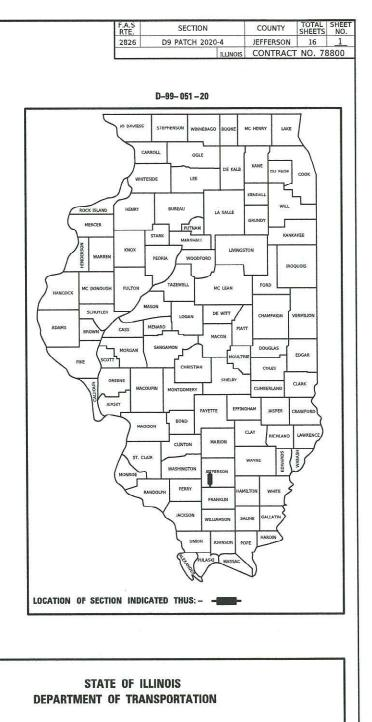
Ο

0

0

0

CONTRACT NO. 78800



SUBMITTED	April 3 2020 Kuth Robertan REGION FIVE ENGINEER
	May 8, 2020 San EA. EK
	May 8, 2020
	PRINTED BY THE AUTHORITY OF THE STATE OF ILLINOIS

	(A)				Examin
ADD arst CADeheatel D0-7	uData(s)CADsheets(D9-1)				Examin
3800. Shaare doo	8800-Sheets.dgn				Examin
					Examin
					Prepar

ared	By:	DISTRICT STUDIES & PLANS ENGINEER
ned	By:	
ned	By:	DISTRICT LAND ACQUISITION ENGINEER
		DISTRICT PROGRAM DEVELOPMENT ENGINEER
ned	By:	DISTRICT OPERATIONS ENGINEER
ned	By:	DISTRICT PROJECT IMPLEMENTATION ENGINEER
ned	By:	DISTRICT PROJECT IMPLEMENTATION ENGINEER
ned	By:	DISTRICT CONSTRUCTION ENGINEER
		DISTRICT MATERIALS ENGINEER
TS STA.	то	F.A. S. RTE. SECTION COUNTY TOTAL SHEETS SHEET NO. 2826 D9 PATCH 2020-4 JEFFERSON 16 2 CONTRACT NO. 78800 STA. ILLINOIS FED. AD PROJECT
and a second		

INDEX OF SHEETS SHEET NO 1 COVER SHEET 2 SIGNATURE SHEET 3 INDEX OF SHEETS, HIGHWAY STANDARDS GENERAL NOTES 4-6 SUMMARY OF QUANTITIES 7 TYPICAL SECTIONS: IL 37 8 SCHEDULE - PAVEMENT OUANTITIES 9 SCHEDULE - PAVEMENT MARKING PLAN VIEW - OVERVIEW 10 PLAN VIEW: TRAFFIC CONTROL - STAGE 1 11-12 13-14 PLAN VIEW: TRAFFIC CONTROL - STAGE 2 15-16 PLAN VIEW: PAVEMENT MARKING LAYOUT

HIGHWAY STANDARDS

000001-07 STANDARD SYMBOLS ABBREVIATIONS & PATTERNS 001001-02 AREAS OF REINF REBARS 001006 DECIMAL OF INCH & FOOT 420001-09 PAVEMENT JOINTS 420101-06 24 FT JOINTED PCC PVMT 483001-05 PCC SHLD 606001-07 CONC CURB TYPE B & COMBO CONC C&G 701101-05 OFF RD OP - MULTI LN - LESS THAN 15FT TO EOP 701106-02 OFF RD OP - MULTI LN - MORE THAN 15FT AWAY 701431-13 LN CLOSURE MULTI LN UNDIVIDED WITH CROSSOVER 45-55 MPH 701901-08 TRAF CNTRL DEVICES 780001-05 TYPICAL PVMT MRKINGS

GENERAL NOTES

THE ALGEBRAIC DIFFERENCE BETWEEN THE PAVEMENT AND SHOULDER SLOPES SHALL NOT EXCEED 8%. THE SHOULDER ON THE OUTSIDE OF SUPERELEVATED CURVES SHALL BE FLATTENED ACCORDINGLY.

THE QUANTITY OF SHORT TERM PAVEMENT MARKING SHOWN IN THE PLANS IS BASED ON ONE APPLICATION.

AT ALL LOCATIONS WHERE THE PROPOSED CONCRETE PAVEMENT JOINS AN EXISTING HOT MIX ASPHALT, CONCRETE PAVEMENT, CONCRETE SHOULDER, CONCRETE CURB & GUTTER OR CONCRETE GUTTER, A FULL DEPTH SAWED JOINT SHALL BE CONSTRUCTED. THE COST OF THIS JOINT WILL BE INCLUDED IN THE COST OF THE TYPE OF PAVEMENT BEING CONSTRUCTED.

THE CONTRACTOR SHALL STAMP STATIONING IN THE PCC SURFACE AT 300 FT INTERVALS ON THE INSIDE EDGE OF THE OUTSIDE SHOULDER AND AS DIRECTED BY THE ENGINEER. THE STATION SYMBOL STAMPS USED SHALL BE FURNISHED BY THE CONTRACTOR. THEY SHALL BE 5 1/2 IN. TALL OF A DESIGN APPROVED BY THE ENGINEER, AND SHALL REMAIN THE PROPERTY OF THE CONTRACTOR.

USER NAME = leftwichdl	DESIGNED -	REVISED -	INDEX OF SHEETS				X OF SHEETS		F.A.S.	SECTION	COUNTY TOTAL SHEET SHEETS NO.
	DRAWN -	REVISED -	STATE OF ILLINOIS	STANDARDS & GENERAL NOTES					2826	D9 PATCH 2020-4	JEFFERSON 16 3
PLOT SCALE = 100.0000 ' / in.	CHECKED -	REVISED -	DEPARTMENT OF TRANSPORTATION						CONTRACT NO. 78800		
PLOT DATE = 4/9/2020	DATE -	REVISED -		SCALE:	SHEET	OF	SHEETS STA.	TO STA.		ILLINOIS FED. AID PROJECT	

REV. - MS

SUMMARY OF QUANTITIES	ROUTE:	IL 37
		IL 37
	FUNDING:	100% STATE
	LOCATION:	RURAL
		ROADWAY
		0004
SUBBASE GRANULAR MATERIAL, TYPE A 12"	SQ YD	4,217
SUBBASE GRANULAR MATERIAL, TYPE C 4"	SQ YD	1,080
		3,117
PORTLAND CEMENT CONCRETE PAVEMENT 9" (JOINTED)	SQ YD	2,934
PROTECTIVE COAT	SQ YD	4,156
PAVEMENT REMOVAL	SQ YD	2,934
COMBINATION CURB AND GUTTER REMOVAL	FOOT	1,100
		·
PAVED SHOULDER REMOVAL	SQ YD	1,223
DOWEL BARS 1"	EACH	146
TIE BARS 3/4"	EACH	110
	PROTECTIVE COAT PAVEMENT REMOVAL COMBINATION CURB AND GUTTER REMOVAL PAVED SHOULDER REMOVAL DOWEL BARS 1"	Image: state in the state in

USER NAME = leftwichdl	DESIGNED -	REVISED -		SUMMARY OF QUANTITIES SHEET 1 OF 3		F.A. <u>S.</u> RTE	SECTION	COUNTY TOTAL SHEET SHEETS NO.	
	DRAWN	REVISED -	STATE OF ILLINOIS			2 <u>826</u>	D9 PATCH 2020-4	JEFFERSON 16 4	
PLOT SCALE = 100.0000 ' / in.	CHECKED -	REVISED -	DEPARTMENT OF TRANSPORTATION					CONTRACT NO. 78800	
PLOT DATE = 4/3/2020	DATE -	REVISED -		SCALE: SHEET	OF SHEETS STA	TO STA		ILLINOIS FED.	AID PROJECT

	SUMMARY OF QUANTITIES - CONT	COUNTY:	Jefferson
	Somman of Qommiles com	ROUTE:	IL 37
		FUNDING:	100% STATE
		LOCATION:	RURAL
CODE	ITEM DESCRIPTION		ROADWAY
NUMBER			0004
48300400	PORTLAND CEMENT CONCRETE SHOULDERS 9"	SQ YD	1,223
60605000	COMBINATION CONCRETE CURB AND GUTTER, TYPE B-6.24	FOOT	1,100
67100100	MOBILIZATION	L SUM	1
70100400	TRAFFIC CONTROL AND PROTECTION, STANDARD 701431	EACH	1
70107025	CHANGEABLE MESSAGE SIGN	CAL DA	56
70300100	SHORT TERM PAVEMENT MARKING	FOOT	798
70300150	SHORT TERM PAVEMENT MARKING REMOVAL	SQ FT	266
70300210	TEMPORARY PAVEMENT MARKING LETTERS AND SYMBOLS	SQ FT	36
70300220	TEMPORARY PAVEMENT MARKING - LINE 4"	FOOT	13,128
70300260	TEMPORARY PAVEMENT MARKING - LINE 12"	FOOT	98

USER NAME = leftwichdl	DESIGNED	REVISED -			511	IMMARY	OF OIL	Δ1
	DRAWN	REVISED -	STATE OF ILLINOIS					
PLOT SCALE = 100.0000 ' / in.	CHECKED	REVISED -	DEPARTMENT OF TRANSPORTATION			SHEE	ET 2 OF	
PLOT DATE = 4/3/2020	DATE	REVISED -		SCALE:	SHEET	OF	SHEETS	4

UANTITIES F 3			SEC	FION		COUNTY	TOTAL SHEETS	SHEET NO.
			D9 PATC	<u>H 2020-</u> 4	1	JEFFERSON	16	5
						CONTRACT	NO. <u>7</u> 8	3 <u>80</u> 0
S	STA TO STA			ILLINOIS	FED. AI	D PROJECT		

USER NAME = leftwichdl	DESIGNED	REVISED		SUMMARY OF QUANTITIES		SECTION	COUNTY TOTAL SHEET SHEETS NO.
	DRAWN	REVISED -	STATE OF ILLINOIS		2826	D9 PATCH 2020-4	JEFFERSON 16 6
PLOT SCALE = 100.0000 ' / in.	CHECKED	REVISED -	DEPARTMENT OF TRANSPORTATION	SHEET 3 OF 3			CONTRACT NO. 78800
PLOT DATE = 4/3/2020	DATE	REVISED -		SCALE: SHEET OF SHEETS STA.		ILLINOIS FED.	AID PROJECT

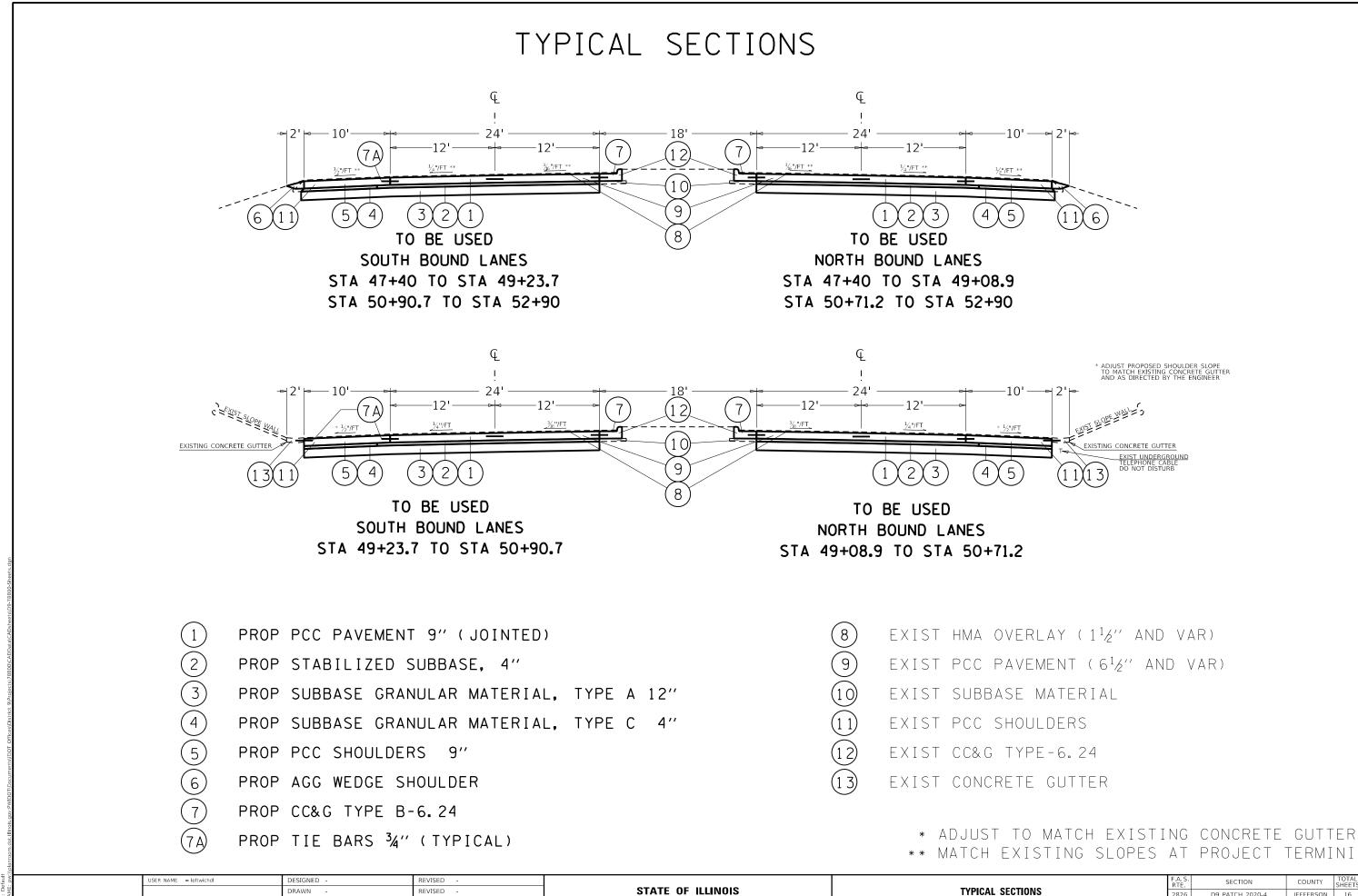
SUMMARY OF QUANTITIES - CONT

COUNTY: ROUTE: FUNDING: LOCATION:

			200,000
	CODE NUMBER	ITEM DESCRIPTION	UNIT
*	78009000	MODIFIED URETHANE PAVEMENT MARKING - LETTERS AND SYMBOLS	SQ FT
*	78009004	MODIFIED URETHANE PAVEMENT MARKING - LINE 4"	FOOT
*	78009012	MODIFIED URETHANE PAVEMENT MARKING - LINE 12"	FOOT
	X7030005	TEMPORARY PAVEMENT MARKING REMOVAL	SQ FT

* SPECIALTY ITEM

Jefferson
IL 37
100% STATE
RURAL
ROADWAY
0004
36
13,128
98
4,517



DEPARTMENT OF TRANSPORTATION

SCALE

SHEET

OF SHEET

LOT SCALE = 100.0000 ' / in.

OT DATE = 4/9/2020

CHECKED -

DATE

REVISED

REVISED

			F.A.S. RTE	SECTION	COUNTY	TOTAL SHEETS	SHEET NO.		
CTIONS		2826	D9 PATCH 2020-4	JEFFERSON	16	7			
				CONTRACT NO					
TS	STA.	TO STA.		ILLINOIS FED. AI	D PROJECT				

PAVEMENT SCHEDULE

IL 37 Under FAI 64 JEFFERSON CO	SECTION LENGTH	PAVEMENT REMOVAL	PAVED SHOULDER REMOVAL	CC&G REMOVAL	SUB GRAN MAT	STAB SUB	SUB GRAN MAT	PCC PVMT	PCC SHLD	CC&G TYPE B	DOWEL BARS	TIE BARS	PROTECT COAT
					A-12"	4"	C-4"	9"	9"	6.24	1"	3/4"	
LOCATION	FEET	SQ YD	SQ YD	FOOT	SQ YD	SQ YD	SQ YD	SQ YD	SQ YD	FOOT	EACH	EACH	SQ YD
Project Begins STA 47+40.0	0.00										72		
STA 47+40.0 TO STA 49+15.0	175.00	933	389	350	1342	992	344	933	389	350			1322
STA 49+15.0 TO STA 50+00.0	85.00	453	189	170	652	482	167	453	189	170		57	642
STA 50+00.0 TO STA 50+80.0	80.00	427	178	160	613	453	157	427	178	160		53	604
STA 50+80.0 TO STA 52+90.0	210.00	1120	467	420	1610	1190	412	1120	467	420			1587
Project Ends STA 52+90.0	0.00										74		
		2934	1223	1100	4217	3117	1080	2934	1223	1100	146	110	4156

USER NAME = leftwichdl	DESIGNED -	REVISED -							F.A.S. RTE	SECTION	COUNTY	TOTAL SHEETS	SHEET NO.
	DRAWN -	REVISED -	STATE OF ILLINOIS	PAVING SCHEDULE				2826	D9 PATCH 2020-4	JEFFERSON	16	8	
PLOT SCALE = 100.0000 ' / in.	CHECKED -	REVISED -	DEPARTMENT OF TRANSPORTATION	F							CONTRAC	T NO. 78	300
PLOT DATE = 4/22/2020	DATE -	REVISED -		SCALE:	SHEET	OF	SHEETS STA.	TO STA.		ILLINOIS FEE	AID PROJECT		

PAVEMENT MARKING SCHEDULE

	<u>. </u>	MC) DIFIED	URETHAI	NE PAVE	MENT MA	RKING	ТЕМ	Ρ ΡΔΙΝΤ ΡΔ\	EMENT MAR	KING	CHODI					
				NES		1		TEMP PAINT PAVEMENT MARKING					SHORT TERM PAVEMENT MARKING				
IL 37 Under FAI 64	SECTION			IN		12 IN	LETTERS	I IN	IES								
JEFFERSON CO	LENGTH	WH	ITE	YEL	LOW	YELLOW				LETTERS &	REMOVAL						
		DASH	SOLID	DASH	SOLID	SOLID	SYMBOLS	4 IN	12 IN	SYMBOLS		WHITE	YELLOW	REMOVAL			
LOCATION	FEET	FOOT	FOOT	FOOT	FOOT	FOOT	SQ FT	FOOT	FOOT	SQ FT	SQ FT	FOOT	FOOT	SQ FT			
Marking Begins STA 37+00.0																	
STA 37+00.0 TO STA 39+00.0	200.00		330		400			730			244	16	18	11			
STA 39+00.0 TO STA 39+84.0	84.00		112		336	8.8		448	8.8		159	7	15	7			
STA 39+84.0 TO STA 40+80.0	96.00	24	192		384	36.7		600	36.7		237	16	17	11			
STA 40+80.0 TO STA 41+84.0	104.00	26	208		312	22.1		546	22.1		205	18		6			
STA 41+84.0 TO STA 42+25.0	41.00	21	82		123			226			76	11		4			
STA 42+25.0 TO STA 44+18.0	193.00	97	242		386			725			242	51		17			
STA 44+18.0 TO STA 44+82.0	64.00	32	64					96			32	17		6			
STA 44+82.0 TO STA 54+18.0	936.00	468	1789		1872			4129			1377	245		82			
STA 54+18.0 TO STA 57+10.0	292.00	146	736		584		36.4	1466		36.4	526	103		34			
STA 57+10.0 TO STA 57+88.0	78.00	39	78					117			39	20		7			
STA 57+88.0 TO STA 61+50.0	362.00	181	628		724			1533			511	95		32			
STA 61+50.0 TO STA 62+30.0	80.00	20	160		160			340			114	14		5			
STA 62+30.0 TO STA 63+60.0	130.00	33	260		520	30.0		813	30.0		301	22	24	15			
STA 63+60.0 TO STA 67+00.0	340.00		680		680			1360			454	27	62	30			
Marking Ends STA 67+00.0																	
		1086	5561	0	6481	98	36.4	13128	98	36.4	4517	661	136	266			
				128				10120				7	200				

USER NAME = leftwichdl	DESIGNED -	REVISED -						F AS RTE	SECTION	COUNTY	TOTAL SHEET SHEETS NO.	
	DRAWN -	REVISED -	STATE OF ILLINOIS	PAVEMENT MARKING SCHEDULE					2826	D9 PATCH 2020-4	JEFFERSON	16 9
PLOT SCALE = 100.0000 ' / in.	CHECKED -	REVISED -	DEPARTMENT OF TRANSPORTATION								CONTRAC	CT NO.78800
PLOT DATE = 4/9/2020	DATE -	REVISED -		SCALE:	SHEET	OF	SHEETS STA.	TO STA.		ILLINOIS FED. AID PROJECT		

