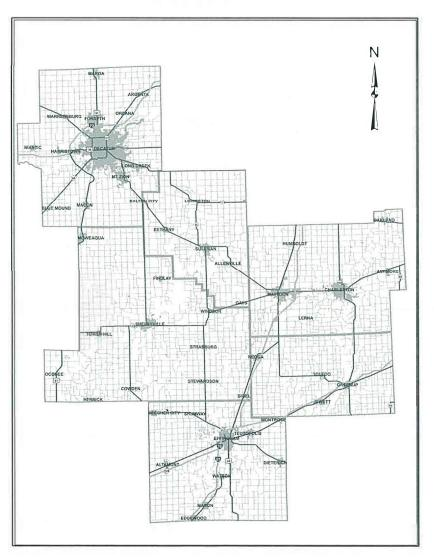
STATE OF ILLINOIS DEPARTMENT OF TRANSPORTATION


FOR INDEX OF SHEETS, SEE SHEET NO. 2

PROPOSED HIGHWAY PLANS

VARIOUS ROUTES SECTION D-7 REFLECTOR REPL 20-28 **PROJECT REPAIR OR REPLACE RAISED PAVEMENT MARKERS VARIOUS COUNTIES**

M-60-025-20





FULL SIZE PLANS HAVE BEEN PREPARED USING STANDARD ENGINEERING SCALES. REDUCED SIZED PLANS WILL NOT CONFORM TO STANDARD SCALES. IN MAKING MEASUREMENTS ON REDUCED PLANS, THE ABOVE SCALES MAY BE USED.

J.U.L.I.E. JOINT UTILITY LOCATION INFORMATION FOR EXCAVATORS 1-800-892-0123 OR 811

PROJECT ENGINEER: DEWAYNE SEACHRIST PROJECT MANAGER: ROBERT GREUEL MARIA BLOEMER

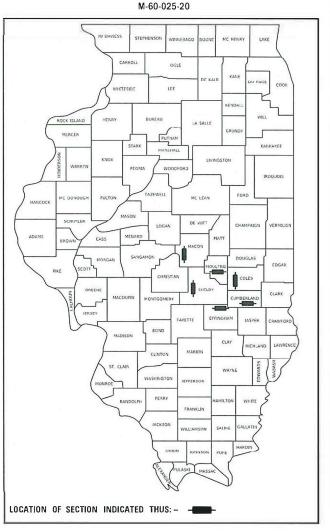
CONTRACT NO. 46540

 \bigcirc


 \bigcirc

 \bigcirc

F.A.P/S RTE.	SECTION	COUNTY	TOTAL SHEETS	SHEET NO.
VAR	D-7 REFLECTOR REPL 20-28	VARIOUS	24	1
	ILLINOIS	CONTRACT	NO. 46	5540







REV. - MS

GENERAL NOTES

THE PROPOSED PROJECT IS LOCATED THROUGHOUT DISTRICT 7 IN THE FOLLOWING COUNTIES: MACON. MOULTRIE, SHELBY, COLES, EFFINGHAM, AND CUMBERLAND. ANY WORK COMPLETED IN THE 2020 CONSTRUCTION SEASON IS TO BE INSPECTED AFTER THE WINTER PERFORMANCE PERIOD FOR THAT CONSTRUCTION SEASON. ANY WORK COMPLETED IN THE 2021 CONSTRUCTION SEASON IS TO BE INSPECTED AFTER THE WINTER PERFORMANCE PERIOD FOR THAT CONSTRUCTION SEASON.

THE WORK INCLUDED IN THE SECTION D-7 REFLECTOR RELACEMENT 20-228 CONSISTS OF REMOVING REFLECTORS. PLACING NEW REFLECTORS, REMOVING DAMAGED RAISED REFLECTIVE PAVEMENT MARKER CASTINGS AND PLACING NEW RAISED PAVEMENT MARKER CASTINGS, AND REMOVING DAMAGED RAISED REFLECTIVE PAVEMENT MARKER CASTINGS FROM A PORTION OF A ROUTE WITHOUT REPLACING THE DAMAGED RAISED REFLECTIVE PAVEMENT MARKER CASTING WITH A NEW RAISED REFLECTIVE PAVEMENT MARKER CASTING. WHEN A VOID IS DISCOVERED, WITHIN A ROUTE LOCATION COVERED UNDER THIS CONTRACT CAUSED BY A MISSING RAISED REFLECTIVE PAVEMENT MARKER CASTING, THE HOLE SHALL BE REPAIRED (FILLED WITH ASPHALT OR EPOXY ACCORDINGLY) BY THE CONTRACTOR. THE REPAIR SHALL BE INCLUDED AS PART OF THE CONTRACT ITEM FOR RAISED REFLECTIVE PAVEMENT MARKER REMOVAL.

IF HOT-MIX ASPHALT FROM ARTICLE 405.05 OF THE STANDARD SPECIFICATIONS IS NOT AVAILABLE. THE CONTRACTOR SHALL BE ALLOWED TO USE BITUMINOUS PREMIX FOR MAINTENANCE USE (PROPRIETARY MIX) TYPE MI20-16 FOR THE WORK.

THE REMOVAL AND REPLACEMENT OF THE DAMAGED CASTINGS SHALL BE COMPLETED AT THE SAME TIME AS THE REFLECTORS ARE BEING REPLACED ON THE ROUTE.

A ROUTE SHALL BE FULLY COMPLETED OF ALL PAY ITEMS BEFORE MOVING ON TO ANOTHER ROUTE. THE PERCENTAGE LISTED IN THE PLANS FOR REMOVAL AND REPLACEMENT OF CASTINGS SHALL BE COMPLETED WITHIN 10 PERCENT OVER AND UNDER THE TOTAL STATED IN THE "PROPOSED NOTES" FOR EACH LOCATION BREAKOUT WITH DISCRETION OF THE ENGINEER.

RAISED REFLECTIVE PAVEMENT MARKERS ON BRIDGE STRUCTURES WILL NOT BE TOUCHED. OMIT THESE IN THE FIELD AS NOT TO TOUCH BRIDGES TO AVOID POTENTIAL HARM TO THE STRUCTURES. CALCULATED QUANTITIES FOR RAISED REFLECTIVE PAVEMENT MARKERS REFLECT OMITTING ALL BRIDGE STRUCTURES.

TO ENSURE PROPER INSTALLATION OF THE REPLACEMENT RAISED PAVEMENT MARKER, THE MARKER SHALL BE LOCATED BEFORE OR AFTER THE DAMAGED CASTING LOCATION AND ON THE PROPER ALIGNMENT, OR AS DIRECTED BY THE ENGINEER, THIS WORK ALSO INCLUDES AN INTERSTATE INTERCHANGE WRONG WAY DRIVING SAFETY FEATURE FOR REPLACING EXISTING WHITE AND YELLOW REFLECTORS WITH REFLECTORS THAT ARE RED ON ONE FACE AND WHITE OR YELLOW ON THE OPPOSING FACE. THE RED FACE SHALL BE PLACED IN THE WRONG WAY DIRECTION OF TRAVEL ON THE INTERSTATE EXIT RAMPS.

THE CONTRACTOR IS NOTIFIED THAT THERE MAY BE NEARBY CONTRACTS, COOPERATION BETWEEN CONTRACTS SHALL BE ABIDED AS PER ARTICLE 105.08.

BEFORE LOCATION 10 (US 45) CAN BE WORKED ON AND COMPLETED. CONTRACT 74967 NEEDS TO BE COORDINATED SO AS TO ALLOW CONTRACT 74967 BE COMPLETED IN THE LOCATION SPECIFIED (FROM MP 3. 30 TO 7. 80 - CRACK FILLING/ROUTE AND SEAL) CONTRACT 74967 IS FROM 0.2 MILES SOUTH OF 121 TO 11TH ST IN NEOGA.

DUE TO THE PHYSICAL PAVEMENT CONDITION OF PORTIONS OF VARIOUS HIGHWAY\$ THROUGHOUT DISTRICT 7, A PORTION OF THE CONTRACT WORK INCLUDES COMPLETELY REMOVING THE EXISTING RAISED REFLECTIVE PAVEMENT MARKER CASTINGS WITHOUT REPLACING THE EXISTING CASTINGS WITH NEW RAISED REFLECTIVE PAVMENET MARKER CASTING. THESE LOCATIONS ARE LISTED BELOW. LOCATION #3 (IL 32 IN EFFINGHAM AND MOULTRIE COUNTIES) LOCATION #4 (IL 48 IN MACON COUNTY) A PORTION OF THIS LOCATION IS COMPLETE CASTING REMOVAL WITHOUT CASTING REPLACEMENT. LOCATION #9 (IL 121 IN COLES, CUMBERLAND, MOULTRIE, AND MACON COUNTIES) LOCATION #10 (US 45 IN COLES COUNTY) A PORTION OF THIS LOCATION IS COMPLETE CASTING REMOVAL WITHOUT CASTING REPLACEMENT. LOCATION #11 (U.S. 51 IN MACON COUNTY) A PORTION OF THIS LOCATION IS COMPLETE CASTING REMOVAL WITHOUT CASTING REPLACEMENT. HOWEVER, MOST OF THIS LOCATION IS COMPLETE CASTING REMOVAL WITHOUT CASTING REPLACEMENT. LOCATION #13 (FAS 8642 IN MOULTRIE COUNTY) THIS LOCATION IS COMPLETE CASTING REMOVAL WITHOUT CASTING REPLACEMENT. LOCATION #14 (I-72 IN MACON COUNTY)

A PORTION OF THIS LOCATION IS COMPLETE CASTING REMOVAL WITHOUT CASTING REPLACEMENT. A PORTION OF THIS LOCATION IS COMPLETE CASTING REMOVAL WITHOUT CASTING REPLACEMENT. LOCATION #5 (IL 128 IN SHELBY AND MOULTRIE COUNTIES) A PORTION OF THIS LOCATION IS COMPLETE CASTING REMOVAL WITHOUT CASTING REPLACEMENT.

A PORTION OF THIS LOCATION IS COMPLETE CASTING REMOVAL WITHOUT CASTING REPLACEMENT.

INDEX_OF SHEETS

		SHEET NO.	ITEM
		1	COVER SHEET
WORK DURING PEAK HOURS:		2	INDEX OF SHE
		3	SUMMARY OF C
	TRAFFIC DURING PEAK HOURS IN EACH DIRECTION. THE	4-5	LOCATION MAP
	NY TYPE OF OPERATION IN THE OPEN LANES OR ANY TYPE	6-18	SCHEDULE OF
OF OPERATION THAT WOULD IMPEDE THE FLOW OF	TRAFFIC DURING PEAK HOURS.		REPLACEMENT
PEAK HOURS ARE DEFINED AS FOLLOWS:		19	FINAL QUANTI
US 51: MOUND ROAD TO WEAVER ROAD:	10:00 A. M. TO 7:00 P. M.	20-24	DETAIL DRAW
IL 48: US 36 TO GARFIELD AVENUE:	7:00 A.M. TO 8:00 A.M.		
	3:00 P. M. TO 5:00 P. M.		STANDARDS ARE A PA
			SHEET OF THE PLANS
US 36: 22ND STREET TO 34TH STREET:	7:00 A.M. TO 8:00 A.M.	LAST NUMBERED	SHEET OF THE FEANS
	3:00 P.M. TO 6:00 P.M.	701301-04 44	E CLOSURE, 2L. 2W.
			E CLOSURE, 2L. 2W.
PENALTY DURING PEAK HOURS: IF THE CONTRACTO	R FAILS TO HAVE ALL LANES OF TRAFFIC OPEN DURING THE		E CLOSURE, 2L, 2W,
PEAK HOUR FOR TRAFFIC OR CONDUCTS OPERATION	S THAT WILL IMPEDE THE FLOW OF TRAFFIC DURING PEAK		E CLOSURE, ZL, ZW,
HOURS, A MONETARY PENALTY SHALL BE ASSESSED	TO THE CONTRACTOR. THE PENALTY SHALL BE \$5,000,00	101420-05 LAN	E CLOSDRE, MULTILA

NEIARY PENALIY S HALL BE ASSESSED TO THE CONTRACTOR. THE PENALTY SHALL BE \$5,000.00 FOR EACH 15-MINUTE PERIOD OR PORTION THEREOF DURING THE PEAK HOURS.

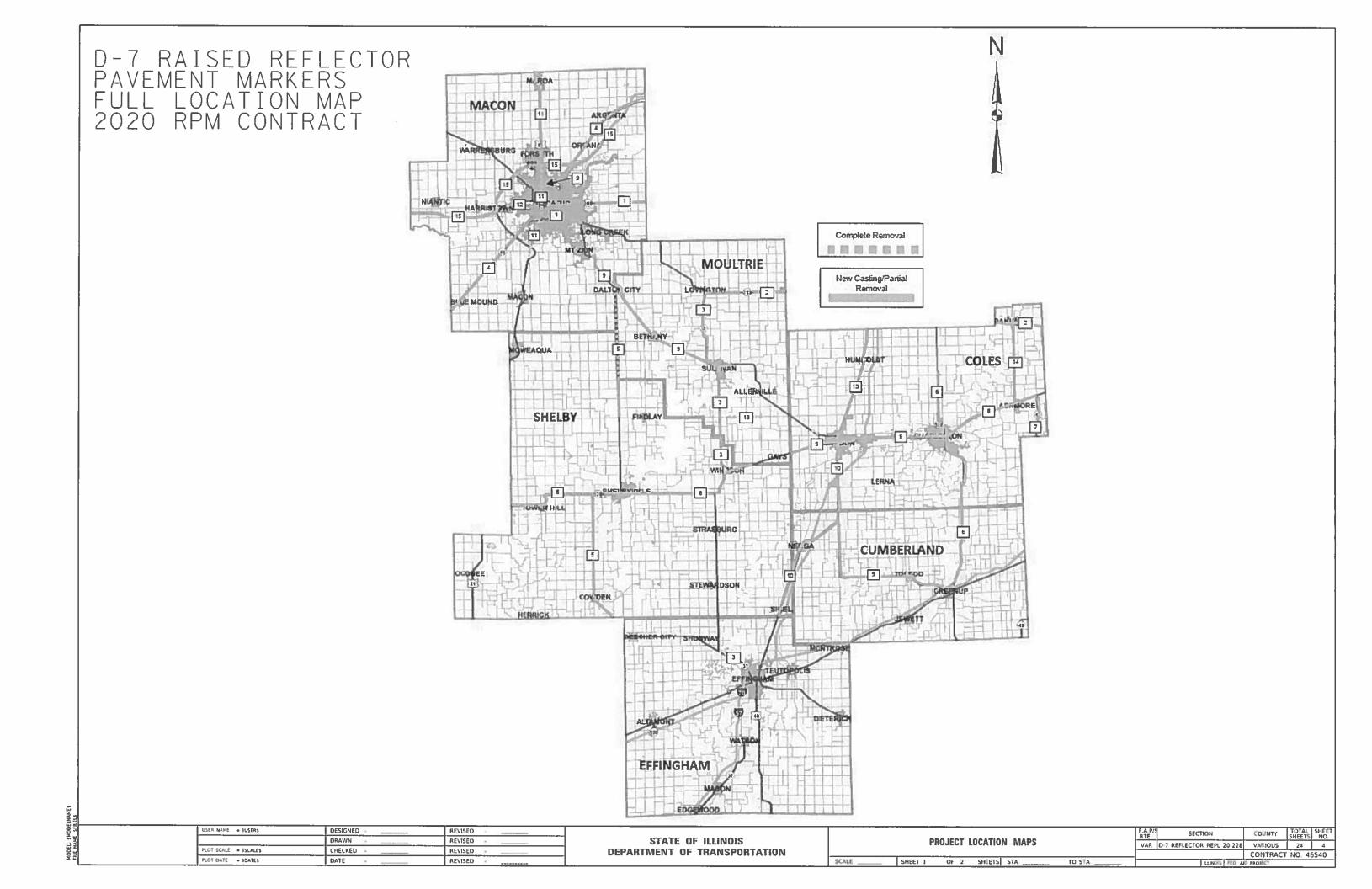
SHEETS & GENERAL NOTES QUANTITIES APS OF QUANTITIES - RPM MAIN ROUTE NT SUMMARY (BY ROUTE) NTITIES AWINGS PART OF THESE PLANS AND ARE INCLUDED FOLLOWING THE ANS. 2W, SHORT TIME OPERATIONS 2W, SLOW MOVING OPERATIONS DAY ONLY, FOR SPEEDS >= 45 MPH 2W, MOVING OPERATIONS - DAY ONLY ILANE, INTERMITTENT OR MOVING OPERATIONS, FOR SPEEDS >= 45 MPH 701427-05 LANE CLOSURE, MULTILANE, INTERMITTENT OR MOVING OPERATIONS. FOR SPEEDS (= 40 MPH 701901-08 TRAFFIC CONTROL DEVICES 780001-05 TYPICAL PAVEMENT MARKINGS 781001-04 TYPICAL APPLICATIONS RAISED REFLECTIVE PAVEMENT MARKERS

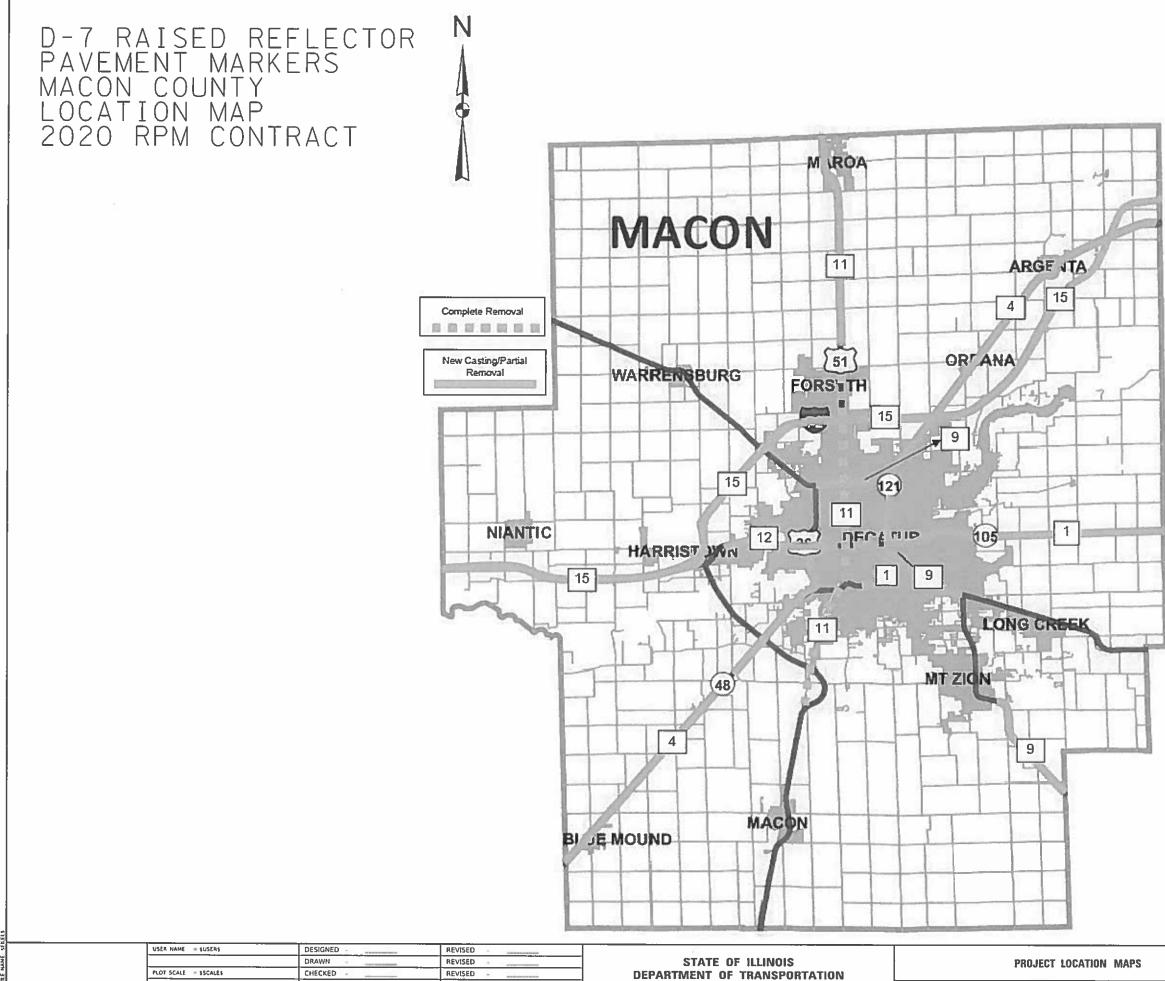
 USER NAME - SUSERS	DESIGNED	REVISED -			F. APIS SECTION COUNTY TOTAL SHEET
	DRAWN	REVISED -	STATE OF ILLINOIS	INDEX OF SHEETS & GENERAL NOTES	VAR D-7 REFLECTOR REPL 20-228 VARIOUS 24 2
PLOT SCALE = \$3CALE\$	CHECKED	REVISED -	DEPARTMENT OF TRANSPORTATION		CONTRACT NO 46540
 PLOT DATE = SDATES	BATE	REVISED .		SCALE SHEET J OF 1 SHEETS STA TO STA	TELINOIS FED AID PROJECT

REV. - MS

		-		E CON	STRUCTION TYPE	CODE] [0.01		E 0005
	SUMMARY OF QUANTITIES						11	SUMMARY	OF	QUANTITIES			LONS	STRUCTION TYP	
ODE NO	ITEM	UNIT	TOTAL OUANTITIES	0021			CODE NO		ITEM		UNIT	TOTAL QUANTITIES	0021		
8100100	RAISED REFLECTIVE PAVEMENT MARKER	EACH	13931	13931											
										- 	·				ļ
8100300	REPLACEMENT REFLECTOR	EACH	18854	18854											<u> </u>
8300200	RAISED REFLECTIVE PAVEMENT MARKER REMOVAL	EACH	22601	22601									<u>.</u>		
							-								
				· · · · · · · · · · · · · · · · · · ·											
	····														
	· · · · · · · · · · · · · · · · · · ·														
	<u> </u>		·							<u></u>				. <u> </u>	
								·····			<u></u>				
												·			
				·											
				·											
				· ·											-
															1
	······														
				<u></u>											

USER	R NAME = SUSERS	DESIGNED -	REVISED -					F.A.P/9	SECTION	COUNTY	TOTAL SHEET
		DRAWN	REVISED -	STATE OF ILLINOIS		SUMMARY OF QUANTITIES		RTE.		VARIOUS	SHEETS NO.
PLOT	F SCALE # \$SCALE\$	CHECKED	REVISED -	DEPARTMENT OF TRANSPORTATION				VAR. I	D-7 REFLECTOR FEFL 20-28	CONTRACT	Z4 3
PLOT	T DATE = SDATES	DATE -	REVISED -		SCALE	SHEET 1 OF 1 SHEETS STA.	TO STA.	[ILLINOIS FED A	D PROJECT	1 NU- 40340





PLOT DATE - SDATES

DATE

REVISED

		F.A P/S RTE	SEC	TION		COUNTY	TOTAL SHEETS	SHEET NO.
I MAPS		VAR	D-7 REFLECTO	R REPL	20-22B	VARIOUS	24	5
						CONTRACT	NO. 4	5540
STA	TO STA.			ILLINOIS	FED. A	D PROIECT		

SCALE

SHEET 2 OF 2 SHEETS

LOC #	ROUTE	COUNTY	LOCATION	MI	.EPOS	T	SPACING		ECTOR UANTITY	NOTES	PROPOSED NOTES		(REMOVE EPLACE)	100% REMOVAL ONLY
				FROM		то]	WHITE	YELLOW			WHITE	YELLOW	FULL REMOVAL
	IL 105	MACON	IL 48 TO U.S. 51	0.00	то	0.95		166	101	NEW CONSTRUCTION 2011	25% REMOVE AND REPLACE	56	34	
	IL 105	MACON	U.S. 51 TO MARTIN LUTHER KING JR. DRIVE LT TURN LANE	0.95	то	1.45		22	0		10% REMOVE AND REPLACE	3	0	******
	IL 105	MACON	MARTIN LUTHER KING JR. DRIVE TO JASPER ST.	1.45	то	2.03		86	102	40' ON CURVES / 80' ON TANGENTS	10% REMOVE AND REPLACE	10	12	***************************************
	IL 105	MACON	JASPER ST. TO LOST BRIDGE / 16TH ST.	2.03	то	2.27		32	14		10% REMOVE AND REPLACE	4	2	
	IL 105	MACON	LOST BRIDGE / 16TH ST. TO ST. MARY'S ENTRANCE	2.27	то	2.69		52	57	CENTER MEDIAN ENDS	10% REMOVE AND REPLACE	6	7	
	IL 105	MACON	ST. MARY'S ENTRANCE TO CANTRELL ST.	2.69	то	3.14		59	72		10% REMOVE AND REPLACE	7	8	
	IL 105	MACON	CANTRELL ST. TO U.S. 36 / IL 121	3.14	то	3.88		62	144	INCLUDES TURN LANES	10% REMOVE AND REPLACE	7	16	*****************
	IL 105	MACON	U.S. 36 / IL 121 TO 24TH STREET	3.68	то	4.26		9	10		75% REMOVE AND REPLACE	29	30	
	IL 105	MACON	24TH STREET TO BRUSH COLLEGE	4.26	то	5.58		48	14	CONCRETE MEDIAN WILLIAMS ST TO BRUSH COLLEGE	75% REMOVE AND REPLACE	147	42	
	IL 105	MACON	BRUSH COLLEGE TO SHOREWOOD DR.	5.58	то	6.70		40	21	SINGLE WHITE	75% REMOVE AND REPLACE	123	64	
	IL 105	MACON	SHOREWOOD DR. TO BENDER RD.	6.70	то	7.43		33	5	SINGLE WHITE	75% REMOVE AND REPLACE	99	17	
	IL 105	MACON	BENDER RD. TO PIATT CO. LINE	7.43	то	13.89	80'	10	104	SINGLE YELLOW	75% REMOVE AND REPLACE	33	312	
				F	OUT	E TO	TALS:	619	644		ROUTE TOTALS:	524	544	0
			ROUTE REFLECTOR TOTALS	(WHIT	E AN	DYE	ELLOW):	: 1,:	263	ROUTE TOTAL	S (WHITE AND YELLOW):	1	68	0

LOC #	ROUTE	COUNTY	LOCATION	м	ILEPO	ST	SPACING		TOR ONLY	NOTES	PROPOSED NOTES		TY (REMOVE REPLACE)	100% REMOVAL ONLY
200 #	KOUIL	COUNT		FROM		то	JEACING	WHITE	YELLOW	NOTES	FROFUSED NOTES	WHITE	YELLOW	FULL REMOVAL
2	IL 133	MOULTRIE	START OF IL 133 IN LOVINGTON TO W. END ARTHUR	0.00	то	8.04	80	0	133	SINGLE YELLOW	75% REMOVE AND REPLACE	0	398	
∠	IL 133	MOULTRIE	W. END ARTHUR TO DOUGLAS CO. LINE	8.04	то	8.61	60	0	10	SINGLE YELLOW	75% REMOVE AND REPLACE	0	29	
Comments.	Section Section			des and									100.00 (Contraction of the second	
2	IL 133	COLES	DOUGLAS CO. LINE TO EDGAR COUNTY LINE	0.00	то	5.33	60	0	322	SINGLE/DOUBLE YELLOW	20% REMOVE AND REPLACE	0	80	**************
à					R	OUTE	TOTALS:	0	464		ROUTE TOTALS:	0	507	0
			ROUTE REFLECTOR TOT	TALS (WHIT		YELLOW):	4	64	ROUTE TOTALS (V	WHITE AND YELLOW):		507	0

•NOTE: WHEN REFERRING TO "OUANTITY (REMOVE AND REPLACE)", THE REFLECTOR AND CASTING QUANTITY IS INCLUDED WITHIN THIS CALCULATION. THIS IS FOR THE INSTALLATION OF THE NEW CASTING COMPLETE WITH REFLECTOR.



 USER NAME - SUSERS	DESIGNED -	REVISED			RTE SECTION COUNTY SHEET NO.
PLOT SCALE = \$SCALE\$	DRAWN -	REVISED -	STATE OF ILLINOIS	SCHEDULE OF QUANTITIES	VAR D-7 REFLECTOR REPL 20-228 VARIOUS 24 6
PLOT DATE = SDATES	CHECKED	REVISED -	DEPARTMENT OF TRANSPORTATION	SCALE SHEET 1 OF 13 SHEETS STA TO STA	CONTRACT NO. 46540

DEL SMODELNAM NAME SFREES

LOC #	ROUTE	COUNTY	LOCATION	MIL	EPOST	SPACING	ONLY Q	_	NOTES	PROPOSED NOTES	QUANTITY AND REF		100% REMOVA ONLY
				FROM	то	1	WHITE	YELLOW	1		WHITE	YELLOW	FULL REMOVA
	IL 32	SHELBY	JCT. IL 16 / 32 IN WINDSOR TO END RAISED MEDIAN	15.56	TO 15.62	VAR.	0	12	DOUBLE YELLOW	10% REMOVE AND REPLACE	Ð	2	
3	IL 32	SHELBY	END RAISED MEDIAN TO BEGIN CURVE N. OF WINDSOR	15.62	TO 16.04	80	0	25	SINGLE YELLOW	10% REMOVE AND REPLACE	0	3	
3	IL 32	SHELBY	CURVE JUST NORTH OF WINDSOR	16.04	TO 16.62	40	138	69	40' WHITE EDGELINES AND 40' YELLOW CENTERLINES	10% REMOVE AND REPLACE	16	8	******
i ann an	IL 32	SHELBY	END OF CURVE N. OF WINDSOR TO MOULTRIE CO LINE	16.62	TO 19.47	80	0	170		10% REMOVE AND REPLACE	0	19	
3	IL 32	EFFINGHAM	JCT IL 32/IL 33 AT FORD AVE IN EFFINGHAM ALONG KELLER DRIVE TO IL 32/IL 33 JCT SHUMWAY (COUNTY RD 1700 N)	1.66	TO 4.41	VAR	0	0	4 LANES WITH A CENTER TURN LANE TO THE TAPER DOWN BACK TO 2 LANES (FORD AVE TO PAVING JOINT WEST OF IL 32 TURN TOWARD BEECHER CITY)	100% REMOVAL ONLY			1502
	HL 32	MOULTRIE	SHELBY CO. LINE TO PAVING JOINT	0.00	TO 2.47	80	4	98	INCLUDES TURN LANE @ FINDLAY ROAD	40% REMOVE AND REPLACE	4	66	
	IL 32	MOULTRIE	PAVING JOINT TO PAVING JOINT	2.47	TO 3.61	80	0	72	SINGLE YELLOW	5% REMOVE AND REPLACE	0	4	
	IL 32	MOULTRIE	PAVING JOINT TO PAVMENT JOINT	3.61	TO 6.02	80	0	0	SINGLE YELLOW	100% REMOVE AND REPLACE	Đ	160	
	IL 32	MOULTRIE	PAVING JOINT TO CHANNELIZED TURN LANE	6.02	TO 6.25	80	0	0	SINGLE YELLOW	100% REMOVAL ONLY			16
1	IL 32	MOULTRIE	CHANNELIZED TURN LANE	6.25	TO 7.53	VAR.	0	0	DOUBLE YELLOW	100% REMOVAL ONLY			316
Ĩ	IL 32 / 121	MOULTRIE	JCT 32 / 121 IN SULLIVAN TO JCT 32 / 121 W. OF SULLIVAN	7.53	TO 8.88	VAR.	0	0	DOUBLE YELLOW	100% REMOVAL ONLY			234
3	IL 32	MOULTRIE	JCT 32 / 121 W. OF SULLIVAN TO BEGIN 1ST S-CURVE S. OF LOVINGTON	8.88	TO 11.38	80	0	257	SINGLE YELLOW	50% REMOVE AND REPLACE	0	257	**************
3	IL 32	MOULTRIE	1ST S-CURVE S. OF LOVINGTON	11.38	TO 12.04	40	43	22	40' WHITE EDGELINES AND 40' YELLOW CENTERLINES	75% REMOVE AND REPLACE	132	66	**********
	IL 32	MOULTRIE	END 1ST S. CURVE S. LOVINGTON TO BEGIN 2ND S-CURVE S. LOVINGTON	12.04	TO 14.70	80	0	105	SINGLE YELLOW	40% REMOVE AND REPLACE	0	71	
3	IL 32	MOULTRIE	2ND S-CURVE S. OF LOVINGTON	14.70	TO 15.17	40	75	37	40' WHITE EDGELINES AND 40' YELLOW CENTERLINES	40% REMOVE AND REPLACE	50	26	
	IL 32	MOULTRIE	END 2ND S-CURVE S. OF LOVINGTON TO IL 133 IN LOVINGTON	15.17	TO 16.28	80	0	37	SINGLE YELLOW	50% REMOVE AND REPLACE	0	37	
	IL 32	MOULTRIE	IL 133 IN LOVINGTON TO Allen Ave	16.28	TO 17.30	80	0	29	SINGLE YELLOW	75% REMOVE AND REPLACE	0	39	
					ROUTE	TOTALS:	260	933		ROUTE TOTALS:	202	758	2,068
			ROUTE REFLECTOR TOTAL	S (WI			. 1	193		TALS (WHITE AND YELLOW):	96	0	2,068

•NOTE: WHEN REFERRING TO "OUANTITY (REMOVE AND REPLACE)", THE REFLECTOR AND CASTING OUANTITY IS INCLUDED WITHIN THIS CALCULATION. THIS IS FOR THE INSTALLATION OF THE NEW CASTING COMPLETE WITH REFLECTOR.

ROUTES: IL 32

USER NAME . SUSERS	DESIGNED	 REVISED								F.A.P/S	SECTION	COUNTY	TOTAL SHEET SHEETS NO.
	DRAWN -	 REVISED +	STATE OF ILLINOIS		S	CHEDULE	OF QUAN	TITIES		VAR D-7 R	EFLECTOR REPL 20-228	VARIOUS	24 7
PLOT SCALE - ISCALES	CHECKED	 REVISED	DEPARTMENT OF TRANSPORTATION									CONTRACT	NO. 46540
PLDT DATE = SDATES	DATE	 REVISED -		SCALE:	SHEET 2	OF 13	SHEETS S	TA.	TO STA	1	ILLINOIS FED AI	D PROJECT	

LOC #	ROUTE	COUNTY	LOCATION	MIL	EPOST	SPACING	1	ECTOR UANTITY	NOTES	PROPOSED NOTES		(REMOVE	100% REMOVAL ONLY
				FROM	то]	WHITE	YELLOW			WHITE	YELLOW	FULL REMOVAL
	IL 48	MACON	CHRISTIAN CO. LINE TO CHANNELIZED SECTION N. OF W. ELWIN RD	0.00	TO 8.79	—	0	0	INCLUDES 40' SPACING ON NPZ	100% REMOVAL ONLY			617
	IL 48	MACON	CHANNELIZED SECTION N. OF W. ELWIN ROAD TO END OF CHANNELIZED SECTION	8.79	TO 9.25		15	108		100% REFLECTORS ONLY			
	IL 48	MACON	END OF CHANNELIZED SECTION AT NORTH TO JOINT SW. OF BOWMAN RD	9.25	TO 9.86		0	0		100% REMOVAL ONLY			55
	IL 48	MACON	JOINT SW. OF BOWMAN RD TO START NEW SECT. (CONC. JOINT)	9.86	TO 10.92		0	116	**************************	100% REFLECTORS ONLY FOR YELLOW; 100% REMOVAL ONLY			96
	IL 48	MACON	START NEW SECT. (CONC. JOINT) TO ROCK SPRINGS RD.	10,92	TO 12.13		14	104		10% REMOVE AND REPLACE	2	12	***********************
	IL 48	MACON	ROCK SPRINGS RD. TO IL 105	12.13	TO 12.85		38	144	INCLUDES TURN LANES	10% REMOVE AND REPLACE	5	16	*****
4	IL 48	MACON	IL105 TO LEGION DRIVE	12.85	TO 13,04		4	37	INCLUDES TURN LANES	25% REMOVE AND REPLACE	2	13	
	IL 48	MACON	LEGION DRIVE TO JUST N. OF U.S. 36 SPUR (MARIETTA STREET)	13.04	TO 14.78		127	283		25% REMOVE AND REPLACE	43	95	· · · ·
	IL 48	MACON	JCT IL 48 / IL 121 TO MOUND ROAD	19,15	TO 20.43		194	0		25% REMOVE AND REPLACE	65	0	
	IL 48	MACON	MOUND ROAD TO 1-72 AT DECATUR (PAVING JOINT)	20.43	TO 22.47	80	250	30	***	25% REMOVE AND REPLACE	64	10	
	IL 48	MACON	START OF RR CROSSING S. OF I-72 OVERPASS TO I-72 OVERPASS	32.70	TO 33.90	80	6	23		50% REMOVE AND REPLACE	6	23	
	1L 48	MACON	I-72 OVERPASS TO DEWITT CO. LINE	33.90	TO 36.35	80	0	81	SINGLE YELLOW	50% REMOVE AND REPLACE	0	81	****
					ROUTE	TOTALS:	648	926		ROUTE TOTALS:	207	250	768
			ROUTE REFLECTOR TOTALS	S (WH	TE AND	YELLOW):	1,	574	ROUTE TOTAL	S (WHITE AND YELLOW):	4	57	768

LOC #	ROUTE	COUNTY	LOCATION	мп	EPOS	ST	SPACING		ECTOR UANTITY	NOTES	PROPOSED NOTES		REMOVE AND LACE)	100% REMOVAL ONLY
				FROM		то		WHITE	YELLOW	vi – – – – – – – – – – – – – – – – – – –		WHITE	YELLOW	FULL REMOVAL
5	IL 128	SHELBY	FAYETTE CO. LINE TO SOUTH BRIDGE JOINT BEFORE JCT. IL 16/IL 128	0.00	то	13.76	80	0	0	SINGLE YELLOW	100% REMOVAL ONLY			909
3	IL 128	SHELBY	FINDLAY ROAD TO MOULTRIE CO. LINE	25.15	то	29.19	80	0	200		25% REMOVE AND REPLACE	0	67	
											and the second s			
5	IL 128	MOULTRIE	SHELBY CO. LINE TO IL 121 NORTH OF DALTON CITY	0.00	то	9,66	80	o	0	SINGLE YELLOW / DOUBLE YELLOW ON CONC. MEDIAN	100% REMOVAL ONLY	·		637
					RO	UTE 1	TOTALS:	0	200		ROUTE TOTALS:	0	67	637
			ROUTE REFLECTOR TOTAL	<u>LS (WI</u>	HITE	AND	YELLOW):	2	00	ROUTE TOT	ALS (WHITE AND YELLOW):	(57	637

•NOTE: WHEN REFERRING TO "QUANTITY (REMOVE AND REPLACE)", THE REFLECTOR AND CASTING QUANTITY IS INCLUDED WITHIN THIS CALCULATION. THIS IS FOR THE INSTALLATION OF THE NEW CASTING COMPLETE WITH REFLECTOR.

ROUTES: IL 48 IL 128

USER NAME - SUSERS	DESIGNED -	REVISED -			F.A.P/S SECTION COUNTY TOTAL SHEET
	DRAWN -	REVISED -	STATE OF ILLINOIS	SCHEDULE OF QUANTITIES	RTE, SHEETS NO.
PLOT SCALE = \$SCALE\$	CHECKED	REVISED	DEPARTMENT OF TRANSPORTATION		CONTRACT NO. 46540
 PLOT DATE - SDATES	DATE	REVISED -		SCALE SHEET 3 OF 13 SHEETS STA TO STA	ILLINOIS FED AID PROJECT

SHODEL

LOC #	ROUTE	COUNTY	LOCATION	MILEP	OST	SPACING	REFLI ONLY Q	ECTOR UANTITY	NOTES	PROPOSED NOTES		(REMOVE PLACE)	100% REMOVAL ONLY
				FROM	то		WHITE	YELLOW			WHITE	YELLOW	FULL REMOVAL
	IL 130	CUMBERLAND	U.S. ROUTE 40 TO 1L 121	5.14 TO	5.33	40	0	3	SINGLE YELLOW	85% REMOVE AND REPLACE	٥	23	
	IL 130	CUMBERLAND	IL 121 TO RAISED MEDIAN	5.33 TO	5.49	40	0	3	SINGLE YELLOW	85% REMOVE AND REPLACE	0	19	÷
	IL 130	CUMBERLAND	RAISED MEDIAN AND LEFT TURN LANE	5.49 TO	6.11	40	3	2	SINGLE YELLOW / WHITE	85% REMOVE AND REPLACE	21	12	
	IL 130	CUMBERLAND	NO PASSING ZONE ON HILLS	6.11 TO	6.98	60	0	29	SINGLE YELLOW	50% REMOVE AND REPLACE	<u> </u>	29	
	JL 130	CUMBERLAND	NO PASSING ZONE TO START OF CURVE S. OF 825 N.	6.98 TO	8.25	80	0	42	SINGLE YELLOW	50% REMOVE AND REPLACE	v	42	· · · · · · · · · · · · · · · · · · ·
6	IL 130	CUMBERLAND	CURVE	8.25 TO	8.62	80	0	6	SINGLE YELLOW	75% REMOVE AND REPLACE	Ť	20	
	IL 130	CUMBERLAND	END OF CURVE TO NO PASSING ZONE	8.62 TO	8.84	80	0	7	SINGLE YELLOW	50% REMOVE AND REPLACE	v	6	
	IL 130	CUMBERLAND	MP 8,84 TO 9.74	8.84 TO	9.74	80	0	30	SINGLE YELLOW	50% REMOVE AND REPLACE		30	
	iL 130	CUMBERLAND	NO PASSING ZONE	9.74 TO	9.86	80	0	4	SINGLE YELLOW	50% REMOVE AND REPLACE	 	4	
	IL 130	CUMBERLAND	MP 9.86 TO 11.20	9.86 TO	11.20	80	0	62	SINGLE YELLOW	30% REMOVE AND REPLACE		27	
	IL 130	CUMBERLAND	MP 11.20 TO COLES CO. LINE	11.20 ТО	14.38	80	0	52	SINGLE YELLOW	75% REMOVE AND REPLACE	0	158	*******
and the second				a stand									
	IL 130	COLES	MP 0.0 TO 4.76	0.00 TO	4.76	80	0	157	SINGLE YELLOW	50% REMOVE AND REPLACE	0	158	**************************************
	IL 130	COLES	INCLUDES TURN LANE	4.76 TO	5.01	40	4	30	SINGLE / DOUBLE YELLOW	50% REMOVE AND REPLACE	4	30	
	IL 130	COLES	MP 5.01 TO 6.75	5.01 TO	6.75	80	0	57	SINGLE YELLOW	50% REMOVE AND REPLACE	0	58	***************
	IL 130	COLES	Westfield Rd. to 610 N	6.75 TO	6.90	40	6	15	SINGLE WHITE / DOUBLE YELLOW	25% REMOVE AND REPLACE	2	5	
8	IL 130	COLES	610 N to Lincoln Ave.	6.90 TO	8.57	40	19	331	·····	25% REMOVE AND REPLACE	7	111	*************
6	IL 130	COLES	IL 16 (LINCOLN AVE.) TO MADISON STREET	8.57 TO	9.54	VAR.	14	141	······································	25% REMOVE AND REPLACE	5	47	
	IL 130	COLES	MADISON STREET TO FIFTH STREET	9.54 TO	10.35	VAR.	6	145	Ganage and a second	25% REMOVE AND REPLACE	2	49	
	IL 130	COLES	FIFTH STREET TO MP 10.81	10.35 TO	10.81	VAR.	3	84		25% REMOVE AND REPLACE	1	26	
	IL 130	COLES	MP 10.81 TO 11.70	10.81 TO	11.70	40	0	59	SINGLE YELLOW	50% REMOVE AND REPLACE	0	59	
	IL 130	COLES	MP 11.70 TO 16.08	11.70 TO	16.08	B0	5	85		75% REMOVE AND REPLACE	17	258	·
				RO	UTE T	OTALS:	60	1,344		ROUTE TOTALS:	59	1,175	0
			ROUTE REFLECTOR TOTALS	6 (WHITE	AND Y	(ELLOW):	1,4	404	ROUTE TOTAL	S (WHITE AND YELLOW):	1.2	234	0

LOC #	ROUTE	COUNTY	LOCATION	MIL	EPOST		SPACING		FOR ONLY	NOTES	PROPOSED NOTES	• • • • • • • •	Y (REMOVE EPLACE)	100% REMOVAL
				FROM		ro		WHITE	YELLOW			WHITE	YELLOW	FULL REMOVAL
7	IL 49	COLES	CLARK CO. LINE TO IL 16	0.00	то :	i.00	80	0	0	SINGLE YELLOW	100% REMOVE AND REPLACE	0	330	
					ROU	ГЕ ТО	OTALS:	0	0		ROUTE TOTALS:	0	330	0
		R	OUTE REFLECTOR TOTA	LS (WH		ND Y	(ELLOW):		0	ROUTE TOTAL	S (WHITE AND YELLOW):		330	0

SCALE:

•NOTE: WHEN REFERRING TO "QUANTITY (REMOVE AND REPLACE)", THE REFLECTOR AND CASTING QUANTITY IS INCLUDED WITHIN THIS CALCULATION. THIS IS FOR THE INSTALLATION OF THE NEW CASTING COMPLETE WITH REFLECTOR.



REVISED

ROUTES: IL 130 IL 49

PLOT DATE = SDATES

DATE

	F.A.P/S RTE	SECTION	COUNTY	TOTAL SHEETS	SHEET NO.
SCHEDULE OF QUANTITIES	VAR	D-7 REFLECTOR REPL 20-228	VARIOUS	24	9
			CONTRACT	NO_ 46	5540
SHEET 4 OF 13 SHEETS STA TO STA		ILLINOIS FED. AI	D PROIECT		

LOC #	ROUTE	COUNTY	LOCATION	MI	EPOS	-	SPACING		TOR ONLY	NOTES	PROPOSED NOTES		REMOVE AND ACE)	100% REMOVAL ONLY
				FROM		то		WHITE	YELLOW			WHITE	YELLOW	FULL REMOVAL
	IL 16	SHELBY	CHRISTIAN CO. LINE TO IL 128 TURN LANES	0.00	то	9.32	80	0	308	SINGLE YELLOW - COUNTED 140 MISSING/DAMAGED RPMS	50% REMOVE AND REPLACE	0	306	
	IL, 16	SHELBY	MP 9.32 TO MP 9.63	9,32	то	9.63		0	0	DOUBLE YELLOW - COUNTED 22 MISSING/DAMAGED RPMS	100% REMOVE AND REPLACE	7	84	
	IL 16	SHELBY	MP 9.63 TO MP 10.38	9.63	то	0.38	80	0	25	SINGLE YELLOW	50% REMOVE AND REPLACE	D	25	
	IL 16	SHELBY	MP 19.38 TO MP 10.68	10.38	то	0.68	40	6	63	NEW PAVEMENT/TURN LANE	10% REMOVE AND REPLACE	t	8	
9	IL 16	SHELBY	MP 10,68 TO MP 11.13	10.68	то '	1.13	80	0	27	PAVEMENT JOINT TO WAL-MART TURN OUT LANES	10% REMOVE AND REPLACE	O	3	
U U	IL 16	SHELBY	WAL-MART TURN LANES	11.13	то	1.58		15	57	WAL-MART TURN LANES	50% REMOVE AND REPLACE	15	57	
	IL 16	SHELBY	BRIDGE EAST OF WALMART TO RAILROAD TRACKS	11.58	TO ·	3.37	VAR.	15	166	IN SHELBYVILLE CITY LIMITS	50% REMOVE AND REPLACE	16	166	
	IL 16	SHELBY	TURN LANE	16.25	то	6.45	VAR.	15	49	DOUBLE YELLOW	20% REMOVE AND REPLACE	4	13	
	IL 16	SHELBY	TURN LANES @ IL 16 / 32	22.31	то :	2.62	VAR.	13	76	**********	20% REMOVE AND REPLACE	4	20	
	IL 16	SHELBY	TURN LANE	25.02	то :	5.19	VAR.	2	69	DOUBLE YELLOW	20% REMOVE AND REPLACE	1	14	
							<u> </u>			Contraction of the second s				
	IL 16	COLES	MOULTRIE CO. LINE TO PARADISE ROAD TURN LANES	0.00	то	2.66	60	0	88	SINGLE YELLOW	50% REMOVE AND REPLACE	0	88	
	IL 16	COLES	PARADISE ROAD TURN LANES	2.66	то	3.15	VAR.	9	79	DOUBLE YELLOW	50% REMOVE AND REPLACE	9	80	
	IL 16	COLES	PARADISE ROAD TURN LANES TO 3 LANE IN MATTOON	3.15	то	4.04	80	0	47	<u></u>	20% REMOVE AND REPLACE	O	12	
8	IL 16	COLES	START 3 LANE IN MATTOON TO AIRPORT ROAD	4.04	TO 1	0.44		447	314	INCLUDES TURN LANES	50% REMOVE AND REPLACE	447	314	***********
	IL 16	COLES	PAVEMENT JOINT WEST OF CO RD 1880 EAST TO 2000 EAST STREET	17.07	TO 1	8.65		0	o	INCLUDES TURN LANES	100% REMOVE AND REPLACE	64	259	
	IL 16	COLES	2000 EAST STREET TO IL 49	18.65	то :	5.32	80	0	285	INCLUDES IL 49 TURN LANES	50% REMOVE AND REPLACE	0	156	
					ROU	TE T	TOTALS:	522	1,653		ROUTE TOTALS:	568	1,607	0
			ROUTE REFLECTOR TOTA	LS (W		ND	YELLOW):	2,	175	ROUTE TO	OTALS (WHITE AND YELLOW):	0.	175	0

•NOTE: WHEN REFERRING TO "QUANTITY (REMOVE AND REPLACE)", THE REFLECTOR AND CASTING QUANTITY IS INCLUDED WITHIN THIS CALCULATION. THIS IS FOR THE INSTALLATION OF THE NEW CASTING COMPLETE WITH REFLECTOR.



USER NAME - SUSERS	DESIGNED -	REVISED			F.A.P/S SECTION COUNTY TOTAL SHEET
	DRAWN _	REVISED -	STATE OF ILLINOIS	SCHEDULE OF QUANTITIES	VAR D.7 REFLECTOR REFL 20.228 VARIOUS 24 10
PLOT SCALE # \$SCALE\$	CHECKED -	REVISED -	DEPARTMENT OF TRANSPORTATION		CONTRACT NO 46540
 PLOT DATE = \$DATE\$	DATE	REVISED		SCALE SHEET 5 OF 13 SHEETS STA TO STA	ILLINOIS FED. AID PROJECT

EL SMODELNAME

LOC #	ROUTE	COUNTY	LOCATION	MILEP	OST	SPACING			NOTES	PROPOSED NOTES	QUAN (REMOV REPL	'E AND ACE)	100% REMOVAL ONLY FULL REMOVAL
	IL 121	CUMBERLAND	START IL 121 IN GREENUP	0.00 TO		40	0 AALULE	99	SINGLE YELLOW	15% REMOVE AND REPLACE	0	18	FULL REMOVAL
	IL 121	CUMBERLAND	CONCRETE MEDIAN	0.88 TC	0.91				NO REFLECTORS IN AREA	N/A			
	IL 121	CUMBERLAND	CONCRETE MEDIAN TO N. SIDE OF BRIDGE	0.91 TC	D 1.34	80	0	23	SINGLE YELLOW	20% REMOVE AND REPLACE	0	6	
9	IL 121	CUMBERLAND	N. SIDE OF BRIDGE TO CHANNELIZED SECTION	1.34 TO	0 2.44	80	0	36	SINGLE YELLOW	50% REMOVE AND REPLACE	0	37	
3	IL 121	CUMBERLAND	CHANNELIZED SECTION (BY SCHOOL)	2.44 T(0 2.71	VAR.	0	0	DOUBLE YELLOW / WHITE - FULL REMOVAL SECTION (100% REMOVAL)	100% REMOVAL			75
	IL 121	CUMBERLAND	FROM END CHANNELIZED SECTION TO EAST SIDE TOLEDO	2.71 T(5.63	80	0	103	SINGLE YELLOW	50% REMOVE AND REPLACE	0	103	
	IL 121	CUMBERLAND	TOLEDO SQUARE	5.83 TC	D 5.95		·		NO REFLECTORS IN AREA	N/A			***************************************
	IL 121	CUMBERLAND	WEST SIDE TOLEDO SQUARE TO JUNCTION U.S. 45	5.95 TC	0 19.03	60	38	518	SINGLE YELLOW	40% REMOVE AND REPLACE	26	346	
9	IL 121	COLES	300 E(W. OF RESURFACING) TO PAVING JOINT	10.07 TC	0 10.24	40	0	0	DOUBLE YELLOW - FULL LOCATION REMOVAL/ NO REPLACMENT (100% REMOVAL)	100% REMOVAL			33
9	IL 121	COLES	PAVING JOINT TO BEGINNING OF 2020 RESURFACING	10.24 TC	D 10.41	60	0	0	SINGLE YELLOW - FULL LOCATION REMOVAL/ NO REPLACEMENT (100% REMOVAL)	100% REMOVAL			12
	IL 121	MOULTRIE	ECL OF SULLIVAN THRU SULLIVAN TO 2 LANE	9.81 TC	5 11.69	VAR.	0	0	DOUBLE YELLOW	100% REMOVAL			459
	IL 121	MOULTRIE	2 LANE TO DOUBLE YELLOW GORE AREA	11.69 TC	0 12.10	80	0	0	SINGLE YELLOW - FULL LOCATION REMOVAL/ NO REPLACEMENT (100% REMOVAL)	100% REMOVAL			28
9	IL 121	MOULTRIE	DOUBLE YELLOW GORE AREA WITH LEFT TURN LANE TO SINGLE YELLOW	12.10 TC	0 12.42	VAR.	0	0	SINGLE WHITE / DOUBLE YELLOW - FULL LOCATION REMOVAL/NO REPLACEMENT (100% REMOVAL)	100% REMOVAL			92
	IL 121	MOULTRIE	END OF DOUBLE YELLOW GORE AREA TO DALTON CITY	12.42 TC	25.02	80	0	499	SINGLE YELLOW	40% REMOVE AND REPLACE	C	333	
	IL 121	MOULTRIE	THRU DALTON CITY TO THE DALTON CITY MEDIAN	25.02 TO	25.14	VAR.	3	32	DOUBLE YELLOW	5% REMOVE AND REPLACE	1	2	***************************************
	IL 121	MOULTRIE	DALTON CITY - MEDIAN TO MACON CO, LINE	25.14 TC	25.33	40	24	C	NO YELLOW - WHITES ON 40	5% REMOVE AND REPLACE	2	0	
	IL 121	MACON	MOULTRIE CO. LINE TO BEGIN GORE AREA @ MT. ZION	0.00 TC	0 4.71	VAR.	12	250		25% REMOVE AND REPLACE	4	84	
12	IL 121	MACON	JCT U.S. 36 / IL 121 (EAST) TO JCT U.S. 36 / IL 121 (WEST)	8.45 TC	0 11.53	VAR.			**QUANTITY ON U.S. 36**	QUANTITY IS ON U.S. 36 ROUTE			
9	IL 121	MACON	JCT U.S. 36 / IL 121 (WEST) TO END OF CONCRETE SECTION (NOTH SIDE) AT GARFIELD BRIDGE	11.53 TC	0 12.88	VAR.	399	29	IL 121 - STALEY VIADUCT FROM U.S. 36 TO GARFIELD BRIDGE	100% REFLECTORS ONLY			*****
Ĩ	IL 121	MACON	NORTH SIDE OF GARFIELD BRIDGE TO JCT IL 48 / IL 121 (STALEY VIADUCT)	12.88 TC	0 13.87	VAR.	0	0	GARFIELD BRIDGE TO IL 48	100% REMOVAL ONLY			307
	IL 121	MACON	JCT IL 48 / IL 121 (EAST) TO JCT IL 48 / IL 121 (WEST - N. OAKLAND AVE)	13.87 TC	0 16.32	VAR.			"QUANTITY ON IL 48"	QUANTITY IS ON IL 48 ROUTE	·		
				F	ROUTE	TOTALS:	476	1,589		ROUTE TOTALS:	33	929	1006
			ROUTE REFLECTOR TOT	ALS (WHI	TE AND	YELLOW):	2,	D65	ROUTE	TOTALS (WHITE AND YELLOW):	96	2	1006

ROUTES: IL 121

•NOTE: WHEN REFERRING TO "QUANTITY (REMOVE AND REPLACE)", THE REFLECTOR AND CASTING QUANTITY IS INCLUDED WITHIN THIS CALCULATION. THIS IS FOR THE INSTALLATION OF THE NEW CASTING COMPLETE WITH REFLECTOR.

USER NAME = \$USER\$	DESIGNED -	REVISED -			F.A. P/S SECTION COUNTY TOTAL SHEETS
	DRAWN -	REVISED	STATE OF ILLINOIS	SCHEDULE OF QUANTITIES	VAR D 7 RELECTOR REPL 20 228 VARIOUS 24 11
PLOT SCALE - \$SCALE\$	CHECKED -	REVISED -	DEPARTMENT OF TRANSPORTATION		CONTRACT NO. 46540
 PLOT DATE = EDATES	DATE	REVISED		SCALE: SHEET 6 OF 13 SHEETS STA TO STA.	ILLINOIS FED. AID PROJECT

LOC #	ROUTE	COUNTY	LOCATION	n	AILEPO	ST	SPACING		FOR ONLY NTITY	NOTES	PROPOSED NOTES		REMOVE AND LACE)	100% REMOVA ONLY
				FROM		то]	WHITE	YELLOW			WHITE	YELLOW	FULL REMOVA
-	U.S. 45	SHELBY	EFFINGHAM CO. LINE TO SIGEL	0.00	то	0.15	60	0	10	SINGLE YELLOW	100% NEW REFLECTORS			
	U.S. 45	SHELBY	NO PASSING ZONE SIGEL	0.15	то	0,28	40	0	18	SINGLE YELLOW	100% NEW REFLECTORS			
	U.S. 45	SHELBY	MP 0.28 TO MP 0.37	0.28	то	0.37	80	0	6	SINGLE YELLOW	100% NEW REFLECTORS			
10	U.S. 45	SHELBY	NO PASSING ZONE SIGEL	0.37	то	0.48	40	0	15	SINGLE YELLOW	100% NEW REFLECTORS			
	U.S. 45	SHELBY	MP 0.48 TO MP 0.58	0.48	то	0.58	80	0	7	SINGLE YELLOW	100% NEW REFLECTORS	••••••		
	U.S. 45	SHELBY	NO PASSING ZONE SIGEL	0.58	то	0.81	40	0	31	SINGLE YELLOW	100% NEW REFLECTORS			
	U.S. 45	SHELBY	N, SIDE SIGEL TO CUMBERLAND CO. LINE	0.81	то	4.86	80	0	268	SINGLE YELLOW	100% NEW REFLECTORS			********
1111						a to to the			an china and					
-	U.S. 45	CUMBERLAND	SHELBY CO. LINE TO MP 2.11	0.00	то	2.11	80	0	140	SINGLE YELLOW	100% NEW REFLECTORS	·		
	U.S. 45	CUMBERLAND	MP 2.11 TO MP 2.22	2.11	то	2.22	40	0	15	SINGLE YELLOW	100% NEW REFLECTORS			
	U.S. 45	CUMBERLAND	MP 2.22 TO MP 2.29	2.22	то	2.29	80	0	5	SINGLE YELLOW	100% NEW REFLECTORS			
	U.S. 45	CUMBERLAND	MP 2.29 TO MP 2.39	2.29	то	2.39	40	0	14	SINGLE YELLOW	100% NEW REFLECTORS			
	U.S. 45	CUMBERLAND	MP 2.39 TO MP 2.57	2.39	то	2.57	80	0	12	SINGLE YELLOW	100% NEW REFLECTORS		*********	********************
10	U.S. 45	CUMBERLAND	MP 2.57 TO MP 2.77	2.57	то	2.77	40	0	27	SINGLE YELLOW	100% NEW REFLECTORS	*******		
	U.S. 45	CUMBERLAND	MP 2.77 TO MP 3.30	2.77	то	3.30	80	0	35	SINGLE YELLOW	100% NEW REFLECTORS			
	U.S. 45	CUMBERLAND	MP 3.30 TO MP 7.80	3.30	то	7.60	80	0	0	SINGLE YELLOW - contract 74967 crack filling/route& seal April letting to be complete first	100% REMOVE AND REPLACE	0	297	***********
	U.S. 45	CUMBERLAND	CURVE JUST S. OF JCT IL 45 / 121	7.80	то	6.10	40	64	32	WHITE EDGE LINES @ 40'	20% REMOVE AND REPLACE	16	8	
	U.S. 45	CUMBERLAND	CHANNELIZED LANE SECTION - IL 121 APPROACH	6.10	то	8.23	80	4	41	DOUBLE YELLOW	20% REMOVE AND REPLACE	2	11	
	U.S. 45	CUMBERLAND	TO COLES CO. LINE	8.23	то	9.00	80	0	40	SINGLE YELLOW	20% REMOVE AND REPLACE	٥	11	***********
			CUMBERLAND CO. LINE TO START LAKE LAND		1. A. J.							A CALLAND		
-	U.S. 45	COLES	COLLEGE ENTRANCES	0.00	10	2.49	80	0	146	RESURFACE 2013	10% REMOVE AND REPLACE	0	17	
ŀ	U.S. 45	COLES	COLLEGE ENTRANCES	2.49	то	2.75	80	0	0	RESURFACE 2013 SINGLE WHITE / DOUBLE YELLOW / TURN	100% REMOVE AND REPLACE	0	18	
-	U.S. 45	COLES	LAKE LAND COLLEGE ENTRANCES	2.75	TO	4.02	VAR.	0	0	LANES	100% REMOVE AND REPLACE	74	198	
10	U.S. 45	COLES	ĐIVIDED MULTILANES	4.02	то	5.87	VAR.	0	0	TURN LANES / CL WHITE	100% REMOVE AND REPLACE	325	0	
10	U.S. 45	COLES	MP 5.87 TO NORTH OF RUDY AVE.	5.87	то	6.61	VAR.	0	0		100% REMOVE AND REPLACE	96	169	•••••••••••••••••••••••••••••••••••••••
	U.S. 45	COLES	NORTH OF RUDY AVE. TO SOUTH OF CHARLESTON AVE.	6.61	то	7.50	VAR.	0	0	NB & SB DOUBLE YELLOW	100% REMOVAL ONLY	********		274
	U.S. 45	COLES	CHARLESTON AVE TO DEWITT AVE.	7.50	то	8.02	VAR.	84	91		10% REMOVE AND REPLACE	10	11	
	U.S. 45	COLES	DEWITT AVE. TO DOUGLAS CO, LINE	8.02	то	19.95	VAR.	0	0		100% REMOVE AND REPLACE	65	946	
						ROUTE	TOTALS:	152	955		ROUTE TOTALS:	588	1,686	274

ROUTES: US 45

•NOTE: WHEN REFERRING TO "QUANTITY (REMOVE AND REPLACE)", THE REFLECTOR AND CASTING QUANTITY IS INCLUDED WITHIN THIS CALCULATION. THIS IS FOR THE INSTALLATION OF THE NEW CASTING COMPLETE WITH REFLECTOR.

USER NAME = \$USER\$	DESIGNED	REVISED	· · · · · · · · · · · · · · · · · · ·	· ·	FA.P/S SECTION COUNTY TOTAL SHEET
	DRAWN -	REVISED	STATE OF ILLINOIS	SCHEDULE OF QUANTITIES	VAR D-7 REFLECTOR REPL 20:228 VARIOUS 24 12
PLOT SCALE = \$SCALES	CHECKED -	REVISED -	DEPARTMENT OF TRANSPORTATION		CONTRACT NO 46540
 PLOT DATE - SDATES	DATE +	REVISED -		SCALE SHEET 7 OF 13 SHEETS STA TO STA	ILLINOIS FED. AID PROJECT

LOC #	ROUTE	COUNTY	LOCATION	N	ILEPO	ST	SPACING		TOR ONLY NTITY	NOTES	PROPOSED NOTES	QUANTITY (F	REMOVE AND LACE)	100% REMOVAL ONLY
				FROM		то		WHITE	YELLOW			WHITE	YELLOW	FULL REMOVAL
	U.S. 51 (N)	MACON	DEWITT CO. LINE TO MEDIAN (NO NAME)	0.00	то	4.81	80	317	0	MP 0.00 STARTS AT DEWITT CO. LINE	50% REMOVE AND REPLACE	318	0	
	U.S. 51 (N)	MACON	MEIDAN (NO NAME) TO SCHAFER STREET (FORSYTH)	4.81	то	8.41	80	238	0	MP 0.00 STARTS AT DEWITT CO. LINE	50% REMOVE AND REPLACE	238	0	
	U.S. 51 (N)	MACON	MEDIAN (NO NAME)	0.66	٠		*******	0	0	NB AND SB	100% REMOVAL			16
	U.S. 51 (N)	MACON	MAROA WASHINGTON STREET TURN LANES	1.13	•	-		0	0	NB AND SB	100% REMOVAL		***********	40
	U.S. 51 (N)	MACON	MEDIAN (NO NAME)	1.32	•			O	0	NB AND SB	100% REMOVAL		·	14
	U.S. 51 (N)	MACON	MAROA WOOD STREET TURN LANES	1.81	•	·		0	0	NB AND SB	100% REMOVAL			25
	U.S. 51 (N)	MACON	DUROC ROAD TURN LANES	2.22		*****		0	Ó	NB AND SB	100% REMOVAL			24
	U.S. 51 (N)	MACON	MEDIAN (NO NAME)	2.82	•	*****		0	0	NB AND SB	100% REMOVAL			14
	U.S. 51 (N)	MACON	SCHOOL ROAD TURN LANES	3.26	-		*******	0	0	NB AND SB	100% REMOVAL	*******		30
Ē	U.S. 51 (N)	MACON	MEDIAN (NO NAME)	3.78		*****		0	0	NB AND SB	100% REMOVAL			14
ľ	U.S. 51 (N)	MACON	HAMPSHIRE ROAD TURN LANES	4.29	•	•••••		0	0	NB AND SB	100% REMOVAL			26
	U.S. 51 (N)	MACON	MEDIAN (NO NAME)	4.81				o	0	NB AND SB		••••••		14
	U.S. 51 (N)	MACON	ARGENTA ROAD TURN LANES	5.32				0	0	NB AND SB	100% REMOVAL			34
F	U.S. 51 (N)	MACON	MEDIAN (NO NAME)	5.84		*****		0	0	NB AND SB	100% REMOVAL		*********	14
F	U.S. 51 (N)	MACON	WISE ROAD TURN LANES	6.35				0	0	NB AND SB	100% REMOVAL			32
ľ	U.S. 51 (N)	MACON	MEDIAN (NO NAME)	6.89				0	0	NB AND SB	100% REMOVAL		*********	14
11	U.S. 51 (N)	MACON	SCHALABARGER ROAD TURN LANES	7.39				0	0	NB AND SB	100% REMOVAL			24
	U.S. 51 (N)	MACON	MEDIAN (NO NAME)	7.91				0	0	NB AND SB	100% REMOVAL			14
	U.S. 51 (N)	MACON	SCHAFER STREET (FORSYTH)	8.41				0	0	NB AND SB	100% REMOVAL			32
-	U.S. 51 (N)	MACON	SCHAFER STREET (FORSYTH) TO MARION AVENUE	8.41	то	9.32	80	48	0	SINGLE WHITE NB AND SB	100% REMOVAL	73		
	U.S. 51 (N)	MACON	FORSYTH PARKWAY TURN LANES	8.58	•	******		0	0		60% REMOVE AND REPLACE			12
-	U.S. 51 (N)	MACON	COX STREET TURN LANES	8.75	-			0	0		100% REMOVAL			12
-	U.S. 51 (N)	MACON	MAGNOLIA STREET TURN LANES	8.99	•			12	0		100% REMOVAL			
1	U.S. 51 (N)	MACON	MAGNOLIA STREET TURN LANES	9.09	•			8	0		100% REFLECTORS			
-	U.S. 51 (N)	MACON	WEAVER ROAD TURN LANES	9.17				12	0		100% REFLECTORS			
-	U.S. 51 (N)	MACON	MARION AVENUE TURN LANES	9.32				0	0		100% REFLECTORS			26
	U.S. 51 (N)	MACON	MARION AVENUE TO BARNETT AVENUE		то	9.61	80	0	0		100% REMOVAL			
-	U.S. 51 (N)	MACON	LUCILE AVENUE TURN LANES	9.47				0	0		100% REMOVAL	*********		39
1	U.S. 51 (N)	MACON		9.47	-	•••••		ł			100% REMOVAL			36
ŀ					•			0	0		100% REMOVAL			5
+	U.S. 51 (N)	MACON	BARNETT AVENUE TURN LANES	9.61				0	0		100% REMOVAL			44
-	U.S. 51 (N)	MACON	BARNETT AVENUE TO ASH STREET	9.61	TÖ	10,94	80	0	0		100% REMOVAL			176
	U.S. 51 (N)	MACON	DEDICATED RIGHT TURN TO ARBY'S / BURGER KING (NB)	10.00	•			0	0		100% REMOVAL			5

ROUTE: US 51

•NOTE: WHEN REFERRING TO "QUANTITY (REMOVE AND REPLACE)", THE REFLECTOR AND CASTING QUANTITY IS INCLUDED WITHIN THIS CALCULATION. THIS IS FOR THE INSTALLATION OF THE NEW CASTING COMPLETE WITH REFLECTOR.

USER NAME + SUSERS	DESIGNED -	REVISED				·		F.A.P/S SECTION	COUNTY TOTAL SHEET
	DRAWN -	REVISED -	STATE OF ILLINOIS		SC	HEDULE OF QUANTITIES		VAR D-7 REFLECTOR REPL 20-228	VABIOUS 24 13
PLOT SCALE = \$SCALE\$	CHECKED	REVISED	DEPARTMENT OF TRANSPORTATION					VAN DEP REFLECTOR REFL 20-220	CONTRACT NO. 46540
PLOT DATE = SDATES	DATE	REVISED -		SCALE	SHEET 8	OF 13 SHEETS STA.	TO STA	ILLINOIS FED. A	ID PROJECT

LOC #	ROUTE	COUNTY	LOCATION	м	ILEPOS	ST	SPACING			NOTES	PROPOSED NOTES		(REMOVE EPLACE)	100% REMOVAI ONLY
				FROM		то		WHITE	YELLOW			WHITE	YELLOW	FULL REMOVA
	BUSINESS 51 NB	MACON	ASH STREET TO MOUND ROAD	0.00	то	0,49	80	0	0	MP START AT ASH STREET 2-LANE (1 ROW RPM)	100% REMOVAL			33
	BUSINESS 51 NB	MACON	MOUND ROAD TO 2-LANE BRIDGE	0,49	то	1.11	80	0	0	2-LANE (1 ROW RPM)	100% REMOVAL			41
	BUSINESS 51 NB	MACON	2-LANE BRIDGE TO BRETTWOOD VILLAGE	1.11	TO	1.33	80	0	C	BEGIN 3-LANE (2 ROWS RPM)	100% REMOVAL			30
	BUSINESS 51 NB	MACON	BRETTWOOD VILLAGE TO U.S. 51	1,33	то	1.47	60	0	0	3-LANE (2 ROWS RPM)	100% REMOVAL			30
	BUSINESS 51 NB	MACON	U.S. 51 TO GARFIELD	1.47	то	2.47	60	0	0	4-LANE (3 ROWS RPM)	100% REMOVAL			198
11	BUSINESS 51 NB	MACON	GARFIELD TO STUART STREET	2.47	TO	2.77	80	0	O	4-LANE (3 ROWS RPM)	100% REMOVAL			70
	BUSINESS 51 NB	MACON	STUART STREET TO GRAND AVENUE	2.77	то	2.98	80	0	D	4-LANE (3 ROWS RPM)	100% REMOVAL			45
	BUSINESS 51 NB	MACON	GRAND AVENUE TO BEGIN 4-LANE - WATER STREET ON RAMP	2.98	TO	3.20	80	0	0	4-LANE (3 ROWS RPM)	100% REMOVAL			45
	BUSINESS 51 NB	MACON	BEGIN 4-LANE - WATER STREET ON RAMP TO U.S. 36 (ELDORADO) - END IDOT MAINTENANCE	3.20	то	3.61		0	0	END 3-LANE (2 ROWS RPM)	100% REMOVAL	Ball second		60
	BUSINESS 51 NB	MACON	MAINTAINED BY CITY (JURISDICTIONAL TRANSFER)	3.61	то	4.72				NOT IDOT MAINTAINED	N/A			
	BUSINESS 51 NB	MACON	BEGIN IDOT MAINT (CLEVELAND AVE.) TO ELWIN RD. S. OF 51 BYPASS	4.72	то	8.65	80	0	0	2-LANE (1 ROW RPM)	100% REMOVAL			272
	THEFT.	111111	the best which the set of the			TUT	111111	CHI TH		A CONTRACT OF CONTRACT	111111111	C. C		Children and Child
	BUSINESS 51 SB	MACON	ASH STREET TO MOUND ROAD	0.00	то	0.49	80	0	0	MAIN LINE 2-LANE	100% REMOVAL	an a		33
	BUSINESS 51 SB	MACON	MOUND ROAD TO 3 LANE (51 SPLIT)	0.49	то	1.24	80	0	0	BEGIN 3-LANE (2 ROWS RPM)	100% REMOVAL			100
	BUSINESS 51 SB	MACON	3 LANE (51 SPLIT) TO U.S. 48	1.24	то	1.52	80	0	0	3-LANE (2 ROWS RPM)	100% REMOVAL			40
- 5	BUSINESS 51 SB	MACON	U.S. 48 TO MCKINLEY	1.52	то	2.01	80	0	0	3-LANE (2 ROWS RPM)	100% REMOVAL			66
	BUSINESS 51 SB	MACON	MCKINLEY TO GARFIELD	2.01	то	2.52	80	0	0	3-LANE (2 ROWS RPM)	100% REMOVAL			68
	BUSINESS 51 SB	MACON	GARFIELD TO GRAND AVENUE	2.52	то	3.02	80	0	0	3-LANE (2 ROWS RPM)	100% REMOVAL			66
	BUSINESS 51 SB	MACON	GRAND AVENUE TO MARIETTA	3.02	то	3.28	80	0	0	3-LANE (2 ROWS RPM)	100% REMOVAL			36
	BUSINESS 51 SB	MACON	MARIETTA TO GREEN	3.28	то	3.45	80	D	0	3-LANE (2 ROWS RPM)	100% REMOVAL			24
	BUSINESS 51 SB	MACON	GREEN TO U.S. 36 (ELDORADO) - END IDOT MAINENANCE	3.45	то	3.65		0	0	3-LANE (2 ROWS RPM)	100% REMOVAL			26
	BUSINESS 51 SB	MACON	MAINTAINED BY CITY (JURISDICTIONAL	3.65	то	4.60				MAINTANED BY CITY				
11	BUSINESS 51 SB	MACON	TRANSFER) RAILROAD UNDERPASS TO 105 SPLIT	4.60		4.75	80	0	0	BEGIN 3-LANE (2 ROWS RPM)	N/A 100% REMOVAL			20
	BUSINESS 51 SB	MACON	105 SPLIT TO 105 ON RAMP GORE	4.75		4.85	80	0	0	2-LANE	100% REMOVAL			19
3	BUSINESS 51 SB	MACON	105 ON RAMP GORE TO BEGIN 2-LANE BRIDGE	4.85		4.95	80	0	0	3-LANE (2 ROWS RPM)	100% REMOVAL			14
9	BUSINESS 51 SB	MACON	BEGIN 2-LANE BRIDGE TO SPLIT LANES AND	4.95		5.22	60	0	0	2-LANE	100% REMOVAL			
2	BUSINESS 51 SB	MACON	GORE @ 105 WEST SPLIT @ 105 WEST TO ELWIN ROAD S. OF 51	5.22		8,65	60	0	0	2-LANE MAINLINE				18
3	BUSINESS 51	MACON	BYPASS MARYLAND HEIGHTS (LT CENTER)	-							100% REMOVAL			26
đ	BUSINESS 51	MACON		0.11	-	******		0	0	NB AND SB TURN LANES	100% REMOVAL			12
	BUSINESS 51			0.21	•			0	0	NB AND SB TURN LANES	100% REMOVAL			12
3		MACON		0.36	•	******		0	0	NB AND SB TURN LANES	100% REMOVAL			16
	BUSINESS 51	MACON	MOUND ROAD (LT AND RT ALL N. AND S. TURNS)	0.49	-	*****		0	0	NB AND SB TURN LANES	100% REMOVAL			40
	BUSINESS 51	MACON	RONALD DRIVE (LT CENTER) SB ONLY	0.63	•			0	O	SB TURN LANE ONLY	100% REMOVAL			6
	BUSINESS 51	MACON	N. COURT AND KAREN (LT CENTER)	0.72	•			0	O	NB AND SB TURN LANES	100% REMOVAL			12

MODELMAMES

•NOTE: WHEN REFERRING TO "OUANTITY (REMOVE AND REPLACE)", THE REFLECTOR AND CASTING QUANTITY IS INCLUDED WITHIN THIS CALCULATION. THIS IS FOR THE INSTALLATION OF THE NEW CASTING COMPLETE WITH REFLECTOR.

USER NAME - SUSERS	DESIGNED -	REVISED			F.A.P/S SECTION	COUNTY TOTAL SHEET
	DRAWN -	REVISED	STATE OF ILLINOIS	SCHEDULE OF QUANTITIES		SHEETS NO.
PLOT SCALE = SSCALES	CHECKED -	REVISED -	DEPARTMENT OF TRANSPORTATION		VAR D-7 REFLECTOR REFL 20-22B	CONTRACT NO 46540
 PLOT DATE = SDATES	DATE -	REVISED -		SCALE SHEET 9 OF 13 SHEETS STA TO STA.		PROJECT

LOC #	ROUTE	COUNTY	LOCATION	MILEP	OST	SPACING	REFLECT		NOTES	PROPOSED NOTES		REMOVE AND LACE)	100% REMOVAL ONLY
		ļ		FROM	то	<u> </u>	WHITE	YELLOW			WHITE	YELLOW	FULL REMOVAL
-	BUSINESS 51	MACON	EMERSON DRIVE (LT CENTER)	0.95 -			0	0	NB AND SB TURN LANES	100% REMOVAL			12
	BUSINESS 51	MACON	NO NAME CROSSOVER	1.21 -	******	delawarana de	0	0	SB TURN LANE ONLY	100% REMOVAL			4
	BUSINESS 51	MACON	U.S. 48 LT AND RT	1.52 -			0	0	SB TURN LANE ONLY	100% REMOVAL	********		12
	BUSINESS 51	MACON	GRAND AVENUE LT TURN	2.98 -	******	******	0	0	SB TURN LANE ONLY	100% REMOVAL			6
	BUSINESS 51	MACON	U.S. 36 LT AND RT	3.61 -			0	0	SB TURN LANE ONLY	100% REMOVAL			16
	BUSINESS 51	MACON	NORTH STREET RT TURN (MAINTAINED BY CITY)	3.69 -					MAINTANED BY CITY	N/A			*******
	BUSINESS 51	MACON	DECATUR STREET RT AND LT (MAINTAINED BY CITY)	4.22 -	******	-			MAINTANED BY CITY	N/A		•••••	
	BUSINESS 51	MACON	105 RT AND LT TURN (1ST DRIVE AND SOUTHLAND)	5.41 -			0	0	NB AND SB TURN LANES	100% REMOVAL	********		12
	BUSINESS 51	MACON	FIRE STATION LT	5.50 -		******	C	0	SB TURN LANE ONLY	100% REMOVAL			6
	BUSINESS 51	MACON	MEDIAL DRIVE (LT CENTER)	5.60 -	******		0	0	NB AND SB TURN LANES	100% REMOVAL			12
	BUSINESS 51	MACON	IMBODEN DRIVE (LT CENTER)	6.00 -			C	D	NB AND SB TURN LANES	100% REMOVAL			12
	BUSINESS 51	MACON	NO NAME TURN AROUND (LT CENTER)	6.28 -			0	0	NB AND SB TURN LANES	100% REMOVAL			12
	BUSINESS 51	MACON	ROTARY PARK (LT CENTER)	6.61 -			0	O	NB AND SB TURN LANES	100% REMOVAL			12
	BUSINESS 51	MACON	WEST GROVE (LT CENTER)	6.87 -			0	0	NB AND SB TURN LANES	100% REMOVAL			12
	BUSINESS 51	MACON	NO NAME (SB LT ONLY)	7.25 -	*****	******	0	0	SB TURN LANE ONLY	100% REMOVAL			6
11	BUSINESS 51	MACON	DOWNING (SB LT ONLY)	7.43 -			O	0	SB TURN LANE ONLY	100% REMOVAL	********		6
ľ	BUSINESS 51	MACON	GILEAD (LT CENTER)	7.89 -	•••••		0	0	NB AND SB TURN LANES	100% REMOVAL			12
-	BUSINESS 51	MACON	U.S. 51 BYPASS NB ON RAMP (SB LT ONLY)	8.02 -			D	D	SB TURN LANE ONLY	100% REMOVAL			6
-	BUSINESS 51	MACON	U.S. 51 BYPASS SB ON RAMP (SB LT ONLY)	8.33 -	******		0	0	SB TURN LANE ONLY	100% REMOVAL			6
-	BUSINESS 51	MACON	BEGIN YELLOW ELWIN RD GORE (CENTER LANE)	8.48 -	******		0	D		100% REMOVAL			48
-	BUSINESS 51	MACON	ELWIN ROAD LT TURN (SB ONLY)	8,65 -			O	D	SB TURN LANE ONLY	100% REMOVAL			6
-	BUSINESS 51	MACON	NB 51 TURN LANES 1ST DRIVE AND SOUTHLAND (LT AND RT TURN LANES)	5.41 -		•••••	0	0	NB TURN LANES ONLY	100% REMOVAL			12
-	BUSINESS 51	MACON	WEST 105 LT TURN (NB ONLY)	5.40 -	******		0	0	NB TURN LANE ONLY	100% REMOVAL			4
ŀ	BUSINESS 51	MACON	CLEVELAND STREET GORE (105 ON RAMP) LT LANE	4.72 -			0	0	NB TURN LANE ONLY	100% REMOVAL			6
ŀ	BUSINESS 51	MACON	U.S. 36 LT AND RT TURN	3.61 -	******				MAINTAINED BY CITY	N/A			
ŀ	BUSINESS 51	MACON	GRAND AVENUE LT AND RT TURN	2.98 -			0	0	NB TURN LANES ONLY	100% REMOVAL	********		10
-	BUSINESS 51	MACON	DIVISION STREET GORE	2.77 -	******		0	0	NB ONLY	100% REMOVAL			8
-	BUSINESS 51	MACON	IL 48 RT AND LT TURN	1.52 •			0	D	NB TURN LANES ONLY	100% REMOVAL			18
-	BUSINESS 51	MACON	BRETTWOOD VILLAGE RT TURN	1.33 -			0	0	NB TURN LANE ONLY	100% REMOVAL			4
F	BUSINESS 51	MACON	GOODYEAR LT TURN	1.33 -			0	0	NB TURN LANE ONLY	100% REMOVAL			
-	BUSINESS 51	MACON	NO NAME CROSS OVER LT TURN ONLY	1.21 -			0	0	NB TURN LANE ONLY	100% REMOVAL			6
		1				TOTALS:	635	0		· · · · · · · · · · · · · · · · · · ·	629	0	2510
-								-				_	
Ĺ			ROUTE REFLECTOR 1	TOTALS (W	HITE ANI	D YELLOW):	63	50	ROUTE TOTALS	(WHITE AND YELLOW):	6	29	2510
JTE 51	ES:		•NOTE: WHEN REFI	ERRING 1 THIS CA	TO "OU	ANTITY (TION. TH	REMOVE	AND RE	PLACE)", THE REF INSTALLATION OF	LECTOR AND CAST THE NEW CASTIN	ING QUAN IG COMPLE	TITY IS TE WITH	
SĪN	NESS !		REFLECTOR.										
	USER MAHE = SUSERS PLOT SCALE = SSCALES PLOT DATE = SDATES		DESIGNED REVISED DRAWN REVISED CHECKED REVISED DATE REVISED		DEP	STATE PARTMENT O	OF ILLINOI F TRANSP		SCALE: SHEET	SCHEDULE OF QUANTITIES	TO STA.	F.A.P/S RTE, VAR D-7 I	SECTION COUNTY REFLECTOR REPL 20-228 VARIOUS CONTRA LILLINOIS FED. NO PROJECT

LOC #	ROUTE	COUNTY	LOCATION	MIL	EPOST	SPACING			NOTES	PROPOSED NOTES		REMOVE AND LACE)	100% REMOVAL ONLY
		ļ		FROM	то		WHITE	YELLOW			WHITE	YELLOW	FULL REMOVAL
	BUSINESS 51	MACON	EMERSON DRIVE (LT CENTER)	0.95			0	0	NB AND SB TURN LANES	100% REMOVAL			12
	BUSINESS 51	MACON	NO NAME CROSSOVER	1.21	• •••••		0	0	SB TURN LANE ONLY	100% REMOVAL			4
	BUSINESS 51	MACON	U.S. 48 LT AND RT	1.52			C	C	SB TURN LANE ONLY	100% REMOVAL	********		12
	BUSINESS 51	MACON	GRAND AVENUE LT TURN	2,98	-	*******	C	0	SB TURN LANE ONLY	100% REMOVAL			6
	BUSINESS 51	MACON	U.S. 36 LT AND RT	3.61			0	0	SB TURN LANE ONLY	100% REMOVAL			16
	BUSINESS 51	MACON	NORTH STREET RT TURN (MAINTAINED BY CITY)	3.69					MAINTANED BY CITY	N/A			*******
	BUSINESS 51	MACON	DECATUR STREET RT AND LT (MAINTAINED BY CITY)	4.22	• •••••	******			MAINTANED BY CITY	N/A		******	
	BUSINESS 51	MACON	105 RT AND LT TURN (1ST DRIVE AND SOUTHLAND)	5.41	•		C	C	NB AND SB TURN LANES	100% REMOVAL			12
	BUSINESS 51	MACON	FIRE STATION LT	5.50			C	0	SB TURN LANE ONLY	100% REMOVAL			6
Ĩ	BUSINESS 51	MACON	MEDIAL DRIVE (LT CENTER)	5.60	• •••••		0	0	NB AND SB TURN LANES	100% REMOVAL			12
Ĩ	BUSINESS 51	MACON	IMBODEN DRIVE (LT CENTER)	6.00	•		0	Ū	NB AND SB TURN LANES	100% REMOVAL	********		12
	BUSINESS 51	MACON	NO NAME TURN AROUND (LT CENTER)	6.28	• •••••		0	C	NB AND SB TURN LANES	100% REMOVAL			12
-	BUSINESS 51	MACON	ROTARY PARK (LT CENTER)	6.61	• •••••		0	0	NB AND SB TURN LANES	100% REMOVAL			12
	BUSINESS 51	MACON	WEST GROVE (LT CENTER)	6.87	۰		C	C	NB AND SB TURN LANES	100% REMOVAL			12
ľ	BUSINESS 51	MACON	NO NAME (SB LT ONLY)	7.25	• •••••		0	0	SB TURN LANE ONLY	100% REMOVAL			6
11	BUSINESS 51	MACON	DOWNING (SB LT ONLY)	7.43	•		C	D	SB TURN LANE ONLY	100% REMOVAL			6
ľ	BUSINESS 51	MACON	GILEAD (LT CENTER)	7.89	• •••••	-	0	0	NB AND SB TURN LANES	100% REMOVAL			12
-	BUSINESS 51	MACON	U.S. 51 BYPASS NB ON RAMP (SB LT ONLY)	8.02	•		O	D	SB TURN LANE ONLY	100% REMOVAL			6
-	BUSINESS 51	MACON	U.S. 51 BYPASS SB ON RAMP (SB LT ONLY)	8.33			0	0	SB TURN LANE ONLY	100% REMOVAL			6
-	BUSINESS 51	MACON	BEGIN YELLOW ELWIN RD GORE (CENTER LANE)	8.48	• •••••		0	0		100% REMOVAL			48
-	BUSINESS 51	MACON	ELWIN ROAD LT TURN (SB ONLY)	8,65			O	0	SB TURN LANE ONLY	100% REMOVAL	******		6
-	BUSINESS 51	MACON	NB 51 TURN LANES 1ST DRIVE AND SOUTHLAND (LT AND RT TURN LANES)	5.41			0	0	NB TURN LANES ONLY	100% REMOVAL			12
ŀ	BUSINESS 51	MACON	WEST 105 LT TURN (NB ONLY)	5.40	• •••••		0	0	NB TURN LANE ONLY	100% REMOVAL			4
-	BUSINESS 51	MACON	CLEVELAND STREET GORE (105 ON RAMP) LT LANE	4.72			0	0	NB TURN LANE ONLY	100% REMOVAL			6
-	BUSINESS 51	MACON	U.S. 36 LT AND RT TURN	3.61	• •••••				MAINTAINED BY CITY	N/A			
-	BUSINESS 51	MACON	GRAND AVENUE LT AND RT TURN	2.96			C	C	NB TURN LANES ONLY	100% REMOVAL			10
-	BUSINESS 51	MACON	DIVISION STREET GORE	2.77	• •		0	0	NB ONLY	100% REMOVAL			
-	BUSINESS 51	MACON	IL 48 RT AND LT TURN	1.52	• ••••••		0	C	NB TURN LANES ONLY	100% REMOVAL			- 18
ŀ	BUSINESS 51	MACON	BRETTWOOD VILLAGE RT TURN	1.33			0	0	NB TURN LANE ONLY	100% REMOVAL			4
ŀ	BUSINESS 51	MACON	GOODYEAR LT TURN	1.33	• •••••		0	0	NB TURN LANE ONLY	100% REMOVAL			
-	BUSINESS 51	MACON	NO NAME CROSS OVER LT TURN ONLY	1.21			0	0	NB TURN LANE ONLY	100% REMOVAL			6
					ROU	E TOTALS:	635	0			629	0	2510

 USER NAME - SUSERS	DESIGNED	REVISED -			F.A.P/S SECTION COUNTY TOTAL SHEET
	DRAWN	REVISED -	STATE OF ILLINOIS	SCHEDULE OF QUANTITIES	VAR D.7 REFLECTOR REPL 20.228 VARIOUS 24 16
PLOT SCALE - SSCALES	CHECKED -	REVISED	DEPARTMENT OF TRANSPORTATION		CONTRACT NO. 46540
 PLOT DATE + SDATES	DATE	REVISED -		SCALE SHEET 11 OF 11 SHEETS STA TO STA	ILLINOIS FED. AID PROJECT

•NOTE: WHEN REFERRING TO "QUANTITY (REMOVE AND REPLACE)", THE REFLECTOR AND CASTING QUANTITY IS INCLUDED WITHIN THIS CALCULATION. THIS IS FOR THE INSTALLATION OF THE NEW CASTING COMPLETE WITH REFLECTOR.

ROUTES: US 36

LOC #	ROUTE	COUNTY	LOCATION	M	ILEPO	ST	SPACING		ECTOR	NOTES	PROPOSED NOTES	(REMO	NTITY VE AND LACE)	100% REMOVAL ONLY
				FROM		то		WHITE	YELLOW			WHITE	YELLOW	FULL REMOVAL
	U.S. 36	MACON	900' WEST OF WYCKLES ROAD (PAVING JOINT) TO WYCKLES ROAD	9.86	то	10.01		18	0	PAVING JOINT TO WEST OF WYCKLES	10% REMOVE AND REPLACE	2	0	
	U.S. 36	MACON	WYCKLES ROAD TURN LANES LEFT AND RIGHT		то			31	0	TURN LANES ONLY	10% REMOVE AND REPLACE	4	0	
	U.S. 36	MACON	WYCKLES ROAD TO PARKWAY CROSSING DRIVE	10.01	то	10.38		153	0		10% REMOVE AND REPLACE	17	0	*****
	U.S. 36	MACON	PARKWAY CROSSING DRIVE	10.38	то	10.76		21	0	TURN LANES ONLY	10% REMOVE AND REPLACE	3	0	
12	U.S. 36	MACON	SUNNYSIDE ROAD LEFT TURN LANES		то	******		14	0	TURN LANES ONLY	10% REMOVE AND REPLACE	2	Ð	
	U.S. 36	MACON	TURN LANES AND GORE AREA AT MOFFET LANE	10.76	to	11.28		14	88	TURN LANES ONLY	10% REMOVE AND REPLACE	2	10	
	U.S. 36	MACON	MOFFET LANE TO WEST OF IL 48 /ELDORADO STREET (PAVING JOINT)	11.28	то	12.78	80	198	41		10% REMOVE AND REPLACE	22	5	
	U.S. 36	MACON	CHURCH STREET TO U.S. 51 SB (MAIN STREET)	13.90	то	13.96		14	13	INCLUDES ALL TURN LANES	25% REMOVE AND REPLACE	5	5	•
	U.S. 36	MACON	U.S. 51 SB (MAIN STREET) TO JASPER STREET	13.96	то	14.79		243	109	INCLUDES ALL TURN LANES	25% REMOVE AND REPLACE	81	37	
	U.S. 36	MACON	JASPER STREET TO PAVING JOINT WEST OF 19TH STREET	14.79	то	15.30		41	81	INCLUDES ALL TURN LANES	25% REMOVE AND REPLACE	14	27	************************
					ROL	ЛЕ ТО	DTALS:	747	332		ROUTE TOTALS:	152	84	0
			ROUTE REFLECTOR TOTA	LS (WI	HITE /	AND Y	ELLOW):	1,	079	ROUTE TOT.	ALS (WHITE AND YELLOW):	2	36	0

LOC #	ROUTE	COUNTY	LOCATION	MILI	EPOS	т	SPACING		FOR ONLY NTITY	NOTES	PROPOSED NOTES	QUANTITY AND RE	•	100% REMOVAL ONLY
				FROM		то		WHITE	YELLOW			WHITE	YELLOW	FULL REMOVAL
13	FAS 8642	MOULTRIE	START AT IL 32 TO COLES CO. LINE (BRUCE FINDLAY ROAD)	0.50	то	4.50	80	0	0	SINGLE YELLOW 100% REMOVAL				264
LOC #														
14	FAS 8677	COLES	ASHMORE TO OAKLAND	8.17	то	0.00	80	O	270	STOPS AT SOUTH END OF OAKLAND PAVEMENT JOINT	50% REMOVE AND REPLACE	o	270	
				E	ROU	TE T	OTALS:	0	270	ROUTE TOTALS		0	270	264
	ROUTE REFLECTOR TOTALS (WHITE AND YELLOW):				2	70	ROUTE TOTA	ROUTE TOTALS (WHITE AND YELLOW		0	264			

•NOTE: WHEN REFERRING TO "QUANTITY (REMOVE AND REPLACE)", THE REFLECTOR AND CASTING QUANTITY IS INCLUDED WITHIN THIS CALCULATION. THIS IS FOR THE INSTALLATION OF THE NEW CASTING COMPLETE WITH REFLECTOR.



USER NAME - SUSERS	DESIGNED -	REVISED -			F.A.P/S SECTION COUNTY TOTAL SHEET
	DRAWN -	REVISED -	STATE OF ILLINOIS	SCHEDULE OF QUANTITIES	RTE: SECTION COUNTY SHEETS NO.
PLOT SCALE = \$SCALES	CHECKED	REVISED	DEPARTMENT OF TRANSPORTATION		CONTRACT NO 45540
PLOT DATE = \$DATE\$	DATE -	REVISED -	·····	SCALE: SHEET 12 OF 13 SHEETS STA TO STA.	ALLINOIS FED. ALD PROJECT

RODEL SHODELWAHES

-

USER NAME = SUSERS	DESIGNED -	REVISED			F.A.P/S SECTION COUNTY TOTAL SHEET
	DRAWN -	REVISED -	STATE OF ILLINOIS	SCHEDULE OF QUANTITIES	VAB D-7 REFLECTOR REPL 20-228 VARIOUS 24 18
PLOT SCALE = \$SCALES	CHECKED	REVISED -	DEPARTMENT OF TRANSPORTATION		CONTRACT NO. 46540
PLOT DATE = SDATES	DATE	REVISED		SCALE: SHEET 13 OF 13 SHEETS STA TO STA	ILLINOIS FED ALD PROJECT

SHODELNAHE

LOC #	ROUTE	COUNTY	LOCATION	MILE	POST	SPACING	ONLY Q	ECTOR UANTITY WAY)	QUANT	TOR ONLY TITY (ONE /AY)	NOTES	PROPOSED NOTES	QUANTITY AND RI	Y (REMOVE EPLACE)	QUANTITY (F	REMOVE AND RAMPS ONLY)	100% REMOVAL ONLY
				FROM	то	1	WHITE	YELLOW	W/R	Y/R			WHITE	YELLOW	WHITE/RED	YELLOW/RED	FULL REMOVAL
	1-72	MACON	SANGAMON CO. LINE TO PAVING JOINT @ MP 140.61 NEAR BRIDGE - WB	124.29 1	io 140.61	80	1,077	0	0	0	DOUBLE MHITE @ 80' WB	50% REMOVE AND REPLACE	1078	o			1
	1-72	MACON	SANGAMON CO. LINE TO PAVING JOINT @ MP 140.61 NEAR BRIDGE - EB	124.29 T	îO 140.61	80	1,077	0	0	0	DOUBLE WHITE @ 80' EB	50% REMOVE AND REPLACE	1078	0			
	1-72	MACON	PAVING JOINT @ MP 140.61 TO PAVING JOINT (JUST SOUTH OF FRIENDS CREEK) @ MP 151.51 (NEWER SECTION OF PAVEMENT) - WB	140.61 1	°O 151.51	80	1,295	0	0	O	DOUBLE MHILE @ 80, MB	10% REMOVE AND REPLACE	144	0		5******	
	I-72	MACON	PAVING JOINT @ MP 140.61 TO PAVING JOINT(JUST SOUTH OF FRIENDS CREEK) @ MP 151.51 (NEWER SECTION OF PAVEMENT) - EB	140.61 T	TO 151,51	80	1,295	0	0	D	DOUBLE WHITE @ 80' EB	10% REMOVE AND REPLACE	144	0		66866668	
	1.72	MACON	EXIT 128 - WB	т т	ro	VAR.			D	8	WB OFF RAMPS ONLY	100% WHITE REMOVAL ONLY; 50% REMOVE AND REPLACE YELLOW				9	38
	1-72	MACON	EXIT 128 - EB	т — т	°O	VAR.			o	8	EB OFF RAMPS ONLY	100% WHITE REMOVAL ONLY; 50% REMOVE AND REPLACE YELLOW		C	And a second second	9	52
	1-72	MACON	EB I-72 - SB U.S. 51 OFF RAMP (3RD LANE ON DRIVING LANE SIDE)	132.28 T	O 133.00	80	72	0	0	O	DOUBLE WHITE @ 80' (3RD LANE ONLY)	25% REMOVE AND REPLACE	24	0		*******	
	1-72	MACON	WB I-72 - END OF U.S. 51 NB BYPASS (3RD LANE ON PASSING LANE SIDE)	132.75 T	°O 133.28	80	52	0	0	0	DOUBLE WHITE @ 80' (3RD LANE ONLY)	25% REMOVE AND REPLACE	18	0			
15	1.72	MACON	WB I-72 - START OF U.S. 51 SB BYPASS (3RD LANE ON PASSING LANE SIDE)	133.75 T	°O 134.41	80	66	o	o	0	DOUBLE WHITE @ 80' (3RD LANE ONLY)	25% REMOVE AND REPLACE	22	0			
	1-72	MACON	EB I-72 - NB U.S. 51 ON RAMP (3RD LANE ON DRIVING LANE SIDE)	133.83 T	°O 134,36	80	52	0	o	0	DOUBLE WHITE @ 80' (3RD LANE ONLY)	25% REMOVE AND REPLACE	18	0			
	1-72	MACON	WB 1-72 3RD LANE SECTION ON DRIVING LANE SIDE	137.63 T	O 139.00	80	0	D	O	D	DOUBLE WHITE @ 80' (3RD LANE ONLY)	100% REMOVAL ONLY					100
	1-72	MACON	EXIT 138 - WB	т —	·····	VAR.			0	9	WB OFF RAMPS ONLY	100% WHITE REMOVAL ONLY; 50% REMOVE AND REPLACE YELLOW	*******		0	9	44
	1-72	MACON	EXIT 138 - EB	T	ro	VAR.			20	13	EB OFF RAMPS ONLY	50% REMOVE AND REPLACE			20	14	
	1-72	MACON	EXIT 141A - WB	1	ʻo	VAR.			36	32	WB OFF RAMPS ONLY; ON RAMP ON US 51 LIST	10% REMOVE AND REPLACE			4	4	*******
	I-72	MACON	EXIT 141A - EB	T	°0	VAR.	601444	årer i men in	46	12	EB OFF RAMPS ONLY; ON RAMP ON US 51 LIST	10% REMOVE AND REPLACE	*****	668669	6	2	
	1-72	MACON	EXIT 141B - WB	1	·o	VAR.	******		52	11	WB OFF RAMPS ONLY; ON RAMP ON US 51 LIST	10% REMOVE AND REPLACE	distantes		6	2	
	1-72	MACON	EXIT 141B - EB	т	· · · · ·	VAR.			33	23	EB OFF RAMPS ONLY; ON RAMP ON US 51 LIST	10% REMOVE AND REPLACE			4	3	
	1-72	MACON	EXIT 144 - WB	<u> </u>	····· 0·	VAR.			48	16	WB OFF RAMPS ONLY	10% REMOVE AND REPLACE			6	2	
	1-72	MACON	EXIT 144 - EB	1	°O	VAR.			40	32	EB OFF RAMPS ONLY	10% REMOVE AND REPLACE			5	4	
	1-72	MACON	EXIT 150 - WB	T	····· 0	VAR.			0	0	WB OFF RAMPS ONLY	100% REMOVE AND REPLACE			48	15	
	1.72	MACON	EXIT 150 - EB	T		VAR.			0	0	EB OFF RAMPS ONLY	100% REMOVE AND REPLACE			50	14	
						OTALS:	4,986	0	275	164		ROUTE TOTALS:	2526	0	149	87	234
	<u> </u>		ROUTE REFLECTOR TOTAL			-	· · · ·	986	1	139	ROUTE TOT	ALS (WHITE AND YELLOW)	1	526		36	234
			REFLE	CTOR TO	<u>OTAL (O</u>	<u>NE WAY):</u>	;	5,	425			ROUTE TOTALS	= 		2762		234
RO I -	UTE 72		• NOTE: V THIS CAL	WHEN R CULAT	ION.	ING TO THIS I	"OUA S FOR	NTITY	(REMO	OVE AND) REPLACE)", THE REF N OF THE NEW CASTING	LECTOR AND CASTING COMPLETE WITH REF	OUANT	ITY IS) WITHIN	101

LOC #	ROUTE	COUNTY		TOR ONLY		(REMOVE PLACE)	100% REMOVAL ONLY	LOC #	RO
			WHITE	YELLOW	WHITE	YELLOW	FULL REMOVAL		
1	IL 105		619	644	524	544	0	3	IL
4	IL 48		648	926	207	250	768	5	IL
9	IL 121	MACON	411	279	4	84	307	8	IL
11	51	MACON	635	0	629	0	2510	10	US
12	US 36		747	332	152	84	0		TOT
15	I-72		5,261	164	2675	87	234		
	TOTALS		8321	2345	4191	1049	3819		
			1	0666	52	40	3819		

LOC #	ROUTE	COUNTY	REFLECTOR ONLY QUANTITYQUANTITY100% AND REPLACE)		AND REPLACE)		100% REMOVAL ONLY
			WHITE	YELLOW	WHITE	YELLOW	FULL REMOVAL
3	IL 32		138	276	16	32	0
5	IL 128	SHELBY	0	200	0	67	909
8	IL 16	JHELDY	66	840	48	698	0
10	US 45		0	355	0	0	0
	TOTALS		204	1671	64	797	909
			1875 861			61	909

LOC #	ROUTE	COUNTY		REFLECTOR ONLY QUANTITY		(REMOVE PLACE)	100% REMOVAL ONLY	
			WHITE	YELLOW	WHITE	YELLOW	FULL REMOVAL	
2	IL 133		0	142	0	427	0	
3	IL 32		122	657	186	726	566	
5	IL 128	MOULTRIE	0	0	0	0	637	
9	IL 121		27	531	3	335	579	
13	FAS 8642		0	0	0	0	264	
	TOTALS		149	1330	189	1488	2046	
			1	479	16	77	2046	

LOC #	ROUTE	COUNTY		TOR ONLY	QUANTITY AND RE		100% REMOVAL ONLY
			WHITE	YELLOW	WHITE	YELLOW	FULL REMOVAL
6	IL 130		3	240	21	372	0
9	IL 121	CUMBERLAND	38	779	26	510	75
10	US 45		68	361	18	327	0
	TOTALS		109	1380	65	1209	75
			1	489	1274		75

LOC #	ROUTE	COUNTY			QUANTITY AND RE		100% REMOVAL ONLY
			WHITE	YELLOW	WHITE	YELLOW	FULL REMOVAL
2	IL 133		0	322	0	80	0
6	IL 130		57	1,104	38	803	0
7	<u>IL 49</u>		0	0	0	330	0
8	IL 16	COLES	456	813	520	909	0
9	IL 121		0	0	0	0	45
10	US 45		84	239	570	1,359	274
14	FAS 8677		0	270	0	270	0
	TOTALS		597	2748	1128	3751	319
	_		3	345	48	79	319

LOC #	ROUTE	COUNTY		TOR ONLY		(REMOVE PLACE)	100% REMOVAL ONLY	
			WHITE	YELLOW	WHITE	YELLOW	FULL REMOVAL	
3	IL 32	EFFINGHAM	0 0		0	0	1502	
	TOTALS		0	0	0	0	1502	
			0		(0	1502	

10

•NOTE: WHEN REFERRING TO "OUANTITY (REMOVE AND REPLACE)", THE REFLECTOR AND CASTING QUANTITY IS INCLUDED WITHIN THIS CALCULATION. THIS IS FOR THE INSTALLATION OF THE NEW CASTING COMPLETE WITH REFLECTOR.

USER NAME - SUSERS	DESIGNED -	REVISED -							F.A.P/S	SECTION	COUNTY TO	IOTAL SHEET	
	DRAWN -	REVISED -	STATE OF ILLINOIS			FINAL	. QUAN	VTITIES		VAR	D-7 REFLECTOR REPL 20-228	VARIOUS	74 19
PLOT SCALE = \$SCALES	CHECKED -	REVISED -	DEPARTMENT OF TRANSPORTATION									CONTRACT N	46540
PLOT DATE - \$DATE\$	DATE -	REVISED -		SCALE	SHEET 1	OF 2	SHEE	TS STA	TO STA.		ILLINOIS FED AID	PROJECT	

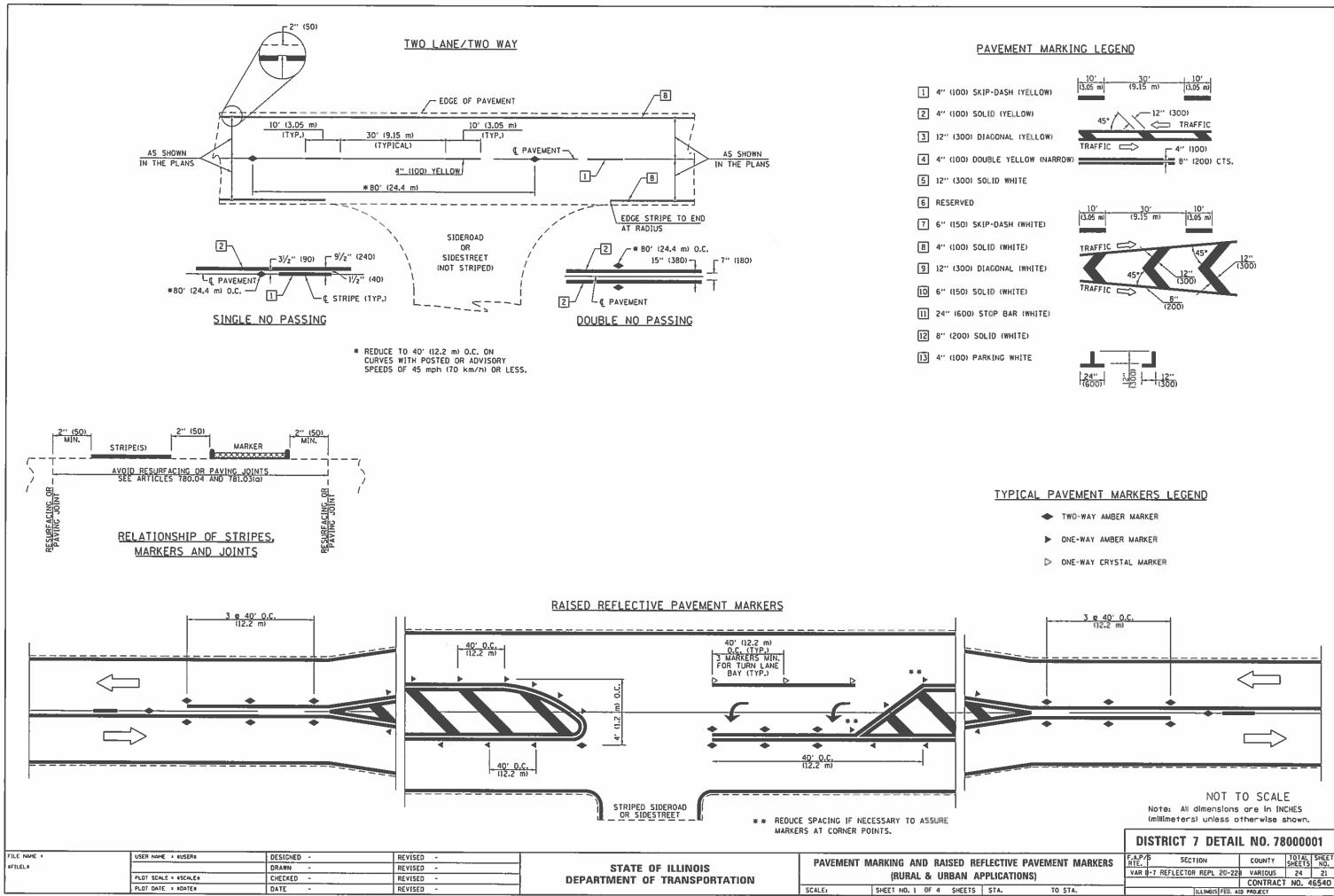
ALL COUNTY TOTAL	<u>s</u>	r	
COUNTY	REFLECTOR ONLY QUANTITY	QUANTITY (REMOVE AND REPLACE)	100% REMOVAL ONLY (NO REPLACEMENT)
	TOTAL	TOTAL	TOTAL
MACON	10666	5240	3819
MOULTRIE	1479	1677	2046
COLES	3,345	4,879	319
SHELBY	1875	861	909
CUMBERLAND	1489	1274	75
EFFINGHAM	0	0	1502
TOTALS	18854	13931	8670

ALL CONTRACT TOTA	LS		
COUNTY	RRPM (NEW CASTINGS) 78100100	REPLACEMENT REFLECTORS 78100300	MARKER REMOVAL 78300200
	TOTAL	TOTAL	TOTAL
MACON	5240	10666	9059
MOULTRIE	1677	1479	3723
COLES	4879	3345	5198
SHELBY	861	1875	1770
CUMBERLAND	1274	1489	1349
EFFINGHAM	0	0	1502
TOTALS	13931	18854	22601

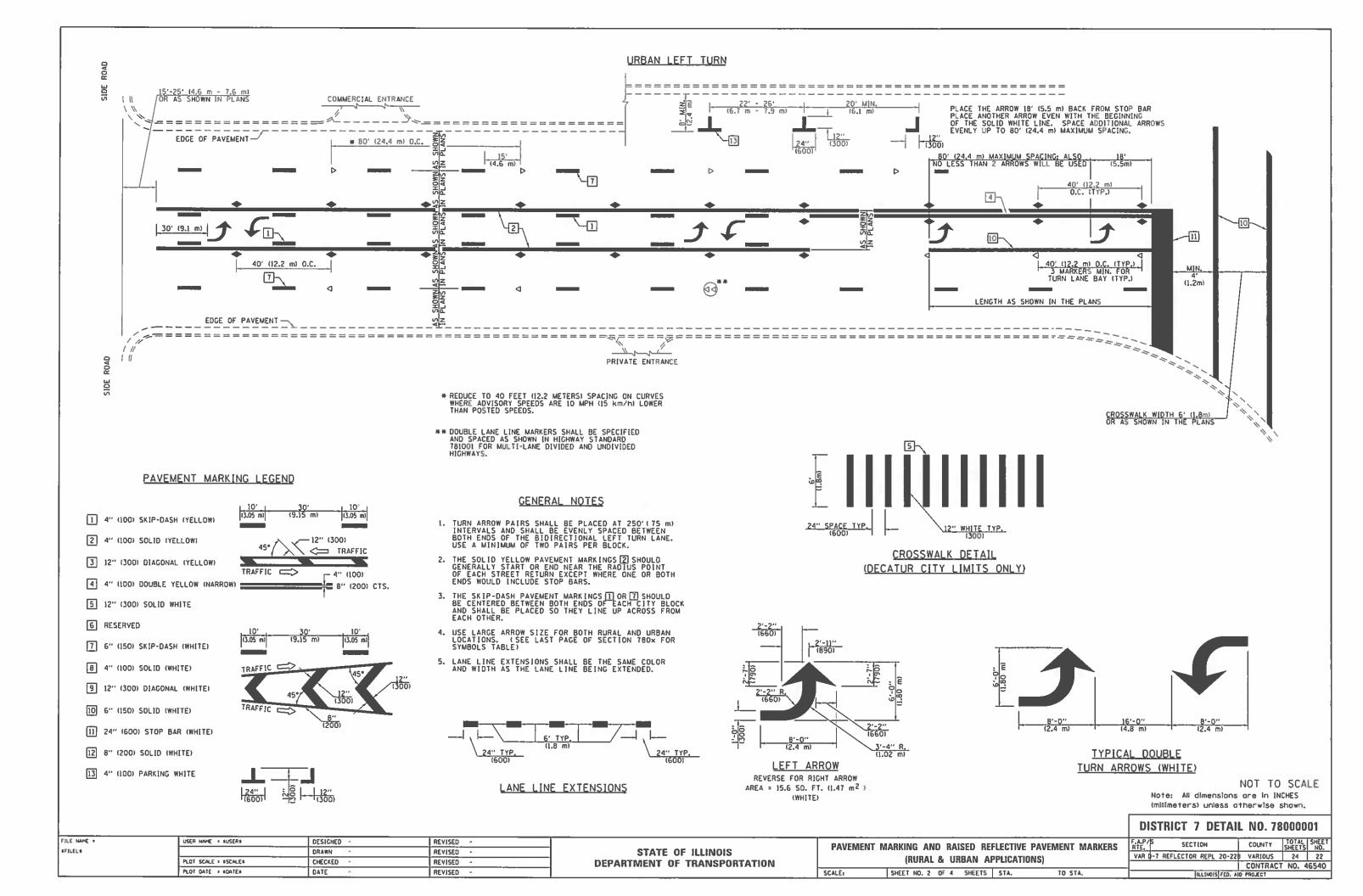
FINAL COUNTS			
DESCRIPTION	CODE	UNIT	QUANTITY
MOBILIZATION	67100100	LSUM	1
RRPM (NEW CASTINGS)	78100100	EACH	13931
REPLACEMENT REFLECTORS	78100300	EACH	18854
MARKER REMOVAL	78300200	EACH	22601

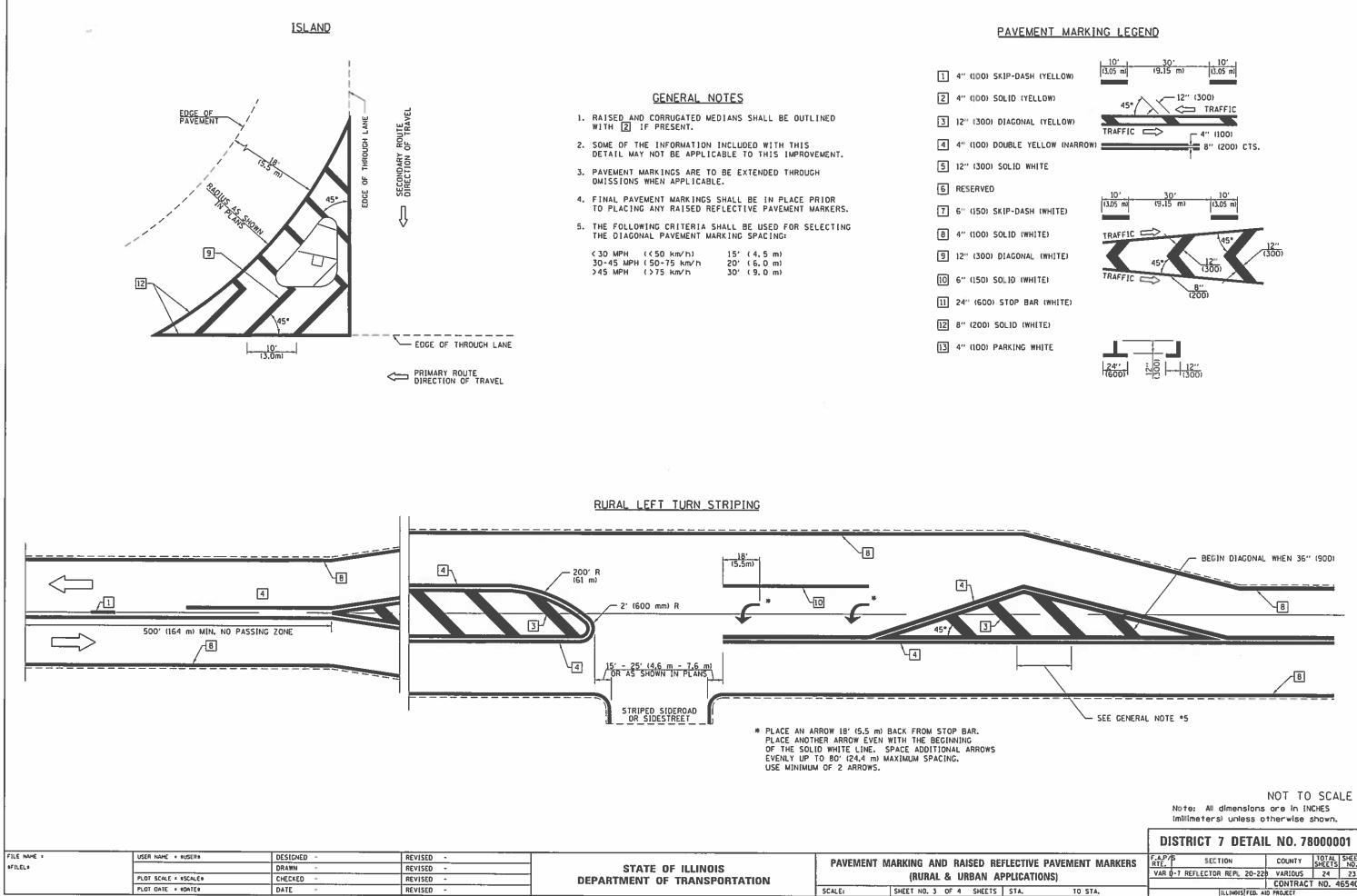
•NOTE: WHEN REFERRING TO "OUANTITY (REMOVE AND REPLACE)". THE REFLECTOR AND CASTING QUANTITY IS INCLUDED WITHIN THIS CALCULATION. THIS IS FOR THE INSTALLATION OF THE NEW CASTING COMPLETE WITH REFLECTOR.

USER NAME	DESIGNED -	REVISED -								F.A.P/S	SECTION	COUNTY TOTAL SHEET	Ē -
	DRAWN -	REVISED -	STATE OF ILLINOIS			FINAL	QUANTIT	ES		VAR	D.7 REFLECTOR DEPL 20.228	VARIOUS 24 20	-
PLOT SCALE = \$SCALES	CHECKED -	REVISED -	DEPARTMENT OF TRANSPORTATION							100 10	D'I NELECTON NELE 20-220	CONTRACT NO 46540	-
PLOT DATE = \$DATES	DATE 2	REVISED -		SCALE: S	HEET 2	OF 2	SHEETS	STA .	TO STA	1	ILLINOIS FED. AL	D PROJECT	-
													_

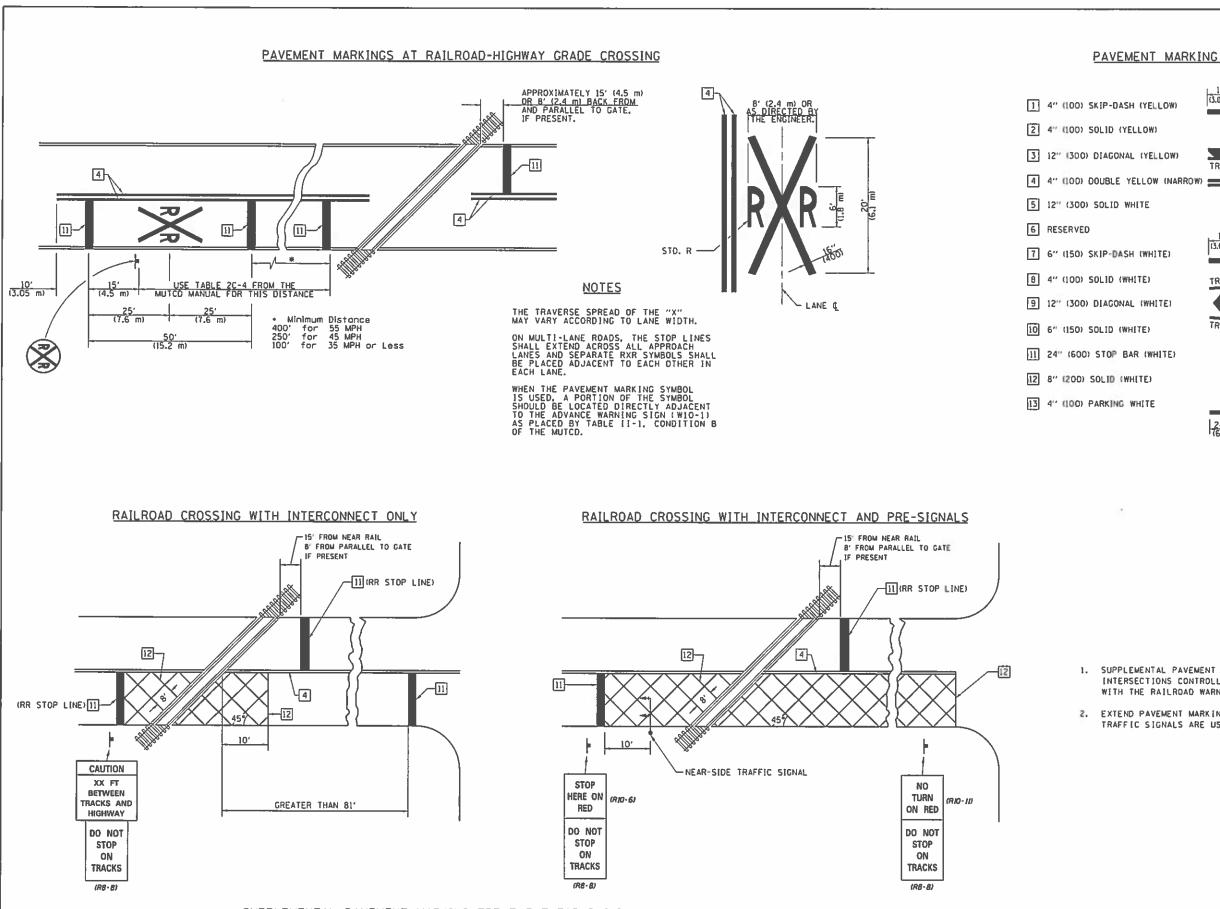


•	TWO-WAY	AMBER	MARKER
---	---------	-------	--------





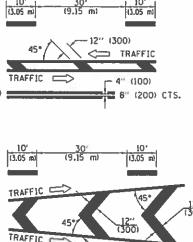
	L NO. 78	000001
F.A.P/S SECTION	COUNTY	TOTAL SHEE SHEETS NO.
VAR 0-7 REFLECTOR REPL 20-228	VARIOUS	24 23
51 555	CONTRACT	T ND. 46540
ILLINOIS FED. AI	D PROJECT	
	F.A.P/B SECTION RTE. SECTION VAR 0-7 REFLECTOR REPL 20-22	VAR 0-7 REFLECTOR REPL 20-228 VARIOUS



SUPPLEMENTAL PAVEMENT MARKING TREATMENT FOR RAILROAD-HIGHWAY GRADE CROSSING

IFRELI DRAWN - REVISED REFERENCE REVISED REFERENCE REVISED	L NO. 78000001	DISTRICT 7 DETAIL NO. 7										
IFIELD DRAWN - REVISED STATE OF ILLINOIS	COUNTY TOTAL SHEET	F.A.P/B SECTION COUNTY					DAVENIENT NAA		REVISED -	DESIGNED -	USER NAME + OUSERO	FILE NAME *
	ange 15 NO.	VAR 0-7 REFLECTOR REPL 20-228 VARIOUS					PAVENIENT MA	STATE OF ILLINOIS DEPARTMENT OF TRANSPORTATION	REVISED	DRAWN -		SFILELO
	CONTRACT NO. 46540					(RURAL &			REVISED -	CHECKED -	PLOT SCALE # #SCALE#	
		ILLINDIS FED. AID PROJECT	SCALE: SHEET NO. 4 OF 4 SHEETS STA. TO STA.				ALE:		REVISED -	DATE -	PLOT DATE + SDATES	

PAVEMENT MARKING LEGEND





24" 12" 12

GENERAL NOTES

1. SUPPLEMENTAL PAVEMENT MARKINGS TO BE INSTALLED ONLY ON APPROACHES TO INTERSECTIONS CONTROLLED BY TRAFFIC SIGNALS WHICH ARE INTERCONNECTED WITH THE RAILROAD WARNING SIGNALS.

2. EXTEND PAVEMENT MARKINGS TO THE INTERSECTION ONLY WHERE NEAR-SIDE TRAFFIC SIGNALS ARE USED.

			NOT	TO	SCALE
Note:	All d	Imensio	ns are	In INC	HES
(millime:	ters)	unless	otherw	ise s	hown,