STATE OF ILLINOIS **DEPARTMENT OF TRANSPORTATION** 2019-017-1

0-91-138-19

STATE OF ILLINOIS DEPARTMENT OF TRANSPORTATION

LOCATION OF SECTION INDICATED THUS - -

PRINTED BY THE AUTHORITY OF THE STATE OF ILLINOIS

FOR INDEX OF SHEETS, SEE SHEET NO. 2

PROPOSED HIGHWAY PLANS

1) F.A.I. ROUTE 55 (I-55 - STEVENSON EXPY) I-355 TO I-90 /94 2) F.A.I. ROUTE 94: (I-94 - EDEN EXPY)

US 14 (DEMPSTER ST.) TO 1L 68 (DUNDEE RD.) **SECTION: 2019-017-I**

BUS ON SHOULDER CLEANING (SWEEPING) PROJECT: CMAQ-UISY(796)

COOK & DUPAGE COUNTIES

C-91-342-19

TRAFFIC DATA:

0

2016 ADT: 178,000

2016 ADT: 165,200

FOR LOCATION MAPS SEE SHEETS 5-6

J.U.L.I.E. JOINT UTILITY LOCATION INFORMATION FOR EXCAVATION 1-800-892-0123

PROJECT ENGINEER: J. ALAIN MIDY (847) 221-3056 PROJECT MANAGER: FAWAD AQUEEL (847) 705-4247

CONTRACT NO. 62H94

INDEX OF SHEETS

- 1. TITLE SHEET
- 2. INDEX OF SHEETS
 APPLICABLE STATE STANDARDS
- 3. SUMMARY OF QUANTITIES
 SCHEDULE OF CLEANING STARTING DATES
- 4. EXPRESSWAY TYPICAL SECTIONS
- 5-6. EXPRESSWAY CLEANING
- 7. TRAFFIC CONTROL DETAILS FOR FREEWAY SHOULDER CLOSURES AND PARTIAL RAMP CLOSURES (TC-17)

STATE STANDARDS

701101-05	OFF-ROAD OPERATIONS, MULTILANE, 15' TO 24" FORM PAVEMENT EDGE
701426-09	LANE CLOSURE, MULTILANE INTERMITTENT OR MOVING OPERATION FOR SPEEDS ≥45 MPH
701901-06	TRAFFIC CONTROL DEVICES

GENERAL NOTES

FOR ALL MOVING OPERATIONS ON EITHER THE SHOULDER OR WHEN A LANE IS CLOSED, VEHICLES SHALL BE EQUIPED WITH TRUCK/TRAILER MOUNTED ATTENUATOR AND ARROW BOARD AS SHOWN IN DETAIL C OF HIGHWAY STANDARD 701426. WHILE OPERATIONS ARE ENTIRELY ON THE SHOULDER, ARROW BOARDS SHALL BE IN WARNING MODE (NO ARROW SHOWING).

TRUCK MOUNTED ATTENUATORS ARE REQUIRED ON ALL CLEANING OPERATIONS.

WHEN WITHIN THE INNER CITY THE TWO FOLLOW VEHICLES SHALL HAVE A TRUCK MOUNTED ATTENUATOR.

WHEN THE SHOULDER DOES NOT EXIST, OR IS NARROW, FOLLOWING VEHICLES SHOWN ON THE SHOULDER SHALL RIDE AS CLOSE TO THE EDGE OF THE TRAVELLED WAY AS PRACTICAL AND THE SPACING TO THE NEXT VEHICLE REDUCED TO APPROXIMATELY 150m (500 FT).

WATER TRUCKS USED TO CONTROL DUST PROPAGATION ARE ALLOWED TO OPERATE BY THEMSELVES. THEY SHALL AVOID SUDDEN STOPS.

ALL VEHICLES SHALL HAVE HEADLIGHTS AND EMERGENCY FLASHERS OPERATING AND SHALL DISPLAY AN AMBER COLORED OSCILLATING, ROTATING OR FLASHING LIGHT(S). AT LEAST ONE AMBER LIGHT IS TO BE VISIBLE FROM ANY DIRECTION.

ALL SWEEPERS, WATER TRUCKS AND FOLLOW VEHICLES SHALL HAVE ARROW BOARDS, AND APPROPRIATE SIGNS.

LONGITUDINAL DISTANCES MAY BE ADJUSTED TO FIT FIELD CONDITIONS. THE LATERAL PLACEMENT OF THE FLAGGER MAY BE VARIED FROM THAT SHOWN ON THE STANDARD.

Γ	ILE NAME =	USER NAME = midyja	DESIGNED -	REVISED -		INDEX OF SHEETS, STATE STANDARDS, AND GENERAL NOTES		ADDC	F.A.I.	SECTION	COUNTY	TOTAL SHEET	
	w:\\IL084EBIDINTEG.:1ll:no:s.gov:PWIDOT\Do	cuments\IDOT Offices\District 1\Projects\Swee	p DRgAWM tracts\CADData\Design\SweepingC	nR6¥1800.dgm	STATE OF ILLINOIS	1	· ·		ANDS,	55&94	2019-017-I	COOK & DUPAGE	
		PLOT SCALE = 100.0000 ' / in.	CHECKED -	REVISED -	DEPARTMENT OF TRANSPORTATION	AND GENERAL NOTES						CONTRACT	T NO. 62H94
		PLOT DATE = 2/8/2019	DATE -	REVISED -		SCALE:	SHEET NO. OF S	SHEETS STA.	TO STA.		ILLINOIS FED. A	D PROJECT	

				CONSTRU	CTION TYPE	CODE: 0044
	SUMMARY OF QUANTITIES	URBAN	100 STA	90% FED 10% STATE CMAQ		
CODE NO.	ITEM	UNIT	TOTAL QUANTITY	I-55 DUPAGE COUNTY	I-55 COOK COUNTY	I-94 COOK COUNTY
X3700003	FULL BUS ON SHOULDER CLEANING CYCLE SPECIAL 1	EACH	52	52	0	0
X3700004	FULL BUS ON SHOULDER CLEANING CYCLE SPECIAL 2	EACH	52	0	52	0
X3700005	FULL BUS ON SHOULDER CLEANING CYCLE SPECIAL 3	EACH	52	0	0	52

NOTES:

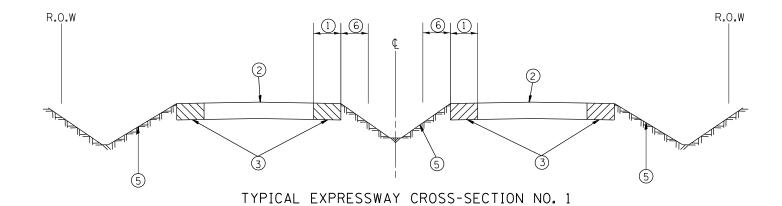
- 1. SCHEDULE MAY VARY AS DIRECTED BY THE ENGINEER.
- 2. THE CONTRACTOR MAY NOT START CLEANING CYCLES BEFORE THE DATES SCHEDULED IN THE PLANS WITHOUT WRITTEN AUTHORIZATION FROM THE ENGINEER.
- 3. NO WORK WILL BE ALLOWED DURING ANY LEGAL HOLIDAY PERIOD.
- 4. ALL SCHEDULES OF ANTICIPATED STARTING DATES SHOWN ARE TENTATIVE AS DETERMINE BY THE DEPARTMENT'S OPERATIONAL NEEDS.
- 5. AT NO TIME WILL SWEEPING OR RELATED WORK BE PERFORMED BY THE CONTRACTOR WHEN ANY EXISTING SNOW AND/OR ICE IS VISIBLE ON ANY HIGHWAY AREAS TO BE CLEANED. NO DAILY CONTRACTOR WORK SCHEDULE REQUESTS WILL BE APPROVED.
- RECUESTS WILL BE APPROVED.

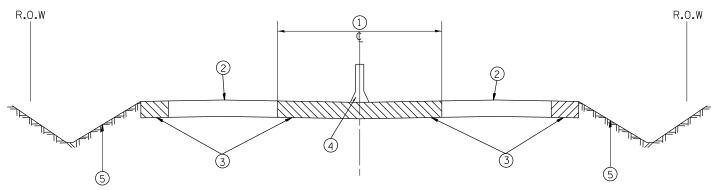
 6. BECAUSE SWEEPING OPERATIONS NEED WATER TO WORK EFFECTIVELY, SWEEPING WILL NOT BE ALLOWED WHEN TEMPERATURES OR WIND CHILL FACTORS ARE FORECASTED BY THE DEPARTMENTS CERTIFIED CONSULTING METEOROLOGISTS TO BE AND OR DROP BELOW FREEZING, TEMPERATURES MUST BE ABOVE THIRTY TWO (32) DEGREES FARENHEIT, ALL SHOULDER AND CURB LINES MUST BE FREE OF ANY EXISTING SNOW OR ICE, DRY SWEEPING SHALL BE ALLOWED ONLY IF IT IS CONSIDERED AN EMERGENCY, IMMEDIATE HAZARD, OR ANY WORK AS DESIGNATED BY THE DEPARTMENT THAT REQUIRES FIRST PRIORITY CORRECTIVE ACTION.
- SHOULDER CLEANING CYCLES SHALL START EVERY TWO WEEK FROM START OF CONTRACT OR AS DIRECTED BY THE ENGINEER.

FILE NAME =	USER NAME = midyja	DESIGNED -	REVISED -
pw:\\ILØ84EBIDINTEG.:ll:nois.gov:PWIDOT\Do	cuments\IDOT Offices\District 1\Projects\Swee	p DRAWM tracts\CADData\Design\SweepingCo	n R 6¥ { 30 0.dgn-
	PLOT SCALE = 100.0000 ' / in.	CHECKED -	REVISED -
	PLOT DATE = 2/8/2019	DATE -	REVISED -

STATE	OF ILLINOIS	
DEPARTMENT (OF TRANSPORTATIO	N

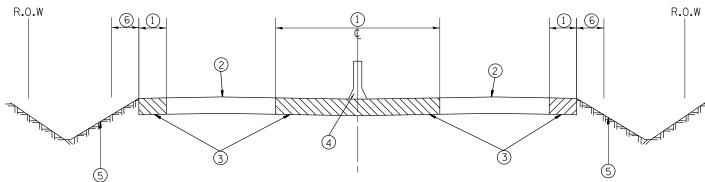
	SUMMA		ANTI	TIES	F.A.I. RTE.	SECTION	COUNTY	TOTAL SHEETS	SHEET NO.
		AND _		0.750	55&94	2019-017-I	COOK & DUPAGE	7	3
	SCHEDULE	OF STAR	TING	DATES			CONTRACT	NO. 6	52H94
SCALE:	SHEET NO.	OF SHEETS	STA.	TO STA.		ILLINOIS FED. A	ID PROJECT		





I-55 (STEVENSON EXPW)

TYPICAL EXPRESSWAY CROSS-SECTION NO. 2 I-55 (STEVENSON EXPW)



TYPICAL EXPRESSWAY CROSS-SECTION NO. 3

I-94 (EDENS EXPW)

FILE NAME = DESIGNED REVISED USER NAME = midyja ow:\\ILØ84EBIDINTEG.:ll:no: ments\IDOT Offices\District I\Projects\S pDRAWNtracts\CADData\Design\Sweeping n**R6¥18£1**9.dgn CHECKED REVISED REVISED PLOT DATE = 2/8/2019 DATE

STATE OF ILLINOIS **DEPARTMENT OF TRANSPORTATION**

SCALE:

TYPICAL I-55 & I-94 EXPRESSWAY 55&94 CROSS-SECTIONS SHEET NO. OF SHEETS STA.

COUNTY TOTAL SHEETS NO. SECTION 2019-017-I CONTRACT NO. 62H94 TO STA.

LEGEND

- 1 AREA OF EXPRESSWAY SHOULDER CLEANING AND RUBBISH REMOVAL
- TRAVELED ROADWAY
- 3) STABILIZED SHOULDER OR MEDIAN
- 4 CONCRETE BARRIER
- 5 NON STABILIZED SURFACE
- 6 LITTER PICKING (10' TYP.)

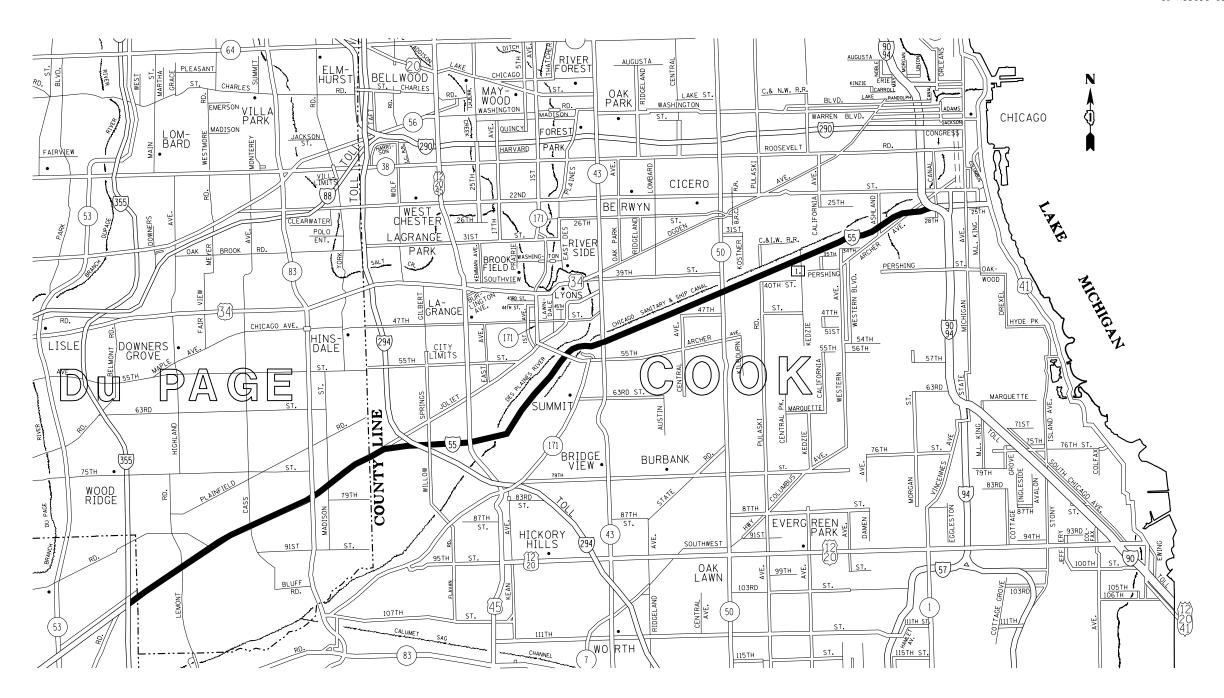
NOTE:

- A) ALL LOCATIONS ON LEFT/ RIGHT SHOULDERS SHALL BE CLEANED BY HAND LABORING 10 FEET BEHIND STABILIZED, NON STABILIZED AREAS AND UNDER ALL GUARDRAILS. THIS WORK SHALL BE CONSIDERED AS INCLUDED IN THE CONTRACT UNIT PRICE FOR ALL FULL CLEANING CYCLES.
- B) SLOPE WALLS UNDER BRIDGES ARE NOT INCLUDED IN AREA TO BE CLEANED.
- C) DEBRIS INCLUDING BUT NOT LIMITED TO; SAND, ROCKS, GRAVELS, CONCRETE, WOOD, LIMBS, LEAVES, GARBAGE AND ANMAL CARCASSES SHALL BE REMOVED FROM ALL STABILIZED AREAS UNDER AND 10 FEET BEHIND AND ALL AGGREGATE/ STONE SHOULDERS REGARDLESS OF WIDTH.



Stevenson Expressway (Left Hand Shoulder)

Interstate 55 (Stevenson Expressway) from I-90/94 to I-355 and at other possible District-wide locations as needed determined by the Department.



DISTRICT NO. 1

STATE HIGHWAYS & EXPRESSWAYS
WITHIN STATE JURISDICTION
(EXCEPT TOLLWAYS)

STATE HIGHWAYS & EXPRESSWAYS
TO BE CLEANED

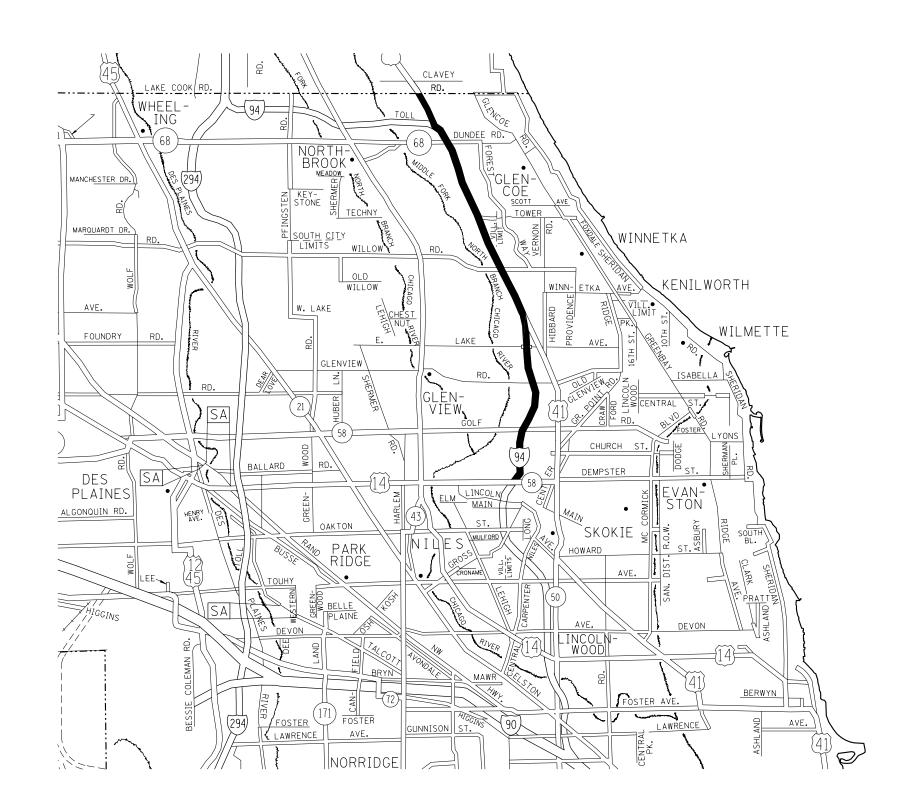
 $\mathbf{x} = \mathbf{x} = \mathbf{x}$ Future Highways

---- VARIOUS AGENCIES HIGHWAYS

LENGTH OF I-55 (DUPAGE) CLEANING CYCLE = 7 MILES

LENGTH OF I-55 (COOK) CLEANING CYCLE = 16 MILES

FILE NAME =	USER NAME = midyJa	DESIGNED -	REVISED -				F.A.I. RTF.	SECTION	COUNTY TOTAL SHEET
NIL084EBIDINTEG.11:nois.gov:PWID0TNDopuments\ID0T_Offices\District 1\Projects\Sweepp R6Wh tracts\CADData\Design\SweepingCa n R5V138D 0.dgr				STATE OF ILLINOIS		I-55 EXPRESSWAY CLEANING LOCATION MAP	55&94	2019-017-I	COOK & DUPAGE 7 5
	PLOT SCALE = 100.0000 '/ in.	CHECKED -	REVISED -	DEPARTMENT OF TRANSPORTATION					CONTRACT NO. 62H94
	PLOT DATE = 2/8/2019	DATE -	REVISED -		SCALE:	SHEET NO. OF SHEETS STA. TO STA.		ILLINOIS FED.	AID PROJECT



LENGTH OF I-94, US 41 (COOK) CLEANING CYCLE = 7.3 MILES

FILE NAME =	USER NAME = midyja	DESIGNED -	REVISED -							F.A.I.	SECTION	COUNTY	TOTAL SHEET SHEETS NO.	
pw:\\IL084EBIDINTEG.:111:no1s.gov:PWIDOT\D		p DRAWM tracts\CADData\Design\SweepingC		STATE OF ILLINOIS	I-94, US 41 EXPRESSWAY CLEANING LOCATION MAP				55&94	2019-017-I	COOK & DUPAGE			
	PLOT SCALE = 100.0000 '/ in.	CHECKED -	REVISED -	DEPARTMENT OF TRANSPORTATION							CONTRAC	T NO. 62H94		
	PLOT DATE = 2/8/2019	DATE -	REVISED -		SCALE:	SHEET NO.	OF	SHEETS	STA.	TO STA.		ILLINOIS FED.	AID PROJECT	

DAY CLEANING ONLY

Edens Expressway (Right Hand Shoulder)

Interstate 94 (Edens Expressway), US 41 from IL 68 (Dundee Rd) to US 14 (Dempster St) and at other possible District-wide locations as needed determined by the Department.

DISTRICT NO. 1

STATE HIGHWAYS & EXPRESSWAYS
WITHIN STATE JURISDICTION
(EXCEPT TOLLWAYS)

STATE HIGHWAYS & EXPRESSWAYS
TO BE CLEANED

: = = FUTURE HIGHWAYS

---- VARIOUS AGENCIES HIGHWAYS

