### 06-14-2019 LETTING ITEM 176

#### INDEX

COVER SHEET

GENERAL NOTES

SUMMARY OF QUANTITIES

LOCATION MAP

SITE LOCATIONS

SIGN DETAILS

0

### LIST OF ILLINOIS DOT HIGHWAY STANDARDS

000001-07	STANDARD SYMBOLS, ABBREVIATIONS AND PATTERNS
001001-02	AREAS OF REINFORCEMENT BARS
001006	DECIMAL OF AN INCH AND OF A FOOT
701001-02	OFF-ROAD OPERATIONS 2L, 2W, MORE THAN 15' (4.5 m) AWAY
701006-05	OFF-ROAD OPERATIONS 2L, 2W, 15' (4.5 m) TO 24" (600 mm) FROM
	PAVEMENT EDGE
701011-04	OFF-ROAD MOVING OPERATIONS 2L. 2W. DAY ONLY
701901-08	TRAFFIC CONTROL DEVICES
720001-01	SIGN PANEL MOUNTING DETAILS
720006-04	SIGN PANEL ERECTION DETAILS
728001-01	TELESCOPING STEEL SIGN SUPPORT
731001-01	BASE FOR TELESCOPING STEEL SIGN SUPPORT

# 100' 200' 300'— 1"= 100' 0 10' 20' 30'— 1"= 10' 0 50' 100' 0 50' 100' 0 50' 100' 1"= 30' 0 50' 100' 1"= 30'

FULL SIZE PLANS HAVE BEEN PREPARED USING STANDARD ENGINEERING SCALES. REDUCED SIZED PLANS WILL NOT CONFORM TO STANDARD SCALES. IN MAKING MEASUREMENTS ON REDUCED PLANS. THE ABOVE SCALES MAY BE USED.

J.U.L.L.E.
JOINT UTILITY LOCATION INFORMATION FOR EXCAVATION
1-800-892-0123
OR 811

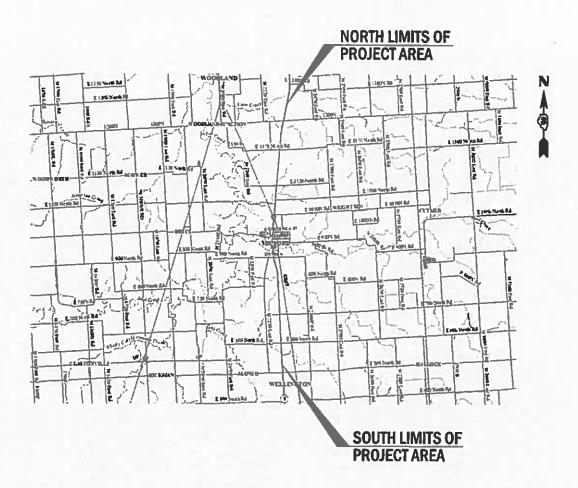
PROJECT ENGINEER: BRAD DUNCAN, P.E. UNIT CHIEF: DARCY CARPENTER DISTRICT 3 NO. (815) 434–6131 CONTRACT NO. 66J81

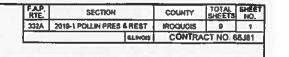
# STATE OF ILLINOIS DEPARTMENT OF TRANSPORTATION

# PROPOSED HIGHWAY PLANS

FAP ROUTE 332A (IL 1)
SECTION 2019-1 POLLINATOR PRES & REST
PROJECT
POLLINATOR HABITAT RESTORATION
AND PRESERVATION
IROQUOIS COUNTY

C-93-061-19








## FUNCTIONAL CLASSIFICATION: OTHER ARTERIAL

ADT 2017 2750 P.V. 83.1% S.U. 7.8% M.U. 9.1%



PRINTED BY THE AUTHORITY OF THE STATE OF ILLINOIS

#### **GENERAL NOTES**

ANY REFERENCE TO A STANDARD IN THESE PLANS SHALL BE INTERPRETED TO MEAN THE EDITION AS INDICATED BY THE SUBNUMBER SHOWN IN THE LIST OF STANDARDS OR THE COPY INCLUDED IN THESE PLANS.

THE CONTRACTOR WILL BE RESPONSIBLE FOR FIELD VERIFICATION OF LOCATIONS FOR ALL SIGNING ITEMS.

SIGN LOCATIONS MAY VARY FROM THE PLANS IN ACCORDANCE WUTH DIRECTIONS FROM THE ENGINEER AT THE TIME OF CONSTRUCTION. SIGN LOCATIONS MAY BE ADJUSTED IN THE FIELD TO AVOID ANY FOUND UTILITIES.

THE FOLLOWING RATES OF APPLICATION HAVE BEEN USED IN CALCULATING PLAN QUANTITIES:

HERBICIDE / INGREDIENTS		APPLICATION RATE	PAY ITEM
RODEO (2 APPLICATIONS)	3	QUART / ACRE (OR 96 OUNCES / ACRE)	AQUATIC WEED CONTROL: GLYPHOSATE
MSO CONCENTRATE WITH LECI-TECH	2	PINTS / ACRE (OR 32 OUNCES / ACRE)	N/A
WATER	30	GALLONS MINIMUM / ACRE	N/A

THE CONTRACTOR SHALL CONTACT JULIE AT LEAST 48 HOURS PRIOR TO INSTALLING SIGNS TO DETERMINE WHICH UTILITIES ARE IN THE AREA.

COMMITMENTS:

NONE

STATE OF ILLINOIS
DEPARTMENT OF TRANSPORTATIO
DISTRICT THREE
AS BUILT INFORMATION

SUPERVISING CONSTRUCTION FIELD ENGINEER

RESIDENT ENGINEER / TECHNICIAN

START & END DATES
OF CONSTRUCTION:

INSPECTORS:

STATE OF ILLINOIS
DEPARTMENT OF TRANSPORTATION
DISTRICT THREE

PREPARED BY

DISTRICT STUDIES & PLANS ENGINEER

DATE:

3-28-19

EXAMINED BY:

ISTRICT CONSTRUCTION ENGINEER

Ton Man

DISTRICT OPERATIONS ENGINEER

FILE NAME =	USER NAME = pletschtr	DESIGNED -	REVISED		<u> </u>	· · · · · · · · · · · · · · · · · · ·	FAP. SECTION	COLUMN TOTAL SHEET
pwi/planroom.dot.filinols.gov;PWIDOT\Documents	#DOT Offices/District 3-Projects/D366J81/CADData/D366J81-sht-cov	POPPER	REVISED -	STATE OF ILLINOIS		GENERAL NOTES	RIE.	SHEETS NO.
	PLOT SCALE = 100.0000*/ln,	CHECKED -	REVISED -	DEPARTMENT OF TRANSPORTATION		GENERAL HOTES	332A 2019-1 POLLIN PRES & REST	IROQUOIS 9 2
Default	PLOT DATE = 3/27/2019	DATE	REVISED		SCALE:	SHEET 1 OF 1 SHEETS STA TO STA.	BLUNOS FED. ALD P	CONTRACT NO. 66J81
							1 100 100	HOSEOT

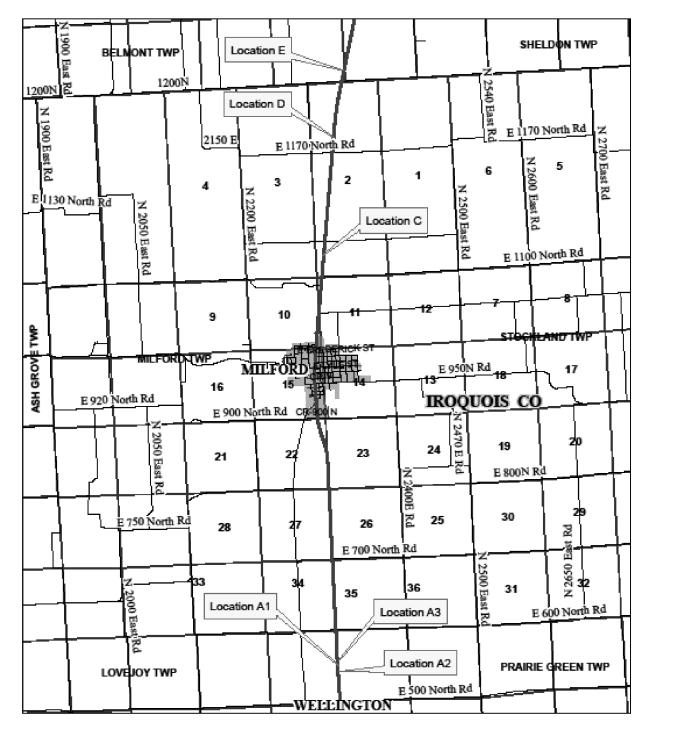
CONSTR. CODE 100% STATE ROADWAY CODE TOTAL 0031 NO. ITEM UNIT QUANTITY RURAL 25100115 MULCH, METHOD 2 ACRE 7.9 7.9 67100100 MOBILIZATION L SUM 1 72000100 SIGN PANEL - TYPE 1 SQ FT 44 72800100 TELESCOPING STEEL SIGN SUPPORT FOOT 22 22 K0029632 WEED CONTROL, NON-SELECTIVE AND NON-RESIDUAL GALLON 12 12 X1900010 SEEDING, CLASS 5C SPECIAL ACRE 7.9 7.9

\*= SPECIALTY ITEM

		T	I I				EAD			TOTAL CHEET
FILE NAME =	USER NAME = pletschtr	DESIGNED	REVISED -				FAF	SECTION	COUNTY	SHEETS NO
pw:\\planroom.dot.llllnols.gov:PWIDOT\Documents\IDOT	ffices\District 3\Projects\D366J81\CADData\D366J81-sht-cover	giDRAWN	REVISED	STATE OF ILLINOIS		SUMMARY OF QUANTITIES	332A 2	2019-1 POLLIN PRES & REST	IROQUOIS	9 3
	PLOT SCALE = 100.0000 '/in.	CHECKED	REVISED -	DEPARTMENT OF TRANSPORTATION						ACT NO. 66J81
Default	PLOT DATE = 3/27/2019	DATE	REVISED -		SCALE:	SHEET 1 OF 1 SHEETS STA TO STA		ILLINOIS FED. AID	PROJECT	



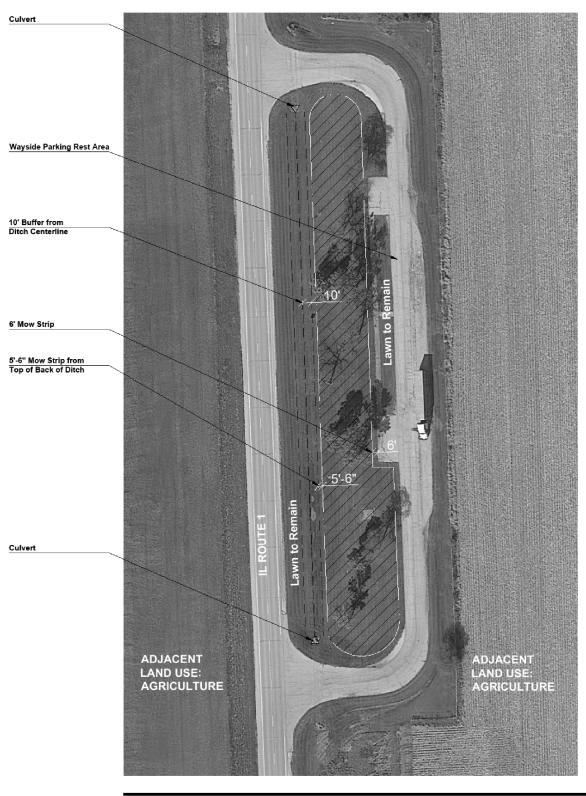
### Location Map Proposed Pollinator Habitats Contract #66J81 - Iroquois County

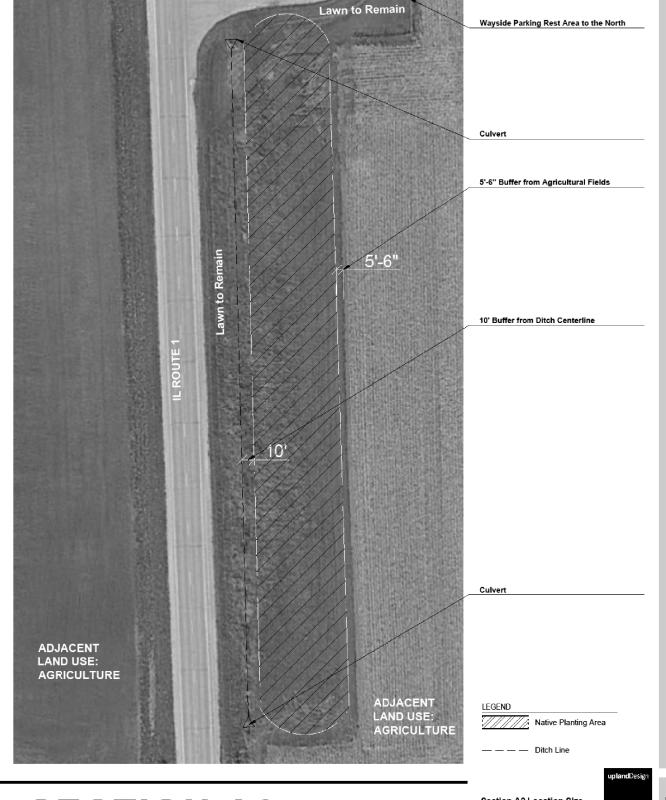


0 3,100 6,200 12,400 Fee

1 inch = 6,200 feet

FILE NAME =	USER NAME = pletschtr	DESIGNED	REVISED				F.A.P. SECTION	COUNTY TOTAL	SHEET
pw:\\planroom.dot.llllnols.gov:PWIDOT\Documents\IDOT	ffices\District 3\Projects\D366J81\CADData\D366J81-sht-cover	giDRAWN	REVISED -	STATE OF ILLINOIS		LOCATION MAP	332A 2019-1 POLLIN PRES & REST	IROQUOIS 9	4
	PLOT SCALE = 100.0000 '/In.	CHECKED	REVISED -	DEPARTMENT OF TRANSPORTATION				CONTRACT NO.	66J81
Default	PLOT DATE = 3/27/2019	DATE	REVISED -		SCALE:	SHEET 1 OF 1 SHEETS STA TO STA	ILLINOIS FED. A	ND PROJECT	

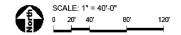




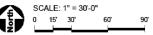
Section A1 Location Size 0.86 Acres - 75'x185'

- 60'x390'

SECTION A1 (2) SCALE: 1" = 40'-0" | 0 20' 40' 80' 120'



SECTION A2 SCALE: 1" = 30'-0" 67



Section A2 Location Size 0.94 Acres



IDOT

SITE


VISIT

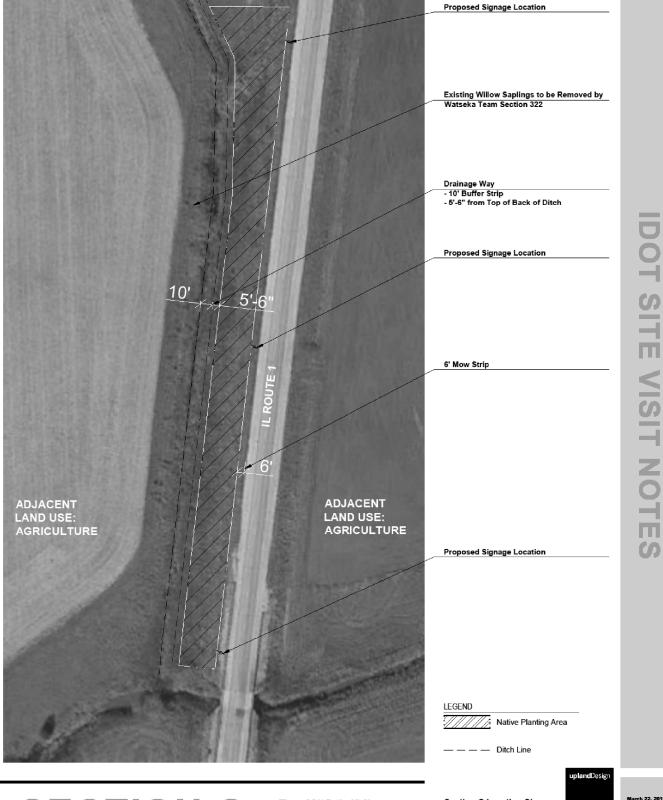
NO

mi.

NOTE: SEE SCHEDULE ON SIGN DETAILS SHEET FOR SIGN LOCATIONS.

FILE NAME =	USER NAME = pletschtr	DESIGNED	REVISED -				F.A.P. SECTION	COUNTY TOTAL SHEET
pw:\\planroom.dot.llllnols.gov:PWIDOT\Documents\IDOT	ffices\District 3\Projects\D366J81\CADData\D366J81-sht-detail:	d@RAWN	REVISED -	STATE OF ILLINOIS		SITE LOCATIONS	332A 2019-1 POLLIN PRES & RES	T IROQUOIS 9 5
	PLOT SCALE = 100.0000 '/In.	CHECKED	REVISED	DEPARTMENT OF TRANSPORTATION			552X 2516 11 522XV1 125 4 125	CONTRACT NO. 66J81
Default	PLOT DATE = 3/27/2019	DATE	REVISED		SCALE:	SHEET 1 OF 3 SHEETS STA TO STA	ILLINOIS FEE	). AID PROJECT



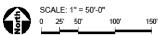


Section A3 Location Size 1.12 acres

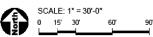
- 70'x700'

0.1 acres - 65'x65'

SECTION A3 ( SCALE: 1" = 50'-0" 150' 150'



SECTION C SCALE: 1" = 30'-0" O 15' 30' 60'

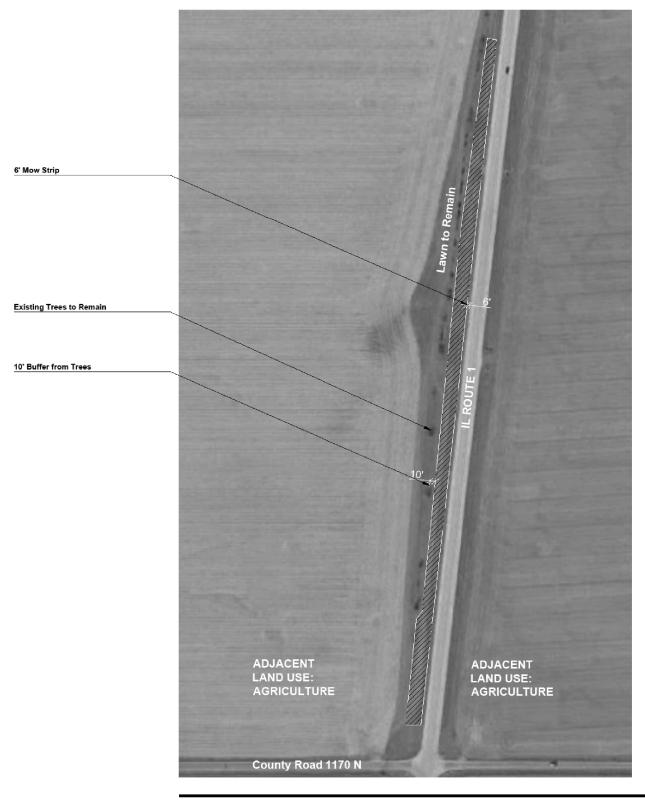


Section C Location Size 0.55 acres



NOTE: SEE SCHEDULE ON SIGN DETAILS SHEET FOR SIGN LOCATIONS.

FILE NAME =	USER NAME = pletschtr	DESIGNED	REVISED				F.A.P. SECTION	V	COUNTY	TOTAL SHEET
pw:\\planroom.dot.lilinois.gov:PWIDOT\Documents\IDOT	ffices\District 3\Projects\D366J81\CADData\D366J81-sht-detall	sdgDRAWN	REVISED	STATE OF ILLINOIS		SITE LOCATIONS	332A 2019-1 POLLIN PR	ES & REST	IROQUOIS	9 6
	PLOT SCALE = 100.0000 '/In.	CHECKED	REVISED	DEPARTMENT OF TRANSPORTATION						CT NO. 66J81
Default	PLOT DATE = 3/27/2019	DATE	REVISED		SCALE:	SHEET 2 OF 3 SHEETS STA TO STA	ILLI	NOIS FED. AID	PROJECT	





Section D Location Size 1.56 acres SECTION D SCALE: 1" = 100'-0" 0 50' 100' 200' 300'

SECTION E SCALE: 1" = 200'-0" 0 100' 200' 400' 600'

Section E Location Size 2.85 acres





NOTE: SEE SCHEDULE ON SIGN DETAILS SHEET FOR SIGN LOCATIONS.

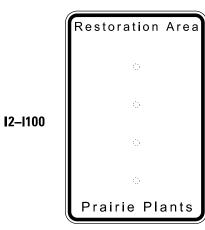
FILE NAME =	USER NAME = pletschtr	DESIGNED -	REVISED -				F.A.P. SECTION	u	COUNTY	TOTAL SHEET
pw:\\planroom.dot.llllnols.gov:PWIDOT\Documents\IDOT	Offices\District 3\Projects\D366J81\CADData\D366J81-sht-details	d@RAWN =	REVISED -	STATE OF ILLINOIS		SITE LOCATIONS	332A 2019-1 POLLIN PRI	TO A DECT	IROQUOIS	HEETS NO.
	PLOT SCALE = 100.0000 '/In.	CHECKED	REVISED	DEPARTMENT OF TRANSPORTATION			332A   2019-1 POLLIN PR	ES & REST		T NO. 66J81
Default	PLOT DATE = 3/27/2019	DATE	REVISED -		SCALE:	SHEET 3 OF 3 SHEETS STA TO STA	ILLI	NOIS FED. AID P		

	SIGN SCHEDULE		
LOCATION	NUMBER OF SIGN LOCATIONS	UNIT	QUANTITY
A1	2	SQ FT	4
A2	2	SQ FT	4
A3	4	SQ FT	8
С	3	SQ FT	6
D	4	SQ FT	8
E	7	SQ FT	14
TOTAL	22		44

### **PROJECT SPECIFIC NOTES**

Signs used per support shall be IL Standard I2-I100 and I2-I104 as shown in Plans Sign Supports shall be according to Section 728 of the Standard Specifications and installed as per plan location using District and Highway Standards included. It shall be the Contractor's responsibility to ascertain the exact locations of buried Utilities prior to excavation from the utility companies and by field inspection.

Wooden lathes shall be driven on State R.O.W. at measured proposed sign locations. All materials used for the project shall be submitted to the Engineer prior to work beginning. At least one week prior to calling J.U.L.I.E. the Contractor shall notify the Department of Operations Duane Harwood at (815) 617-2350 or Jay Keigher at (815) 698-2223 for correct placement of signs according to the Plans. A J.U.L.I.E. locate is required prior to any sign support excavation. They can be reached at 1-800-892-0123.



No Mowing or Spraying

ILLINOIS STANDARD SIGN APPLICATION

FILE NAME =	USER NAME = pletschtr	DESIGNED	REVISED -
pw:\\planroom.dot.llllnols.gov:PWIDOT\Documents\IDOT.	ffices\District 3\Projects\D366J81\CADData\D366J81-sht-details	d@RAWN	REVISED -
	PLOT SCALE = 100.0000 '/in.	CHECKED	REVISED -
Default	PLOT DATE = 3/28/2019	DATE	REVISED -

STATE OF ILLINOIS
DEPARTMENT OF TRANSPORTATION

SIGN DETAILS								F.A.P. RTE.	SECTION	COUNTY	TOTAL SHEETS	SHEET NO.
								332A	2019-1 POLLIN PRES & RES	ST IROQUOIS	9	8
											CONTRACT NO. 66J81	
<b>5.</b>	SHEET	1	OF	2	SHEETS	STA	TO STA.	ILLINOIS FED AID PROJECT				

