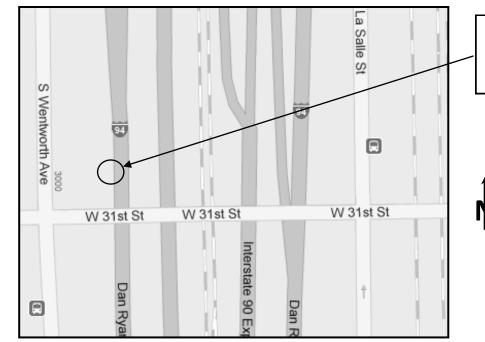



R 14E

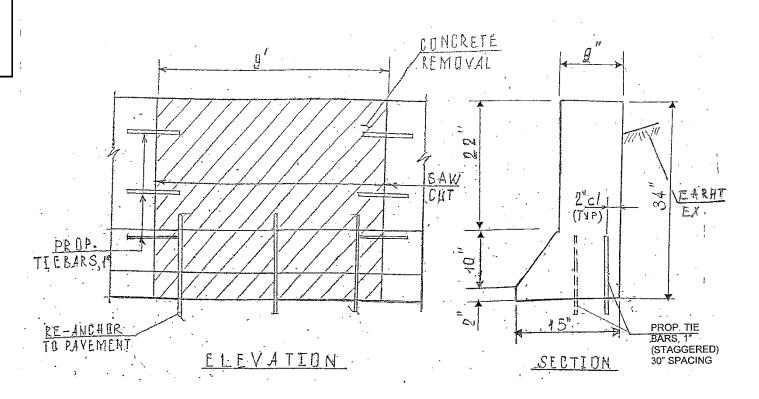


**CITY OF CHICAGO SOUTH CHICAGO TOWNSHIP COOK COUNTY** 



FULL DEPTH REPAIR FOR MORE DETAILS SEE SHEET #8

**LOCATION 12: I-90/94 (DAN RYAN) EB** 100 FT NORTH OF 31<sup>s</sup> ST. RIGHT SIDE



## BILL OF MATERIALS '

ITEM	UNIT	QUANTITY
CONCRETE REMOVAL	CU YD	8.8
CONCRETE STRUCTURE	CUYD	0.8
TIE BARS	EACH	4 Q
SAW CUTS	FOOT	5.7
EARTH EXCAVATION	CU YD	1.4
TEMPORARY EROSION CONTROL BLANKET	SQ YD	2.0
TOPSOIL FURNISH AND PLACE, 4"	SQ YD	2.0
SEEDING CLASS 2A	ACRE	0.0004
PROTECTIVE COAT	SQ YD	3.8

## **TRAFFIC DATA:**

I-90/94: SPEED LIMIT = 55 MPH 2009 ADT = 218300

ILLINOIS DEPARTMENT OF TRANSPORTATION

LOCATION: 12 I-90/94 (DAN RYAN EXPY) LOCALS NORTH OF 31-st STREET

39N