
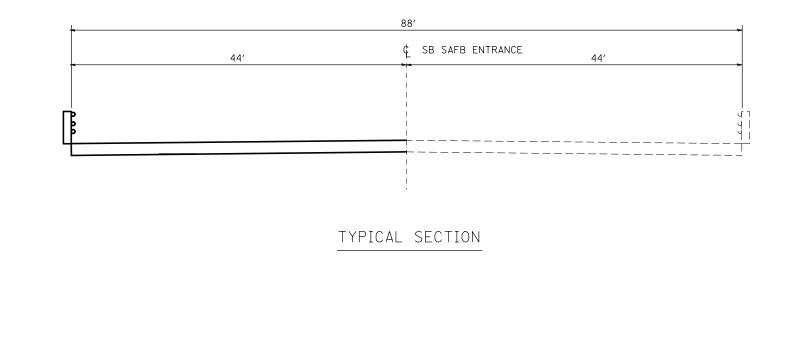
ᠵ᠆ᡠᢣᠵ᠌



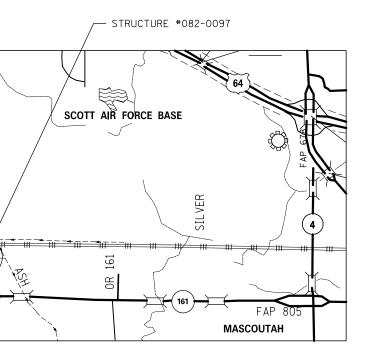
PLAN VIEW



FILE NAME =	USER NAME = Burnsideem	DESIGNED -	REVISED -		BRIDGE #082-0097 CARRYING SB SAFB ENTRANCE RD OVER ASH CREEK PLAN AND SECTION VIEWS			F.A.	SECTION	COUNTY	TOTAL SHEET				
c:\pw_work\pwidot\burnsideem\d0288219\d	76f48-sht-plan1.dgn	DRAWN -	REVISED -	STATE OF ILLINUIS				VAR DIST	T 8 BRIDGE DECK 20	12-1 ST. CLAIR	₹ 76 35				
	PLOT SCALE = 100.0000 '/ in.	CHECKED -	REVISED -	DEPARTMENT OF TRANSPORTATION				ND JLG		I VILVVS				CONTRA	CT NO. 76F48
	PLOT DATE = 3/23/2012	DATE -	REVISED -		SCALE:	SHEET NO.	OF	SHEE	TS :	STA.	TO STA.	FED. ROAD [DIST. NO. ILLINOIS FE	D. AID PROJECT	

TOTAL BILL OF MATERIALS

ITEM	UNIT	TOTAL			
CONCRETE SEALER	SQ FT	4,028			



9177

A

917

158

À

LOCATION MAP