07-31-2020 LETTING ITEM 029

STATE OF ILLINOIS DEPARTMENT OF TRANSPORTATION

INDEX OF SHEETS

0

0

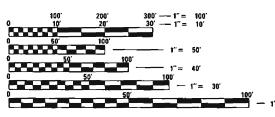
С

2

- 1 COVER SHEET
- 2 COMMITMENTS AND GENERAL NOTES
- **3 SUMMARY OF QUANTITIES**
- 4 SCHEDULE OF QUANTITIES
- 5 LINE DIAGRAM
- 6 EXISTING TYPICAL SECTION

HIGHWAY STANDARDS

701400-09
701406-12
701411–09
70145605
701901–08



FULL SIZE PLANS HAVE BEEN PREPARED USING STANDARD ENGINEERING SCALES. REDUCED SIZED PLANS WILL NOT CONFORM TO STANDARD SCALES. IN MAKING MEASUREMENTS ON REDUCED PLANS, THE ABOVE SCALES MAY BE USED.

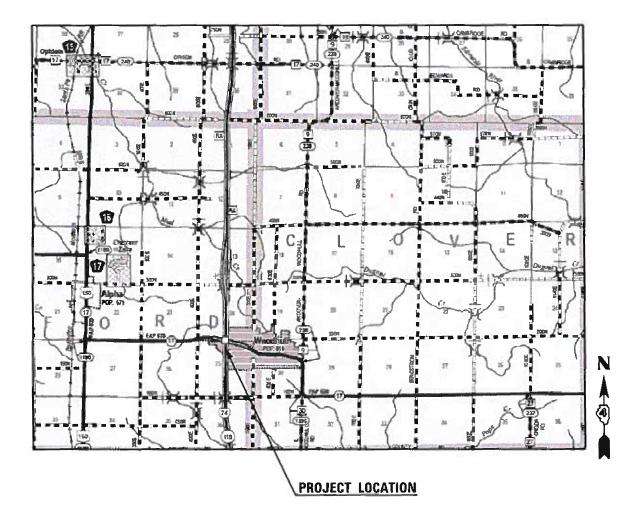
J.U.L.I.E. JOINT UTILITY LOCATION INFORMATION FOR EXCAVATION 1-800-892-0123 OR 811

PROJECT ENGINEER: RICHARD DOTSON (309)-671-3455 PROJECT MANAGER: MICHAEL JACOBS (309)-671-3460

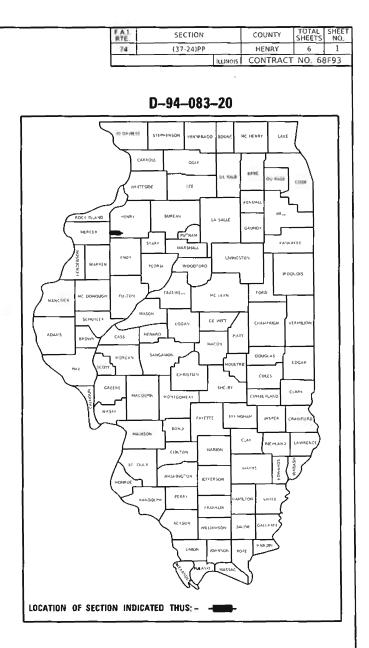
CATALOG NO. 036097-00D CONTRACT NO. 68F93

PROPOSED HIGHWAY PLANS

FAI ROUTE 74 (I-74) SECTION (37-24)PP CONTRACT MAINTENANCE HENRY COUNTY C-94-117-20




GROSS LENGTH = 3,168 FT. = 0.90 MILES NET LENGTH = 3,168 FT. = 0.90 MILES



PROJECT DESCRIPTION:

PAVEMENT PATCHING ON EB I-74 ENTRANCE AND EXIT RAMPS AT IL-17 NEAR WOODHULL



PRINTED BY THE AUTHORITY OF THE STATE OF ILLINOIS

COMMITMENTS

Commitments are not to be altered without the written approval of all parties to which the commitment was made.

NO COMMITMENTS HAVE BEEN MADE ON THIS PROJECT.

ENVIRONMENTAL REVIEWS

Prior to the use of any proposed borrow areas, use areas (temporary access roads, detours, run-arounds, etc.) and /or waste areas, the **Contractor shall file the required environmental resource request surveys** according to Section 107.22 of the Standard Specifications. These surveys are required in order for the Department to conduct cultural and biological resource surveys for the proposed site.

The required environmental resource documentation shall include the following:

- BDE Form 2289 (Cultural and Natural Resource Review of Borrow Areas) *
- BDE Form 2290 (Waste/Use Area Review)
- A location map showing the size limits and location of the use area
- **Color photographs depicting the use area**
- Borrow Area Entry Agreement form-D4 PI0101

Prior to any waste materials being removed from the construction site the required environmental resource surveys shall be obtained and filed by the Contractor. Excess waste products removed from the construction site shall be disposed of as required in Section 202.03 of the Standard Specifications.

Any protruding metal bars shall be removed prior to the disposal of broken concrete at approved disposal sites.

Please note that a minimum of four weeks shall be allowed for the District to obtain the required waste site environmental clearances and six weeks for the required borrow site environmental clearances.

HOT-MIX ASPHALT MIXTURE REQUIREMENTS

The following mixture requirements are applicable for this project

Mixture Use(s):	Patching
AC⁄PC:	PG 64–22
Design Air Voids:	4% N = 50
Mixture Composition:	IL 9.5
(Gradation Mixture):	
Friction Aggregate:	Mix C
Quality Management:	0C/0A

Notes:

1) Individual lift thickness of each mix type will be no less than 3 times nominal maximum aggregate size and no more than 6 times nominal maximum.

2) For design purposes, mixture weight for all mixes is determined to be 112.0 lb/s.y/in., unless otherwise noted.

3) Sublot sizes for PFP and QCP mixes will be 1,000 tons, unless otherwise agreed to by the Engineer and the paving Contractor.

USER NAME = mitchellag	DESIGNED -	REVISED -							F.A.I. RTE	SECTION	COUNTY	TOTAL SHEET SHEETS NO.
	DRAWN -	REVISED -	STATE OF ILLINOIS		COMMI	TMENTS	AND GENERAL NO	ITES	74	(37-24)PP	HENRY	6 2
PLOT SCALE = 400.0000 ' / in.	CHECKED -	REVISED -	DEPARTMENT OF TRANSPORTATION								CONTRAC	CT NO. 68F93
PLOT DATE = 5/8/2020	DATE -	REVISED -		SCALE:	SHEET	OF	SHEETS STA.	TO STA.		ILLINOIS FED.	AID PROJECT	

					CONST. CODE			
CODE NO.		ITEM	UNIT	TOTAL QUANTITY	HENRY COUNTY 100% STATE 0006			
7100100 MOBILIZATION			L SUM	1	1			
0100420 TRAFFIC CONTI	ROL AND PROTECTION, STANDA	RD 701411	EACH	2	2			
	ROL AND PROTECTION, STANDA	PD 701406	L SUM	1	1			
	ROL AND PROTECTION, STANDA			1	1			
0100825 TRAFFIC CONT	ROL AND PROTECTION, STANDA	RD 701456	L SUM	1	1			
0107025 CHANGEABLE N	MESSAGE SIGN		CAL DA	10	10			
0556100 PARTIAL DEPTH	H PATCHING (SPECIAL)		SQ YD	613	613			
4421000 PARTIAL DEPTH	1 PATCHING		TON	78	78			
DESIGNED - DRAWN - CHECKED -	REVISED – REVISED – REVISED –	STATE OF ILLINOIS DEPARTMENT OF TRANSPORTATION		SUMMARY (OF QUANTITIES	F.A. RTE 74	I. SECTION (37-24)PP	COL HE COM

	33(69F93 Sheet Set.dgn	
	T\STD&PLNS\SQUAD 8\68F9:	
MUDEL. Delault	FILE NAME: S:\GEN\DRAFT	

USER NAME = mitchellag	DESIGNED -	REVISED -						1
	DRAWN -	REVISED -	STATE OF ILLINOIS		S	UMMARY	' OF QUA	١
PLOT SCALE = 400.0000 ' / in.	CHECKED -	REVISED -	DEPARTMENT OF TRANSPORTATION					
PLOT DATE = 5/8/2020	DATE -	REVISED -		SCALE:	SHEET	OF	SHEETS	
								-

	PARTIAL DEPTH PATCHING 2.25"							
Location	LENGTH	WIDTH	NUMBER OF PATCHES	PARTIAL DEPTH PATCHING (SPECIAL)	PARTIAL DEPTH PATCHING			
	FOOT	FOOT		SQ YD	TONS			
RAMP C	55	16	1	98	12.35			
	65	16	1	116	14.62			
RAMP D	225	16	1	400	50.4			
	TOTAL							

MOBILIZATION				
LOCATION	1	L SUM		
JOBSITE		1		
	TOTAL	1		

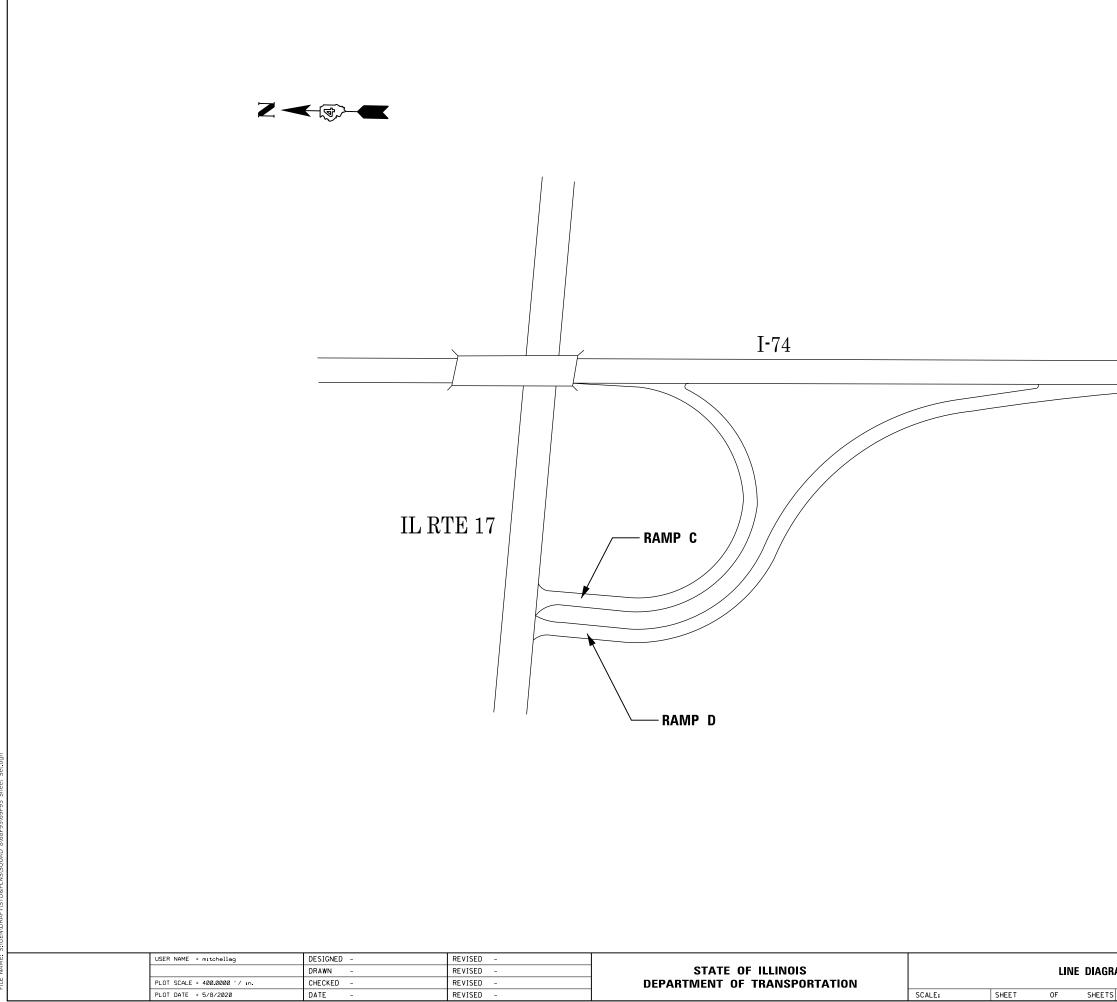
CHANGEABLE MESSAGE SIGN				
LOCATION	CAL DA			
2 SIGNS @ 5 DAYS EACH	10			
TOTAL	10			

TRAFFIC C PROTECTION S		
LOCATIC	DN	L SUM
JOBSITE		1
	TOTAL	1

TRAFFIC CONTROL A PROTECTION STANDARD	
LOCATION	EACH
JOBSITE	2
TOTAL	2

TRAFFIC CONTROL A PROTECTION STANDARD	
LOCATION	L SUM
JOBSITE	1
TOTAL	1

USER NAME = mitchellag	DESIGNED -	REVISED -								SECTION	COUNTY	TOTAL SHEET SHEETS NO.	
	DRAWN -	REVISED -	STATE OF ILLINOIS		SCHEDULE OF QUANTITIES				74	(37-24)PP	HENRY	6 4	
PLOT SCALE = 400.0000 ' / in.	CHECKED -	REVISED -	DEPARTMENT OF TRANSPORTATION							CONTRACT NO. 6			
PLOT DATE = 5/8/2020	DATE -	REVISED -		SCALE:	SHEET	OF	SHEETS STA.	TO STA.		ILLINOIS FED.			



				SECTION	COUNTY	TOTAL SHEETS	SHEET NO.			
GRAM		74	(37-24)PP	HENRY	HENRY 6					
					CONTRACT	NO. 6	8F93			
TS	STA.	TO STA.	ILLINOIS FED. AID PROJECT							

USER NAME = mitchellag	DESIGNED -	REVISED -		EXISTING TYPICAL SECTION					F.A.I.	SECTION	COUNTY	TOTAL SHEET
	DRAWN -	REVISED -	STATE OF ILLINOIS						74	(37-24)PP	HENRY	6 6
PLOT SCALE = 400.0000 ' / in.	CHECKED -	REVISED -	DEPARTMENT OF TRANSPORTATION								CONTRACT	NO. 68F93
PLOT DATE = 5/8/2020	DATE -	REVISED -		SCALE:	SHEET	OF	SHEETS STA.	TO STA.		ILLINOIS FED. AID PROJECT		

- 3. EX HMA SHOULDERS
- 2. EX HMA OVERLAY
- 1. EX 10" STANDARD REINFORCED P.C.C. PAVEMENT

LEGEND



