07-31-2020 LETTING ITEM 033

0

Ο

С

Ç

**STATE OF ILLINOIS DEPARTMENT OF TRANSPORTATION** 

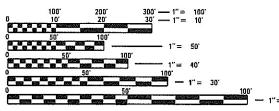
FOR INDEX OF SHEETS, SEE SHEET NO. 2

## PROPOSED **CAPITAL IMPROVEMENT PLANS**

**ROUTE MUN 54 (40TH ST) SECTION MG-QUINCY PARKING LOT IMPROVEMENT ADAMS COUNTY** 

C-96-104-20


PROJECT LOCATION: ... IL 104 & N 40TH ST LAT. 39.936478 LONG. -91.353047



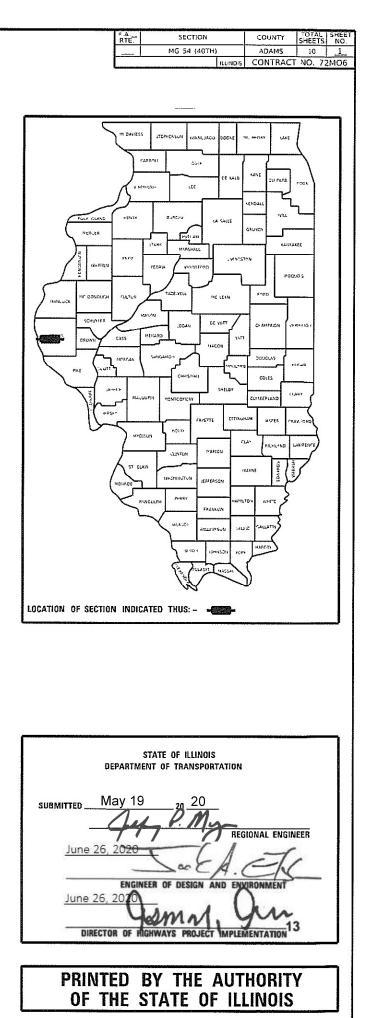
FULL SIZE PLANS HAVE BEEN PREPARED USING STANDARD ENGINEERING SCALES. REDUCED SIZED PLANS WILL NOT CONFORM TO STANDARD SCALES. IN MAKING MEASUREMENTS ON REDUCED PLANS, THE ABOVE SCALES MAY BE USED.

J.U.L.I.E. JOINT UTILITY LOCATION INFORMATION FOR EXCAVATORS 1-800-892-0123 OR 811

PLANS & DESIGN ENGINEER: MIKE IRWIN **DESIGNER: FRANK J. CARABALLO** 



GROSS LENGTH = 260.0 FT. = 0.05 MILE NET LENGTH = 260.0 FT. = 0.05 MILE






INDEX OF SHEETS:

1 COVER SHEET 2 INDEX, STANDARDS AND GENERAL NOTES 3 SUMMARY OF QUANTITIES 4-5 PLANS 6-7 JOINTING PLANS 8-10 CROSS SECTIONS

HIGHWAY STANDARDS:

000001-07 001006 420001-09



	USER NAME = SHARPTD	DESIGNED	REVISED		INDEX OF SHEETS, HIGHWAY STANDARDS,	A SECTION	COUNTY TOTAL SHEET
		DRAWN	REVISED	STATE OF ILLINOIS	· · · ·		10 2
	PLOT SCALE = 40.0000 ' / in.	CHECKED	REVISED -	DEPARTMENT OF TRANSPORTATION	GENERAL NOTES, AND COMMITMENTS		CONTRACT NO.
-	PLOT DATE = 5/13/2020	DATE	REVISED -		SCALE: SHEET OF SHEETS STA TO STA	ILLINOIS FED. AI	ID PROJECT

			100% STATE	
CODE NO.	ITEM	UNIT	TOTAL QUANTITY	6-01165-9999 0005 ADAMS
20200100	EARTH EXCAVATION	CU YD	178	178
40200100	AGGREGATE SURFACE COURSE, TYPE A	TON	20	20
40300200	BITUMINOUS MATERIALS (PRIME COAT)	TON	8	8
40300400	BITUMINOUS MATERIALS (COVER AND SEAL COATS)	TON	14	14
40300500	COVER COAT AGGREGATE	TON	45	45
40300600	SEAL COAT AGGREGATE	TON	56	56
42000301	PORTLAND CEMENT CONCRETE PAVEMENT 8" (JOINTED)	SQ YD	718	718
67100100	MOBILIZATION	L SUM	1	1

C

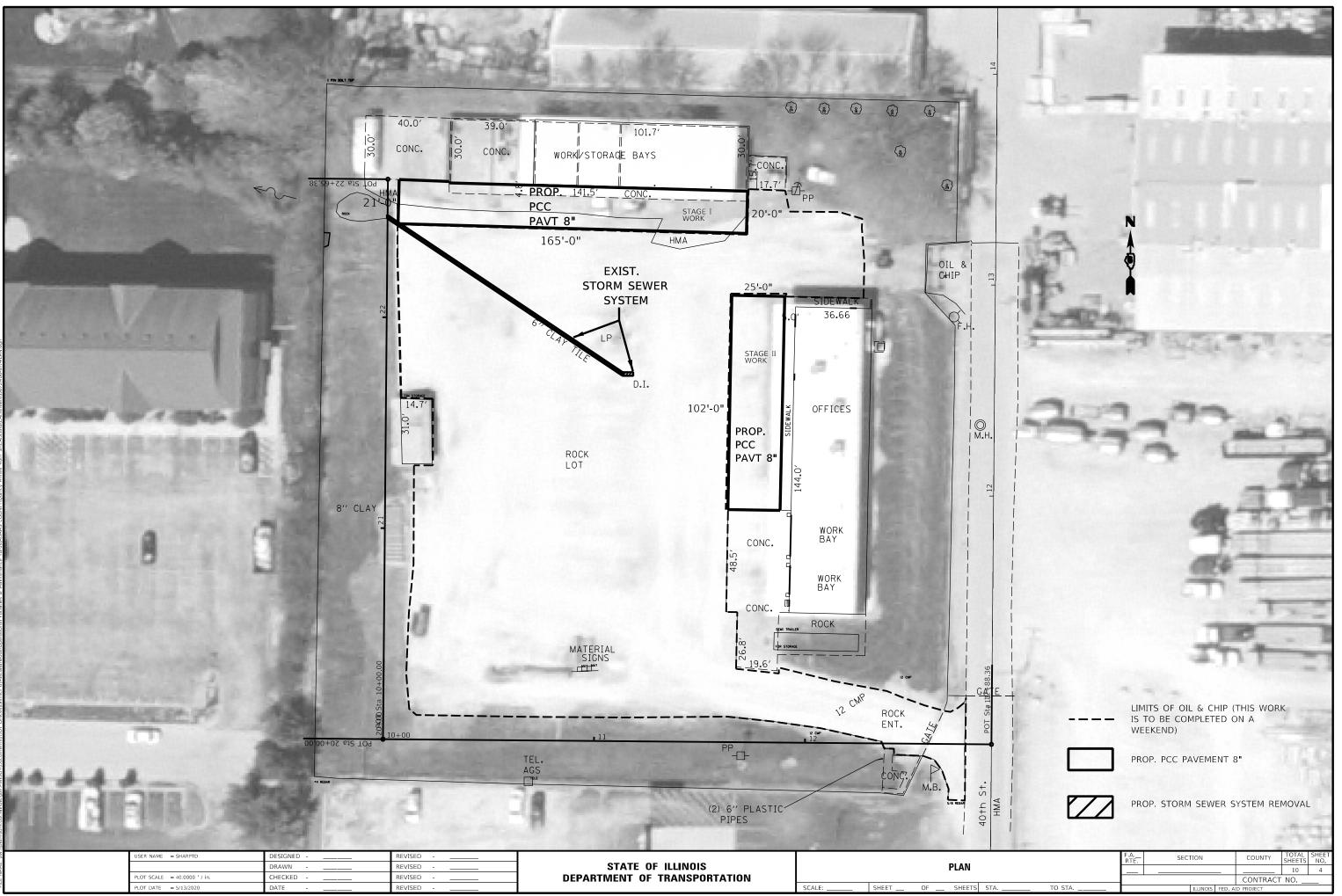
THE APPL THE ENGI

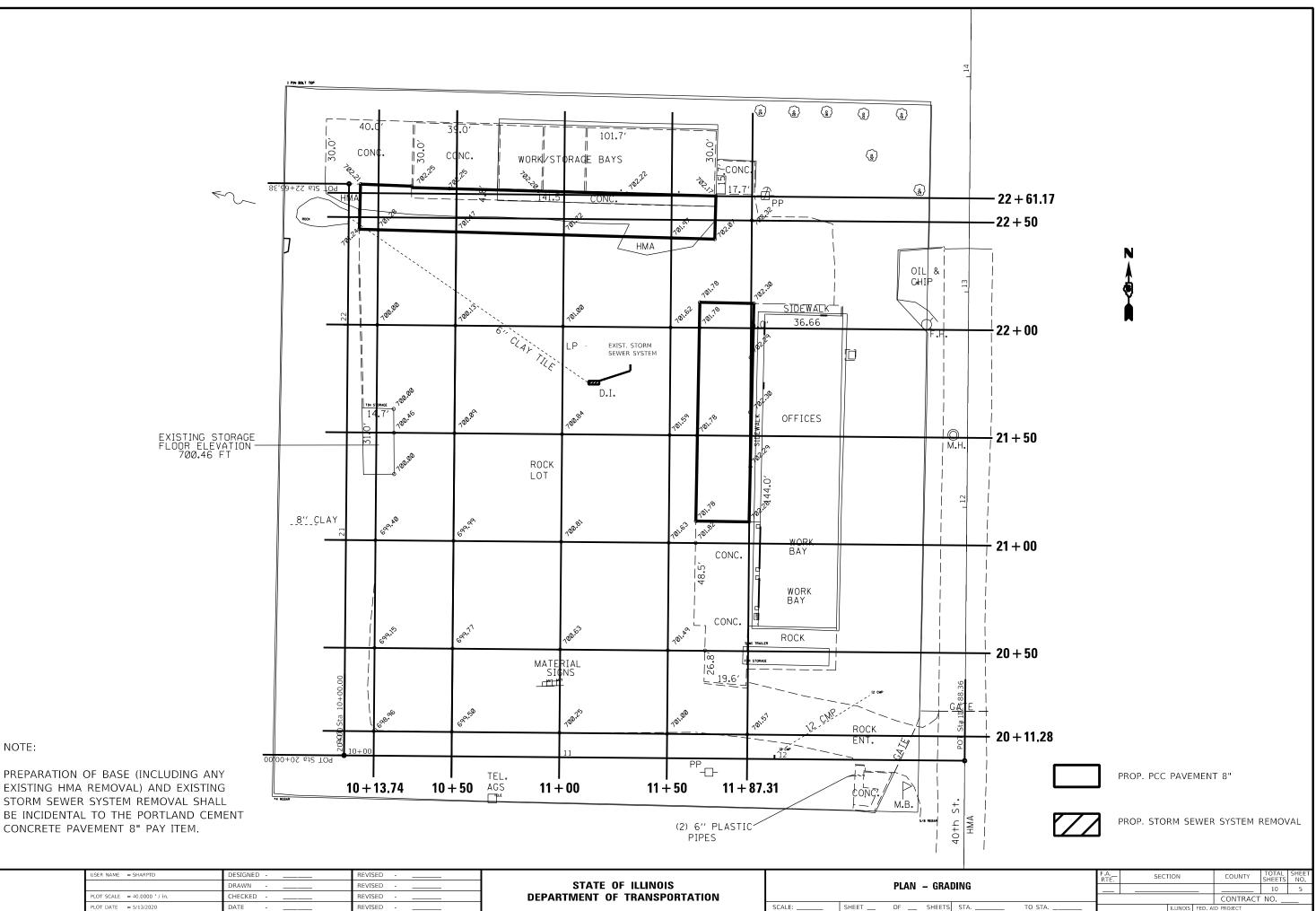
USER NAME = SHARPTD	DESIGNED -	REVISED -						
	DRAWN	REVISED -	STATE OF ILLINOIS		SUN	/MARY	OF QUA	٩ľ
PLOT SCALE = 40.0000 ' / in.	CHECKED -	REVISED -	DEPARTMENT OF TRANSPORTATION					
PLOT DATE = 5/13/2020	DATE	REVISED -		SCALE:	SHEET	OF	SHEETS	4
								-

APPLICATION RATES						
	AGGREGATE	BITUMINOUS MATERIAL				
COVER COAT	25 lb/sq yd	0.32 gal/sq yd				
SEAL COAT	20 lb/sq yd	0.40 gal/sq yd				

LICATION RATES SHOWN ABOVE MAY BE ADJUSTED BY	
GINEER BASED ON FIELD CONDITIONS	

UANTITIES		SE	CTION		COUNTY	TOTAL SHEETS	SHEET NO.
						10	3
					CONTRACT	NO	
S STA TO STA			ILLINOIS	FED. AI	ID PROJECT		

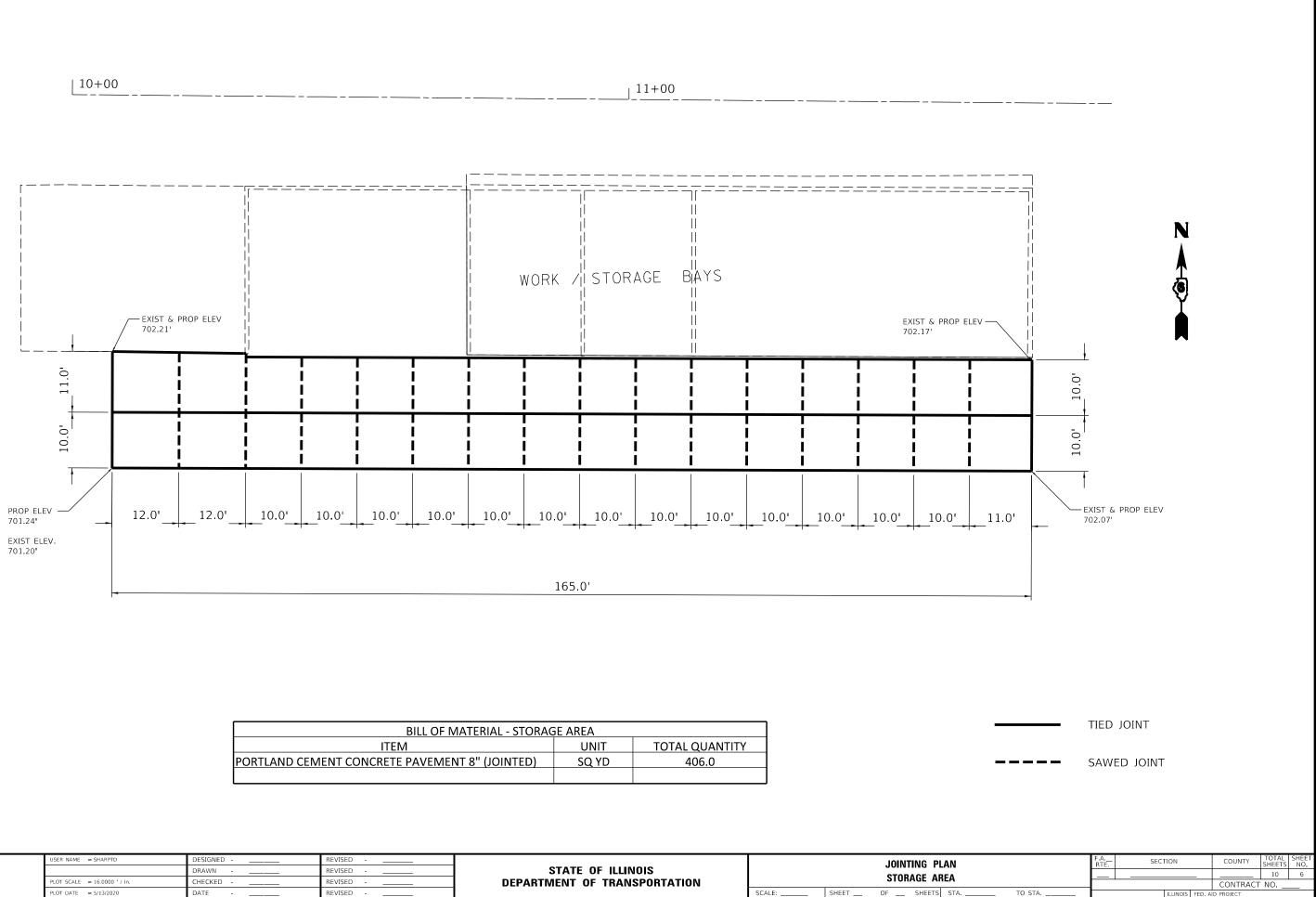




## NOTE:

EXISTING HMA REMOVAL) AND EXISTING STORM SEWER SYSTEM REMOVAL SHALL BE INCIDENTAL TO THE PORTLAND CEMENT CONCRETE PAVEMENT 8" PAY ITEM.

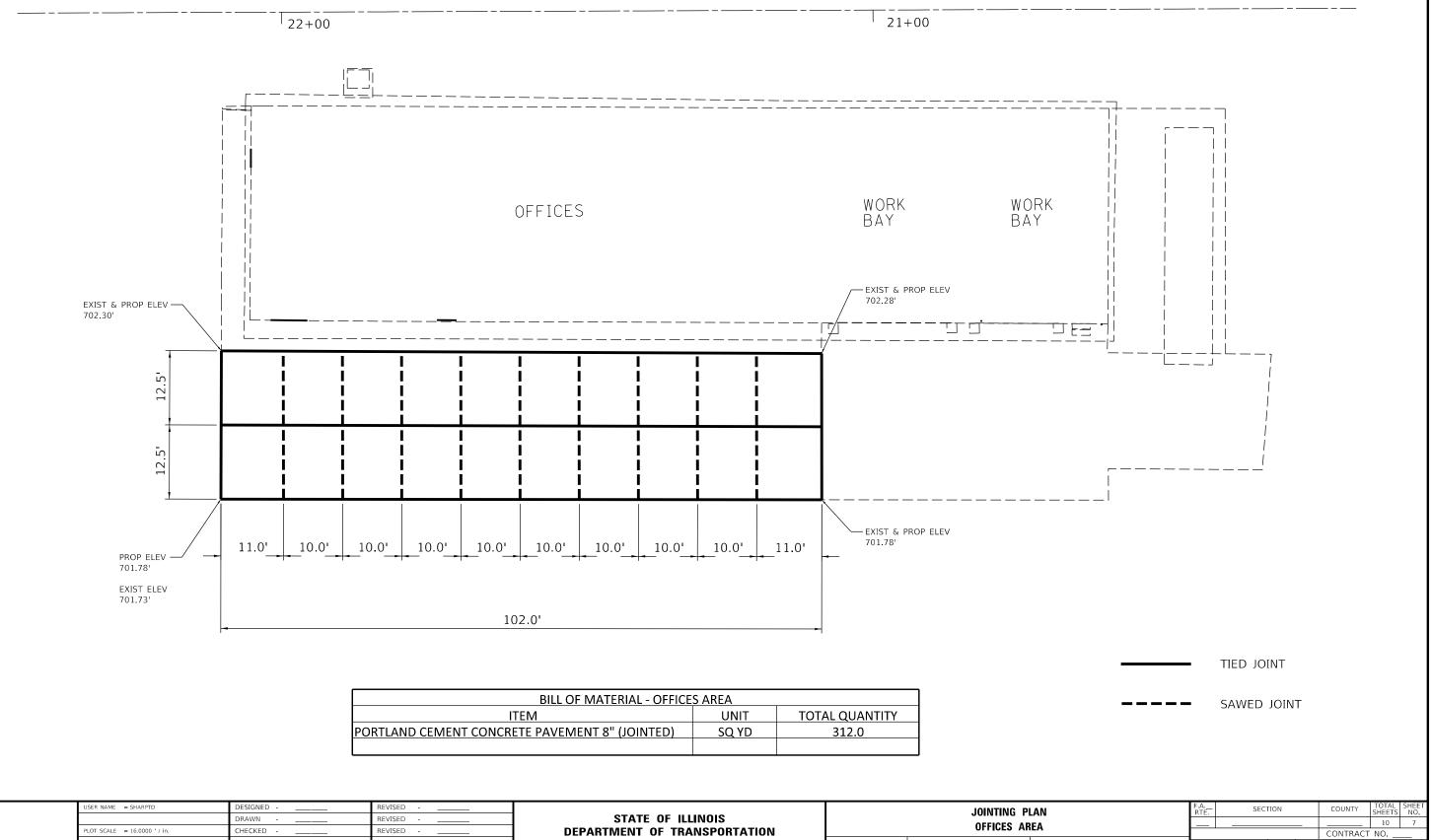
USER NAME = SHARPTD	DESIGNED -	REVISED -					
	DRAWN -	REVISED -	STATE OF ILLINOIS			PLAN	– GRAD
PLOT SCALE = 40.0000 ' / in.	CHECKED -	REVISED -	DEPARTMENT OF TRANSPORTATION				
PLOT DATE = 5/13/2020	DATE -	REVISED -		SCALE:	SHEET	OF	SHEETS
							· · · · · · · · · · · · · · · · · · ·



BILL OF MATERIAL - STORAGE AREA					
ITEM	UNIT	TOTAL QUANTITY			
PORTLAND CEMENT CONCRETE PAVEMENT 8" (JOINTED)	SQ YD	406.0			

USER NAME = SHARPTD	DESIGNED DRAWN	REVISED REVISED -	STATE OF ILLINOIS				TING PLA	
PLOT SCALE = 16.0000 ' / in.	CHECKED -	REVISED -	DEPARTMENT OF TRANSPORTATION			STOR	RAGE ARE	ε
PLOT DATE = 5/13/2020	DATE -	REVISED -		SCALE:	SHEET	OF	SHEETS	





TO STA.

BILL OF MATERIAL - OFFICES AREA						
ITEM	UNIT	TOTAL QUANTITY				
PORTLAND CEMENT CONCRETE PAVEMENT 8" (JOINTED)	SQ YD	312.0				

	USER NAME = SHARPTD	DESIGNED -	REVISED -		JOINTING						
		DRAWN	REVISED STATE OF ILLINOIS								
	PLOT SCALE = 16.0000 ' / in.	CHECKED	REVISED -	DEPARTMENT OF TRANSPORTATION			OFFICES A	KEA			
	PLOT DATE = 5/13/2020	DATE	REVISED -		SCALE:	SHEET	OFSHEET	S STA.			

