STATE OF ILLINOIS DEPARTMENT OF TRANSPORTATION

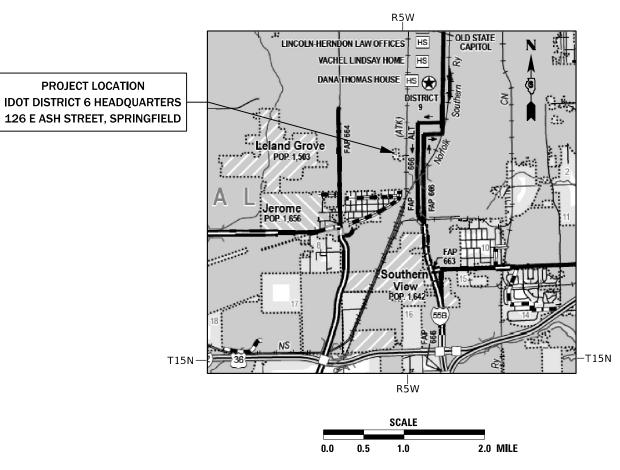
FOR INDEX OF SHEETS, SEE SHEET NO. 2

# PROPOSED HIGHWAY PLANS


VARIOUS ROUTE SECTION D6 ASH ST PARKING LOT 2020

MISCELLANEOUS SANGAMON COUNTY

C-96-114-20



GROSS LENGTH = 528 FT. = 0.1 MILE NET LENGTH = 528 FT. = 0.1 MILE



FULL SIZE PLANS HAVE BEEN PREPARED USING STANDARD ENGINEERING SCALES. REDUCED SIZED PLANS WILL NOT CONFORM TO STANDARD SCALES. IN MAKING MEASUREMENTS ON REDUCED PLANS, THE ABOVE SCALES MAY BE USED.

J.U.L.I.E. Joint Utility Location Information for Excavators 1–800–892–0123 Or 811


PROJECT ENGINEER JAY WAVERING 217-785-9046 PROJECT MANAGER MICHAEL WHITLING 217-524-0239

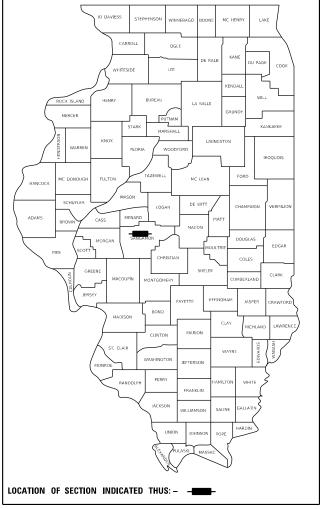
CONTRACT NO. 72M16


 $\bigcirc$ 

 $\bigcirc$ 

 $\bigcirc$ 







### INDEX OF SHEETS

SHEET NO.	PROPOSED PLAN
1	COVER SHEET
2	GENERAL NOTES
3	SUMMARY OF QUANTITIES
4 - 5	EXISTING PLANS

6 - 7 PROPOSED PLANS

#### **GENERAL NOTES**

- 1. ALL ELEVATIONS SHOWN ON THE PLANS ARE ESTABLISHED FROM U.S.G.S. MEAN SEA LEVEL DATUM.
- 2. PAVEMENT MARKINGS TO BE APPLIED UPON COMPLETION BY ILLINOIS DEPARTMENT OF TRANSPORTATION DISTRICT 6 BUREAU OF OPERATIONS.

#### HIGHWAY STANDARDS

NO. DESCRIPTION

000001-07 STANDARD SYMBOLS, ABBREVIATIONS AND PATTERNS 001006 DECIMAL OF AN INCH AND OF A FOOT **701901-0**8 TRAFFIC CONTROL DEVICES

## APPLICATION RATES

THE FOLLOWING RATES OF APPLICATION WERE UTILIZED TO CALCULATE QUANTITIES CRACK FILLING 0.30 LB/FT

	USER NAME = whitlingme	DESIGNED -	REVISED -			GENER/		ES, INDEX OF	SHEFTS	F.A. BTE	SECTION	COUNTY TO	OTAL SHEET HEETS NO.
		DRAWN	REVISED =	STATE OF ILLINOIS		GENERA		STANDARDS	SHEETS	VAR		SANGAMON	2 7
	PLOT SCALE = 100.0000 ' / in.	CHECKED -	REVISED -	DEPARTMENT OF TRANSPORTATION			AND	STANDANDS				CONTRACT N	O. 72M16
]	PLOT DATE = 5/8/2020	DATE	REVISED		SCALE:	SHEET	OF	SHEETS STA.	TO STA.		ILLINOIS FED.	AID PROJECT	
			54						<b>DA</b> 10	LL CT De dilles Le			



NO COMMITMENTS

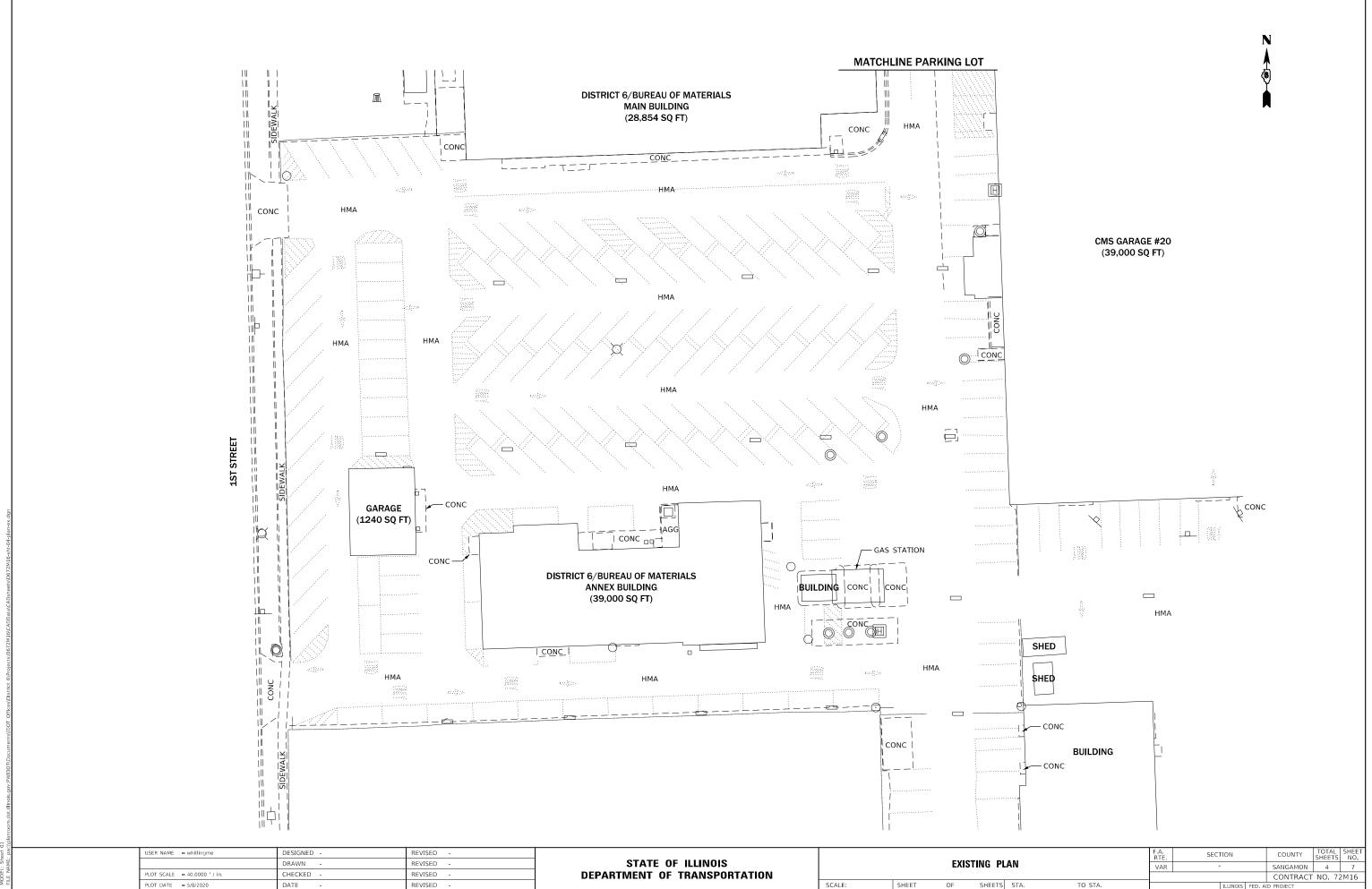
STATE OF ILLINOIS Department of transportation Division of Highways District 6
EXAMINED April 28 20 20
EXAMINED May 7 20 20 Charles The Charles Strength Charles Strength Charles Strength Charles Strength S
EXAMINED April 24 20 A Madria ENGINEER OF PROGRAM DEVELOPMENT

REV. - MS

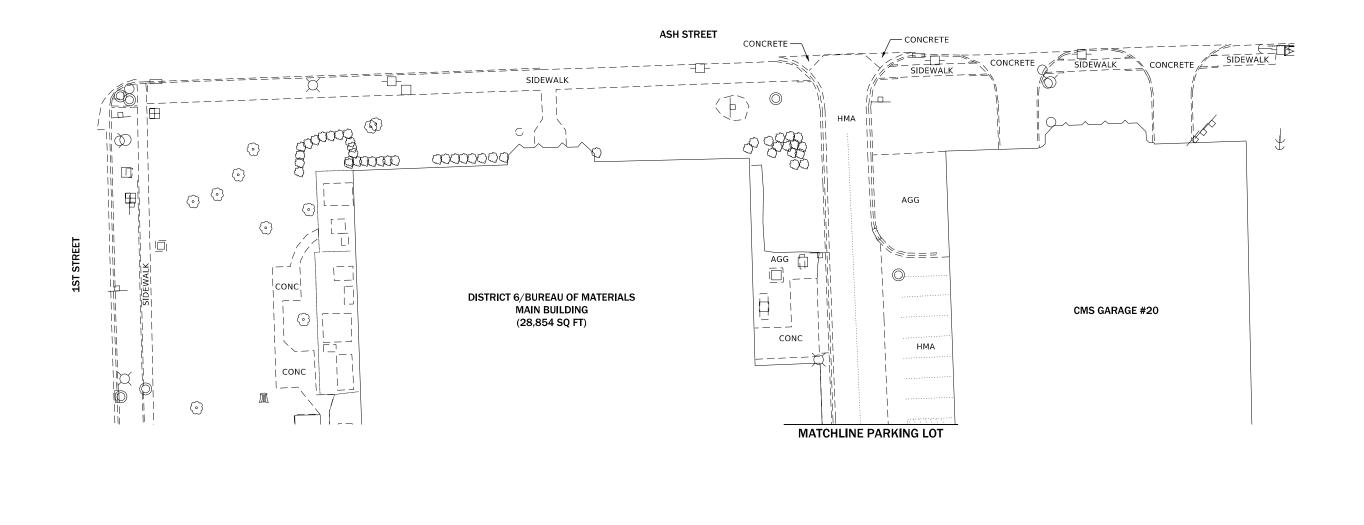
				PPS# 6-01113-9999
				100% STATE
CODE NO .	ITEM	UNIT	TOT AL QUANT I TY	ROADWAY 0005 URBAN
			QUANTETT	
45100100	CRACK ROUTING (PAVEMENT)	FOOT	4000	4000
45100200	CRACK FILLING	POUND	1200	1200
67100100	MOBILIZATION	L SUM	1	1
X0325800	PARKING LOT SEAL COAT	SQ YD	8232	8232

USER NAME = whitlingme	DESIGNED -	REVISED -							F A RTE	SECTION	COUNTY	TOTAL SHEET SHEETS NO.
	DRAWN -	REVISED -	STATE OF ILLINOIS		S	UMMAR	Y OF QUANTITIES		VAR	*	SANGAMON	3 7
PLOT SCALE = 100.0000 ' / in.	CHECKED -	REVISED -	DEPARTMENT OF TRANSPORTATION								CONTRACT	NO. 72M16
PLOT DATE = 5/8/2020	DATE -	REVISED -		SCALE:	SHEET	OF	SHEETS STA.	TO STA.		ILLINOIS FE	D. AID PROJECT	
								D/	ACULICE Dealing	1 -+ 2020		

9	

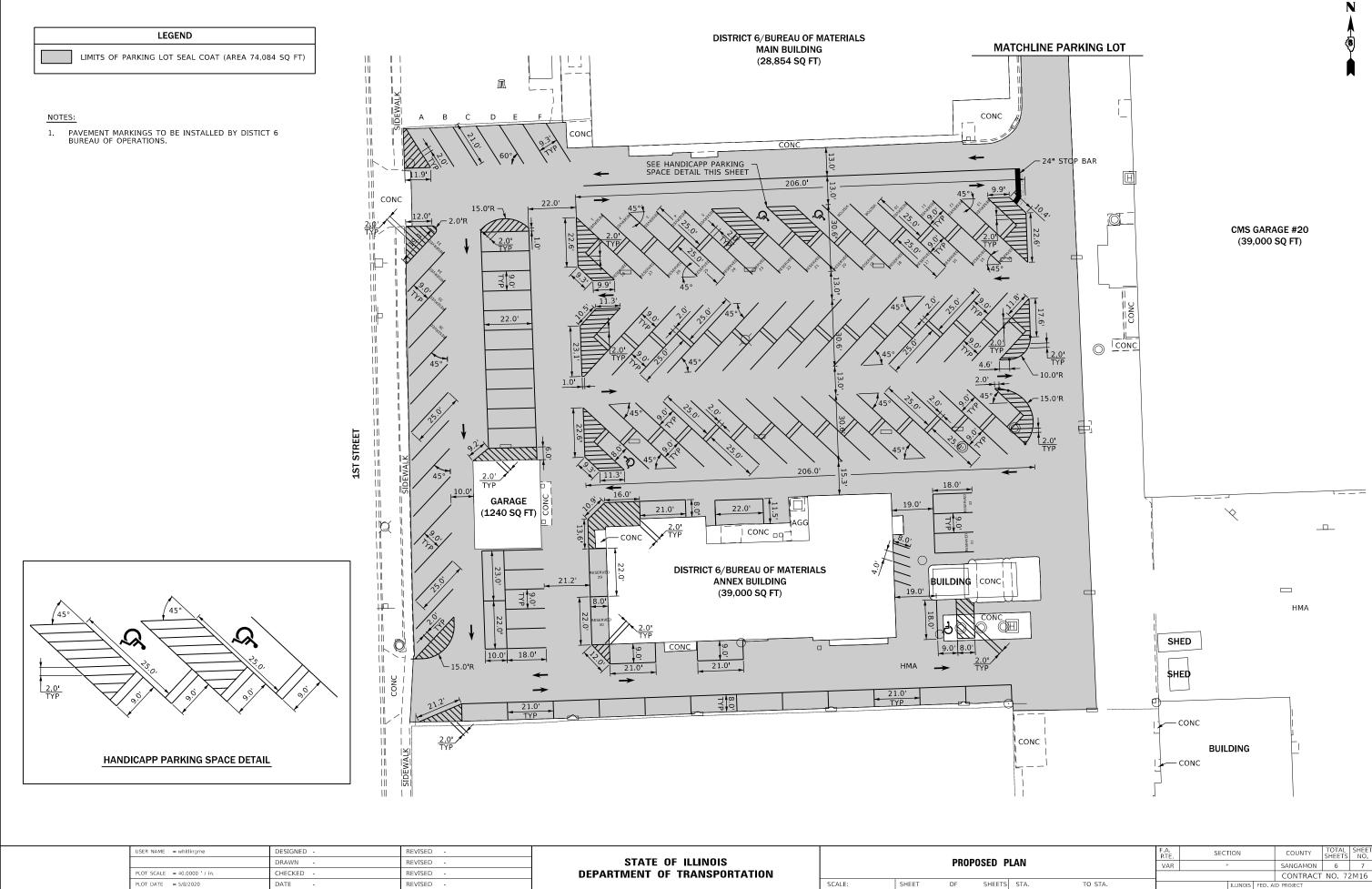


ILLINOIS FED. AID PROJECT

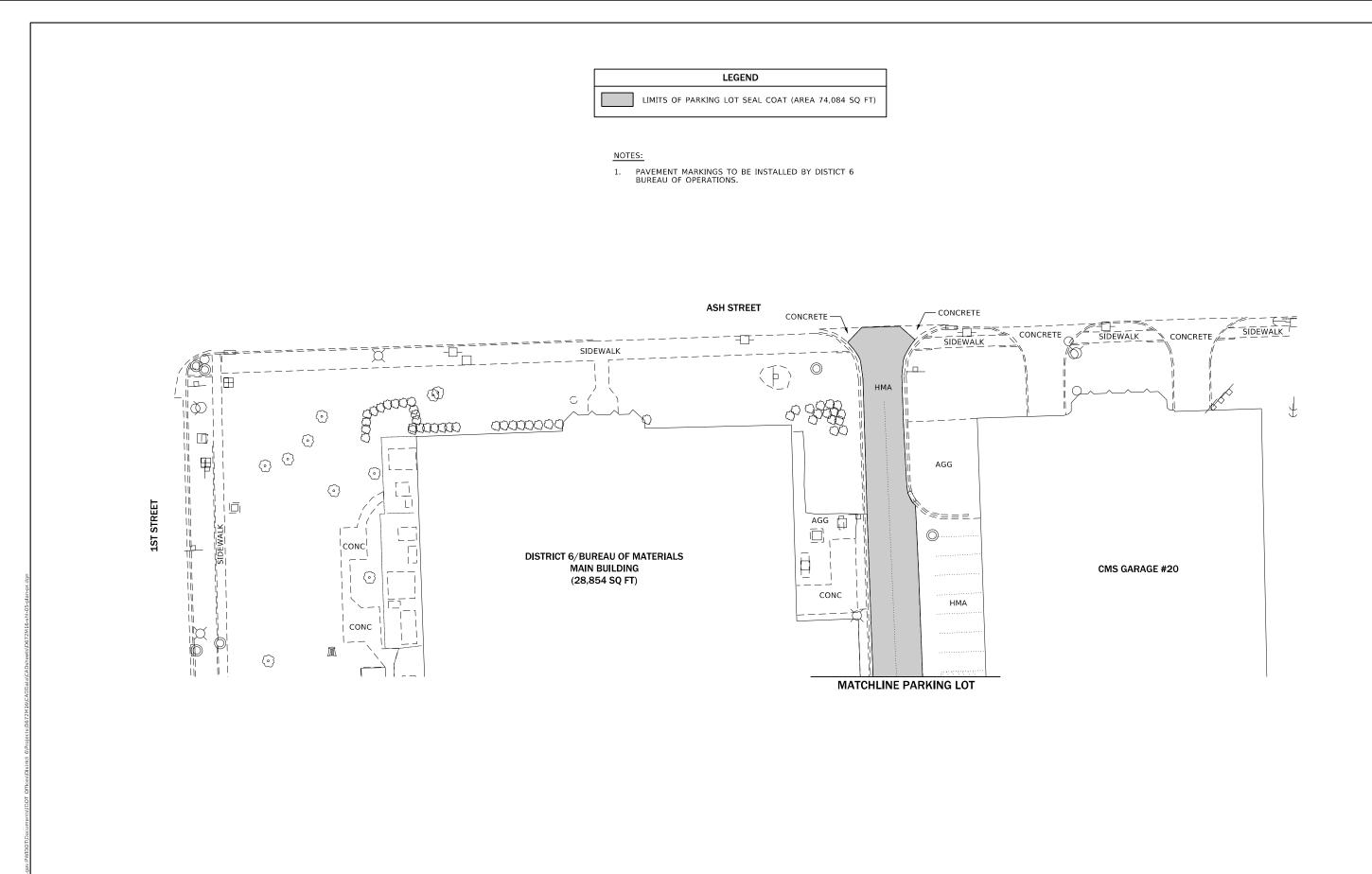


USER NAME = whitlingme	DESIGNED -	REVISED -							F.A. RTE	SECTION	COUNTY	TOTAL SHEET SHEETS NO.
	DRAWN -	REVISED -	STATE OF ILLINOIS			EXISTING P	LAN		VAR	*	SANGAMON	5 7
PLOT SCALE = 40.0000 ' / in.	CHECKED -	REVISED -	DEPARTMENT OF TRANSPORTATION								CONTRACT	T NO. 72M16
PLOT DATE = 5/8/2020	DATE -	REVISED -		SCALE: 1" = 20'	SHEET 1	OF 2 SHEETS	STA.	TO STA.		ILLINOIS FED.	AID PROJECT	





USER NAME = whitlingme	DESIGNED -	REVISED -					
	DRAWN -	REVISED -	STATE OF ILLINOIS			PROP	OSED PL
PLOT SCALE = 40.0000 ' / in.	CHECKED -	REVISED -	DEPARTMENT OF TRANSPORTATION				
PLOT DATE = 5/8/2020	DATE -	REVISED -		SCALE:	SHEET	OF	SHEETS



USER NAME = whitlingme	DESIGNED -	REVISED -									SECTION	COUNTY	TOTAL SHEET SHEETS NO.		
	DRAWN - REVISED -		DRAWN REVISED STATE OF ILLINOIS						PROPOSED PLAN						7 7
PLOT SCALE = 40.0000 ' / in.	CHECKED -	REVISED -	DEPARTMENT OF TRANSPORTATION				,					CONTRACT	Г NO. 72М16		
PLOT DATE = 5/8/2020	DATE -	REVISED -		SCALE: 1" = 20'	SHEET 1	OF 2	SHEETS	STA.	TO STA.		ILLINOIS FED	AID PROJECT			

