ITEM NO. 02A IDOT LETTING: JULY 31, 2020

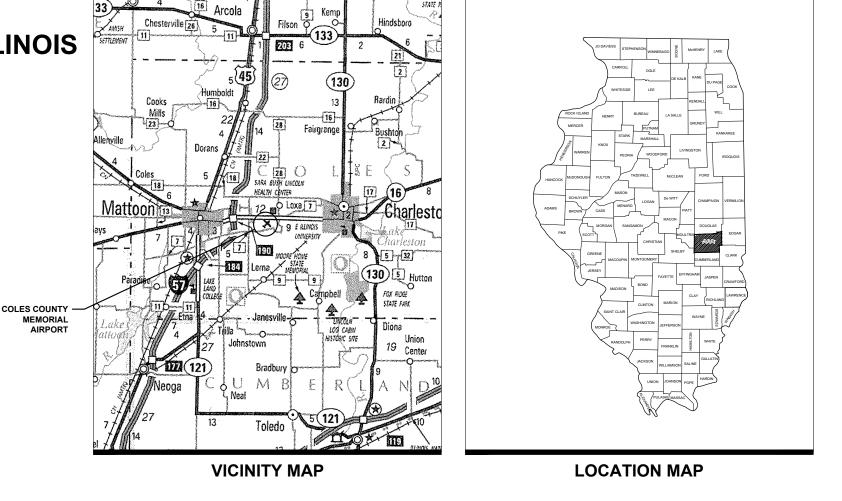
CONSTRUCTION PLANS

REHABILITATE TAXIWAY D

COLES COUNTY AIRPORT AUTHORITY COLES COUNTY MEMORIAL AIRPORT (MTO) MATTOON-CHARLESTON, COLES COUNTY, ILLINOIS

ILLINOIS PROJECT NO. MTO-4799 SBG PROJECT NO. 3-17-SBGP-TBD

JUNE 5, 2020




NOTICE TO CONTRACTORS AND BIDDERS

THESE CONSTRUCTION PLANS RELY UPON THE SPECIAL PROVISIONS AND THE SPECIFICATIONS TO PROVIDE FOR A COMPLETE DESCRIPTION OF THE WORK AND CONSTRUCTION REQUIREMENTS. THE PLANS SHALL ONLY BE USED IN COMBINATION WITH ALL CONTRACT DOCUMENTS.

No.	Issue/Description	Sheets Changed	Date	Ву

PREPARED BY:

HANSON PROFESSIONAL SERVICES INC. 1525 S. Sixth St. Springfield, Illinois 62703 Telephone: 217.788.2450 Fax: 217.788.2503



CO068 TOTAL SHEETS = 49

	SHEET LIST				
SHEET NO.	SHEET TITLE				
1	COVER SHEET				
2	SUMMARY OF QUANTITIES				
3	SCOPE OF WORK				
4	SAFETY PLAN - PHASE 1				
5	SAFETY PLAN - PHASE 2				
6	SAFETY PLAN - NOTES AND DETAILS				
7	TYPICAL PAVEMENT SECTIONS - SHEET 1				
8	TYPICAL PAVEMENT SECTIONS - SHEET 2				
9	PAVEMENT PATCHING DETAILS				
10	MISC. DETAILS				
11	PAVEMENT PREPARATION PLAN TWY A & TWY D3				
12	PAVEMENT PREPARATION TWY D & TWY D5 - SHEET 1				
13	PAVEMENT PREPARATION TWY D & TWY D5 - SHEET 2				
14	PAVEMENT PREPARATION TWY D, D4, & TWY D5 - SHEET 3				
15	PROPOSED PLAN AND PROFILE TWY A & TWY D3				
16	PROPOSED PLAN AND PROFILE TWY D & TWY D5 - SHEET 1				
17	PROPOSED PLAN AND PROFILE TWY D & TWY D5 - SHEET 2				
18	PROPOSED PLAN AND PROFILE TWY D, D4, & TWY D5 - SHEET 3				
19	PROPOSED STAKING PLAN TWY A & TWY D3				
20	PROPOSED STAKING PLAN TWY D & TWY D5 - SHEET 1				
21	PROPOSED STAKING PLAN TWY D & TWY D5 - SHEET 2				
22	PROPOSED STAKING PLAN D TWY D, D4, & TWY D5 - SHEET 3				
23	PROPOSED MARKING PLAN TWY A & TWY D3				
24	PROPOSED MARKING PLAN TWY D & TWY D5 - SHEET 1				
25	PROPOSED MARKING PLAN TWY D & TWY D5 - SHEET 2				
26	PROPOSED MARKING PLAN TWY D, D4, & TWY D5 - SHEET 3				
27	MARKING DETAILS - SHEET 1				
28	MARKING DETAILS - SHEET 2				
29	TWY A & TWY D3 CROSS-SECTIONS - STA. 11+36 - STA. 14+50				
30	TWY A & TWY D3 CROSS-SECTIONS - STA. 15+00 - STA. 17+50				
31	TWY A & TWY D3 CROSS-SECTIONS - STA. 18+00 - STA. 19+30				
32	TWY D & TWY D5 CROSS-SECTIONS - STA. 2+61 - STA. 4+50				
33	TWY D & TWY D5 CROSS-SECTIONS - STA. 5+00 - STA. 7+50				
34	TWY D & TWY D5 CROSS-SECTIONS - STA. 8+00 - STA. 9+50				
35	TWY D & TWY D5 CROSS-SECTIONS - STA. 10+00 - STA. 11+50				
36	TWY D & TWY D5 CROSS-SECTIONS - STA. 12+00 - STA. 13+50				
37	TWY D & TWY D5 CROSS-SECTIONS - STA. 12:00 - STA. 16:50				
38	TWY D & TWY D5 CROSS-SECTIONS - STA. 17+00 - STA. 19+50				
39	TWY D & TWY D5 CROSS-SECTIONS - STA. 20+00 - STA. 22+50				
40	TWY D & TWY D5 CROSS-SECTIONS - STA. 20100 - STA. 22130				
40	TWY D & TWY D5 CROSS-SECTIONS - STA. 25+00 - STA. 24+00 TWY D & TWY D5 CROSS-SECTIONS - STA. 25+00 - STA. 25+75				
41	TWY D & TWY D5 CROSS-SECTIONS - STA. 25+00 - STA. 25+75 TWY D & TWY D5 CROSS-SECTIONS - STA. 26+00 - STA. 26+25				
42	TWY D & TWY D5 CROSS-SECTIONS - STA. 26+00 - STA. 26+25 TWY D & TWY D5 CROSS-SECTIONS - STA. 26+50 - STA. 26+75				
44	TWY D & TWY D5 CROSS-SECTIONS - STA. 27+00 - STA. 28+00				
45	TWY D & TWY D5 CROSS-SECTIONS - STA. 28+50 - STA. 29+03				
46	TWY D4 CROSS-SECTIONS - STA. 0+00 - STA. 3+50				
47	TAXI GUIDANCE SIGN MODIFICATION PLAN				
48	TAXI GUIDANCE SIGN SCHEDULE				
49	STORM WATER POLLUTION PREVENTION PLAN (SWPPP)				

SUMMARY OF QUANTITIES						
ITEM NO.	DESCRIPTION	UNIT	TOTAL QUANTITY	AS-BUILT QUANTITY		
AR125932	REPLACE SIGN PANEL	EACH	32			
AR150510	ENGINEER'S FIELD OFFICE	L.S.	1			
AR150520	MOBILIZATION	L.S.	1			
AR150530	TRAFFIC MAINTENANCE	L.S.	1			
AR150540	HAUL ROUTE	L.S.	1			
AR152480	SHOULDER ADJUSTMENT	S.Y.	8,016			
AR201661	CLEAN & SEAL BITUMINOUS CRACKS	L.F.	5,000			
AR201670	CRACK CONTROL FABRIC	S.Y.	834.0			
AR401614	BIT. SURF. CSEMETHOD II, SUPERPAVE	TON	5,950			
AR401630	BITUMINOUS SURFACE TEST SECTION	EACH	1			
AR401650	BITUMINOUS PAVEMENT MILLING	S.Y.	24,870			
AR401660	SAW & SEAL BIT. JOINTS	L.F.	1,435			
AR401663	LONGITUDINAL JOINT SEALANT	L.F.	12,500			
AR401915	REM & REP BIT PAVEMENT-TYPE A	S.Y.	634			
AR401916	REM & REP BIT PAVEMENT-TYPE B	S.Y.	100			
AR603510	BITUMINOUS TACK COAT	GAL.	7,500			
AR605540	CLEAN & SEAL JOINTS	L.F.	50			
AR620520	PAVEMENT MARKING-WATERBORNE	S.F.	7,006			
AR620525	PAVEMENT MARKING-BLACK BORDER	S.F.	7,841			
AR620555	PREFORMED THERMOPLASTIC	S.F.	746			
AR620900	PAVEMENT MARKING REMOVAL	S.F.	2,080.0			
AR901510	SEEDING	ACRE	2.0			
AR908510	MULCHING	ACRE	2.0			

GENERAL NOTES

- 1 AND SPECIFICATIONS.
- FNGINEER
- 3. THE GENERAL PROJECT AREA.
- ADDITIONAL COST TO THE CONTRACT.
- FACILITIES
- 6. THE PRE-CONSTRUCTION MEETING.
- PERSONNEL.
- 9. DRAWINGS HE WILL PREPARE.
- EXISTING UNDERGROUND UTILITIES.

- THAT PERIOD HAVE BEEN RECEIVED.

UTILITY NOTE

THE LOCATION, SIZE, AND TYPE OF MATERIAL OF EXISTING UNDERGROUND AND/OR ABOVEGROUND UTILITIES INDICATED ON THE PLANS ARE NOT REPRESENTED AS BEING ACCURATE, SUFFICIENT OR COMPLETE. NEITHER THE OWNER NOR THE ENGINEER ASSUMES ANY RESPONSIBILITY WHATEVER IN RESPECT TO THE ACCURACY, COMPLETENESS, OR SUFFICIENCY OF THE INFORMATION. THERE IS NO GUARANTEE, EITHER EXPRESSED OR IMPLIED, THAT THE LOCATIONS, SIZE AND TYPE OF MATERIAL OF EXISTING UNDERGROUND UTILITIES INDICATED ARE REPRESENTATIVE OF THOSE TO BE ENCOUNTERED IN THE CONSTRUCTION. IT SHALL BE THE CONTRACTOR'S RESPONSIBILITY TO DETERMINE THE ACTUAL LOCATION OF ALL SUCH FACILITIES, INCLUDING SERVICE CONNECTIONS TO UNDERGROUND UTILITIES. PRIOR TO CONSTRUCTION, THE CONTRACTOR SHALL NOTIFY THE UTILITY COMPANIES OF HIS OPERATIONAL PLANS AND SHALL OBTAIN FROM THE RESPECTIVE UTILITY COMPANIES DETAILED INFORMATION AND ASSISTANCE RELATIVE TO THE LOCATION OF THEIR FACILITIES AND THE WORKING SCHEDULE OF THE COMPANIES FOR REMOVAL OR ADJUSTMENT WHERE REQUIRED. IN THE EVENT AN UNEXPECTED UTILITY INTERFERENCE IS ENCOUNTERED DURING CONSTRUCTION, THE CONTRACTOR SHALL IMMEDIATELY NOTIFY THE UTILITY COMPANY OF JURISDICTION. THE OWNER'S REPRESENTATIVE AND/OR THE RESIDENT ENGINEER SHALL ALSO BE IMMEDIATELY NOTIFIED. ANY DAMAGE TO SUCH MAINS AND SERVICES SHALL BE RESTORED TO SERVICE AT ONCE AND PAID FOR BY THE CONTRACTOR AT NO ADDITIONAL COST TO THE CONTRACT. ALL UTILITY CABLES AND LINES SHALL BE LOCATED BY THE RESPECTIVE UTILITY. <u>CONTACT JULIE (JOINT UTILITY LOCATION INFORMATION FOR EXCAVATORS) FOR UTILITY</u> <u>INFORMATION, PHONE: 1-800-892-0123.</u> CONTACT THE FAA (FEDERAL AVIATION ADMINISTRATION) FOR ASSISTANCE IN LOCATING FAA CABLES AND UTILITIES. LOCATION OF FAA POWER, CONTROL, AND COMMUNICATION CABLES SHALL BE COORDINATED WITH AND/OR LOCATED BY THE FAA. ALSO CONTACT AIRPORT DIRECTOR/MANAGER AND AIRPORT PERSONNEL FOR ASSISTANCE IN LOCATING UNDERGROUND AIRPORT CABLES AND/OR UTILITIES. ALSO COORDINATE WORK WITH ALL ABOVEGROUND UTILITIES.

J.U.L.I.E. INFORMATION

COUNTY	COLES
CITY	MATTOON
TOWNSHIP	LAFAYETTE
SECTION NO.	14,15,22,23
ADDRESS	COLES COUNTY MEMORIAL AIRPORT
	432 AIRPORT ROAD
	MATTTON, ILLINOIS 61938

THE PROJECT PAY ITEMS ARE INTENDED TO BE INCLUSIVE OF ALL WORK TO BE PERFORMED AS SHOWN IN THESE PLANS. ALL INCIDENTAL WORK REQUIRED TO COMPLETE THE PROJECT TO THE SATISFACTION OF THE RESIDENT ENGINEER IS TO BE INCLUDED IN THE COSTS OF PERFORMING THESE ITEMS. THE CONTRACTOR SHALL FURNISH ALL LABOR, MATERIAL, EQUIPMENT, AND TRANSPORTATION NECESSARY TO CONSTRUCT ALL ELEMENTS OF THE PROJECT AS DESCRIBED IN THE CONSTRUCTION PLANS

2. THE RULES, REGULATIONS, AND SPECIFICATIONS ENUMERATED HEREIN SHALL BE CONSIDERED AS MINIMUM REQUIREMENTS. THEY SHALL NOT PROHIBIT THE CONTRACTOR FROM FURNISHING AND INSTALLING HIGHER GRADES OF MATERIAL THAN ARE SPECIFIED HEREIN. IF APPROVED BY THE

ACCESS TO THE SITE SHALL BE RESTRICTED EXCLUSIVELY TO THE DESIGNATED CONSTRUCTION ENTRANCE, STAGING AREA, AND HAUL ROUTE. NO EQUIPMENT OR PERSONNEL SHALL BE PERMITTED OUTSIDE

4. IT SHALL BE THE RESPONSIBILITY OF THE CONTRACTOR TO PROTECT AND KEEP CLEAN OF DEBRIS ALL EXISTING AIRFIELD AND ROADWAY PAVEMENTS AT ALL TIMES. ANY DAMAGE TO EXISTING ELECTRICAL, DRAINAGE, AND PAVEMENT STRUCTURES SHALL BE IMMEDIATELY REPAIRED AT NO

5. CONTRACTOR IS REQUIRED TO PROVIDE THEIR OWN RESTROOM

THE LOCATION OF THE ENGINEER'S FIELD OFFICE WILL BE DETERMINED AT

7. THE OWNER SHALL HAVE THE RIGHT OF FIRST REFUSAL FOR ALL SALVAGEABLE MATERIAL REMOVED ON THE PROJECT.

8. THE CONTRACTOR SHALL BE RESPONSIBLE FOR OBTAINING PERMITS FOR HAULING ON PUBLIC ROADS, AS APPLICABLE, THE CONTRACTOR SHALL BE RESPONSIBLE FOR CORRECTING ANY DAMAGES TO ANY PAVEMENTS (PUBLIC OR PRIVATE) CAUSED BY HIS/HER CONSTRUCTION EQUIPMENT OR

THE CONTRACTOR SHALL PROVIDE ONE SET OF PRELIMINARY REDLINED RECORD DRAWINGS TO THE RESIDENT ENGINEER AT THE COMPLETION OF THE PROJECT FOR INCORPORATION INTO THE OFFICIAL RECORD

10. APPROXIMATE LOCATIONS OF UNDERGROUND UTILITIES ARE SHOWN THROUGHOUT THESE PLANS. THE CONTRACTOR SHALL DETERMINE EXACT LOCATIONS AND PROTECT THESE UTILITIES DURING CONSTRUCTION. ANY UTILITIES DAMAGED DURING CONSTRUCTION SHALL BE REPAIRED AT THE CONTRACTOR'S EXPENSE. CONTRACTOR SHALL COORDINATE WITH THE PROPER AUTHORITIES FOR THE PURPOSE OF LOCATING AND PROTECTING

11. NPDES PERMIT - THIS PROJECT WILL DISTURB MORE THAN 1 ACRE, THEREFORE A NPDES PERMIT IS REQUIRED.

12. MATERIAL CERTIFICATIONS - MATERIALS CANNOT BE INSTALLED UNTIL ALL THE MATERIAL CERTIFICATIONS FOR THAT ITEM HAVE BEEN RECEIVED. REVIEWED AND ACCEPTED BY THE RESIDENT ENGINEER. MATERIALS INSTALLED WITHOUT APPROVAL ARE SUBJECT TO REMOVAL AND REPLACEMENT AT THE CONTRACTOR'S EXPENSE.

13. <u>CERTIFIED PAYROLLS</u> - THE RESIDENT ENGINEER <u>CANNOT</u> FORWARD A CONSTRUCTION REPORT FOR PAYMENT TO THE IDOT-DIVISION OF AERONAUTICS FOR PROCESSING UNTIL <u>ALL</u> CERTIFIED PAYROLLS FOR



Offices Nationwide www.hanson-inc.com

Hanson Professional Services Inc. 1525 S. 6th Street Springfield, IL 62568 phone: 217-788-2450 fax: 217-788-2503

Illinois Licensed Professional Service Corporation #184-001084



REHABILITATE TAXIWAY D

IDA No: MTO-4799 SBG Project No: 3-17-SBGP-TBD Contract No. CO068

			_		
				-	
NO.	DATE	DESCRIPTION			
NO.	DATE	DES	DWN	REV	
ISSUE:	SSUE: 06/05/2020				

PROJECT NO: 19A0116 CAD FILE: G-002-SOQ.DWG DESIGN BY: MID 04/24/2020 DRAWN BY: MJD 04/24/2020 REVIEWED BY: KBS 06/04/2020

SHEET TITLE

SUMMARY OF QUANTITIES

SCOPE OF WORK

PROJECT CONSISTS OF VARIABLE DEPTH APHALT MILLING, HMA OVERLAY, HMA PATCHING, HMA CRACK SEALING, WATERBORNE AND PREFORMED THERMOPLASTIC AIRFIELD MARKING, SHOULDER ADJUSTMENT, SEEDING, AND MULCHING ON TAXIWAY D, D3, D4, D5, AND A PORTION OF TAXIWAY A. TAXIWAY GUIDANCE SIGN PANEL REPLACEMENTS WILL ALSO BE INCLUDED.

GENERAL

- THE COLES COUNTY MEMORIAL AIRPORT IS A FAA PART 139, 2. NON-TOWER CONTROLLED, GENERAL AVIATION AIRPORT COMPRISED OF TWO PAVED RUNWAYS AND ONE SOD SHORT TAKEOFF AND LANDING (STOL) RUNWAY.
- 3. THE PROPOSED CONSTRUCTION WILL REQUIRE THE CLOSURE OF TAXIWAY D NORTH OF TAXIWAY B FOR THE PROJECT DURATION, AND THE PERIODIC CLOSURE OF RUNWAY 6-24. RUNWAY 11-29 SHALL REMAIN OPEN AT ALL TIMES
- WHEN OPEN DURING PHASE 2, RUNWAY 6-24 WILL BE TEMPORARILY REDUCED VIA NOTAM TO CATEGORY B. GROUP-II, WITH A VISUAL-ONLY APPROACH TO RUNWAY 24.

AIRFIELD SAFETY

- 5. AIRFIELD SAFETY SHALL BE HELD PARAMOUNT AT ALL TIMES. ANY INDIVIDUALS RESPONSIBLE FOR INCURSIONS OR POTENTIAL INCURSIONS WITH AIR TRAFFIC DUE TO NON-COMPLIANCE WITH REQUIREMENTS SET FORTH IN THESE PLANS, SPECIFICATIONS, SPECIAL PROVISIONS, AND FAA ADVISORY CIRCULAR 150/5370-2 (CURRENT EDITION) WILL BE SUBJECT TO AN IMMEDIATE SUSPENSION OF DRIVING PRIVILEGES ON THE AIRPORT OR A COMPLETE RESTRICTION FROM ENTERING THE AIR OPERATIONS AREA ALTOGETHER. THE AIRPORT MANAGER OR RESIDENT ENGINEER/TECHNICIAN MAY STOP THE WORK AT ANY TIME THEY BELIEVE AIRFIELD SAFETY IS BEING COMPROMISED.
- AIRPORT SECURITY WILL BE MAINTAINED AT ALL TIMES. ONLY CONTRACTOR EMPLOYEES SHALL BE ALLOWED WITHIN THE PROJECT LIMITS, GATES SHALL BE CLOSED AT ALL TIMES UNLESS THE CONTRACTOR IS IN A CONTINUOUS HAULING OPERATIONS, DURING WHICH TIME HE WILL PROVIDE A PERSON TO MONITOR THE GATE AREA.
- RADIO CONTROL THE CONTRACTOR WILL BE REQUIRED TO BE IN TWO-WAY RADIO CONTACT WITH THE AIRPORT UNICOM (122.70 MHz) ANY TIME THERE ARE WORKERS OR EQUIPMENT ON THE AIRFIELD

LOCATION

BEGIN

PC

PT

PI

CC

END

BEGIN

PC

PT

PI

CC

END

BEGIN

END

ž

ALIGNMENT DATA

0+00

24+80.95

26+77.30

29+52.80

16+40.01

17+27.09

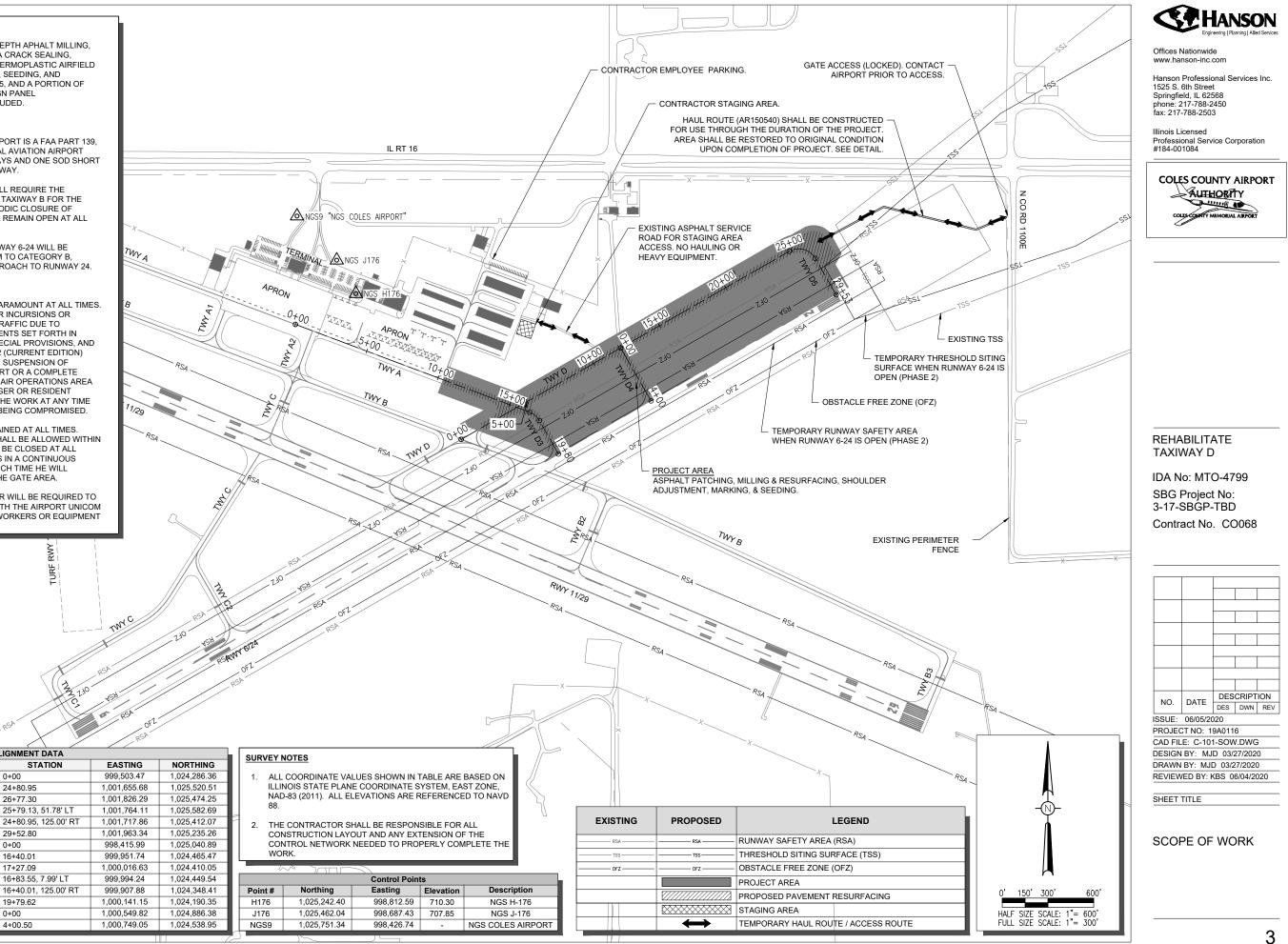
19+79.62

0+00

4+00 50

0+00

STATION

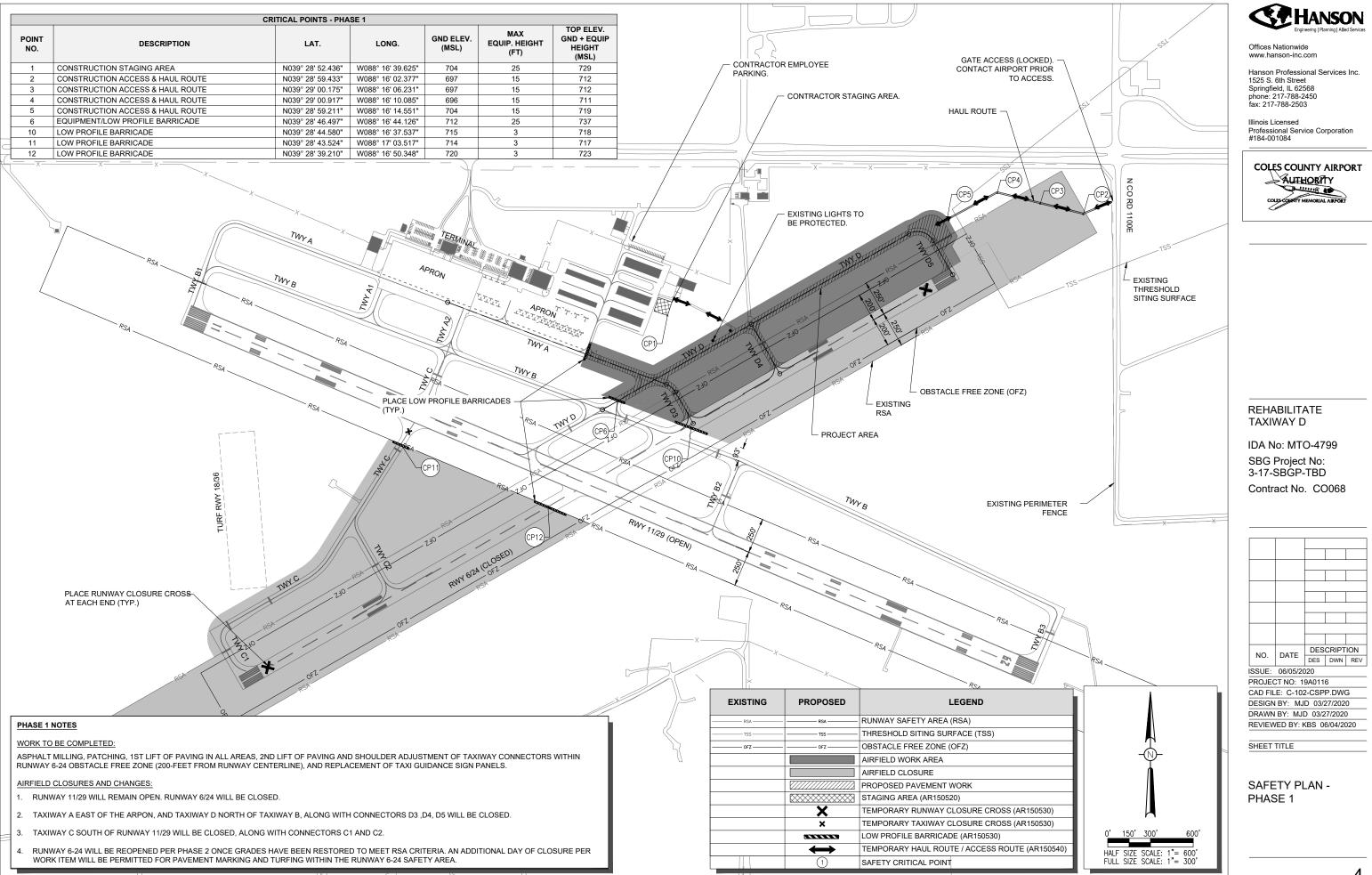


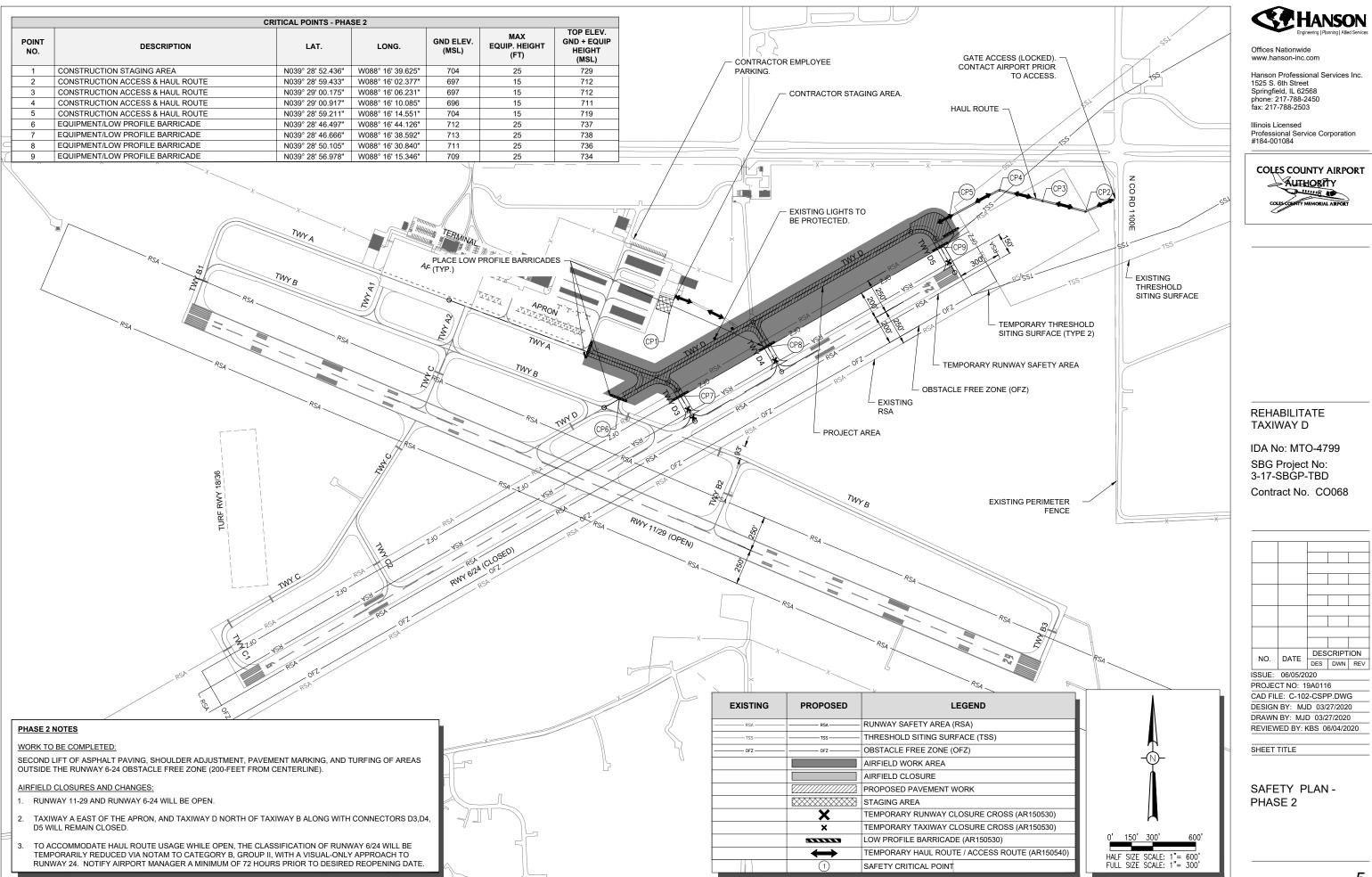
ALIGNMENT

TAXIWAY A (EAST) & D3

TAXIWAY D4

TAXIWAY D4





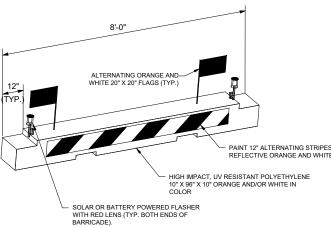
SAFETY NOTES

- ALL PROVISIONS OF THE LATEST EDITION OF FAA ADVISORY CIRCULAR AC 150/5370-2 (CURRENT EDITION), "OPERATIONAL SAFETY ON AIRPORTS DURING CONSTRUCTION", APPLY TO THIS CONTRACT, EXCEPT AS MODIFIED BY THIS SAFETY PLAN, OR AS MODIFIED BY THE OWNER THROUGH THE RESIDENT ENGINEER/TECHNICIAN AT THE PRECONSTRUCTION CONFERENCE, OR DURING THE COURSE OF THE CONTRACT.
- THE CONTRACTORS SHALL MINIMIZE DISRUPTION OF STANDARD OPERATING PROCEDURES FOR 2. AERONAUTICAL ACTIVITY BY REMAINING WITHIN THE PRESCRIBED STAGING, CONSTRUCTION, AND PHASING AREAS PRESENTED ON THE CONSTRUCTION SAFETY AND PHASING PLAN SHEETS.
- NO UNAUTHORIZED PERSONNEL SHALL ENTER ANY AREA OF THE AIRPORT THAT COULD POTENTIALLY BE HAZARDOUS. THE AIRPORT MANAGER RESERVES THE RIGHT TO SUSPEND 3. OPERATIONS IN ORDER TO MAINTAIN SAFETY AT THE AIRPORT
- PRIOR TO ACCESSING THE AIRFIELD, ANY DESIGNATED CONTRACTOR OR SUBCONTRACTOR EMPLOYEES WHO WILL BE OPERATING OR ESCORTING A VEHICLE ON AN ACTIVE AREA OF THE AIRFIELD MUST ATTEND A 1 HOUR AIRFIELD SAFETY TRAINING AND ORIENTATION PROVIDED BY THE AIRPORT. PRIOR TO THE TRAINING, THE EMPLOYEES MUST BE FAMILIAR WITH THE "FAA GUIDE TO GROUND VEHICLE OPERATIONS", AND KEEP A HARD COPY IN THE VEHICLE FOR REFERENCE. THE GUIDE CAN BE FOUND AT: https://www.faa.gov/airports/runway_safety/media/Ground_Vehicle_Guide_Proof_Final.pdf
- NO CONSTRUCTION VEHICLES SHALL BE DRIVEN ACROSS ANY ACTIVE AIRFIELD PAVEMENT AREA WITHOUT AN APPROPRIATE ESCORT. CONSTRUCTION EQUIPMENT OR CONSTRUCTION ACTIVITY WILL NOT BE PERMITTED WITHIN 250' OF ANY ACTIVE RUNWAY CENTERLINE OR WITHIN 93' OF ANY OTHER ACTIVE AIRPORT TAXIWAY OR APRON UNLESS OTHERWISE NOTED.
- CONTRACTOR EQUIPMENT, VEHICLES, AND PROJECT MATERIALS SHALL BE STORED AT THE 6 STAGING AREA SHOWN ON THE PLAN VIEW, EXCEPT AS OTHERWISE PROVIDED FOR AT THE PRECONSTRUCTION CONFERENCE
- ALL CONSTRUCTION EQUIPMENT OPERATING IN THE PRESCRIBED CONSTRUCTION AREA IS REQUIRED TO DISPLAY A CHECKERBOARD FLAG PROPERLY LOCATED OR A ROTATING BEACON (STROBE) AS SPECIFIED IN AC 150/5210-5, "PAINTING, MARKING, AND LIGHTING OF VEHICLES USED ON AN AIRPORT" LATEST EDITION.
- NO CONSTRUCTION MATERIAL STOCKPILES SHALL BE LOCATED WITHIN 500' OF ANY ACTIVE RUNWAY, WITHIN 93' OF ANY OTHER ACTIVE AIRPORT OPERATIONS AREA, OR PENETRATE A PART 77 IMAGINARY SURFACE (PROVIDED BY THE RESIDENT ENGINEER/TECHNICIAN) EXTENDING OUT AND UPWARDS FROM ALL SIDES OF AN ACTIVE RUNWAY
- CLOSED AIRFIELD PHASING AREAS, OPEN TRENCHES, AND STOCKPILED MATERIALS AT THE 9. CONSTRUCTION SITE SHALL BE PROMINENTLY MARKED WITH LIGHTED BARRICADES WITH STEADY BURNING OR FLASHING RED LIGHTS AS SPECIFIED IN 150/5370-2, "OPERATIONAL SAFETY ON AIRPORT DURING CONSTRUCTION", LATEST EDITION. LIGHTED BARRICADES MUST BE NO TALLER THAN 18" (EXCLUSIVE OF SUPPLEMENTARY LIGHTS AND FLAGS) ON THE TAXIWAYS AND COMPLY WITH ADVISORY CIRCULAR 150/5370-2, LATEST EDITION. CONTRACTOR SHALL NIGHT CHECK BARRICADES DAILY FOR PROPER OPERATION.
- 10. OPEN TRENCHES, EXCAVATIONS, AND STOCKPILED MATERIALS AT THE CONSTRUCTION SITE SHOULD BE PROMINENTLY MARKED WITH ORANGE FLAGS AND LIGHTED WITH FLASHING RED LIGHTS DURING HOURS OF RESTRICTED VISIBILITY AND/OR DARKNESS
- 11. NO CONSTRUCTION EQUIPMENT GREATER THAN 25' TALL WILL BE PERMITTED ON THE AIRPORT WITHOUT THE APPROVAL OF THE AIRPORT MANAGER AND ADDITIONAL AIRSPACE APPROVAL BY THE FAA. AIRSPACE APPROVALS REQUIRE CONSIDERABLE LEAD TIME AND SHOULD BE REQUESTED WELL IN ADVANCE.
- 12. NO OPEN FLAME WELDING OR TORCH CUTTING OPERATION IS PERMITTED UNLESS ADEQUATE FIRE AND SAFETY PRECAUTIONS ARE PROVIDED AND HAVE BEEN APPROVED BY THE AIRPORT MANAGER NO FLARE POTS ARE ALLOWED ON THE PROJECT.
- 13 SOIL DEBRIS AND LOOSE MATERIAL DROPPED OR TRUCKED ONTO AIRPORT ROADS TAXIWAYS AND SOD SURFACES. OR WHICH CAN BE BLOWN ONTO SUCH SURFACES. SHALL BE IMMEDIATELY SWEPT, PICKED UP AND REMOVED, OR PLACED INTO CLOSED CONTAINERS. ANY DAMAGE TO AIRPORT PROPERTY SHALL BE REPAIRED IMMEDIATELY AT NO COST TO THE OWNER
- 14. CONTRACTOR SHALL TAKE MEASURES TO AVOID TRACKING BITUMINOUS TACK COAT ASSOCIATED WITH PAVING PROJECTS ONTO ADJACENT PAVEMENT AREAS, ESPECIALLY GROOVED RUNWAY PAVEMENTS, UNLESS SUFFICIENT PROTECTION HAS BEEN APPLIED, HEAVY TRACKING OR DAMAGE TO ADJACENT PAVEMENTS AND GROOVED SURFACES MAY BE CAUSE FOR STOPPING THE WORK UNTIL ACCEPTABLE PROTECTION OR CHANGE IN WORK METHODS HAS BEEN PROVIDED
- 15. EACH CONTRACTOR SHALL BE RESPONSIBLE FOR LOCATING AND MAINTAINING AIRPORT LIGHTING AND NAVIGATIONAL ELECTRICAL SYSTEMS DURING CONSTRUCTION. A CONTACT PERSON AND TELEPHONE NUMBER FOR 24 HOUR EMERGENCY IMMEDIATE REPAIR SHALL BE SUBMITTED TO THE AIRPORT MANAGER AND RESIDENT ENGINEER/TECHNICIAN HAUL ROUTES. CROSSING PAVEMENT, DRAINAGE, MISCELLANEOUS. STRUCTURES AND/OR AIRFIELD CABLES SHALL BE PROTECTED FROM DAMAGE
- 16. ALL AIRCRAFT AND AIRPORT OPERATIONS HAVE THE RIGHT-OF-WAY. CONTRACTOR TO YIELD TO VEHICLES AND REMAIN CLEAR AT ALL TIMES.
- 17. CONTRACTOR SHALL PLACE, SECURE, AND MAINTAIN LIGHTED BARRICADES AND CLOSURE CROSSES WHEN A RUNWAY/TAXIWAY/APRON IS CLOSED OR AS REQUIRED BY THE PLANS AND DESIGNATED BY THE RESIDENT ENGINEER/TECHNICIAN
- 18. CONTRACTOR SHALL MARK HAZARDOUS AREA WITH STEADY-BURNING OR FLASHING RED LIGHTS DURING PERIODS OF LOW VISIBILITY AS REQUIRED.

- 19. THE CONTRACTOR SHALL PERIODICALLY PERFORM ONSITE INSPECTIONS THROUGHOUT THE DURATION OF THE PROJECT WITH THE IMMEDIATE REMEDY OF ANY DIFFERENCES, WHETHER CAUSED BY NEGLIGENCE. OVERSIGHT, OR PROJECT SCOPE CHANGE
- 20. CONTRACTOR SHALL MOVE MAINTENANCE OF TRAFFIC COMPONENTS AT THE WRITTEN DIRECTION OF THE RESIDENT ENGINEER/TECHNICIAN AT NO ADDITIONAL COST

21. CONTRACTOR SHALL NOT REMOVE THE BARRICADES WITHOUT THE APPROVAL BY THE RESIDENT ENGINEER/TECHNICIAN

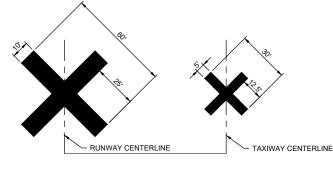
- 22. CONTRACTOR SHALL MAINTAIN FLASHERS, SIGNS AND/OR BARRICADES AS REQUIRED BY THE PLANS, CITY OR COUNTY REGULATIONS OR CONTRACTOR ACTIVITIES, CONTRACTOR SHALL OBTAIN ANY AND ALL REQUIRED LOCAL PERMITS UNLESS SPECIFIED OTHERWISE
- 23. THE CONTRACTOR SHALL UTILIZE WATER AND/OR CHEMICALS APPROVED BY THE RESIDENT ENGINEER/TECHNICIAN AS NECESSARY TO CONTROL DUST.
- 24. THE CONTRACTOR WILL BE RESPONSIBLE FOR IMPLEMENTING MEASURES TO CONTROL OR AVOID CREATING ATTRACTANTS TO WILDLIFE. MEASURES MAY INCLUDE CONTINUOUSLY REMOVING ANY WASTE OR LOOSE MATERIALS. PLACEMENT OF MATERIALS IN APPROPRIATE STORAGE CONTAINERS, PROPERLY MAINTAINING FENCES AND GATES TO PREVENT ACCESS, AND PREVENTING PONDING OF WATER THROUGHOUT THE SITE.
- 25. UNLESS SPECIFIED OTHERWISE, COST FOR SAFETY, STAGING, AND TRAFFIC MAINTENANCE ITEMS IS TO BE CONSIDERED INCIDENTAL TO THE PROJECT. SEPARATE PAYMENT SHALL NOT BE MADE.
- THE CONTRACTOR SHALL HAVE THE SAFETY PLAN COMPLIANCE DOCUMENT (SPCD), AS DETAILED 26. IN THE SPECIAL PROVISIONS, SUBMITTED AND APPROVED PRIOR TO BEING ISSUED "NOTICE TO PROCEED'
- 27. ALL RUNWAY/TAXIWAY CLOSURES SHALL BE COORDINATED WITH AIRPORT MANAGEMENT A MINIMUM OF 7 DAYS BEFORE THE DESIRED CLOSING TIME TO ALLOW FOR THE PROPER COORDINATION. AIRPORT MANAGEMENT HAS COMPLETE AUTHORITY IN DETERMINING WHEN THE RUNWAY/TAXIWAY MAY BE CLOSED.
- 28. RUNWAY/TAXIWAY CLOSURE PROCEDURES:
 - CONTACT THE AIRPORT MANAGEMENT OR ASSIGNED REPRESENTATIVE A MINIMUM OF 7 DAYS BEFORE THE DESIRED CLOSING TIME.
 - ISSUANCE OF NOTAM AND DEACTIVATION OF THE APPLICABLE AIRFIELD LIGHTING AND NAVAIDS BY THE AIRPORT MANAGEMENT AND/OR FAA
 - PLACEMENT OF CROSSES AND BARRICADES • ONLY AT THE TIME THAT ALL OF THE ABOVE ARE COMPLETED MAY ANY CONSTRUCTION
 - OPERATIONS BEGIN WITHIN THE RUNWAY/TAXIWAY AIR OPERATIONS AREA.
 - RUNWAY/TAXIWAY RE-OPENING PROCEDURES: • ENSURE ALL PERSONNEL, EQUIPMENT AND MATERIALS ARE CLEAR OF THE AIR OPERATIONS AREA
 - INSPECT THE AREA FOR LOOSE OR TRACKED DEBRIS, PAVEMENT DROP-OFFS, AND OPEN TRENCHES
 - CONTACT AIRPORT MANAGEMENT OR REPRESENTATIVE FOR FINAL INSPECTION OF THE AREA
 - REMOVE BARRICADES AND CROSSES.
 - ACTIVATION OF THE AIRFIELD LIGHTING AND NAVAIDS AND CANCELLATION OF THE NOTAM BY THE AIRPORT MANAGEMENT AND/OR FAA.



3

BARRICADE NOTES

- ALL CONSTRUCTION SIGNS AND TRAFFIC CONTROL DEVICES SHALL CONFORM TO THE MANUAL ON UNIFORM TRAFFIC CONTROL DEVICES INCLUDING THE 1. ILLINOIS SUPPLEMENT (LATEST EDITION) AND THE FAA ADVISORY CIRCULARS (LATEST EDITION) UNLESS NOTED OTHERWISE. THE FAA OR MORE STRINGENT SPECIFICATIONS SHALL GOVERN
- 2. BARRICADES SHALL BE INTERLOCKED END TO END OVER THE LENGTH OF THE PAVEMENT WHERE PROTECTING OPEN RUNWAYS, AND SPACED END TO END A MAXIMUM OF 4 FEET IN OTHER ALL OTHER AREAS. BARRICADES ARE TO BE SET BACK FROM THE ACTIVE RUNWAY OR TAXIWAY CENTERLINE THE DISTANCE AS SHOWN ON THE PLANS
- CONSTRUCTION RED WARNING LIGHT: THESE ARE PORTABLE, LENS DIRECTED, ENCLOSED LIGHTS. THE COLOR OF THE LIGHT EMITTED SHALL BE RED. THEY 3. MAY BE USED IN EITHER A STEADY BURN (TYPE C) OR LOW INTENSITY FLASHING MODE (TYPE A) UNLESS NOTED OTHERWISE.
- 4. THE LIGHTING SHALL BE MAINTAINED IN OPERATION DURING THE HOURS OF DARKNESS BETWEEN 1/2 HOUR AFTER SUNSET AND 1/2 HOUR BEFORE SUNRISE AND WHEN CONDITIONS EXIST WHICH TEND TO OBSCURE VISION
- 5. BARRICADES SHALL BE SECURED TO THE GROUND BY APPROVED METHODS TO PREVENT MOVEMENT BY PROP WASH, JET BLAST OR OTHER WIND CURRENTS.
- 6. THE ONLY COLOR COMBINATION ON BARRICADES IS ORANGE AND WHITE. THE ORANGE STRIPES SHALL BE ENCAPSULATED LENS REFLECTIVE SHEETING. THE WHITE STRIPES SHALL BE EITHER ENCAPSULATED OR ENCLOSED LENS REFLECTIVE SHEETING AND MUST BE IN ACCEPTABLE CONDITION
- COST FOR PROVIDING, PLACING, MAINTAINING, RELOCATING AND REMOVING BARRICADES SHALL BE INCLUDED AS AN INCIDENTAL COST TO THE CONTRACT UNLESS OTHERWISE NOTED



TEMPORARY CLOSURE CROSS DETAIL

NOT TO SCALE

1. TEMPORARY "CLOSED RUNWAY" AND "CLOSED TAXIWAY" MARKINGS SHALL BE "AVIATION YELLOW"

TEMPORARY "CLOSED RUNWAY" AND "CLOSED TAXIWAY" MARKINGS SHALL BE CONSTRUCTED OF PLYWOOD, DOUBLE-LAYERED SNOW FENCE OR APPROVED FABRIC AND SHALL BE SECURED TO PAVEMENT BY SANDBAGS OR OTHER APPROVED METHOD.

TEMPORARY "CLOSED RUNWAY" MARKINGS SHALL BE PLACED OVER THE RUNWAY DESIGNATION NUMBERS UNLESS OTHERWISE DIRECTED BY THE RESIDENT ENGINEER/TECHNICIAN

7. COST FOR PROVIDING, PLACING, MAINTAINING, RELOCATING AND REMOVING "CLOSED RUNWAY" AND "CLOSED TAXIWAY" MARKINGS SHALL BE INCLUDED AS AN INCIDENTAL COST TO THE CONTRACT, UNLESS OTHERWISE NOTED

LOW PROFILE AIRCRAFT BARRICADE DETAIL



Offices Nationwid www.hanson-inc.com

Hanson Professional Services Inc. 1525 S. 6th Street Springfield, IL 62568 phone: 217-788-2450 fax: 217-788-2503

Illinois Licensed Professional Service Corporation #184-001084



REHABILITATE TAXIWAY D

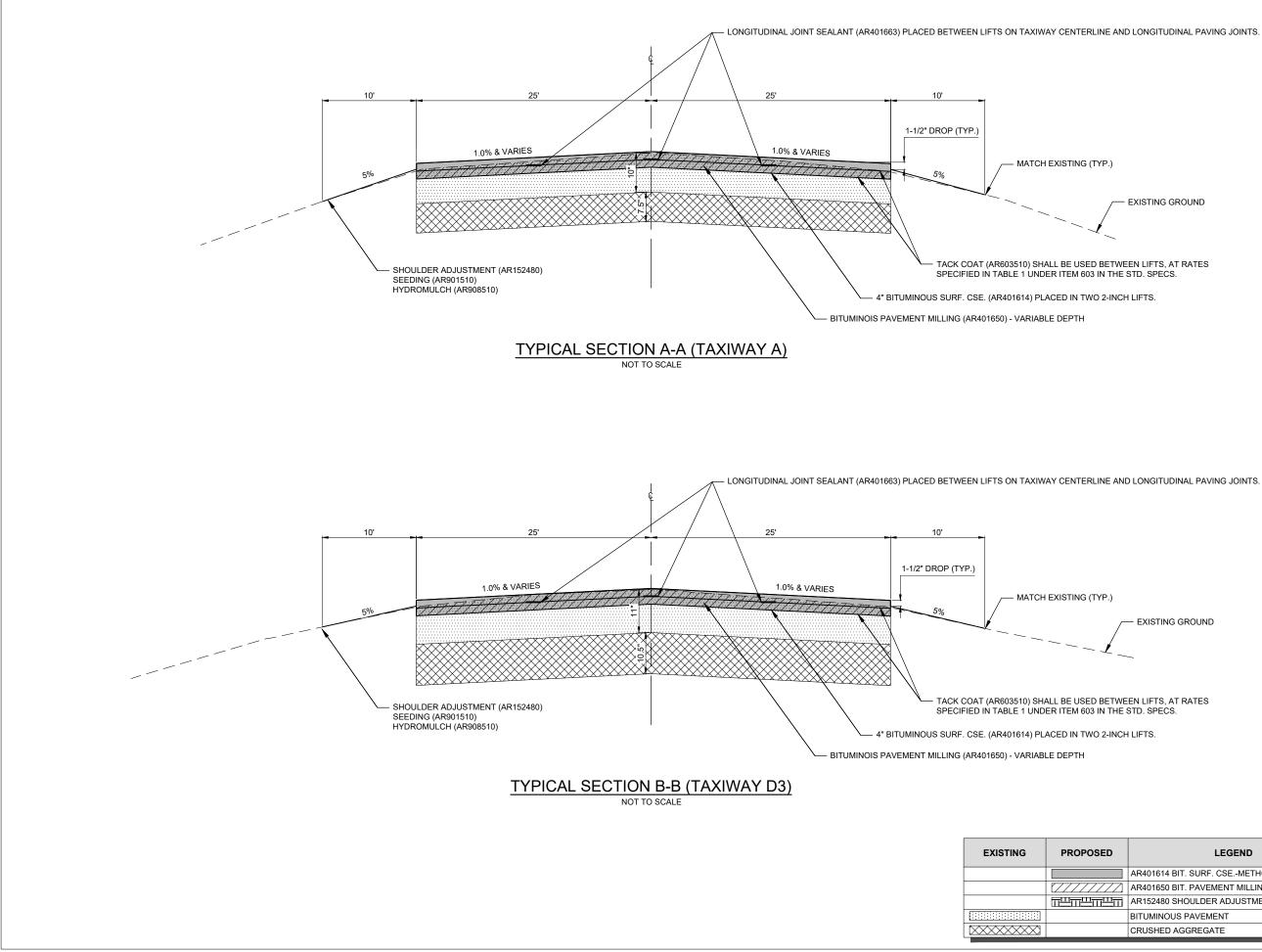
IDA No: MTO-4799 SBG Project No: 3-17-SBGP-TBD Contract No. CO068

NO.	DATE	DES	CRIPT	ION		
NO.	DATE	DES	DWN	REV		
ISSUE:	06/05/20)20				
PROJEC	PROJECT NO: 19A0116					
CAD FILE: C-102-CSPP.DWG						
DESIGN	BY: MJ	D 03/2	27/202	0		
DRAWN	BY: MJ	D 03/2	7/2020)		

SHEET TITLE

SAFETY PLAN -NOTES AND DETAILS

REVIEWED BY: KBS 06/04/2020



EXISTING GROUND

- EXISTING GROUND

ED	LEGEND
	AR401614 BIT. SURF. CSEMETHOD II, SUPERPAVE
	AR401650 BIT. PAVEMENT MILLING (VARIABLE)
ШП	AR152480 SHOULDER ADJUSTMENT (FILL)
	BITUMINOUS PAVEMENT
	CRUSHED AGGREGATE



Offices Nationwide www.hanson-inc.com

Hanson Professional Services Inc. 1525 S. 6th Street Springfield, IL 62568 phone: 217-788-2450 fax: 217-788-2503

Illinois Licensed Professional Service Corporation #184-001084

COLES COUNTY AIRPORT AUTHORITY

REHABILITATE TAXIWAY D

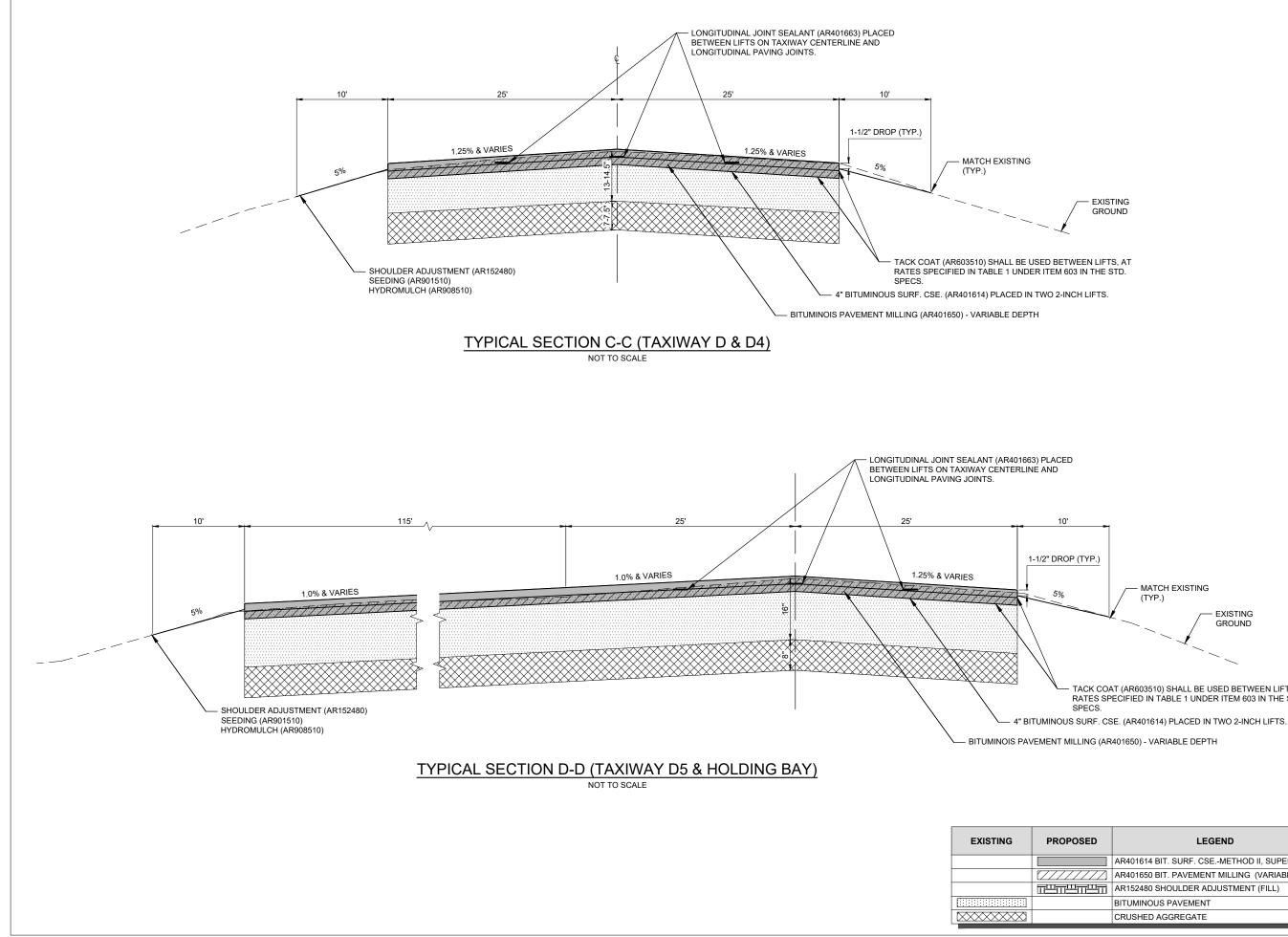
IDA No: MTO-4799 SBG Project No: 3-17-SBGP-TBD Contract No. CO068

			_		
NO.	DATE	DES	CRIPT	RIPTION	
NO.	DATE	DES	DWN	REV	
ISSUE:	06/05/20)20			
PROJECT NO: 19A0116					
CAD FILE: C-301-TYP.DWG					
DESIGN	IBY: MJ	D 04/	10/202	0	

DRAWN BY: MJD 04/10/2020 REVIEWED BY: KBS 06/04/2020

SHEET TITLE

TYPICAL PAVEMENT **SECTIONS - SHEET 1**



- TACK COAT (AR603510) SHALL BE USED BETWEEN LIFTS, AT RATES SPECIFIED IN TABLE 1 UNDER ITEM 603 IN THE STD.

ED	LEGEND
	AR401614 BIT. SURF. CSEMETHOD II, SUPERPAVE
	AR401650 BIT. PAVEMENT MILLING (VARIABLE)
Ē	AR152480 SHOULDER ADJUSTMENT (FILL)
	BITUMINOUS PAVEMENT
	CRUSHED AGGREGATE



Offices Nationwide www.hanson-inc.com

Hanson Professional Services Inc. 1525 S. 6th Street Springfield, IL 62568 phone: 217-788-2450 fax: 217-788-2503

Illinois Licensed Professional Service Corporation #184-001084

COLES COUNTY AIRPORT AUTHORITY

REHABILITATE TAXIWAY D

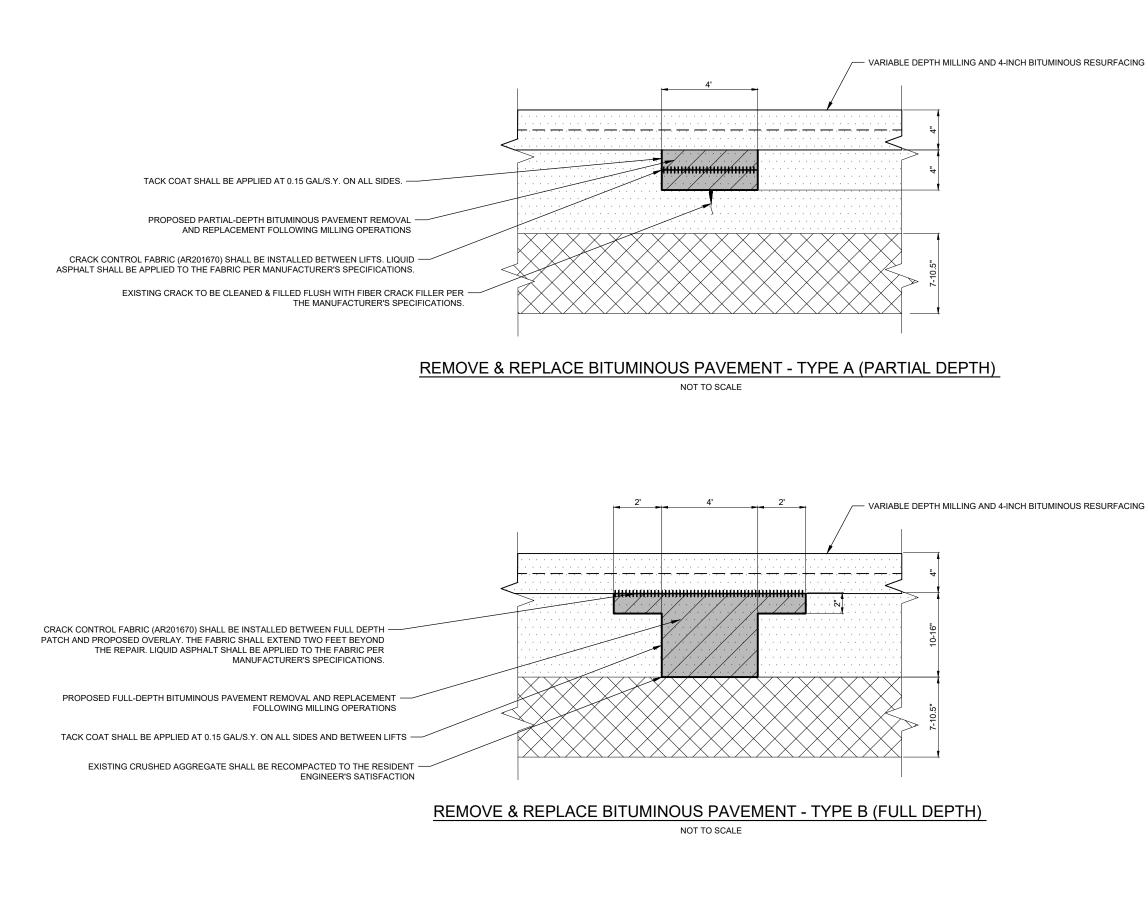
IDA No: MTO-4799 SBG Project No: 3-17-SBGP-TBD Contract No. CO068

			_		
NO.	DATE	DES	CRIPT	ION	
NO.	DATE	DES	DWN	REV	
ISSUE: 06/05/2020					
PROJECT NO: 19A0116					
CAD FILE: C-301-TYP.DWG					

DESIGN BY: MJD 04/10/2020 DRAWN BY: MJD 04/10/2020 REVIEWED BY: KBS 06/04/2020

SHEET TITLE

TYPICAL PAVEMENT **SECTIONS - SHEET 2**





Hanson Professional Services Inc. 1525 S. 6th Street Springfield, IL 62568 phone: 217-788-2450 fax: 217-788-2503

Illinois Licensed Professional Service Corporation #184-001084

COLES COUNTY AIRPORT AUTHORITY

REHABILITATE TAXIWAY D

IDA No: MTO-4799 SBG Project No: 3-17-SBGP-TBD Contract No. CO068

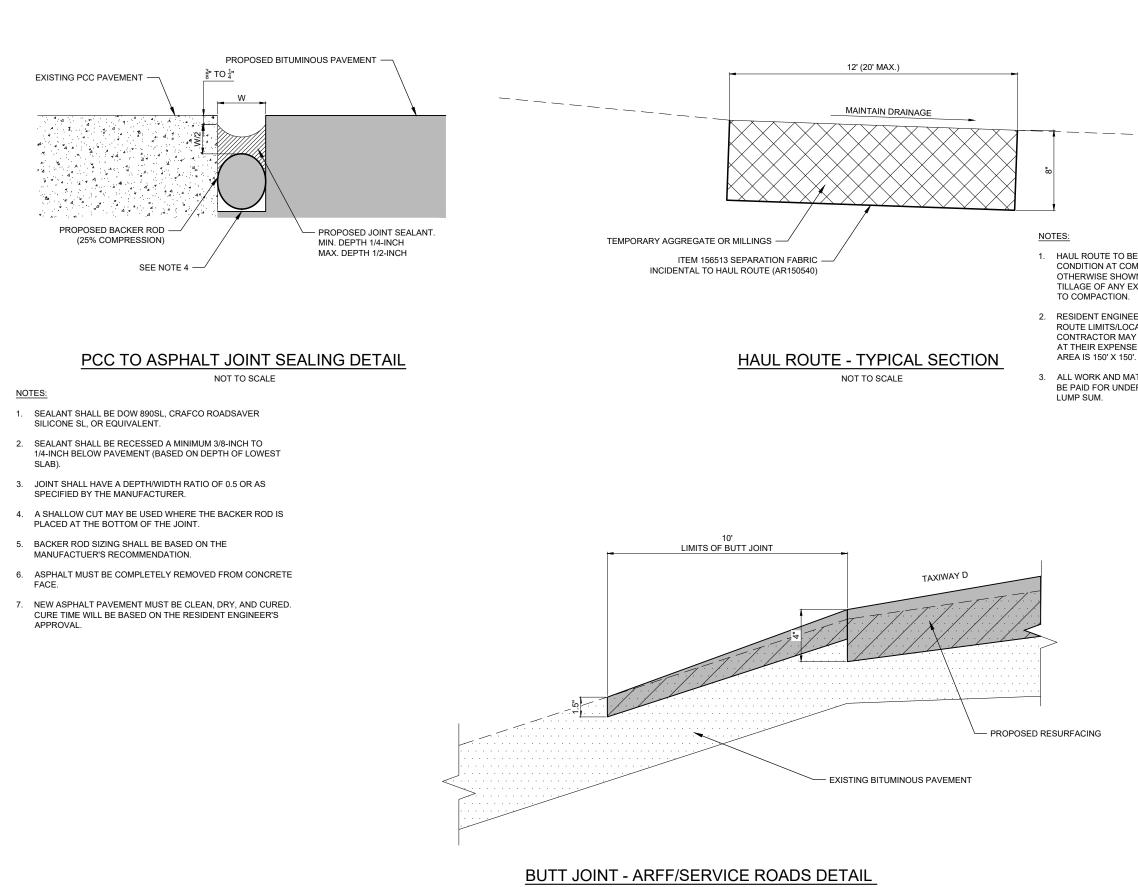
			_		
NO.	DATE	DESCRIPTION			
NO.	DATE	DES	DWN	REV	
ISSUE: 06/05/2020					
PROJECT NO: 19A0116					
CAD FILE: C-301-TYP.DWG					

DESIGN BY: MJD 04/10/2020 DRAWN BY: MJD 04/10/2020 REVIEWED BY: KBS 06/04/2020

SHEET TITLE

PAVEMENT PATCHING DETAILS

9



NOT TO SCALE



Offices Nationwide www.hanson-inc.com

Hanson Professional Services Inc. 1525 S. 6th Street Springfield, IL 62568 phone: 217-788-2450 fax: 217-788-2503

Illinois Licensed Professional Service Corporation #184-001084

HAUL ROUTE TO BE REMOVED AND RESTORED TO ORIGINAL CONDITION AT COMPLETION OF PROJECT UNLESS OTHERWISE SHOWN TO REMAIN. RESTORATION INCLUDES TILLAGE OF ANY EXISTING FARM GROUND NECESSARY DUE TO COMPACTION

RESIDENT ENGINEER/TECHNICIAN WILL CONFIRM HAUL ROUTE LIMITS/LOCATION PRIOR TO INSTALLATION. CONTRACTOR MAY INCREASE WIDTH/DEPTH OF HAUL ROUTE AT THEIR EXPENSE IF NECESSARY. MAX SIZE OF STAGING AREA IS 150' X 150'.

ALL WORK AND MATERIALS INVOLVING HAUL ROUTE SHALL BE PAID FOR UNDER ITEM AR150540 "HAUL ROUTE" - PER

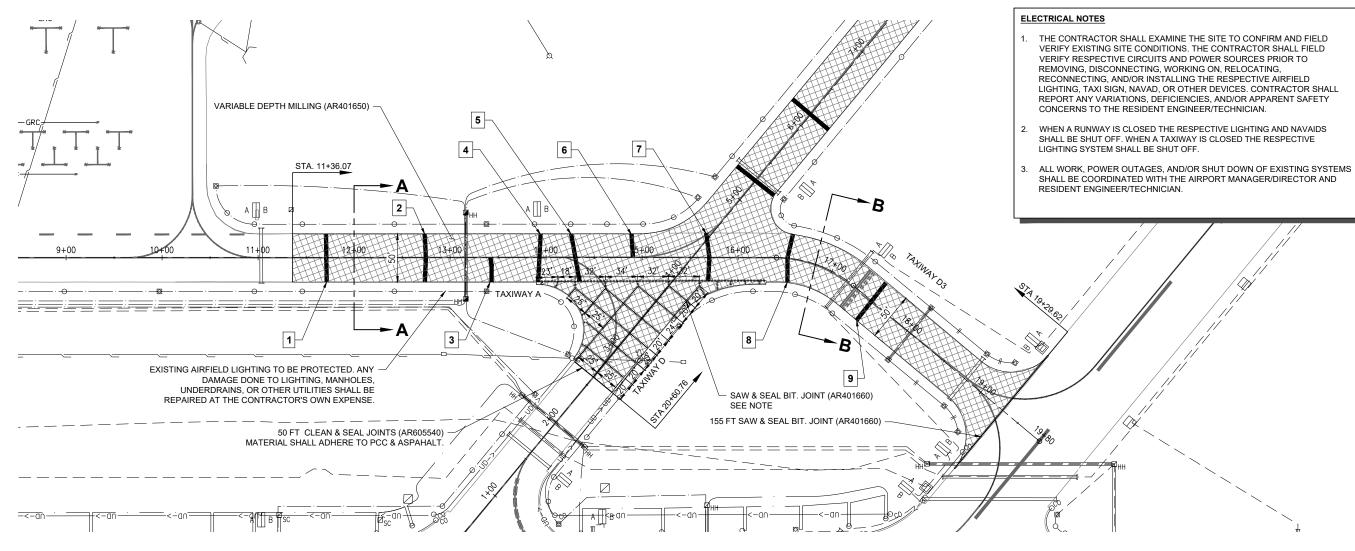
REHABILITATE TAXIWAY D

IDA No: MTO-4799 SBG Project No: 3-17-SBGP-TBD Contract No. CO068

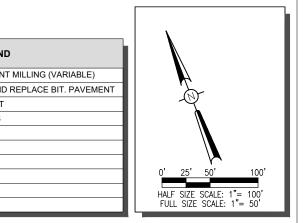
NO.	DATE	DESCRIPTION						
NO.	DATE	DES	DWN	REV				
ISSUE:	06/05/20	020						
PROJE	CT NO: 1	9A011	6					
CAD FI	LE: C-30	1-TYP	.DWG					
DESIG	DESIGN BY: MJD 04/10/2020							
DRAW	NBY: MJ	D 04/1	0/2020)				
REVIE	NED BY: I	KBS 0	6/04/20)20				

SHEET TITLE

MISC. DETAILS



			NOTES		ORMATION	PATCHING INF	& TAXIWAY D3	Y A (EAST) a	TAXIWA	
			AR201661 CLEAN & SEAL BITUMINOUS CRACKS 1. A NOMINAL QUANTITY OF AR201661 "CLEAN AND SEAL BITUMINOUS	CRACK CONTROL FABRIC TOTAL (AR201670) (SY)	TYPE A TOTAL (AR401915) (SY)	PATCHING WIDTH (FT)	PATCHING LENGTH (FT)	PATCH TYPE	STA. OFFSET (APPROXIMATE)	CRACK NO.
			CRACKS" HAS BEEN INCLUDED AND WILL BE LAID OUT BY THE	22.2	22.2	4	50	A	11+71	1
			RESIDENT ENGINEER FOLLOWING PAVEMENT MILLING.	22.2	22.2	4	50	А	12+75	2
			AR401650 BITUMINOUS PAVEMENT MILLING	11.1	11.1	4	25	А	13+42	3
				22.2	22.2	4	50	А	13+93	4
			2. CONTRACTOR SHALL PROTECT ALL ADJACENT PAVEMENT EDGES	22.2	22.2	4	50	А	14+31	5
			DURING MILLING AND PAVING OPERATIONS. ANY DAMAGE DONE	11.1	11.1	4	25	A	14+91	6
			TO EXISTING PAVEMENT OR MARKINGS SHALL BE REPAIRED OR REMARKED AT THE CONTRACTOR'S EXPENSE.	22.2	22.2	4	50	А	15+70	7
			REMARKED AT THE CONTRACTOR'S EXPENSE.	22.2	22.2	4	50	A	16+51	8
			3. ALL MILLED MATERIAL SHALL BE HAULED OFFSITE UNLESS	22.2	22.2	4	50	A	17+53	9
			OTHERWISE DIRECTED BY THE RESIDENT ENGINEER/TECHNICIAN.	22.2	22.2	4	50	A	5+26	10
				22.2	22.2	4	50	A	6+16	11
			AR401660 - SAW & SEAL BITUMINOUS JOINTS	22.2	22.2	4	50	A	7+82	12
			4. AFTER TAXIWAY "D" HAS BEEN OVERLAID, THE CONTRACTOR WILL	22.2	22.2	4	50	A	8+82	13
			DUPLICATE THE JOINTING PATTERN OF THE PORTION OF TAXIWAY	22.2	22.2	4	50	A	9+62	14
			"D" THAT HAS BEEN OVERLAID.	22.2	22.2	4	50	A	10+06	15
				28.4	28.4	4	64	A	12+43	16
SED LEGEND	PROPOSED	EXISTING	5. THE CONTRACTOR IS RESPONSIBLE FOR ESTABLISHING JOINT LOCATIONS PRIOR TO MILLING, A PLAN DETAILING HOW JOINT	22.2	22.2	4	50	A	15+21	17
			LOCATIONS WILL BE DUPLICATED WILL BE SUBMITTED TO THE	17.3	17.3	4	39	A	16+56	18
AR401650 - BITUMINOUS PAVEMENT			RESIDENT ENGINEER PRIOR TO MILLING.	5.8	5.8	4	13	A	17+10	19
AR401915/AR401916 - REMOVE AND				16.4	16.4	4	37	A	17+14	20
AR401660 - SAW & SEAL BIT. JOINT			AR401915/AR401916 - REMOVE & REPLACE BITUMINOUS PAVEMENT	22.2	22.2	4	50	A	17+58	21
AR605540 - CLEAN & SEAL JOINTS			6. SEE DETAILS SHEET FOR PATCHING. PATCHING LOCATIONS WILL	22.2	22.2	4	50	A	19+96	22
AIRPORT PROPERTY LINE			BE CONFIRMED AND LAID OUT BY THE RESIDENT	22.2	22.2	4	50	A	21+53	23
			ENGINEER/TECHNICIAN FOLLOWING PAVEMENT MILLING. ALL	22.2	22.2	4	50	A	22+10	24
AIRPORT FENCE (AIRFIELD)		x	PATCHES ARE ASSUMED TO BE PARTIAL DEPTH. IF DEEMED	22.2	22.2	4	50 50	A	23+49	25
UNDERGROUND ELECTRIC LINE		EE	NECESSARY UPON INSPECTION BY RESIDENT ENGINEER/TECHNICIAN FOLLOWING INITIAL PARTIAL DEPTH	22.2 32.4	32.4	4	73	A	24+46 0+78	26 27
UNDERDRAIN		UD->UD->	MILLING, PROPOSED PATCH MAY BE CONVERTED TO TYPE B	32.4	22.2	4	50	A	1+80	27
MANHOLE		0	(FULL-DEPTH) PATCH, AND MEASURED AND PAID FOR UNDER PAY	22.2	22.2	4	50	A	26+70	20
AIRFIELD LIGHTING			ITEM AR401916.	22.2	22.2	4	50	A	27+73	30





COLES COUNTY AIRPORT AUTHORITY

REHABILITATE TAXIWAY D

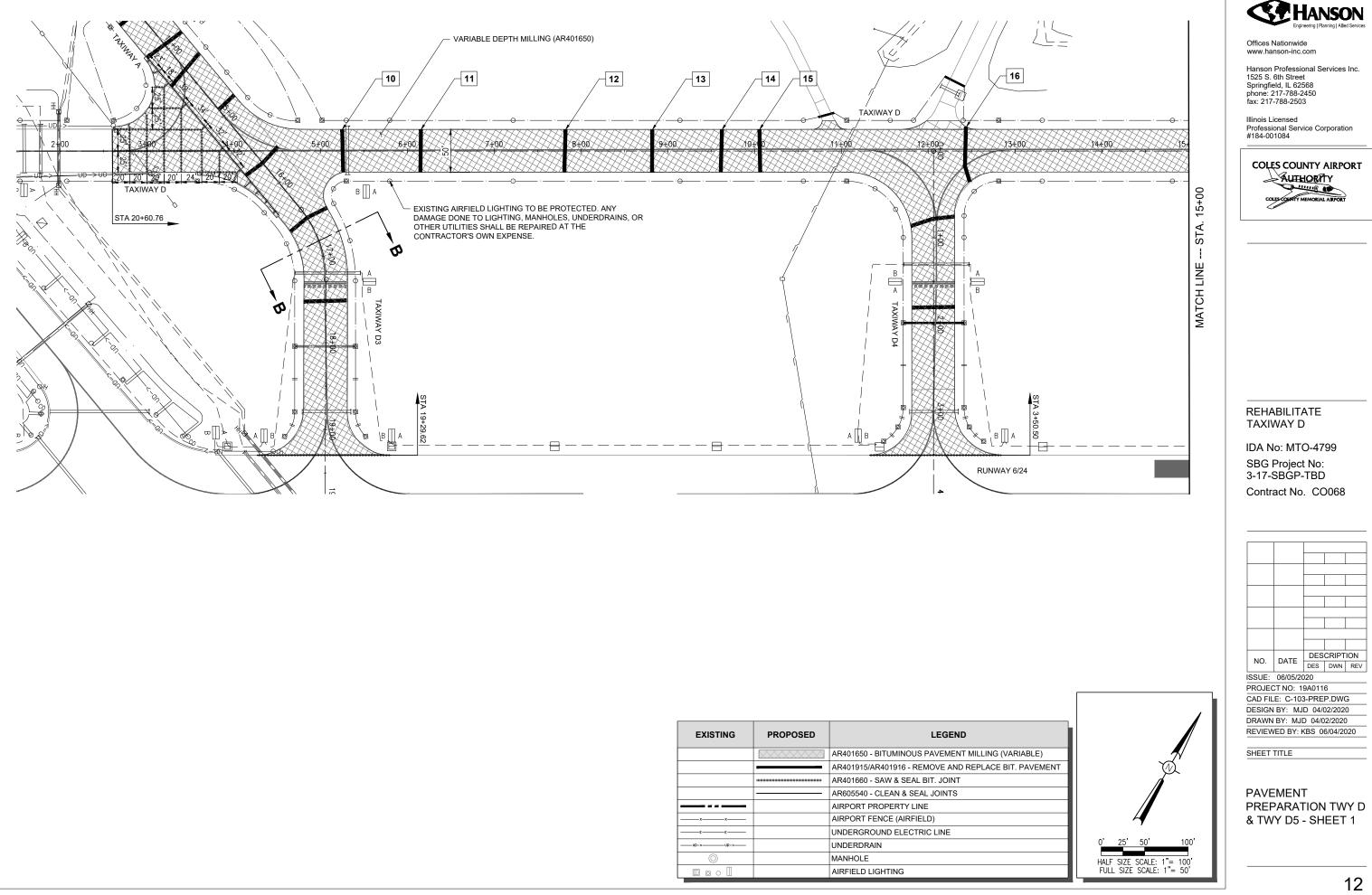
IDA No: MTO-4799 SBG Project No: 3-17-SBGP-TBD Contract No. CO068

NO.	DATE	DES	CRIPT	ION
NO.	DAIL	DES	DWN	REV
ISSUE:	06/05/20)20		
PROJEC	CT NO: 1	9A011	6	
CAD FIL	E: C-103	3-PRE	P.DW	G
DESIGN	BY: MJ	D 04/0	02/202	0
DRAWN	BY: M.I	04/0	2/2020)

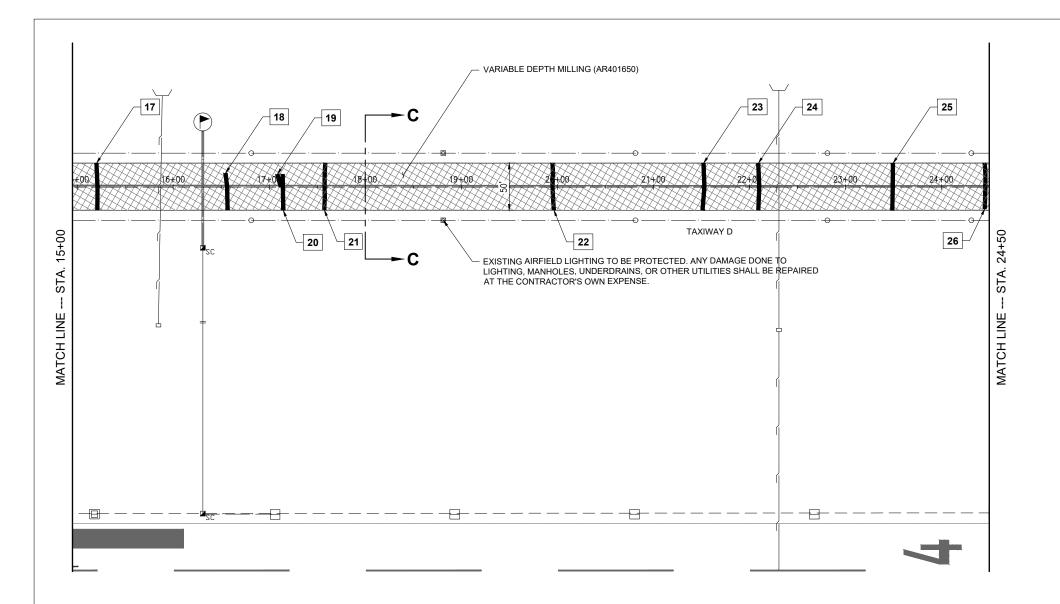
DRAWN BY: MJD 04/02/2020 REVIEWED BY: KBS 06/04/2020

SHEET TITLE

PAVEMENT PREPARATION PLAN TWY A & TWY D3

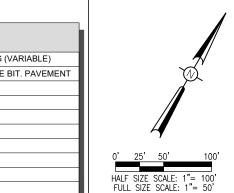


EXISTING	PROPOSED	LEGEND
		AR401650 - BITUMINOUS PAVEMENT MILLING (V
		AR401915/AR401916 - REMOVE AND REPLACE E
		AR401660 - SAW & SEAL BIT. JOINT
	·	AR605540 - CLEAN & SEAL JOINTS
		AIRPORT PROPERTY LINE
x		AIRPORT FENCE (AIRFIELD)
——е——е——		UNDERGROUND ELECTRIC LINE
UD->UD->		UNDERDRAIN
\odot		MANHOLE
		AIRFIELD LIGHTING



EXISTING	PROPOSED	LEGEND
		AR401650 - BITUMINOUS PAVEMENT MILLING (
		AR401915/AR401916 - REMOVE AND REPLACE
		AR401660 - SAW & SEAL BIT. JOINT
		AR605540 - CLEAN & SEAL JOINTS
		AIRPORT PROPERTY LINE
xx		AIRPORT FENCE (AIRFIELD)
εε		UNDERGROUND ELECTRIC LINE
UD->UD->		UNDERDRAIN
\bigcirc		MANHOLE
		AIRFIELD LIGHTING





REHABILITATE

IDA No: MTO-4799 SBG Project No: 3-17-SBGP-TBD Contract No. CO068

TAXIWAY D

COLES COUNTY AIRPORT AUTHORITY COLES COUNTY MEMORIAL ARPORT

CHANSON

Offices Nationwide www.hanson-inc.com

Hanson Professional Services Inc. 1525 S. 6th Street Springfield, IL 62568 phone: 217-788-2450 fax: 217-788-2503

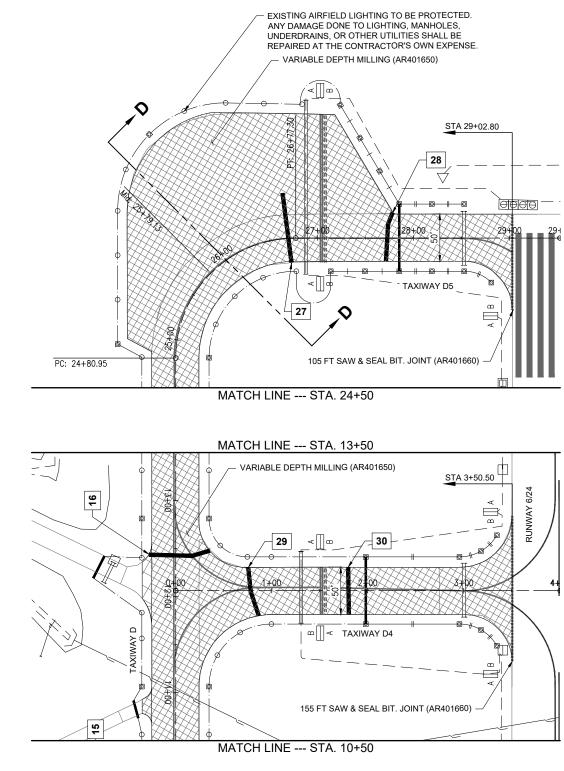
Illinois Licensed Professional Service Corporation #184-001084

NO. DATE DESCRIPTION ISSUE: 06/05/2020 PROJECT NO: 19A0116 CAD FILE: C-103-PREP.DWG DESIGN BY: MJD 04/02/2020 DRAWN BY: MJD 04/02/2020

REVIEWED BY: KBS 06/04/2020

SHEET TITLE

PAVEMENT PREPARATION TWY D & TWY D5 - SHEET 2



EXISTING	PROPOSED	LEGEND
		AR401650 - BITUMINOUS PAVEMENT MILLING (
		AR401915/AR401916 - REMOVE AND REPLACE
		AR401660 - SAW & SEAL BIT. JOINT
		AR605540 - CLEAN & SEAL JOINTS
		AIRPORT PROPERTY LINE
xx		AIRPORT FENCE (AIRFIELD)
ееее		UNDERGROUND ELECTRIC LINE
UD->UD->		UNDERDRAIN
\bigcirc		MANHOLE
		AIRFIELD LIGHTING




Hanson Professional Services Inc. 1525 S. 6th Street Springfield, IL 62568 phone: 217-788-2450 fax: 217-788-2503

Illinois Licensed Professional Service Corporation #184-001084

COLES COUNTY AIRPORT AUTHORITY CONTY MEMORIAL AIRFOR cousce

REHABILITATE TAXIWAY D


IDA No: MTO-4799 SBG Project No: 3-17-SBGP-TBD Contract No. CO068

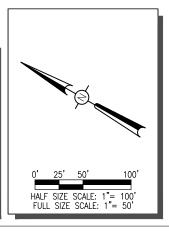


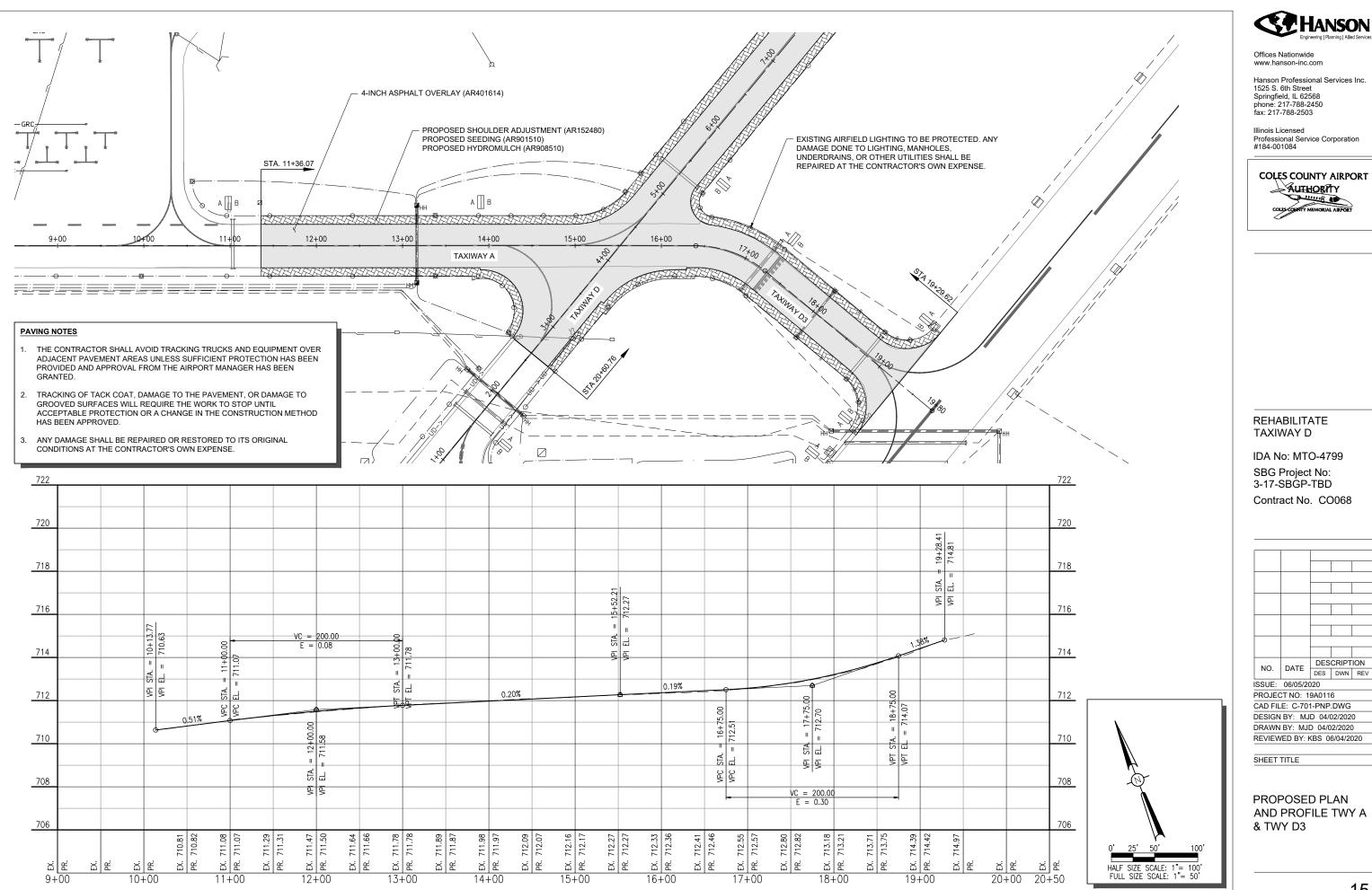
DRAWN BY: MJD 04/02/2020 REVIEWED BY: KBS 06/04/2020

SHEET TITLE

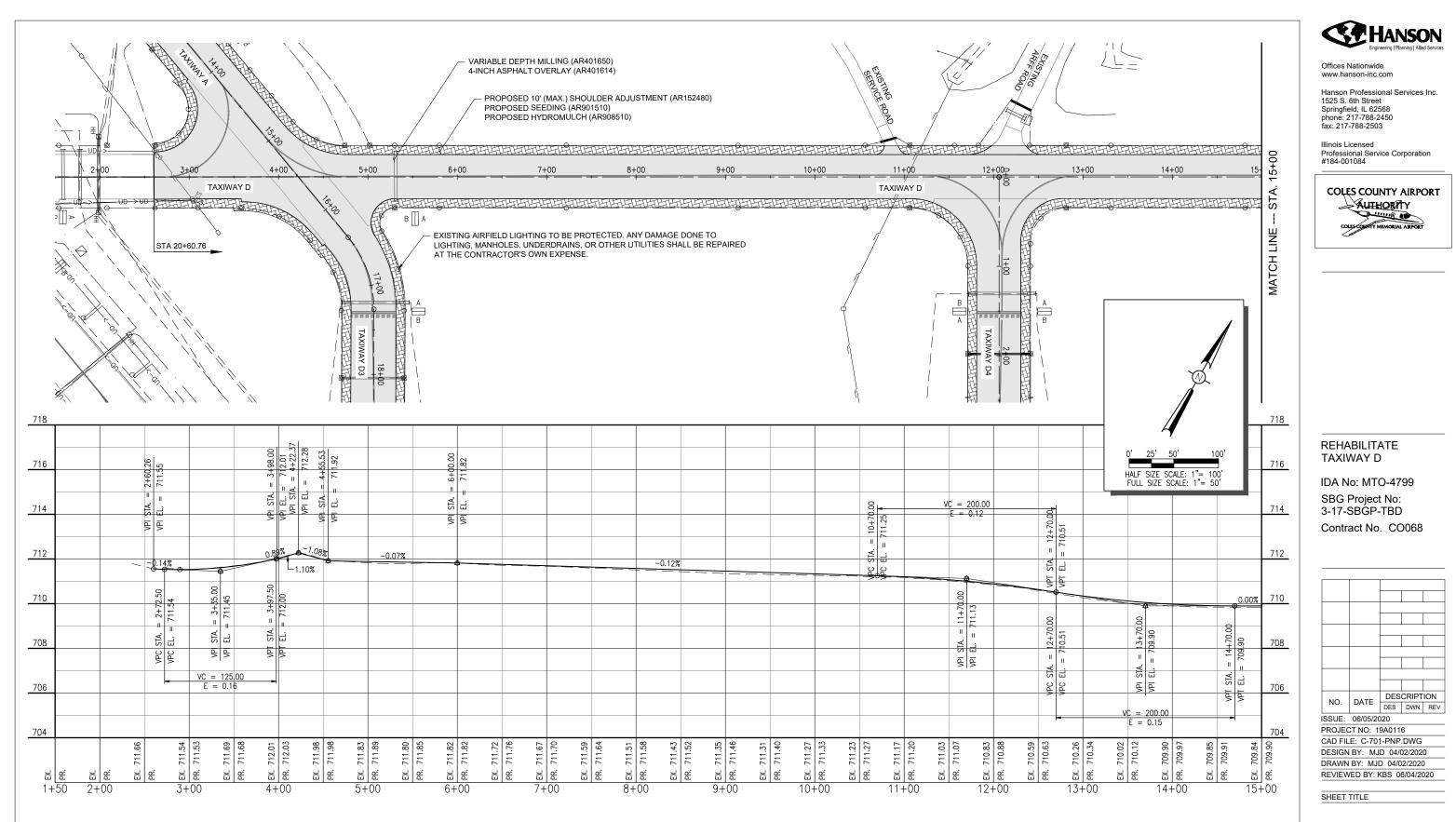
PAVEMENT PREPARATION TWY D, D4, & TWY D5 -SHEET 3








15

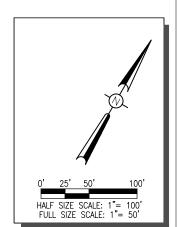


PROPOSED PLAN AND PROFILE TWY D & TWY D5 - SHEET 1



SHEET/C-1 ORT JUN 05, 2020 5:41 PM SCHWE01296 1:\19JOBS\19A0116\19A0116D\CAD\AIRF





PROPOSED PLAN AND PROFILE TWY D & TWY D5 - SHEET 2

NO. DATE DESCRIPTION ISSUE: 06/05/2020 PROJECT NO: 19A0116

CAD FILE: C-701-PNP.DWG

DESIGN BY: MJD 04/02/2020

DRAWN BY: MJD 04/02/2020

SHEET TITLE

REVIEWED BY: KBS 06/04/2020

IDA No: MTO-4799 SBG Project No: 3-17-SBGP-TBD Contract No. CO068

REHABILITATE TAXIWAY D

COLES COUNTY AIRPORT

AUTHORITY CONSTY MEMORIAL AIRPOR

Illinois Licensed Professional Service Corporation #184-001084




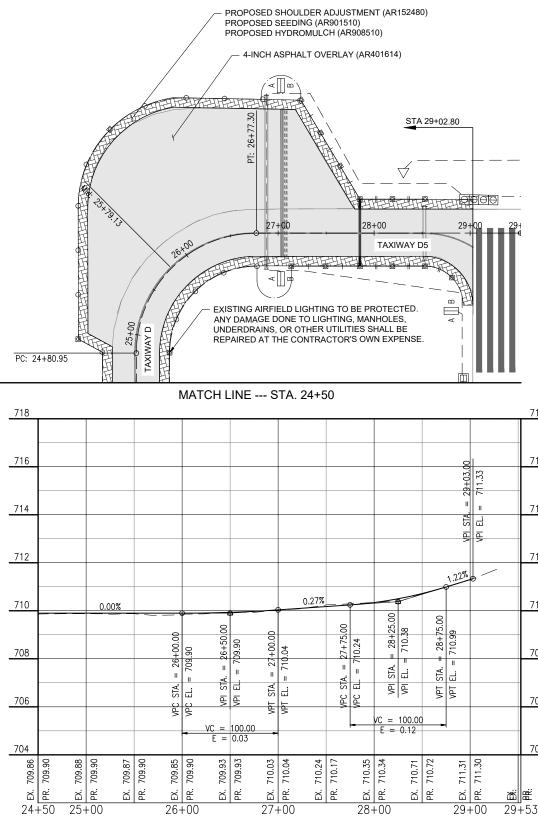
Hanson Professional Services Inc.

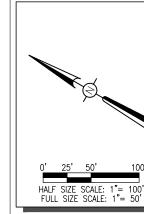
Offices Nationwide www.hanson-inc.com

1525 S. 6th Street Springfield, IL 62568 phone: 217-788-2450 fax: 217-788-2503

cousce







05, 2020 5:41 PM SCHWE01296 JOBS/19A0116/19A0116D/CADM JUN 1:119,

								718
					C			716
					= 29+03.00	= 711.33		714
					VPI STA	VPI EL. =		712
					1.22%	•		
10.24		= 28+25.00	VPI EL. = 710.38	VPT STA. = 28+75.00	710.99			710
VPC EL. = 710.24		VPI STA.	VPI EL. =	VPT STA. =	VPT EL. = 710.99			706
-			100.00 0.12					704
	EX. 710.35	O PR. 710.34	EX. 710.71	PR. 710.72	EX. 711.31	00 PR. 711.30	E¥:)産 +53
- 2	28-	+00			29-	+00	29-	+53

710



Offices Nationwide www.hanson-inc.com

Hanson Professional Services Inc. 1525 S. 6th Street Springfield, IL 62568 phone: 217-788-2450 fax: 217-788-2503

Illinois Licensed Professional Service Corporation #184-001084

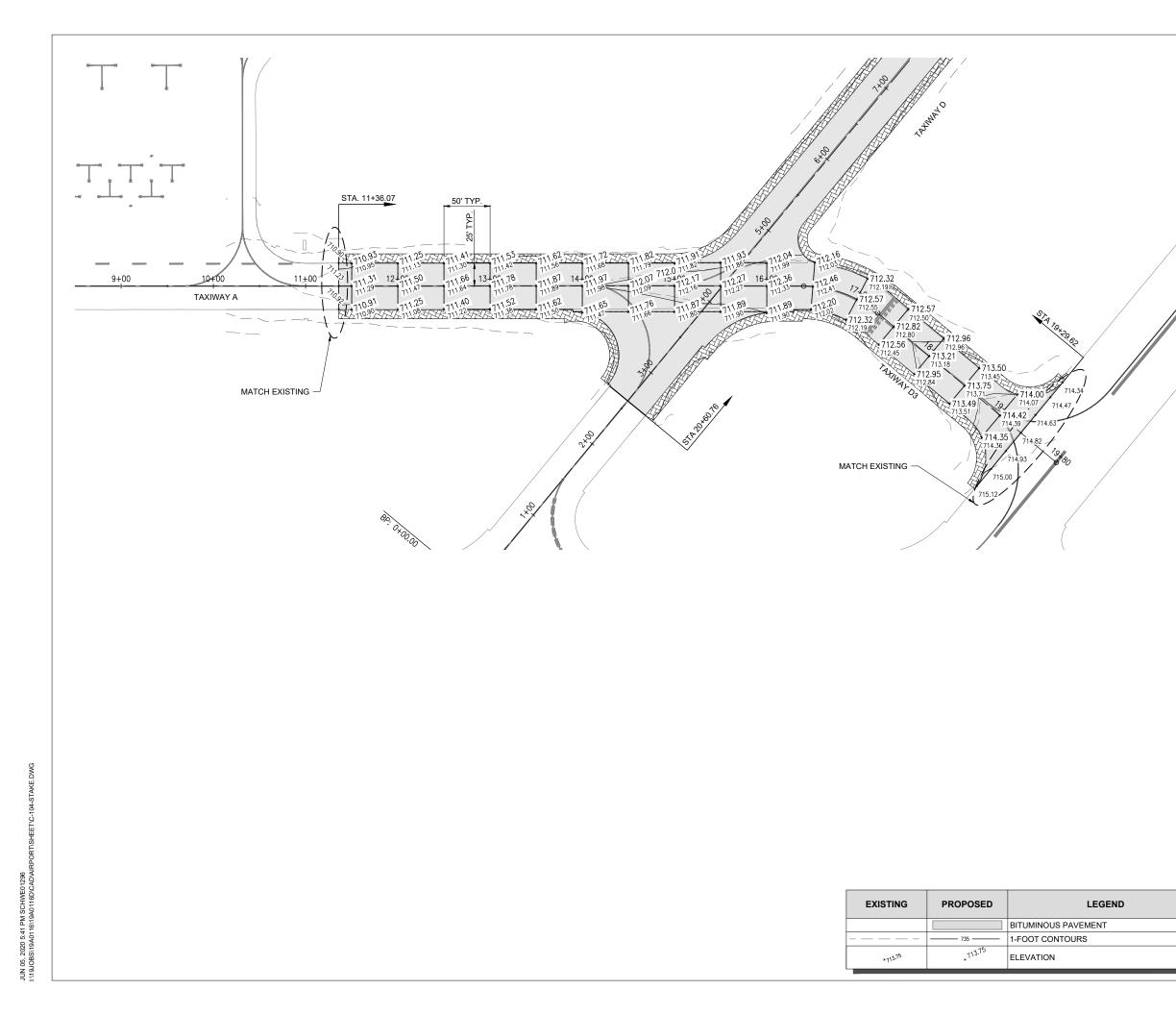


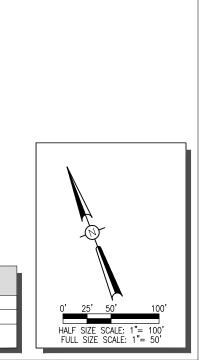
REHABILITATE TAXIWAY D

IDA No: MTO-4799 SBG Project No: 3-17-SBGP-TBD Contract No. CO068

NO.	DATE	DES	CRIPT	ION
NO.	DATE	DES	DWN	REV
ISSUE:	06/05/20)20		
PROJEC	CT NO: 1	9A011	6	
CAD FIL	E: C-70	1-PNP	.DWG	
DESIGN	BY: MJ	D 04/0)2/202	0
DRAWN	BY: MJ	04/0	2/2020)
REVIEW	ED BY: F	KBS 0	6/04/20)20
SHEET	TITLE			

PROPOSED PLAN AND PROFILE TWY D, D4, & TWY D5 -SHEET 3







Hanson Professional Services Inc. 1525 S. 6th Street Springfield, IL 62568 phone: 217-788-2450 fax: 217-788-2503

Illinois Licensed Professional Service Corporation #184-001084



REHABILITATE TAXIWAY D

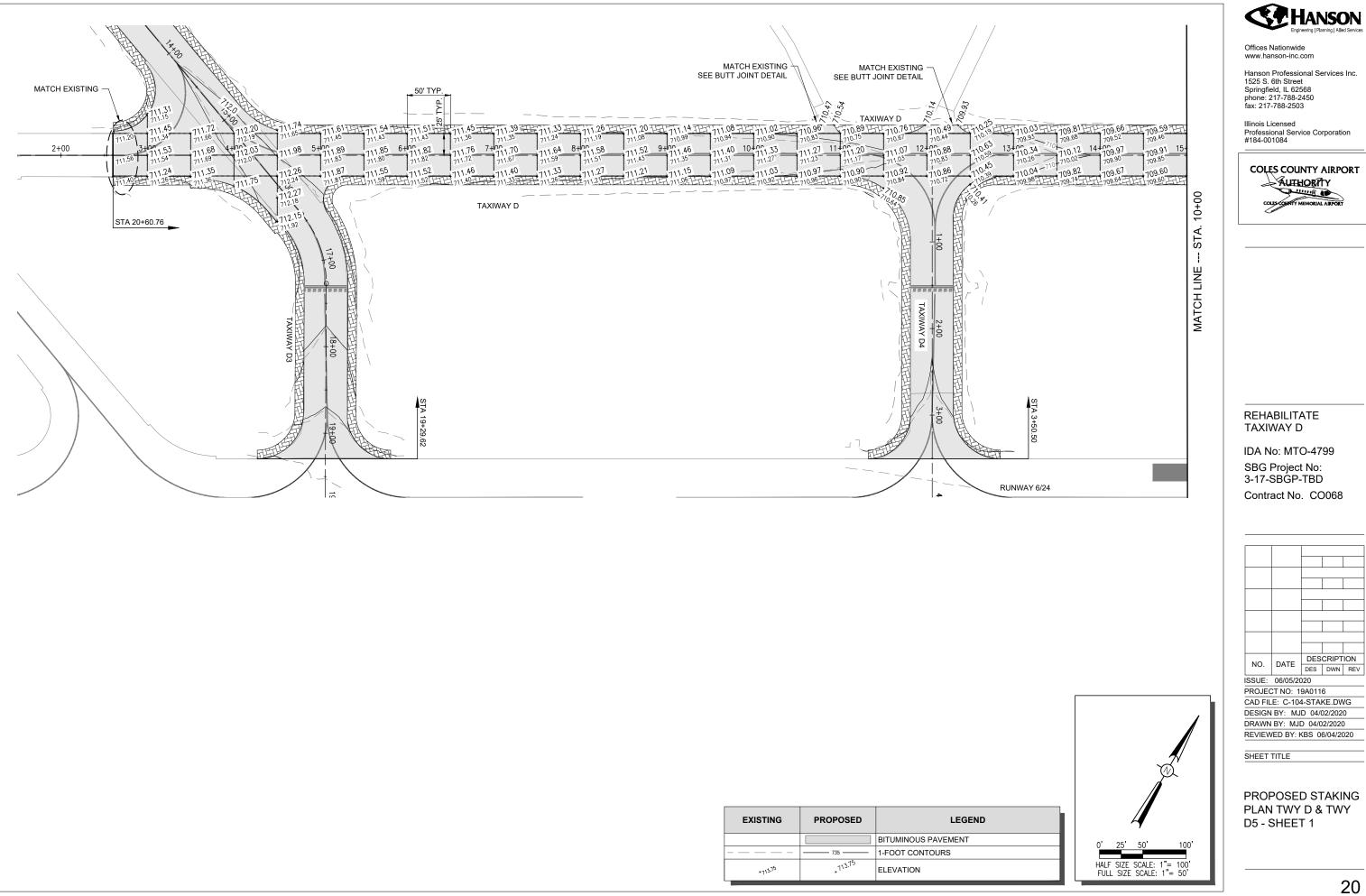
IDA No: MTO-4799 SBG Project No: 3-17-SBGP-TBD Contract No. CO068

			_	
NO.	DATE	DES	CRIPT	ION
NO.	DATE	DES	DWN	REV
ISSUE:	06/05/20	020		
		00011	6	

PROJECT NO: 19A0116 CAD FILE: C-104-STAKE.DWG DESIGN BY: MJD 04/21/2020 DRAWN BY: MJD 04/21/2020 REVIEWED BY: KBS 06/04/2020

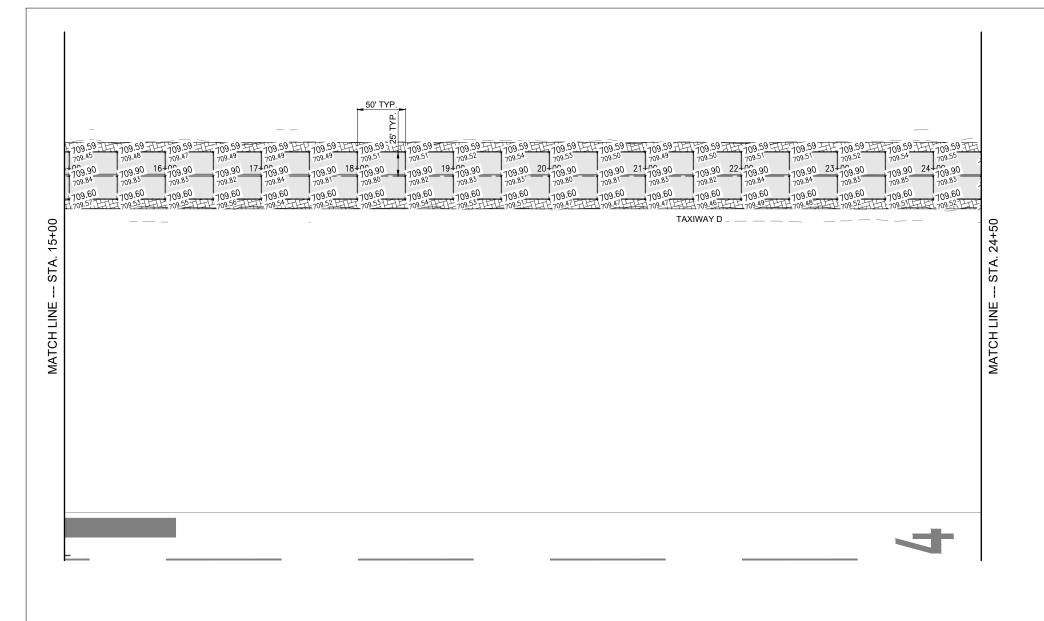
SHEET TITLE

PROPOSED STAKING PLAN TWY A & TWY D3



EXISTING	PROPOSED	LEGEND
		BITUMINOUS PAVEMENT
	735	1-FOOT CONTOURS
*1\3.75	×1 ^{13.75}	ELEVATION

DWG



EXISTING	PROPOSED	LEGEND
		BITUMINOUS PAVEMENT
	735	1-FOOT CONTOURS
×1\ ^{3,75}	× ^{113.75}	ELEVATION



Hanson Professional Services Inc. 1525 S. 6th Street Springfield, IL 62568 phone: 217-788-2450 fax: 217-788-2503

Illinois Licensed Professional Service Corporation #184-001084

COLES COUNTY AIRPORT

REHABILITATE TAXIWAY D

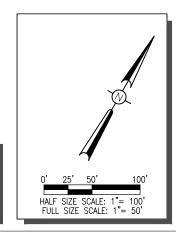
IDA No: MTO-4799 SBG Project No: 3-17-SBGP-TBD Contract No. CO068

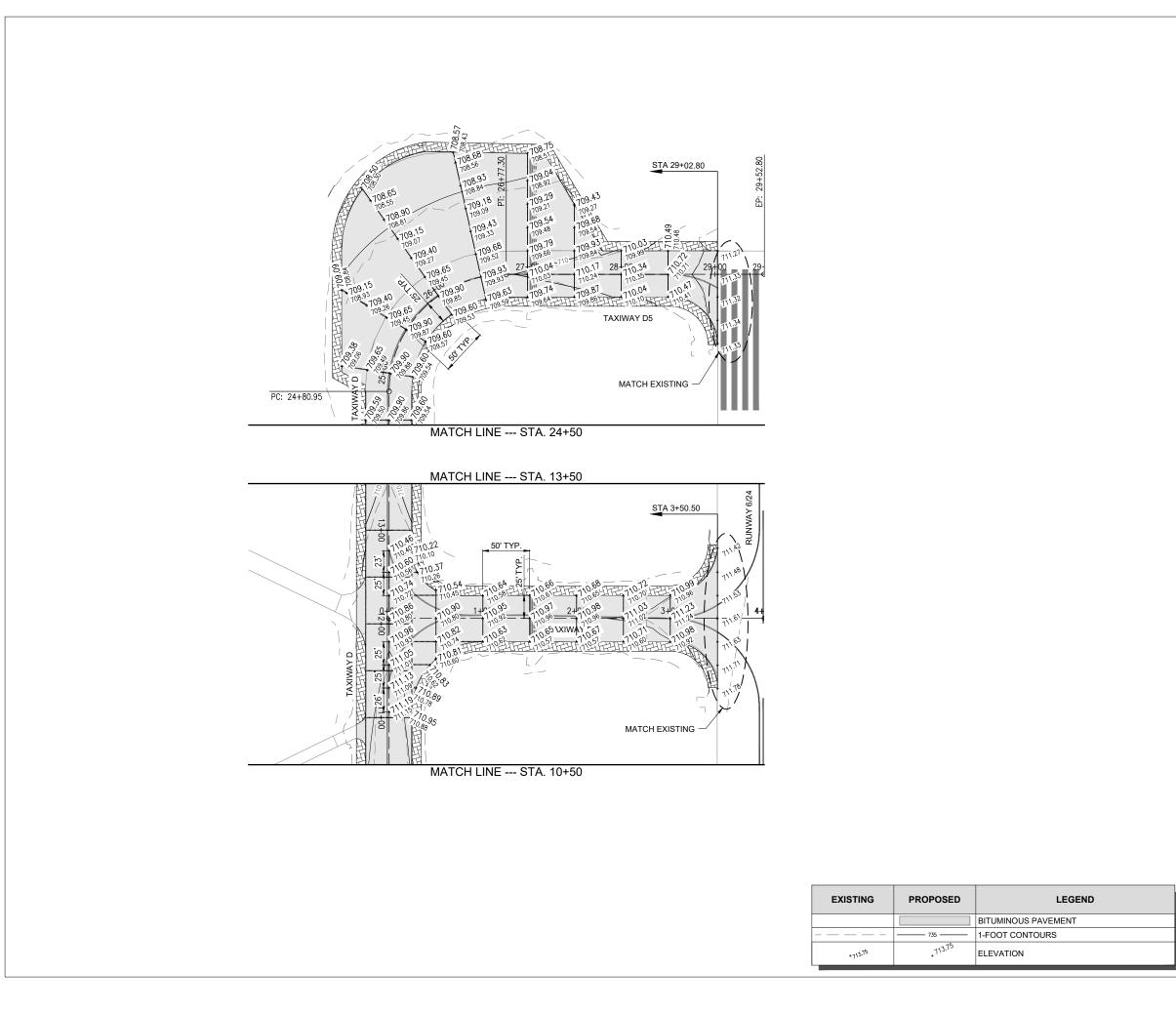
NO.	DATE	DES	CRIPT	ION
NU.	DATE	DES	DWN	REV
ISSUE:	06/05/20	020		
		04011	6	

PROJECT NO: 19A0116 CAD FILE: C-104-STAKE.DWG DESIGN BY: MJD 04/02/2020 DRAWN BY: MJD 04/02/2020 REVIEWED BY: KBS 06/04/2020

SHEET TITLE

PROPOSED STAKING PLAN TWY D & TWY D5 - SHEET 2








Hanson Professional Services Inc. 1525 S. 6th Street Springfield, IL 62568 phone: 217-788-2450 fax: 217-788-2503

Illinois Licensed Professional Service Corporation #184-001084

COLES COUNTY AIRPORT

REHABILITATE TAXIWAY D

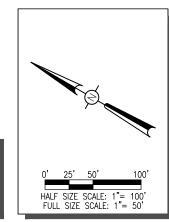
IDA No: MTO-4799 SBG Project No: 3-17-SBGP-TBD Contract No. CO068

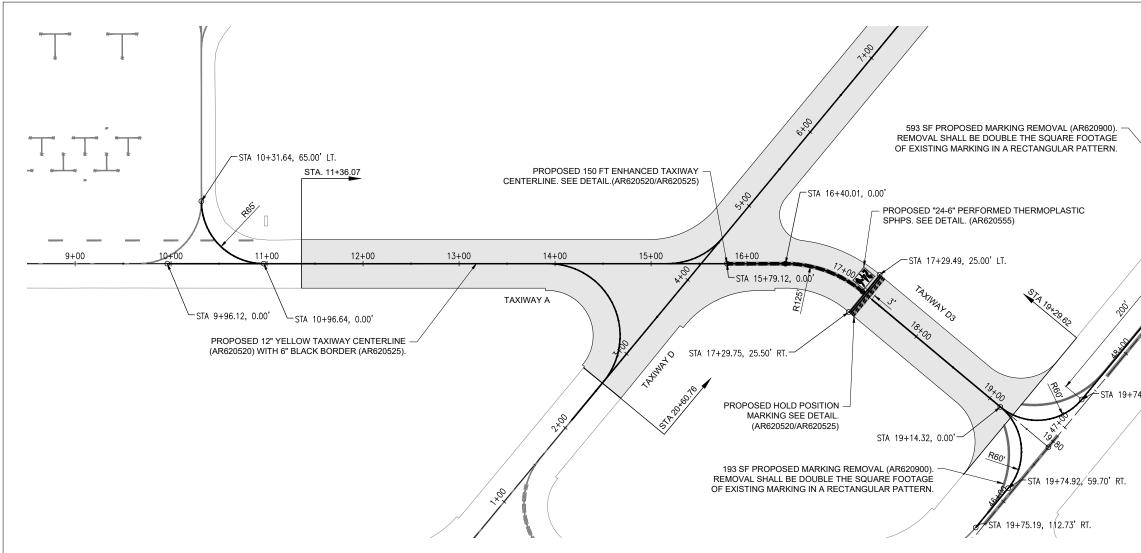


PROJECT NO: 19A0116 CAD FILE: C-104-STAKE.DWG DESIGN BY: MJD 04/02/2020 DRAWN BY: MJD 04/02/2020 REVIEWED BY: KBS 06/04/2020

SHEET TITLE

PROPOSED STAKING PLAN D TWY D, D4, & TWY D5 - SHEET 3





MARKING SUMMARY				
ITEM	TOTAL QTY (SF)			
AR620520 PAVEMENT MARKING - WATERBORNE	7006			
AR620525 PAVEMENT MARKING - BLACK BORDER	7841			
AR620555 PREFORMED THERMOPLASTIC	746			
AR620900 PAVEMENT MARKING REMOVAL	2080			

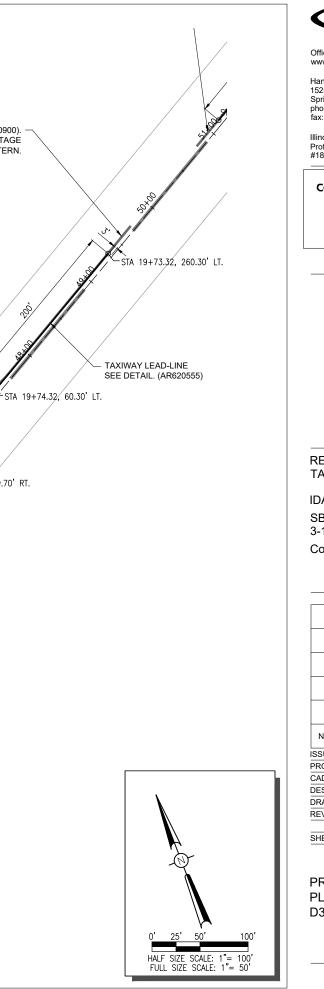
MARKING SCHEDULE						
AR620520 - PAVEMENT MARKING	AR620520 - PAVEMENT MARKING - WATERBORNE (YELLOW)					
DESCRIPTION	UNIT AREA (S.F.)	NO. REQUIRED	TOTAL AREA (S.F.)			
TAXIWAY CENTERLINES	5077	1	5077			
ENHANCED TAXIWAY - TWY D3	264	1	264			
ENHANCED TAXIWAY - TWY D4	361	1	361			
ENHANCED TAXIWAY - TWY D5	264	1	264			
HOLDING POSITION - TWY D3	154	1	154			
HOLDING POSITION - TWY D4	154	1	154			
HOLDING POSITION - TWY D5	460	1	460			
DASHED TAXIWAY EDGE LINE MARKING	15	9	135			
AR620525 PAVEMENT MARK	NG - BLACK B	ORDER				
DESCRIPTION	UNIT AREA (S.F.)	NO. REQUIRED	TOTAL AREA (S.F.)			
TAXIWAY CENTERLINES	5077	1	5077			
ENHANCED TAXIWAY - TWY D3	336	1	336			
ENHANCED TAXIWAY - TWY D4	448	1	448			
ENHANCED TAXIWAY - TWY D5	336	1	336			
HOLDING POSITION - TWY D3	250	1	250			
HOLDING POSITION - TWY D4	250	1	250			
HOLDING POSITION - TWY D5	765	1	765			
DASHED TAXIWAY EDGE LINE MARKING	25	9	225			
AR620555 PREFORMED THERMOPLASTIC (INC		RED, & BLACK BC				
DESCRIPTION	UNIT AREA (S.F.)	NO. REQUIRED	TOTAL AREA (S.F.)			
"24-6" SURFACE PAINTED HOLDING POSITION SIGN	285	2	570			
"24" SURFACE PAINTED HOLDING POSITION SIGNS	176	1	176			

WATERBORNE PAVEMENT MARKING NOTES

- 1. PAVEMENT MARKINGS WILL BE PLACED IN ACCORDANCE WITH ITEM 620 "PAVEMENT MARKING" AS STATED IN THE ILLINOIS STANDARD SPECIFICATIONS FOR CONSTRUCTION OF AIRPORTS, ADOPTED APRIL 1, 2012.
- 2. PAVEMENT MARKING WILL BE APPLIED IN TWO APPLICATIONS.
- 3. WATERBORNE BLACK PAINT SHALL BE USED TO OUTLINE A MINIMUM 6-INCH BORDER AROUND ALL MARKINGS.
- 4. GLASS BEADS SHALL BE APPLIED ON THE SECOND COAT OF MARKING. GLASS BEADS SHALL NOT BE APPLIED TO BLACK PAINT.
- 5. CUT-OFF SHEETS WILL BE REQUIRED TO ENSURE STRAIGHT EDGES.
- 6. THE CONTRACTOR WILL BE RESPONSIBLE FOR RE-MARKING ANY MARKINGS DAMAGED BY CONSTRUCTION ACTIVITIES THAT ARE OUTSIDE OF THE PROPOSED WORK LIMITS.

PAVEMENT MARKING REMOVAL NOTES

. THE AREAS OF EXISTING MARKING DESIGNATED FOR REMOVAL MAY ONLY BE REMOVED BY GRINDING. WATER, SHOT, OR SAND BLASTING WILL NOT BE ALLOWED.





Offices Nationwide www.hanson-inc.com


Hanson Professional Services Inc. 1525 S. 6th Street Springfield, IL 62568 phone: 217-788-2450 fax: 217-788-2503

Illinois Licensed Professional Service Corporation #184-001084



REHABILITATE TAXIWAY D

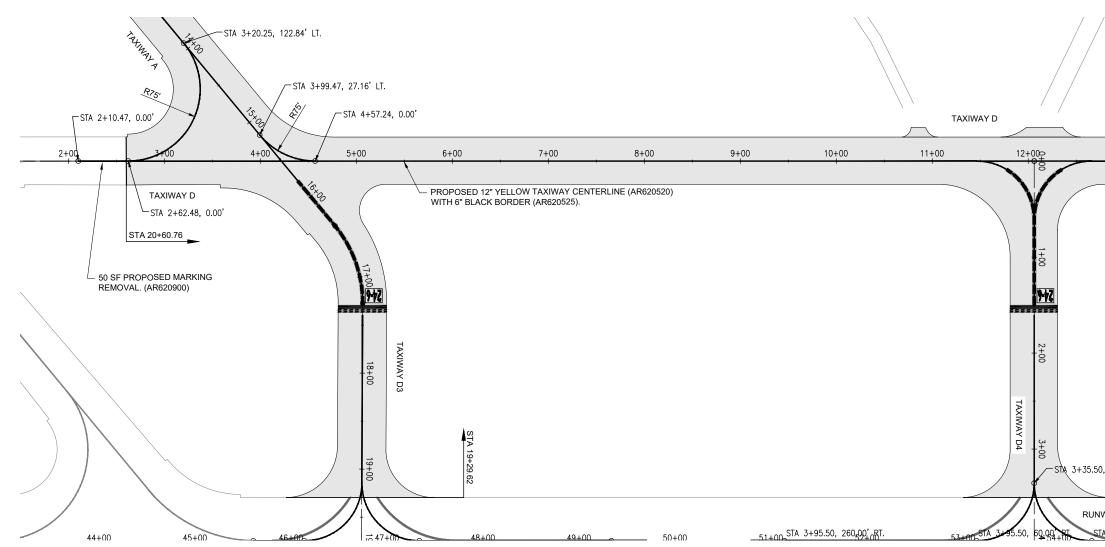
IDA No: MTO-4799 SBG Project No: 3-17-SBGP-TBD Contract No. CO068



PROJECT NO: 19A0116 CAD FILE: C-105-MARK.DWG DESIGN BY: MJD 04/02/2020 DRAWN BY: MJD 04/02/2020 REVIEWED BY: KBS 06/04/2020

SHEET TITLE

PROPOSED MARKING PLAN TWY A & TWY D3



/			HANSON Engineering Planning Allied Services
			Offices Nationwide www.hanson-inc.com
			Hanson Professional Services Inc. 1525 S. 6th Street Springfield, IL 62568 phone: 217-788-2450 fax: 217-788-2503
13+00	14+00 15		Illinois Licensed Professional Service Corporation #184-001084
		STA. 15+00	COLES COUNTY AIRPORT
		: STA.	
		MATCH LINE	
		LAM	
STA 3+50.50			REHABILITATE TAXIWAY D
	_		IDA No: MTO-4799 SBG Project No:
WAY 6/24 [A_3+95.50 ₅ <u>ቆዐ</u> ሰዐ' LT.	56+00 STA 3+	g	3-17-SBGP-TBD Contract No. CO068
			NO. DATE DESCRIPTION DES DWN REV
_			ISSUE: 06/05/2020 PROJECT NO: 19A0116
			CAD FILE: C-105-MARK.DWG DESIGN BY: MJD 04/02/2020
			DRAWN BY: MJD 04/02/2020 REVIEWED BY: KBS 06/04/2020
	A	′	SHEET TITLE
	ý),		
			PROPOSED MARKING PLAN TWY D & TWY D5 - SHEET 1
	0' 25' 50' 10 HALF SIZE SCALE: 1"= 10 FULL SIZE SCALE: 1"= 50	00' 0'	

										STA 24+80.95,
	.00 16-	+00	17+00	18+00	19+00	20+00	21+00	22+00	23+00	24+00
MATCH LINE STA. 15+00	5.50 ₅ ჭნმეი' LT.	58+00	59+00	60+00	PROPOSED 12" YE (AR620520) WITH 6	LLOW TAXIWAY CENTE " BLACK BORDER (AR6	ERLINE TAXIWAY 20525).	Υ D 64+00	65+00	66+00



Hanson Professional Services Inc. 1525 S. 6th Street Springfield, IL 62568 phone: 217-788-2450 fax: 217-788-2503

Illinois Licensed Professional Service Corporation #184-001084

COLES COUNTY AIRPORT

REHABILITATE TAXIWAY D

IDA No: MTO-4799 SBG Project No: 3-17-SBGP-TBD Contract No. CO068

NO.	DATE	DES	CRIPT	ION
NO.	DATE	DES	DWN	REV
ISSUE: 06/05/2020				
PROJECT NO: 19A0116				

 PROJECT NO:
 19A0116

 CAD FILE:
 C-105-MARK.DWG

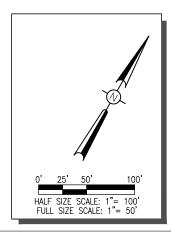
 DESIGN BY:
 MJD
 04/02/2020

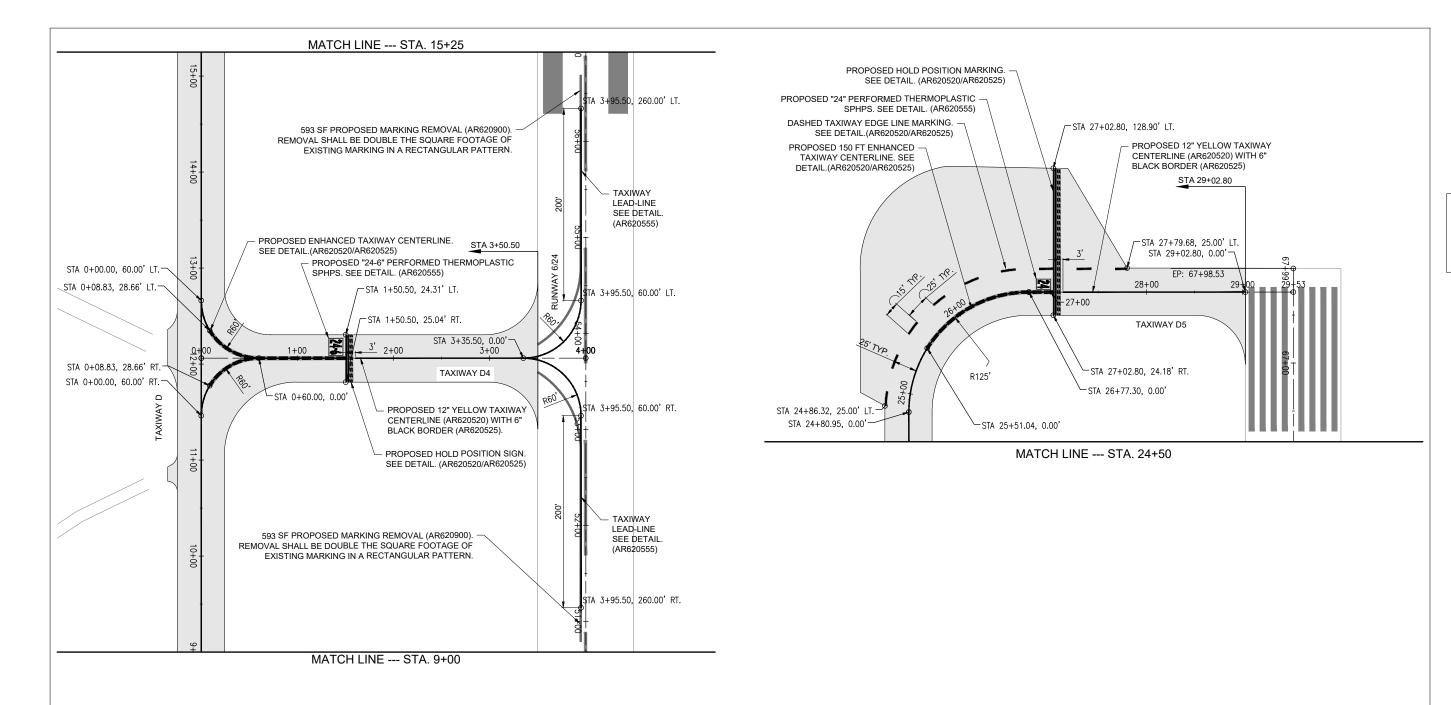
 DRAWN BY:
 MJD
 04/02/2020

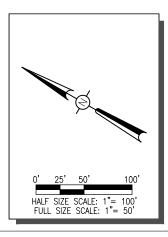
 REVIEWED BY:
 KBS
 06/04/2020

SHEET TITLE

PROPOSED MARKING PLAN TWY D & TWY D5 - SHEET 2









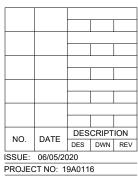
Hanson Professional Services Inc. 1525 S. 6th Street Springfield, IL 62568 phone: 217-788-2450 fax: 217-788-2503

Illinois Licensed Professional Service Corporation #184-001084



REHABILITATE TAXIWAY D

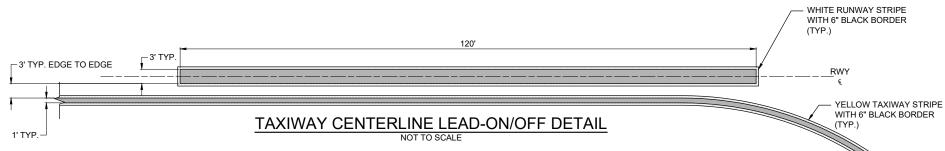
IDA No: MTO-4799 SBG Project No: 3-17-SBGP-TBD Contract No. CO068

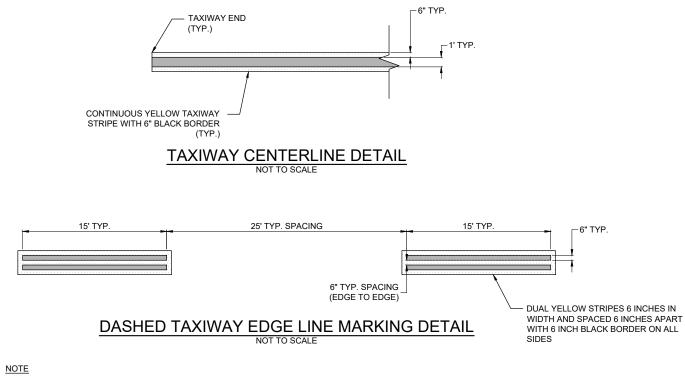


PROJECT NO: 19A0116 CAD FILE: C-105-MARK.DWG DESIGN BY: MJD 04/02/2020 DRAWN BY: MJD 04/02/2020 REVIEWED BY: KBS 06/04/2020

SHEET TITLE

PROPOSED MARKING PLAN TWY D, D4, & TWY D5 - SHEET 3





FOR CASES WHERE A TAXIWAY EDGE MARKING INTERSECTS A HOLDING POSITION MARKING THE TAXIWAY EDGE MARKING SHOULD ABUT THE BLACK BORDER, I.E., MAINTAIN A 6-INCH GAP.





Offices Nationwide www.hanson-inc.com

Hanson Professional Services Inc. 1525 S. 6th Street Springfield, IL 62568 phone: 217-788-2450 fax: 217-788-2503

Illinois Licensed Professional Service Corporation #184-001084

COLES COUNTY AIRPORT AUTHORITY

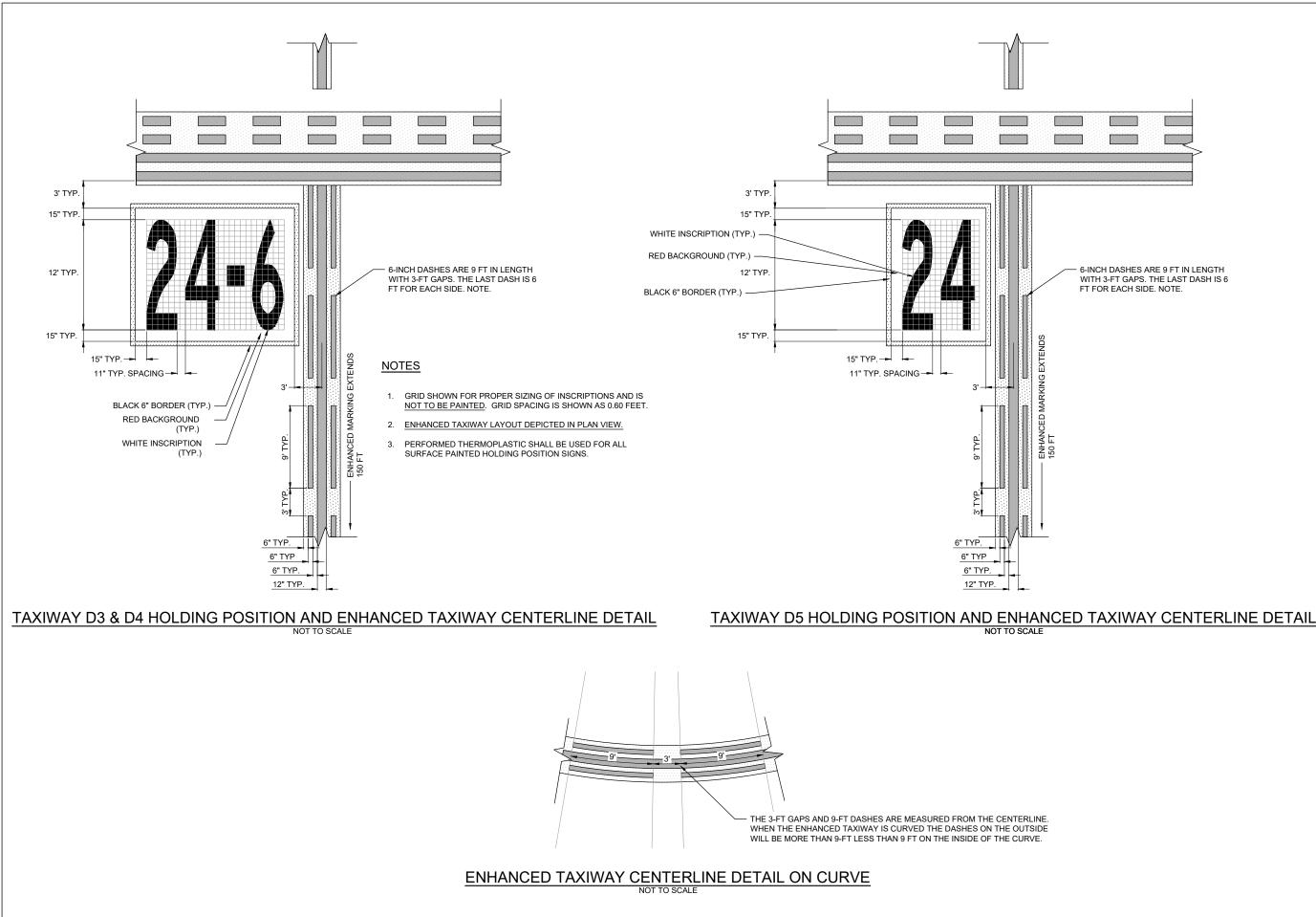
REHABILITATE TAXIWAY D

IDA No: MTO-4799 SBG Project No: 3-17-SBGP-TBD Contract No. CO068

NO.	DATE	DES	CRIPT	ION
NO.	DATE	DES	DWN	REV
ISSUE:	06/05/20)20		
PROJEC	CT NO: 1	9A011	6	
CAD FIL	E: C-50	1-MRK	.DWG	
DESIGN BY: MJD 04/08/2020				
DRAWN	BY: MJI	D 04/0	8/2020)
REVIEW	/ED BY: ł	KBS 0	6/04/20)20

SHEET TITLE

MARKING DETAILS -SHEET 1



05, 2020 5:42 PM SCHWE01296 JOBS\19A0116\19A0116D\CAD\AIR JUN 1:19,

6-INCH DASHES ARE 9 FT IN LENGTH WITH 3-FT GAPS. THE LAST DASH IS 6



Offices Nationwide www.hanson-inc.com

Hanson Professional Services Inc. 1525 S. 6th Street Springfield, IL 62568 phone: 217-788-2450 fax: 217-788-2503

Illinois Licensed Professional Service Corporation #184-001084

COLES COUNTY AIRPORT AUTHORITY A Dime

REHABILITATE TAXIWAY D

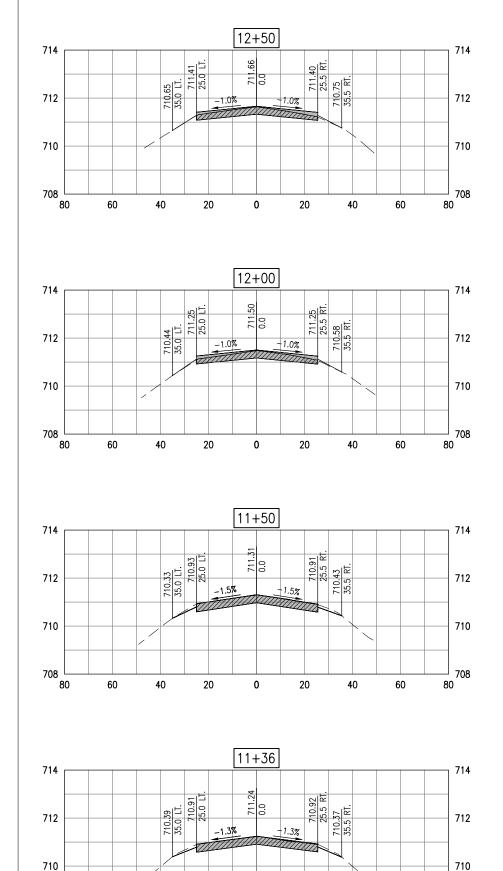
IDA No: MTO-4799 SBG Project No: 3-17-SBGP-TBD Contract No. CO068

NO.	DATE	DES	CRIPT	ION
NO.	DAIL	DES	DWN	REV
ISSUE:	06/05/20)20		
PROJEC	CT NO: 1	9A011	6	
CAD FIL	E: C-50	1-MRK	.DWG	
DESIGN	BY: MJ	D 04/0	08/202	0
DDAMAN	D)/ 14/1		0.000	

DRAWN BY: MJD 04/08/2020 REVIEWED BY: KBS 06/04/2020

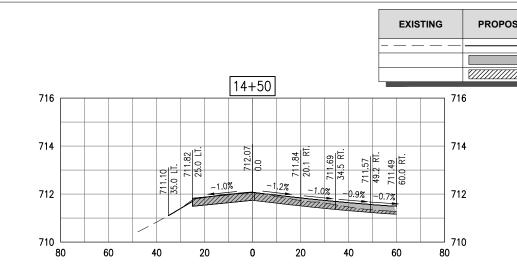
SHEET TITLE

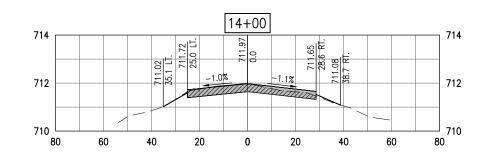
MARKING DETAILS -SHEET 2

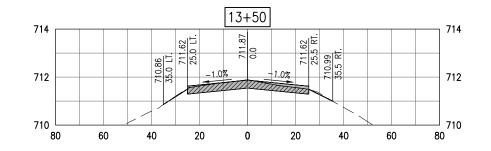


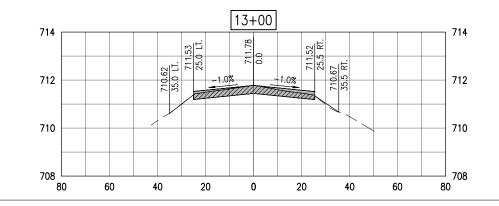
708

80









JUN 05, 2020 5:43 PM SCHWE01296 1:119JOBS119A0116116D1CADIAIRPORTISHEETIC-301-XS.DWG

708

80

60

40

20

0

20

40

60

SED	LEGEND
	SURFACE
	AR401614 BIT. SURF. CSEMETHOD II, SUPERPAVE
/////	AR401650 BIT. PAVEMENT MILLING (VARIABLE)



Offices Nationwide www.hanson-inc.com

Hanson Professional Services Inc. 1525 S. 6th Street Springfield, IL 62568 phone: 217-788-2450 fax: 217-788-2503

Illinois Licensed Professional Service Corporation #184-001084

COLES COUNTY AIRPORT

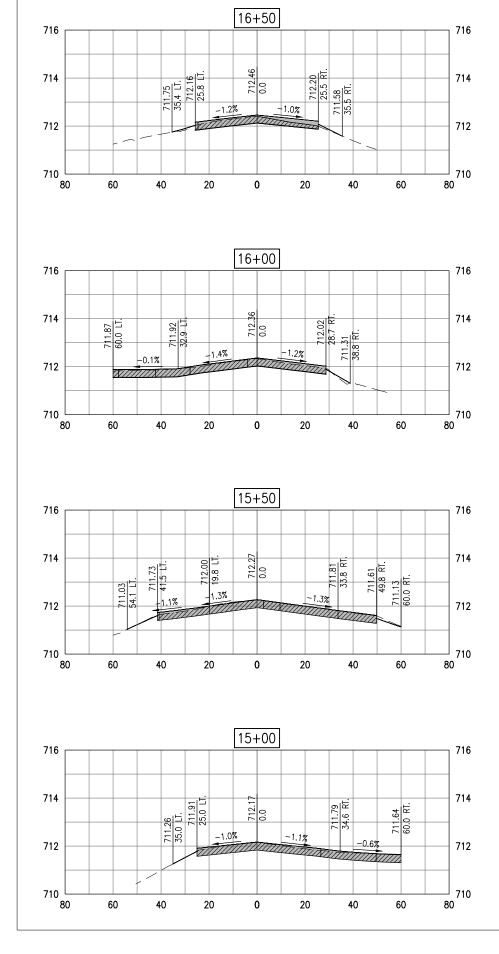
REHABILITATE TAXIWAY D

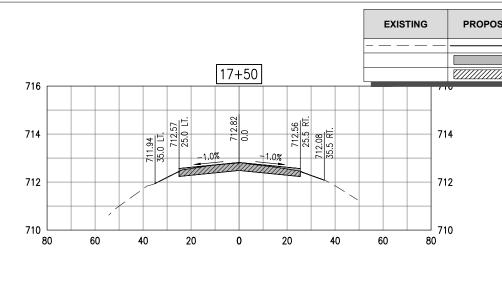
IDA No: MTO-4799 SBG Project No: 3-17-SBGP-TBD Contract No. CO068

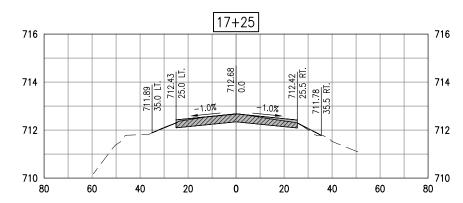
NO.	DATE	DES	CRIPT	ION
NO.	DATE	DES	DWN	REV
ISSUE:	06/05/20)20		
PROJEC	CT NO: 1	9A011	6	
CAD FIL	CAD FILE: C-301-XS.DWG			
DESIGN BY: MJD 05/08/2020				
DRAWN	BY: MJ	D 05/0	8/2020)
REVIEW	ED BY: F	KBS 0	6/04/20	020

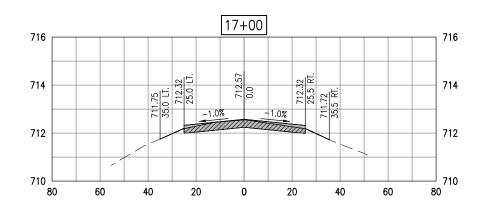
SHEET TITLE

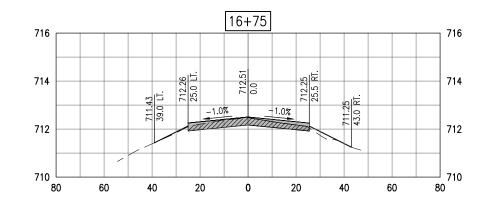
TWY A & TWY D3 CROSS-SECTIONS -STA. 11+36 - STA. 14+50











JUN 05, 2020 5:43 PM SCHWE01296 I:\19J0BS\19A0116\19A0116D\CAD\AIRPORT\SHEET\C-301-XS.DWG

SED	LEGEND
	SURFACE
	AR401614 BIT. SURF. CSEMETHOD II, SUPERPAVE
/////	AR401650 BIT. PAVEMENT MILLING (VARIABLE)



Offices Nationwide www.hanson-inc.com

Hanson Professional Services Inc. 1525 S. 6th Street Springfield, IL 62568 phone: 217-788-2450 fax: 217-788-2503

Illinois Licensed Professional Service Corporation #184-001084

COLES COUNTY AIRPORT

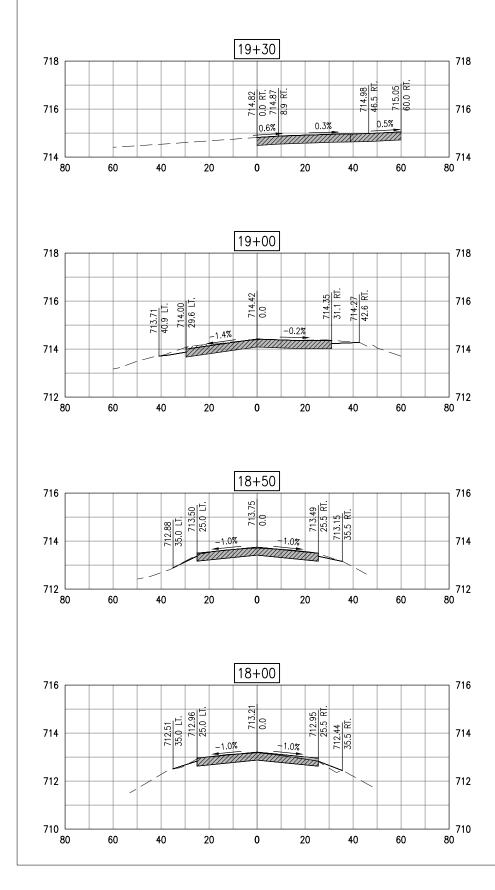
REHABILITATE TAXIWAY D

IDA No: MTO-4799 SBG Project No: 3-17-SBGP-TBD Contract No. CO068

NO.	DATE	DES	CRIPT	ION
NO.	DATE	DES	DWN	REV
ISSUE:	06/05/20)20		
PROJEC	CT NO: 1	9A011	6	
CAD FIL	E: C-30	1-XS.E	WG	
DESIGN BY: MJD 05/08/2020				
DRAWN	BY: MJI	D 05/0	8/2020)
REVIEW	/ED BY: ł	KBS 0	6/04/20)20

SHEET TITLE

TWY A & TWY D3 CROSS-SECTIONS -STA. 15+00 - STA. 17+50



SED	LEGEND
	SURFACE
	AR401614 BIT. SURF. CSEMETHOD II, SUPERPAVE
/////	AR401650 BIT. PAVEMENT MILLING (VARIABLE)



Offices Nationwide www.hanson-inc.com

Hanson Professional Services Inc. 1525 S. 6th Street Springfield, IL 62568 phone: 217-788-2450 fax: 217-788-2503

Illinois Licensed Professional Service Corporation #184-001084

COLES COUNTY AIRPORT

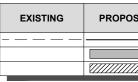
REHABILITATE TAXIWAY D

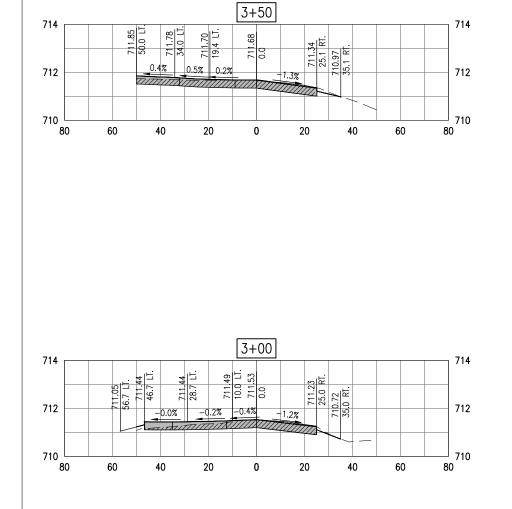
IDA No: MTO-4799 SBG Project No: 3-17-SBGP-TBD Contract No. CO068

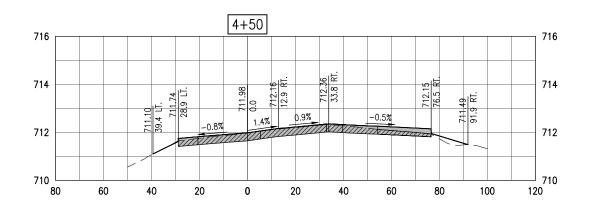
NO.	DATE	DES	CRIPT	ION
NO.	DATE	DES	DWN	REV
ISSUE:	06/05/20)20		
PROJEC	CT NO: 1	9A011	6	
CAD FIL	E: C-30	1-XS.C	WG	
DESIGN BY: MJD 05/08/2020				
DRAWN	BY: MJ	D 05/0	8/2020)
REVIEW	/ED BY: F	KBS 0	6/04/20)20

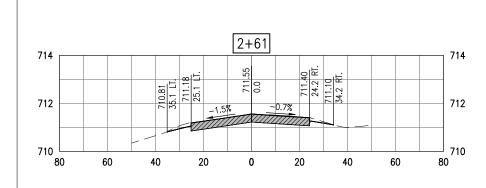
SHEET TITLE

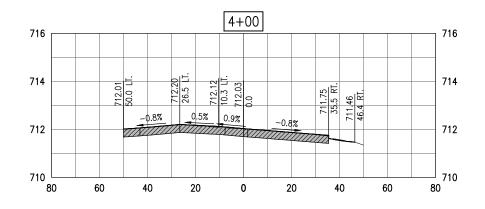
TWY A & TWY D3 CROSS-SECTIONS -STA. 18+00 - STA. 19+30











JUN 05, 2020 5:43 PM SCHWE01296 1:11 9JOBS119A0116116D1CADVAIRPORTISHEETIC-301-XS.DWG

SED	LEGEND
	SURFACE
	AR401614 BIT. SURF. CSEMETHOD II, SUPERPAVE
/////	AR401650 BIT. PAVEMENT MILLING (VARIABLE)



Offices Nationwide www.hanson-inc.com

Hanson Professional Services Inc. 1525 S. 6th Street Springfield, IL 62568 phone: 217-788-2450 fax: 217-788-2503

Illinois Licensed Professional Service Corporation #184-001084

COLES COUNTY AIRPORT

REHABILITATE TAXIWAY D

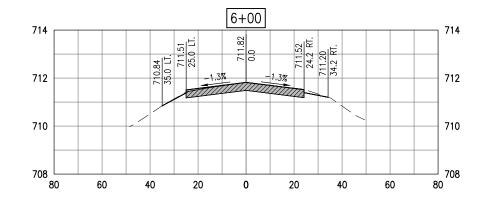
IDA No: MTO-4799 SBG Project No: 3-17-SBGP-TBD Contract No. CO068

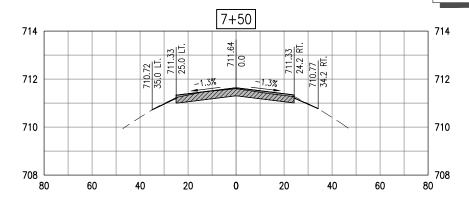
NO.	DATE	DES	CRIPT	ION
NO.	DATE	DES	DWN	REV
ISSUE:	06/05/20)20		
PROJECT NO: 19A0116				
CAD FILE: C-301-XS.DWG				
DESIGN BY: MJD 05/08/2020				
DRAWN BY: MJD 05/08/2020				
REVIEW	/ED BY: ł	KBS 0	6/04/20)20

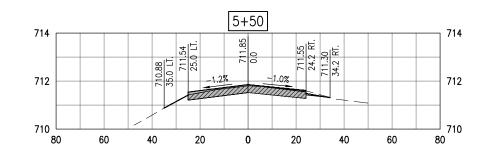
SHEET TITLE

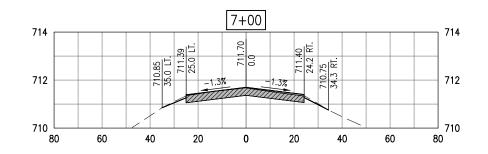
TWY D & TWY D5 CROSS-SECTIONS -STA. 2+61 - STA. 4+50

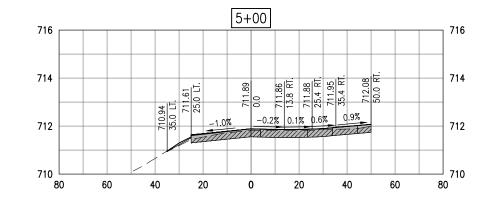
EXISTING PROPOSI

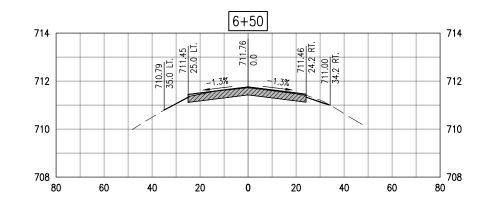












SED	LEGEND
	SURFACE
	AR401614 BIT. SURF. CSEMETHOD II, SUPERPAVE
/////	AR401650 BIT. PAVEMENT MILLING (VARIABLE)



Offices Nationwide www.hanson-inc.com

Hanson Professional Services Inc. 1525 S. 6th Street Springfield, IL 62568 phone: 217-788-2450 fax: 217-788-2503

Illinois Licensed Professional Service Corporation #184-001084

COLES COUNTY AIRPORT


REHABILITATE TAXIWAY D

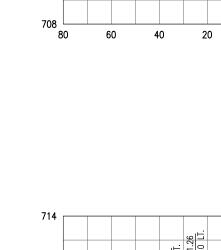
IDA No: MTO-4799 SBG Project No: 3-17-SBGP-TBD Contract No. CO068

			_	
NO.	DATE	DES	CRIPT	ION
NO.	DATE	DES	DWN	REV
ISSUE:	06/05/20)20		
PROJEC	CT NO: 1	9A011	6	
CAD FIL	E: C-30	1-XS.C	WG	
DESIGN BY: MJD 05/08/2020				
DRAWN BY: MJD 05/08/2020				
REVIEW	/ED BY: ł	KBS 0	6/04/20)20

SHEET TITLE

TWY D & TWY D5 CROSS-SECTIONS -STA. 5+00 - STA. 7+50

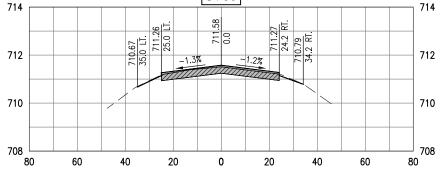




714

712

710



8+00

8+50

711.52 0.0

0

-1.3%

710.68 35.0 LT. 711.20 25.0 LT 711.21 24.2 RT. 710.68 34.2 RT.

-1.3%

20

40

60

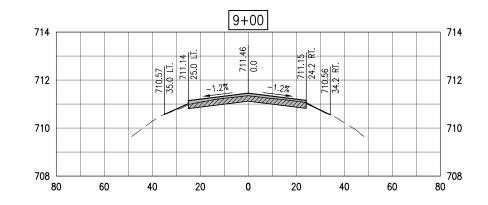
714

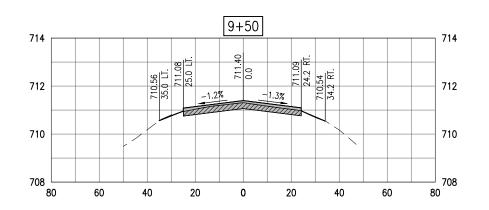
712

710

708

80







SED	LEGEND
	SURFACE
	AR401614 BIT. SURF. CSEMETHOD II, SUPERPAVE
/////	AR401650 BIT. PAVEMENT MILLING (VARIABLE)



Offices Nationwide www.hanson-inc.com

Hanson Professional Services Inc. 1525 S. 6th Street Springfield, IL 62568 phone: 217-788-2450 fax: 217-788-2503

Illinois Licensed Professional Service Corporation #184-001084

COLES COUNTY AIRPORT

REHABILITATE TAXIWAY D

IDA No: MTO-4799 SBG Project No: 3-17-SBGP-TBD Contract No. CO068

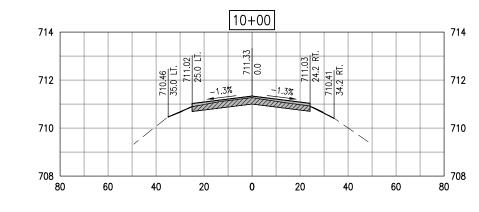
NO.	DATE	DESCRIPTION		
NO.	DATE	DES	DWN	REV
ISSUE:	06/05/20)20		
PROJECT NO: 19A0116				
CAD FIL	E: C-30	1-XS.C	WG	
DESIGN BY: MJD 05/08/2020				
DRAWN BY: MJD 05/08/2020				
REVIEW	/ED BY: ł	KBS 0	6/04/20)20

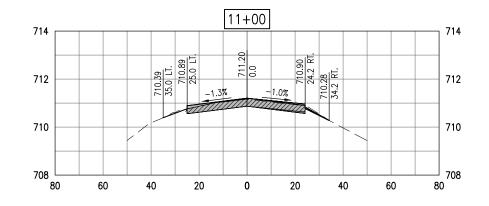
SHEET TITLE

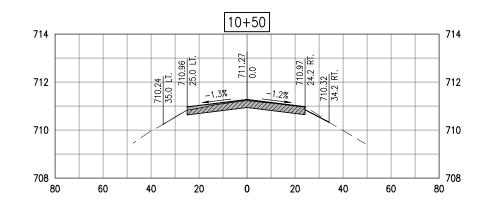
TWY D & TWY D5 CROSS-SECTIONS -STA. 8+00 - STA. 9+50

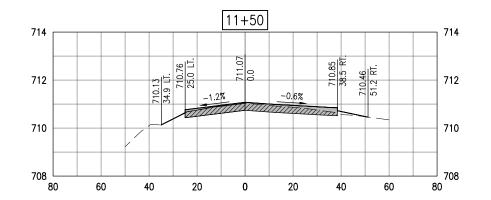












SED	LEGEND
	SURFACE
	AR401614 BIT. SURF. CSEMETHOD II, SUPERPAVE
/////	AR401650 BIT. PAVEMENT MILLING (VARIABLE)



Hanson Professional Services Inc. 1525 S. 6th Street Springfield, IL 62568 phone: 217-788-2450 fax: 217-788-2503

Illinois Licensed Professional Service Corporation #184-001084

COLES COUNTY AIRPORT


REHABILITATE TAXIWAY D

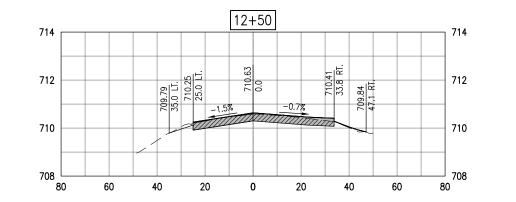
IDA No: MTO-4799 SBG Project No: 3-17-SBGP-TBD Contract No. CO068

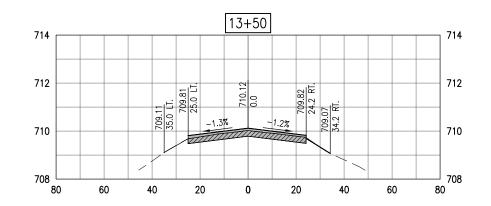
NO.	DATE	DESCRIPTION		
NO.	DATE	DES	DWN	REV
ISSUE:	06/05/20)20		
PROJECT NO: 19A0116				
CAD FIL	E: C-30	1-XS.C	WG	
DESIGN BY: MJD 05/08/2020				
DRAWN BY: MJD 05/08/2020				
REVIEW	/ED BY: ł	KBS 0	6/04/20)20

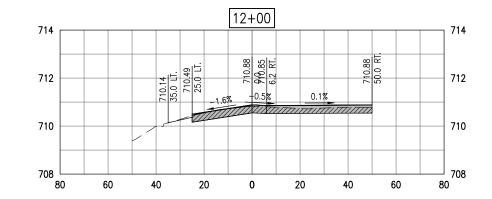
SHEET TITLE

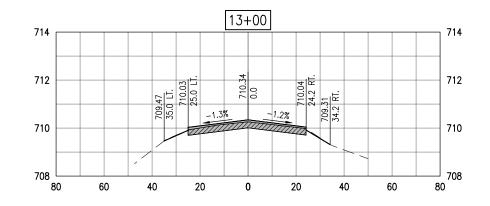
TWY D & TWY D5 CROSS-SECTIONS -STA. 10+00 - STA. 11+50











SED	LEGEND
	SURFACE
	AR401614 BIT. SURF. CSEMETHOD II, SUPERPAVE
/////	AR401650 BIT. PAVEMENT MILLING (VARIABLE)



Hanson Professional Services Inc. 1525 S. 6th Street Springfield, IL 62568 phone: 217-788-2450 fax: 217-788-2503

Illinois Licensed Professional Service Corporation #184-001084

COLES COUNTY AIRPORT

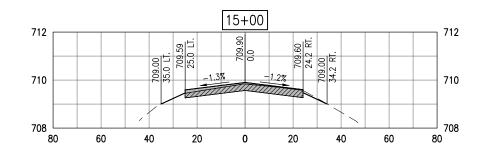
REHABILITATE TAXIWAY D

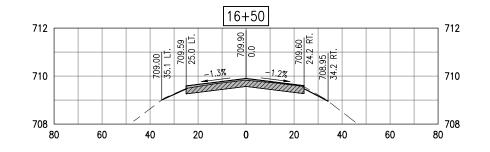
IDA No: MTO-4799 SBG Project No: 3-17-SBGP-TBD Contract No. CO068

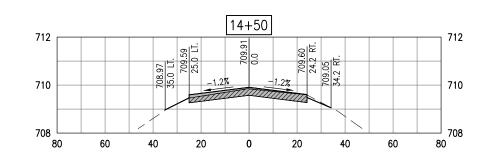
NO.	DATE	DESCRIPTION				
NO.	DAIL	DES	DWN	REV		
ISSUE:	ISSUE: 06/05/2020					
PROJECT NO: 19A0116						
CAD FILE: C-301-XS.DWG						
DESIGN BY: MJD 05/08/2020						
DRAWN BY: MJD 05/08/2020						
REVIEW	/ED BY: ł	KBS 0	6/04/20)20		

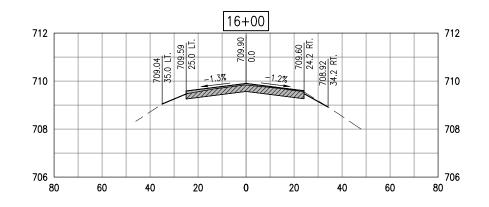
SHEET TITLE

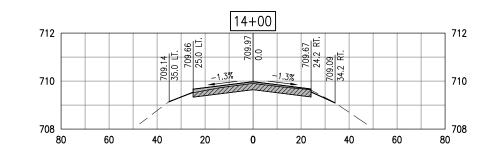
TWY D & TWY D5 CROSS-SECTIONS -STA. 12+00 - STA. 13+50

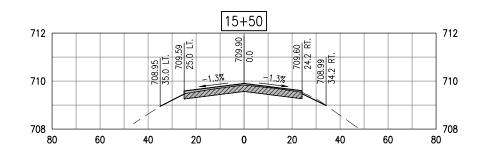












SED	LEGEND
	SURFACE
	AR401614 BIT. SURF. CSEMETHOD II, SUPERPAVE
/////	AR401650 BIT. PAVEMENT MILLING (VARIABLE)



Offices Nationwide www.hanson-inc.com

Hanson Professional Services Inc. 1525 S. 6th Street Springfield, IL 62568 phone: 217-788-2450 fax: 217-788-2503

Illinois Licensed Professional Service Corporation #184-001084

COLES COUNTY AIRPORT

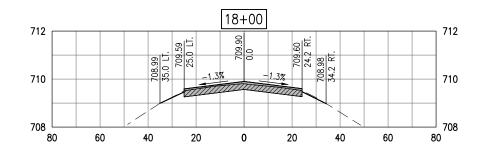
REHABILITATE TAXIWAY D

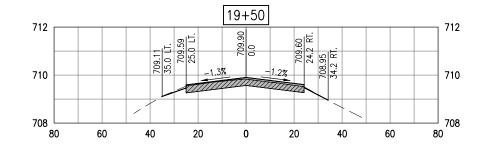
IDA No: MTO-4799 SBG Project No: 3-17-SBGP-TBD Contract No. CO068

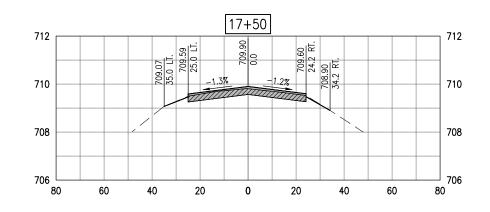
NO.	DATE	DESCRIPTION		
NO.	DAIL	DES	DWN	REV
ISSUE:	06/05/20)20		
PROJEC	CT NO: 1	9A011	6	
CAD FIL	E: C-30	1-XS.C	WG	
DESIGN BY: MJD 05/08/2020				
DRAWN	BY: MJI	D 05/0	8/2020)
REVIEW	/ED BY: ł	KBS 0	6/04/20)20

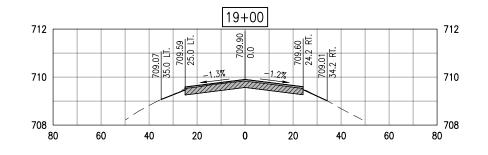
SHEET TITLE

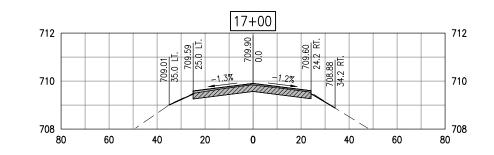
TWY D & TWY D5 CROSS-SECTIONS -STA. 14+00 - STA. 16+50

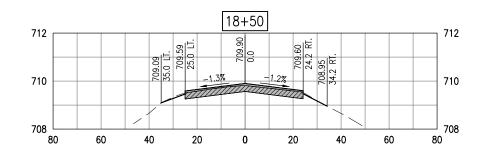












SED	LEGEND
	SURFACE
	AR401614 BIT. SURF. CSEMETHOD II, SUPERPAVE
/////	AR401650 BIT. PAVEMENT MILLING (VARIABLE)



Offices Nationwide www.hanson-inc.com

Hanson Professional Services Inc. 1525 S. 6th Street Springfield, IL 62568 phone: 217-788-2450 fax: 217-788-2503

Illinois Licensed Professional Service Corporation #184-001084

COLES COUNTY AIRPORT

REHABILITATE TAXIWAY D

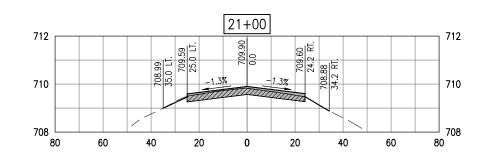
IDA No: MTO-4799 SBG Project No: 3-17-SBGP-TBD Contract No. CO068

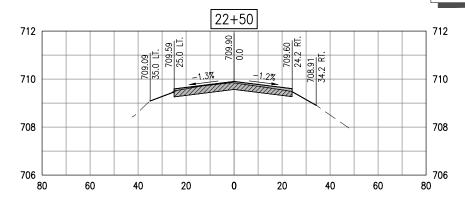
NO.	DATE	DESCRIPTIO		ION
NO.	DATE	DES	DWN	REV
ISSUE:	06/05/20)20		
PROJEC	CT NO: 1	9A011	6	
CAD FIL	E: C-30	1-XS.C	WG	
DESIGN BY: MJD 05/08/2020			0	
DRAWN	DRAWN BY: MJD 05/08/2020			
REVIEW	/ED BY: H	KBS 0	6/04/20)20

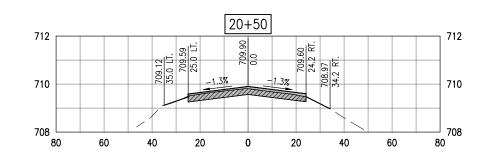
SHEET TITLE

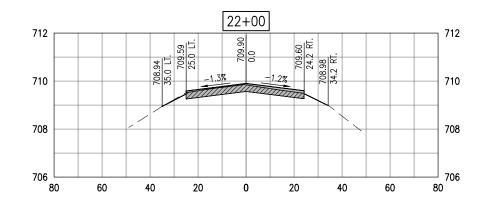
TWY D & TWY D5 CROSS-SECTIONS -STA. 17+00 - STA. 19+50

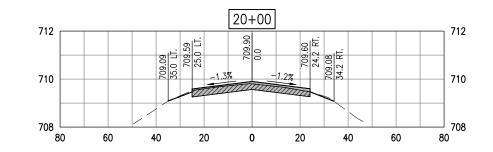
EXISTING PROPOSI

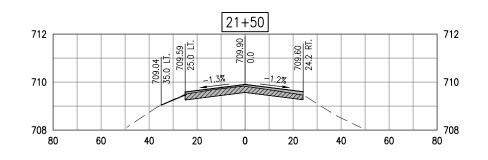












SED	LEGEND
	SURFACE
	AR401614 BIT. SURF. CSEMETHOD II, SUPERPAVE
/////	AR401650 BIT. PAVEMENT MILLING (VARIABLE)



Offices Nationwide www.hanson-inc.com

Hanson Professional Services Inc. 1525 S. 6th Street Springfield, IL 62568 phone: 217-788-2450 fax: 217-788-2503

Illinois Licensed Professional Service Corporation #184-001084

COLES COUNTY AIRPORT

REHABILITATE TAXIWAY D

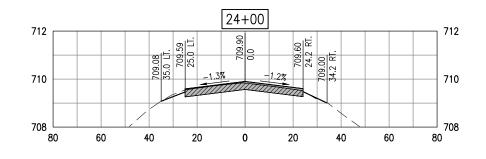
IDA No: MTO-4799 SBG Project No: 3-17-SBGP-TBD Contract No. CO068

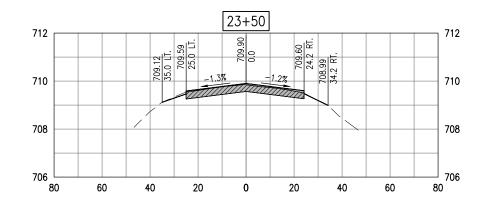
NO.	DATE	DESCRIPTION		
NO.	DAIL	DES	DWN	REV
ISSUE:	06/05/20)20		
PROJEC	CT NO: 1	9A011	6	
CAD FIL	E: C-30	1-XS.C	WG	
DESIGN BY: MJD 05/08/2020				
DRAWN	BY: MJI	D 05/0	8/2020)
REVIEW	/ED BY: ł	KBS 0	6/04/20)20

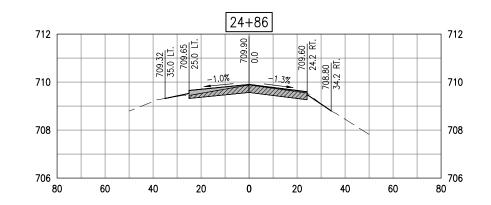
SHEET TITLE

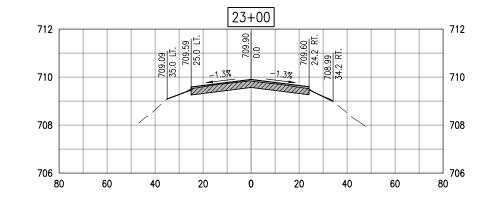
TWY D & TWY D5 CROSS-SECTIONS -STA. 20+00 - STA. 22+50

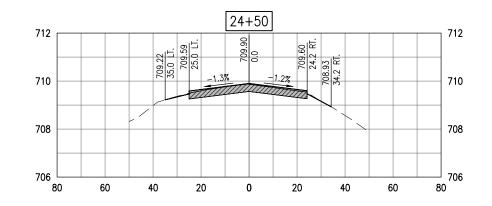
EXISTING	PROPOSED	LEGEND
		SURFACE
		AR401614 BIT. SURF. CSEMETHOD II, SUPERPAVE
	×/////////////////////////////////////	AR401650 BIT. PAVEMENT MILLING (VARIABLE)













Offices Nationwide www.hanson-inc.com

Hanson Professional Services Inc. 1525 S. 6th Street Springfield, IL 62568 phone: 217-788-2450 fax: 217-788-2503

Illinois Licensed Professional Service Corporation #184-001084

COLES COUNTY AIRPORT

REHABILITATE TAXIWAY D

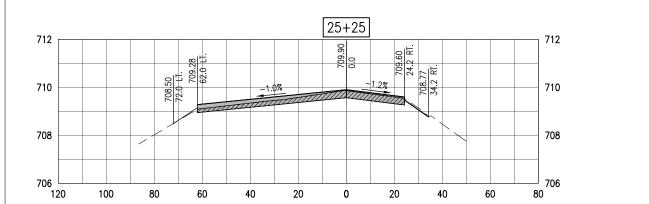
IDA No: MTO-4799 SBG Project No: 3-17-SBGP-TBD Contract No. CO068

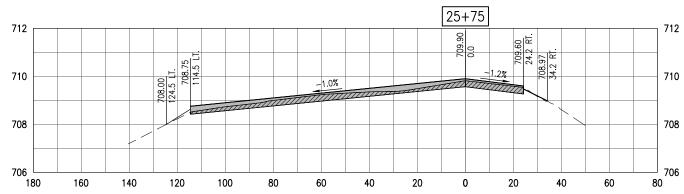
NO.	DATE	DESCRIPTION		
NO.	DATE	DES	DWN	REV
ISSUE:	06/05/20)20		
PROJEC	CT NO: 1	9A011	6	
CAD FIL	E: C-30	1-XS.E	WG	
DESIGN BY: MJD 05/08/2020				
DRAWN	DRAWN BY: MJD 05/08/2020			
REVIEW	/ED BY: ł	KBS 0	6/04/20)20

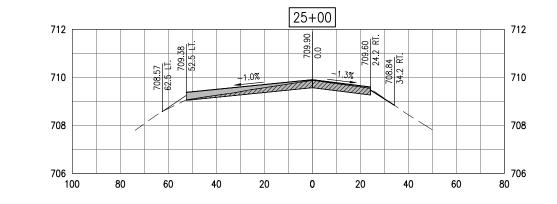
SHEET TITLE

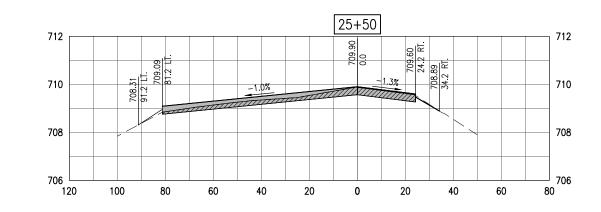
TWY D & TWY D5 CROSS-SECTIONS -STA. 23+00 - STA. 24+86











SED	LEGEND
	SURFACE
	AR401614 BIT. SURF. CSEMETHOD II, SUPERPAVE
	AR401650 BIT. PAVEMENT MILLING (VARIABLE)



Offices Nationwide www.hanson-inc.com


Hanson Professional Services Inc. 1525 S. 6th Street Springfield, IL 62568 phone: 217-788-2450 fax: 217-788-2503

Illinois Licensed Professional Service Corporation #184-001084



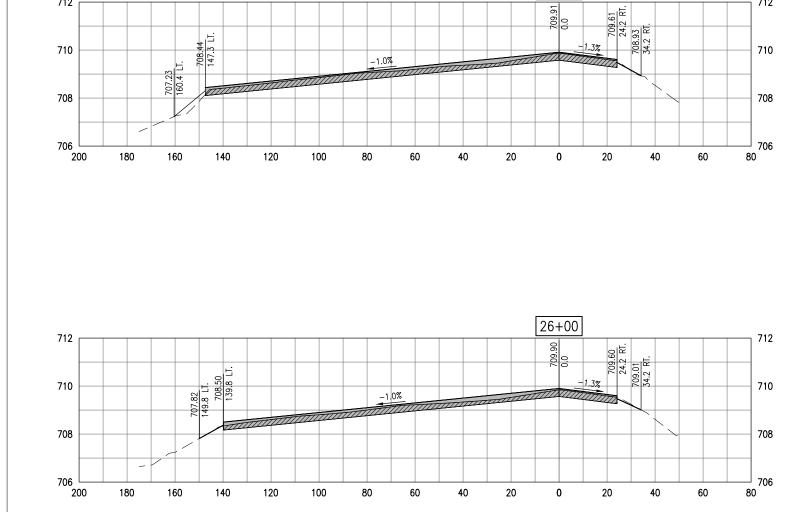
REHABILITATE TAXIWAY D

IDA No: MTO-4799 SBG Project No: 3-17-SBGP-TBD Contract No. CO068



TWY D & TWY D5 CROSS-SECTIONS -STA. 25+00 - STA. 25+75





26+25

712

712

SED	LEGEND
	SURFACE
	AR401614 BIT. SURF. CSEMETHOD II, SUPERPAVE
/////	AR401650 BIT. PAVEMENT MILLING (VARIABLE)



Offices Nationwide www.hanson-inc.com

Hanson Professional Services Inc. 1525 S. 6th Street Springfield, IL 62568 phone: 217-788-2450 fax: 217-788-2503

Illinois Licensed Professional Service Corporation #184-001084

COLES COUNTY AIRPORT AUTHORITY COLESCOLETTY MEMORIAL AIRPORT

REHABILITATE TAXIWAY D

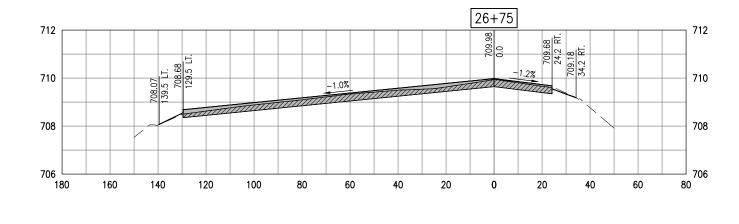
IDA No: MTO-4799 SBG Project No: 3-17-SBGP-TBD Contract No. CO068

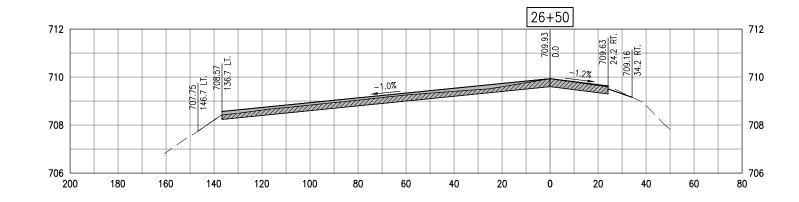
			_	
NO.	DATE	DES	CRIPT	ION
NO.	DATE	DES	DWN	REV
ISSUE:	06/05/20)20		
PROJEC	CT NO: 1	9A011	6	
CAD FIL	E: C-30	1-XS.E	WG	
DESIGN BY: MJD 05/08/2020			0	
DRAWN	BY: MJ	D 05/0	8/2020)
REVIEW	/ED BY: F	KBS 0	6/04/20)20

SHEET TITLE

TWY D & TWY D5 **CROSS-SECTIONS -**STA. 26+00 - STA. 26+25

EXISTING	PROPOSED	LEGEND
		SURFACE
		AR401614 BIT. SURF. CSEMETHOD II, SUPERPAVE
	×/////////////////////////////////////	AR401650 BIT. PAVEMENT MILLING (VARIABLE)







Offices Nationwide www.hanson-inc.com

Hanson Professional Services Inc. 1525 S. 6th Street Springfield, IL 62568 phone: 217-788-2450 fax: 217-788-2503

Illinois Licensed Professional Service Corporation #184-001084

COLES COUNTY AIRPORT

REHABILITATE TAXIWAY D

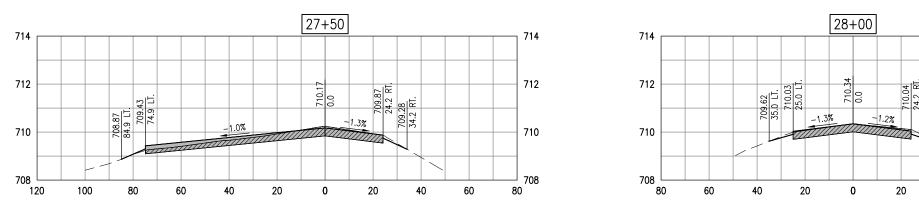
IDA No: MTO-4799 SBG Project No: 3-17-SBGP-TBD Contract No. CO068

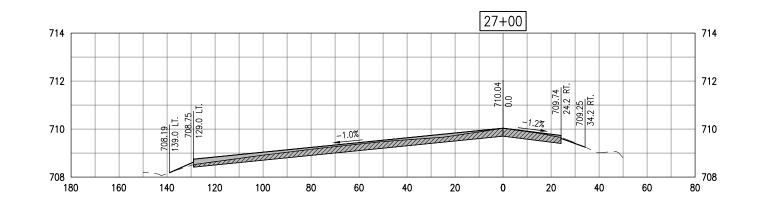
NO.	DATE	DES	CRIPT	ION
NO.	DATE	DES	DWN	REV
ISSUE:	06/05/20)20		
PROJEC	CT NO: 1	9A011	6	
CAD FIL	E: C-30	1-XS.C	WG	
DESIGN	IBY: MJ	D 05/0	08/202	0
DRAWN	BY: MJ	D 05/0	8/2020)
REVIEWED BY: KBS 06/04/2020				

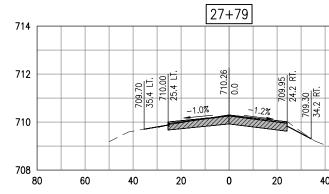
SHEET TITLE

TWY D & TWY D5 CROSS-SECTIONS -STA. 26+50 - STA. 26+75



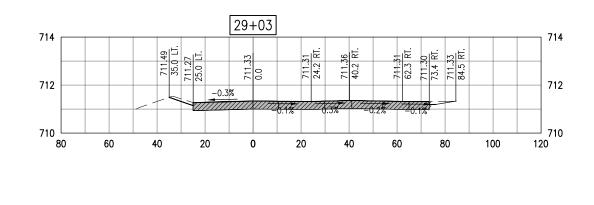


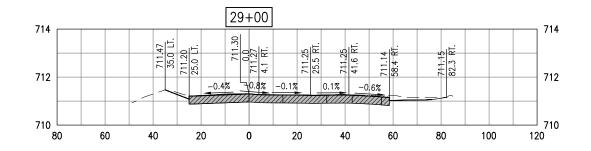


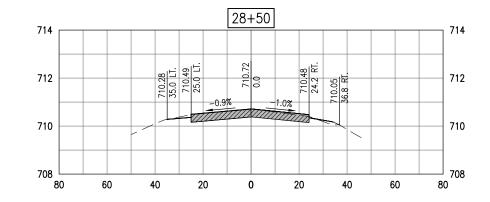


OSED	LEGEND	Engineering Planning Allied Services
	SURFACE	Offices Nationwide
	AR401614 BIT. SURF. CSEMETHOD II, SUPERPAVE	www.hanson-inc.com
	AR401650 BIT. PAVEMENT MILLING (VARIABLE)	Hanson Professional Services Inc. 1525 S. 6th Street Springfield, IL 62568 phone: 217-788-2450 fax: 217-788-2503
		Illinois Licensed Professional Service Corporation #184-001084
		COLES COUNTY AIRPORT
	714	
54.2 Kl.	712	REHABILITATE TAXIWAY D
,	710	IDA No: MTO-4799 SBG Project No:
40	708 60 80	3-17-SBGP-TBD Contract No. CO068
	714	NO. DATE DESCRIPTION DES DWN REV ISSUE: 06/05/2020 PROJECT NO: 19A0116
	712	CAD FILE: C-301-XS.DWG DESIGN BY: MJD 05/08/2020 DRAWN BY: MJD 05/08/2020
34.2 RI	710	REVIEWED BY: KBS 06/04/2020 SHEET TITLE
40	60 80 708	TWY D & TWY D5 CROSS-SECTIONS - STA. 27+00 - STA. 28+00
		44

EXISTING PROPOSI







SED	LEGEND
	SURFACE
	AR401614 BIT. SURF. CSEMETHOD II, SUPERPAVE
/////	AR401650 BIT. PAVEMENT MILLING (VARIABLE)



Offices Nationwide www.hanson-inc.com

Hanson Professional Services Inc. 1525 S. 6th Street Springfield, IL 62568 phone: 217-788-2450 fax: 217-788-2503

Illinois Licensed Professional Service Corporation #184-001084

COLES COUNTY AIRPORT

REHABILITATE TAXIWAY D

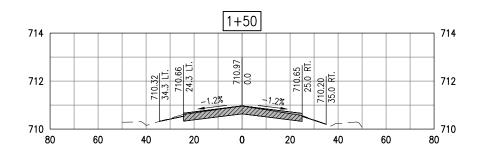
IDA No: MTO-4799 SBG Project No: 3-17-SBGP-TBD Contract No. CO068

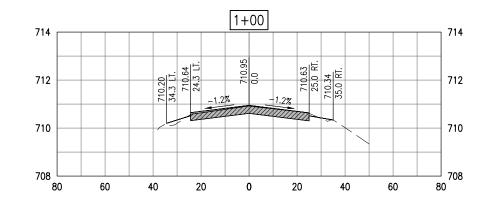
NO.	DATE	DESCRIPTION		
NO.	DATE	DES	DWN	REV
ISSUE:	06/05/20)20		
PROJEC	CT NO: 1	9A011	6	
CAD FIL	E: C-30	1-XS.E	WG	
DESIGN	BY: MJ	D 05/0	08/202	0
DRAWN	BY: MJI	D 05/0	8/2020)
REVIEW	/ED BY: ł	KBS 0	6/04/20)20

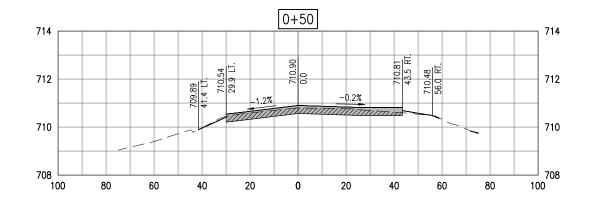
SHEET TITLE

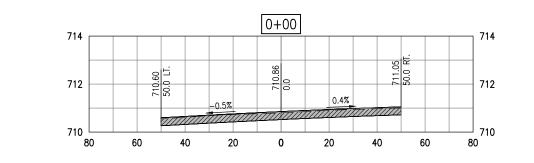
TWY D & TWY D5 CROSS-SECTIONS -STA. 28+50 - STA. 29+03

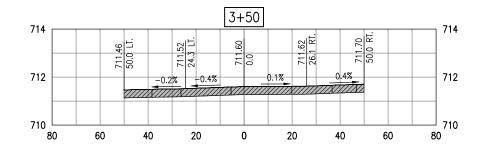
EXISTING PROPOS

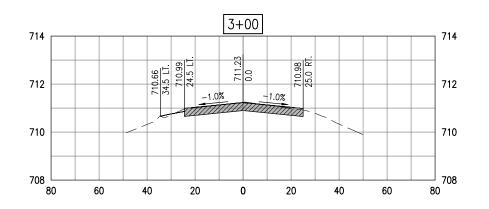


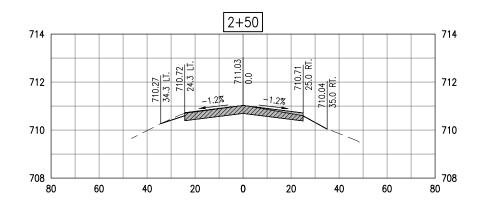


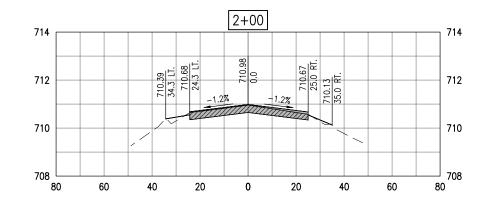












SED	LEGEND
	SURFACE
	AR401614 BIT. SURF. CSEMETHOD II, SUPERPAVE
/////	AR401650 BIT. PAVEMENT MILLING (VARIABLE)



Offices Nationwide www.hanson-inc.com

Hanson Professional Services Inc. 1525 S. 6th Street Springfield, IL 62568 phone: 217-788-2450 fax: 217-788-2503

Illinois Licensed Professional Service Corporation #184-001084

COLES COUNTY AIRPORT

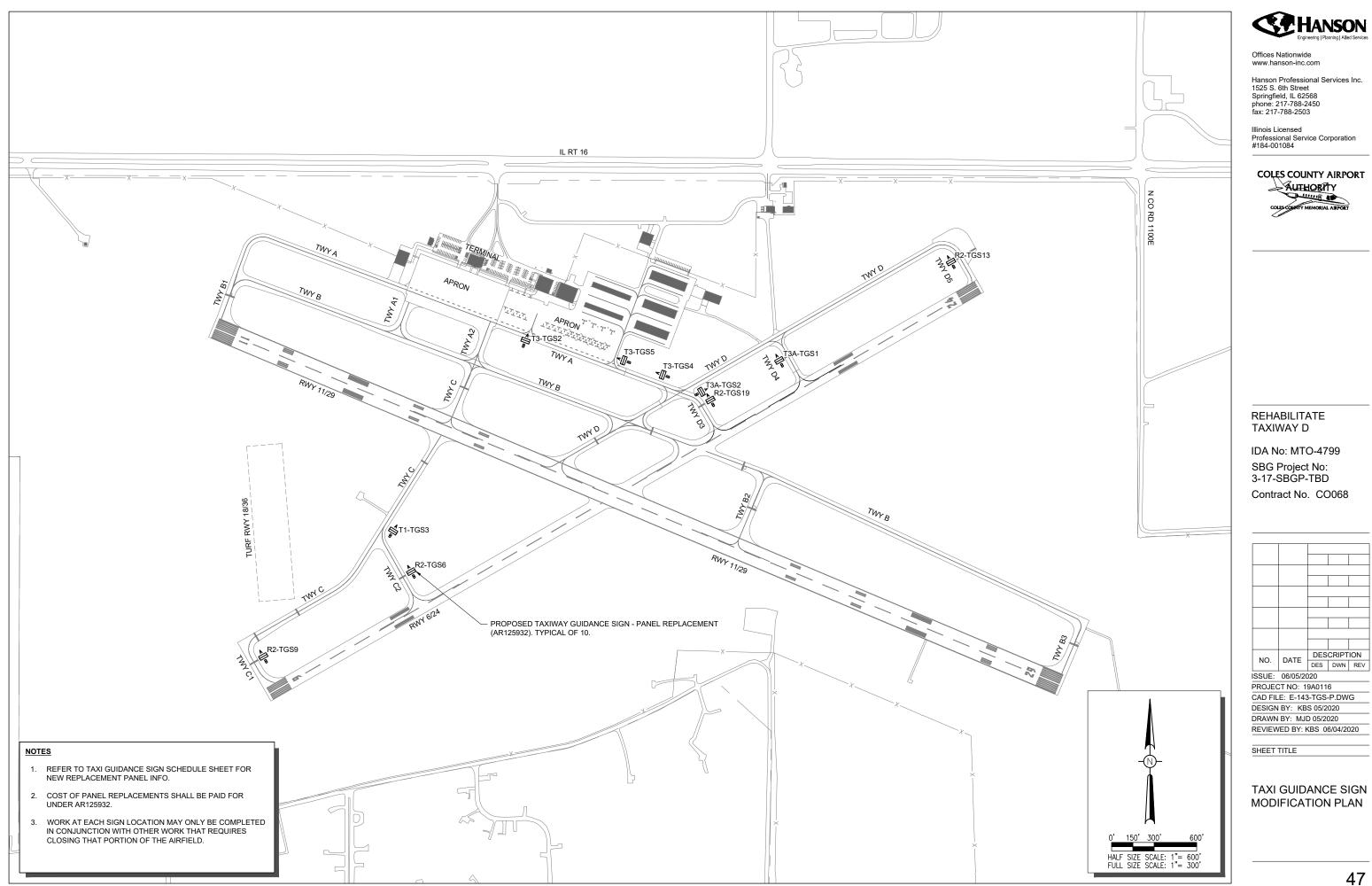
REHABILITATE TAXIWAY D

IDA No: MTO-4799 SBG Project No: 3-17-SBGP-TBD Contract No. CO068

NO.	DATE	DES	CRIPT	ION
NO.	DATE	DES	DWN	REV
ISSUE:	06/05/20)20		
PROJEC	CT NO: 1	9A011	6	
CAD FIL	E: C-30	1-XS.C	WG	
DESIGN BY: MJD 05/08/202		0		
DRAWN	BY: MJI	D 05/0	8/2020)
REVIEWED BY: KBS 06/04/2020				

SHEET TITLE


TWY D4 CROSS-SECTIONS -STA. 0+00 - STA. 3+50



				TAXI GUIDANCE SIG	N SCHEDULE	
SIGN	SIGN LOCATION EXISTING		PROPOSED		REMARKS	
NUMBER		SIDE A	SIDE B	SIDE A	SIDE B	ALMAIN O
R2-TGS6	TAXIWAY C2 AT HOLD LINE (EAST SIDE)	C2 24-6	<u>C2</u>	NO CHANGE	62 C7	SIDE A TO REMAIN IN PLACE. REPLACE 3 PANELS ON SIDE B.
R2-TGS9	TAXIWAY C1 AT HOLD LINE (EAST SIDE)	C1 6	C1	NO CHANGE	<mark>[]</mark> C→	SIDE A TO REMAIN IN PLACE. REPLACE 2 PANELS ON SIDE B.
R2-TGS13	TAXIWAY D5 AT HOLD LINE (WEST SIDE)	24 D5	D5	NO CHANGE	<mark>←D</mark> D5	SIDE A TO REMAIN IN PLACE. REPLACE 2 PANELS ON SIDE B.
2-TGS19	TAXIWAY D3 AT HOLD LINE (EAST SIDE)	D3 24-6	D3	NO CHANGE		SIDE A TO REMAIN IN PLACE. REPLACE 3 PANELS ON SIDE B.
T1-TGS3	TAXIWAY C & TAXIWAY C2 SOUTHEAST INTERSECTION	<mark>6↑</mark>	APRON ↑	<mark>€</mark> 6↑	С	REPLACE 3 PANELS ON SIDE A. REPLACE 3 PANELS ON SIDE B.
T3A-TGS1	TAXIWAY D4 AT HOLD LINE (WEST)		← A P R O N	NO CHANGE	D4 ←D→	SIDE A TO REMAIN IN PLACE. REPLACE 3 PANELS ON SIDE B.
3A-TGS2	TAXIWAY D & TAXIWAY D3 SOUTHEAST INTERSECTION	APRON 7		D A7	D 24 ↑	REPLACE 3 PANELS ON SIDE A. REPLACE 3 PANELS ON SIDE B.
T3-TGS2	TAXIWAY A	← 24		<mark>← A →</mark>	NO CHANGE	REPLACE 2 PANELS ON SIDE A. SIDE B TO REMAIN IN PLACE.
T3-TGS4	TAXIWAY A & TAXIWAY D NORTHWEST INTERSECTION	<mark> </mark>	Α	ע <u>ר א</u>	NO CHANGE	REPLACE 2 PANELS ON SIDE A. SIDE B TO REMAIN IN PLACE.
T3-TGS5	TAXIWAY A & APRON INTERSECTION	24 ↑	APRON↑	Α	NO CHANGE	REPLACE 3 PANELS ON SIDE A. SIDE B TO REMAIN IN PLACE.

NOTES:

- 1. EXISTING TAXI GUIDANCE SIGNS REQUIRING PANEL REPLACEMENTS ARE L-858(L), SIZE 1, STYLE 2, CLASS 2 MANUFACTURED BY LUMACURVE, STANDARD SIGNS, INC. CONTRACTOR SHALL FIELD VERIFY EXISTING SIGNS TO CONFIRM REPLACEMENT PANEL SIZES AND REQUIREMENTS.
- 2. THE PROPOSED TAXI GUIDANCE SIGN REPLACEMENT PANELS SHALL CONFORM TO ADVISORY CIRCULAR 150/5345-44 (CURRENT ISSUE IN EFFECT) AND BE FAA-APPROVED FOR TYPE L-858Y(L) DIRECTION, DESTINATION, AND BOUNDARY SIGNS (BLACK LEGEND ON YELLOW BACKGROUND): TYPE L-858R(L) MANDATORY INSTRUCTION SIGN (BLACK OUTLINE ON OUTSIDE EDGE ON WHITE LEGEND ON RED BACKGROUND): AND/OR TYPE L-858L(L) LOCATION SIGN (YELLOW LEGEND AND BORDER ON BLACK BACKGROUND). THE SIGN PANELS SHALL BE MANUFACTURED BY THE ORIGINAL EQUIPMENT MANUFACTURER TO MAINTAIN THE ETL LISTING AND FAA APPROVAL OF EACH SIGN.
- 3. ALL EXISTING SIGN PANELS TO BE REPLACED SHALL BE TURNED OVER TO THE AIRPORT.





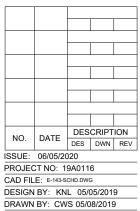
Offices Nationwide www.hanson-inc.com

Hanson Professional Services Inc. 1525 S. 6th Street Springfield, IL 62568 phone: 217-788-2450 fax: 217-788-2503

Illinois Licensed Professional Service Corporation #184-001084

REHABILITATE TAXIWAY D

IDA No: MTO-4799 SBG Project No: 3-17-SBGP-TBD Contract No. CO068



REVIEWED BY: KBS 06/04/2020

SHEET TITLE

TAXI GUIDANCE SIGN SCHEDULE

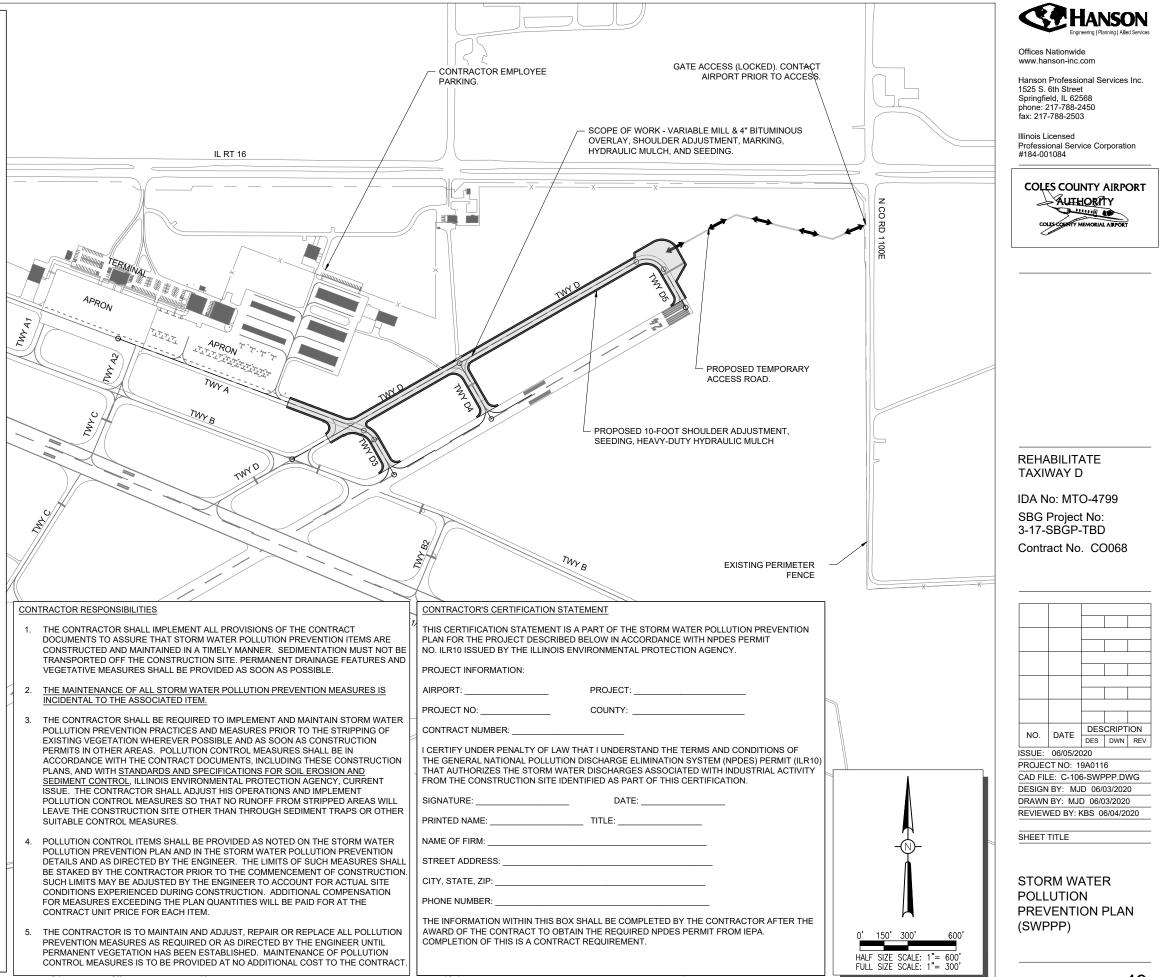
SEDIMENTATION AND EROSION CONTROL

SITE DETAILS

- 1. TOTAL AREA OF CONSTRUCTION SITE: 7 ACRES
- 2. TOTAL AREA OF SITE ESTIMATED TO BE DISTURBED BY EXCAVATION, GRADING , OR OTHER ACTIVITIES: 2 ACRES
- 3. SOILS: 481A RAUB SILT LOAM, NON-DENSIC SUBSTRATUM, 0 TO 2 PERCENT SLOPES
- 4 FROSIVITY I OW
- RECEIVING WATERS: UNNAMED TRIBUTARY OF RILEY CREEK 5 (HUC12-051201120601)

GENERAL NOTES

- SEDIMENT CONTROL MEASURES SHALL BE INSTALLED PRIOR TO THE COMMENCEMENT OF HYDROLOGIC DISTURBANCE OF UPLAND AREAS
- FOR THOSE DEVELOPMENTS THAT REQUIRE A DESIGNATED EROSION CONTROL INSPECTOR (DECI), INSPECTIONS AND DOCUMENTATION SHALL BE PERFORMED, AT A MINIMUM
 - UPON COMPLETION OF SEDIMENT AND RUNOFF CONTROL MEASURES (INCLUDING PERIMETER CONTROLS AND DIVERSIONS), PRIOR TO PROCEEDING WITH ANY OTHER EARTH DISTURBANCE OR GRADING
 - AFTER EVERY SEVEN (7) CALENDAR DAYS OR STORM EVENT WITH GREATER THAN 0.5 INCH OF RAINFALL OR LIQUID EQUIVALENT PRECIPITATION
- SOIL DISTURBANCE SHALL BE CONDUCTED IN SUCH A MANNER AS TO MINIMIZE EROSION. IF STRIPPING, CLEARING, GRADING, OR LANDSCAPING ARE TO BE DONE IN PHASES, THE PERMITTEE SHALL PLAN FOR APPROPRIATE SOIL EROSION AND SEDIMENT CONTROL MEASURES
- A STABILIZED MAT OF CRUSHED STONE MEETING IDOT GRADATION CA-01 AND/OR D. RR-01 UNDERLAIN WITH FILTER FABRIC AND IN ACCORDANCE WITH THE ILLINOIS URBAN MANUAL. OR OTHER APPROPRIATE MEASURE(S) AS APPROVED BY THE ENFORCEMENT OFFICER, SHALL BE INSTALLED AT ANY POINT WHERE TRAFFIC WILL BE ENTERING OR LEAVING A CONSTRUCTION SITE. SEDIMENT OR SOIL REACHING AN IMPROVED PUBLIC RIGHT OF WAY, STREET, ALLEY OR PARKING AREA SHALL BE REMOVED BY SCRAPING OR STREET CLEANING AS ACCUMULATIONS WARRANT AND TRANSPORTED TO A CONTROLLED SEDIMENT DISPOSAL AREA
- TEMPORARY DIVERSIONS SHALL BE CONSTRUCTED AS NECESSARY TO DIRECT ALL RUNOFF FROM HYDROLOGICALLY DISTURBED AREAS TO AN APPROPRIATE SEDIMENT TRAP OR BASIN.
- DISTURBED AREAS SHALL BE STABILIZED WITH TEMPORARY OR PERMANENT MEASURES WITHIN SEVEN (7) CALENDAR DAYS FOLLOWING THE END OF ACTIVE HYDROLOGIC DISTURBANCE OR REDISTURBANCE
- ALL STOCKPILES SHALL HAVE APPROPRIATE MEASURES TO PREVENT EROSION. STOCKPILES SHALL NOT BE PLACED IN FLOOD PRONE AREAS OR WETLANDS AND DESIGNATED BUFFERS
- SLOPES STEEPER THAN 3H:1V SHALL BE STABILIZED WITH APPROPRIATE MEASURES AS APPROVED BY THE ENFORCEMENT OFFICER.
- APPROPRIATE EROSION CONTROL BLANKET SHALL BE INSTALLED ON ALL INTERIOR DETENTION BASIN SIDE SLOPES BETWEEN THE NORMAL WATER LEVEL AND HIGH WATER I EVEL
- STORM SEWERS THAT ARE OR WILL BE FUNCTIONING DURING CONSTRUCTION SHALL BE PROTECTED BY AN APPROPRIATE SEDIMENT CONTROL MEASURE.
- IF DEWATERING SERVICES ARE USED, ADJOINING PROPERTIES AND DISCHARGE LOCATIONS SHALL BE PROTECTED FROM EROSION AND SEDIMENTATION. DISCHARGES SHALL BE ROUTED THROUGH AN APPROVED ANIONIC POLYMER DEWATERING SYSTEM OR A SIMILAR MEASURE AS APPROVED BY THE ENFORCEMENT OFFICER. DEWATERING SYSTEMS SHOULD BE INSPECTED DAILY DURING OPERATIONAL PERIODS. THE ENFORCEMENT OFFICER, OR APPROVED REPRESENTATIVE. MUST BE PRESENT AT THE COMMENCEMENT OF DEWATERING ACTIVITIES
- IF INSTALLED SOIL EROSION AND SEDIMENT CONTROL MEASURES DO NOT MINIMIZE SEDIMENT LEAVING THE DEVELOPMENT SITE, ADDITIONAL MEASURES SUCH AS ANIONIC POLYMERS OR FILTRATION SYSTEMS MAY BE REQUIRED BY THE ENFORCEMENT OFFICER
- ALL TEMPORARY AND PERMANENT EROSION CONTROL MEASURES MUST BE М MAINTAINED AND REPAIRED AS NEEDED. THE PROPERTY OWNER SHALL BE ULTIMATELY RESPONSIBLE FOR MAINTENANCE AND REPAIR
- ALL TEMPORARY SEDIMENT CONTROL MEASURES SHALL BE REMOVED WITHIN 30 DAYS AFTER FINAL SITE STABILIZATION IS ACHIEVED OR AFTER THE TEMPORARY MEASURES ARE NO LONGER NEEDED
- THE EROSION CONTROL MEASURES INDICATED ON THE PLANS ARE THE MINIMUM REQUIREMENTS. ADDITIONAL MEASURES MAY BE REQUIRED, AS DIRECTED BY THE ENGINEER, ENFORCEMENT OFFICER, OR OTHER GOVERNING AGENCY.



THIS CERTIFICATION STATEMENT IS A PART OF THE STORM WATER POLLUTION
PLAN FOR THE PROJECT DESCRIBED BELOW IN ACCORDANCE WITH NPDES F
NO. ILR10 ISSUED BY THE ILLINOIS ENVIRONMENTAL PROTECTION AGENCY.

PROJECT INFORMATION:

	PROJECT NO:	COUNTY:	

CONTRACT NU	JMBER: _
-------------	----------

IGNATURE:	DATE:
RINTED NAME:	TITLE:
AME OF FIRM:	
TREET ADDRESS:	
ITY, STATE, ZIP:	