08-01-14 LETTING ITEM 079 STATE OF ILLINOIS **INDEX OF SHEETS** DEPARTMENT OF TRANSPORTATION **COVER SHEET** 1. **DIVISION OF HIGHWAYS** GENERAL NOTES COMMITMENTS JOB SPECIFIC NOTES 2. **SUMMARY OF QUANTITIES PROPOSED** 4.-5. TYPICAL SECTIONS 6,-10. SCHEDULES OF QUANTITIES HIGHWAY PLANS 11. LINE DIAGRAM 12. SIDE ROADS DETAIL **DISTRICT STANDARDS** 13.–15. FAP 665 (IL 116) SECTION 137W-1; (138, 139)W-2 TYPE OF IMPROVEMENT: WIDENING **HENDERSON & WARREN COUNTIES HIGHWAY STANDARDS** 701311-03 C-94-106-14 701326-04 701901-03 780001-04 R4W R3W PROJECT BEGINS STA. 224 + 80.69 Penemah Larchland STA. EQUATION: PROJECT ENDS STA. 369 + 15.58 (BK) = STA, 731 + 36.59 **DESIGN DESIGNATION:** STA. 369 + 07.76 (AH) Media Smithshire 6 MINOR ARTERIAL NON-URBAN ADT: 1,050 (2013) COUNTY COUNTY MU = 10% (2013) T9N SU = 7.06% (2013) Roseville WARREN **COUNTY LINE** STA. 469 + 79.52 Raritan Swan Creek ENGINEERING SCALES. REDUCED SIZED PLANS WILL NOT CONFORM TO STANDARD SCALES. IN MAKING MEASUREMENTS ON REDUCED PLANS, THE ABOVE SCALES MAY BE USED. S.N. 094-0044 JOINT UTILITY LOCATION INFORMATION FOR EXCAVATION 1-800-892-0123

GROSS LENGTH = 50.634 FT. = 9.59 MILES

NET LENGTH = 45,130.72 FT. = 8.55 MILES

 \circ

 \circ

0

0

PROJECT ENGINEER: CHRISTOPHER MAUSHARD (309)671-3453

PROJECT MANAGER: MIKE MOHAMED (309)671-3462

CATALOG NO. 035145-00D


CONTRACT NO. 68C07

D-94-049-14



DESCRIPTION OF WORK

THIS PROJECT CONSISTS OF WIDENING ON IL 116 FROM EAST OF MEDIA TO 0.9 MILE WEST OF US 67 NEAR ROSEVILLE.



PRINTED BY THE AUTHORITY OF THE STATE OF ILLINOIS

COMMITMENTS

NO COMMITMENTS HAVE BEEN MADE ON THIS PROJECT

GENERAL NOTES

ENVIRONMENTAL REVIEWS

PRIOR TO THE USE OF ANY PROPOSED BORROW AREAS, USE AREAS (TEMPORARY ACCESS ROADS, DETOURS, RUN-AROUNDS, ETC.) AND/OR WASTE AREAS, THE CONTRACTOR SHALL FILE THE REQUIRED ENVIRONMENTAL RESOURCE REQUEST SURVEYS ACCORDING TO SECTION 107.22 OF THE STANDARD SPECIFICATIONS, THESE SURVEYS ARE REQUIRED IN ORDER FOR THE DEPARTMENT TO CONDUCT CULTURAL AND BIOLOGICAL RESOURCE SURVEYS FOR THE PROPOSED SITE.

PRIOR TO ANY WASTE MATERIALS BEING REMOVED FROM THE CONSTRUCTION SITE THE REQUIRED ENVIRONMENTAL RESOURCE SURVEYS WILL NEED TO BE OBTAINED AND FILED BY THE CONTRACTOR. EXCESS WASTE PRODUCTS REMOVED FROM THE CONSTRUCTION SITE SHALL BE DISPOSED OF AS REQUIRED IN SECTION 202.03 OF THE STANDARD SPECIFICATIONS.

ANY PROTRUDING METAL BARS SHALL BE REMOVED PRIOR TO THE DISPOSAL OF BROKEN CONCRETE AT APPROVED DISPOSAL SITES.

THE REQUIRED ENVIRONMENTAL RESOURCE DOCUMENTATION SHALL INCLUDE THE FOLLOWING:

- * BDE FORM 2289 (ENVIRONMENTAL SURVEY REQUEST)
- * A LOCATION MAP SHOWING THE SIZE LIMITS AND LOCATION OF THE USE AREA
- * SIGNED PROPERTY OWNER AGREEMENT FORM D4 PI0100
- * COLOR PHOTOGRAPHS DEPICTING THE USE AREA
- * BORROW AREA ENTRY AGREEMENT FORM D4 PI0101

PLEASE NOTE THAT A MINIMUM OF TWO WEEKS SHALL BE ALLOWED FOR THE DISTRICT TO OBTAIN THE REQUIRED ENVIRONMENTAL CLEARANCES.

HOT-MIX ASPHALT MIXTURE REQUIREMENTS

Mixture Use(s):	Bse Cse Widening		
AC/PG:	PG 64-22		
RAP% (Max): **	15%		
Design Air Voids:	4.0% @ N=50		
Mixture Composition:	IL 9.5 or IL12.5		
(Gradation Mixture)			
Friction Aggregate:	Mixture D (Dolomite only)		
Quality Management Program:	QCP		

** IF THE RAP OPTION IS SELECTED, THE ASPHALT CEMENT GRADE MAY NEED TO BE ADJUSTED; THIS WILL BE DETERMINED BY THE ENGINEER.

PROPERTY OWNER ACCESS REQUIREMENTS

ACCESS MUST BE MAINTAINED TO ALL EXISTING PROPERTIES DURING CONSTRUCTION PER ARTICLE 107.09 UNLESS ARRANGEMENTS ARE MADE IN WRITING BY THE CONTRACTOR WITH THE PROPERTY OWNERS WITH A COPY TO THE ENGINEER FOR SHORT —TERM CLOSURES.

AGGREGATE SURFACE COURSE, TYPE B

AGGREGATE SURFACE COURSE, TYPE B SHALL BE USED FOR ALL GRANULAR CONSTRUCTION OF SIDE ROADS, ENTRANCES, AND MAILBOX TURNOUTS, WHETHER OR NOT PORTIONS OF THE SURFACES THUS CONSTRUCTED ARE TO BE COVERED WITH A BITUMINOUS SURFACE, EXCEPT WHERE NOTED DIFFERENTLY ON THE PLANS.

ENGINEER'S FIELD OFFICE

ADD THE FOLLOWING SENTENCE TO THE END OF PARAGRAPH 670.02 (i) AND 670.04 (e): ALL OF THE TELEPHONE LINES PROVIDED SHALL HAVE UNPUBLISHED NUMBERS.

JOB SPECIFIC NOTES

HMA MAILBOX TURNOUTS

THREE HMA MAILBOX TURNOUTS EXIST AT THE FOLLOWING LOCATIONS:

LT. STA. 522 + 92.77 LT. STA. 637 + 01.13 LT. STA. 680 + 07.57

THE CONTRACTOR SHALL ELIMINATE THE DROP OFF AT THE EXISTING HMA MAILBOX TURNOUTS AND PROPOSED WIDENING AT NO ADDITIONAL COST. THIS WORK SHALL BE INCLUDED IN THE COST OF HMA BASE COURSE WIDENING, 9".

PAVEMENT REMOVAL (SPECIAL)

THE WORK SHALL BE PERFORMED IN ACCORDANCE WITH SECTION 440 OF THE STANDARD SPECIFICATIONS FOR ROAD AND BRIDGE CONSTRUCTION. THIS WORK SHALL CONSIST OF REMOVAL OF EXISTING HMA WIDENING (4 IN) AND EXISTING AGGREGATE SUB-BASE (5 IN). ALL WORK WILL BE PAID FOR AT THE CONTRACT UNIT PRICE PER SQ YD FOR PAVEMENT REMOVAL (SPECIAL). REFER TO SCHEDULE OF HMA WIDENING QUANTITIES FOR WIDENING OMISSION LOCATIONS.

į				
	FILE NAME :	USER NAME : aubreyge	DESIGNED ~	REVISED -
	68C87 - IL 116 Henderson and Warren,dgn		DRAWN -	REVISED -
į		PLOT SCALE - 180,0800 '/ in.	CHECKED -	REVISED -
	Default	PLOT DATE = 5/21/2014	DATE -	REVISED -

STATI	E 01	F ILLINOIS
DEPARTMENT	0F	TRANSPORTATION

GENERAL NOTES, COMMITMENTS,	F.A.P.	SECTION	COUNTY	TOTAL SHEET:	SHEET NO.	
JOB SPECIFIC NOTES		665	137 #-]; (138, 139) # -2	HENDERSON/ WARREN	15	2
				CONTRACT	NO.	68CO7
SHEET 1 OF 1 SHEETS STA.	O STA.		JLLINOIS FED. AL			

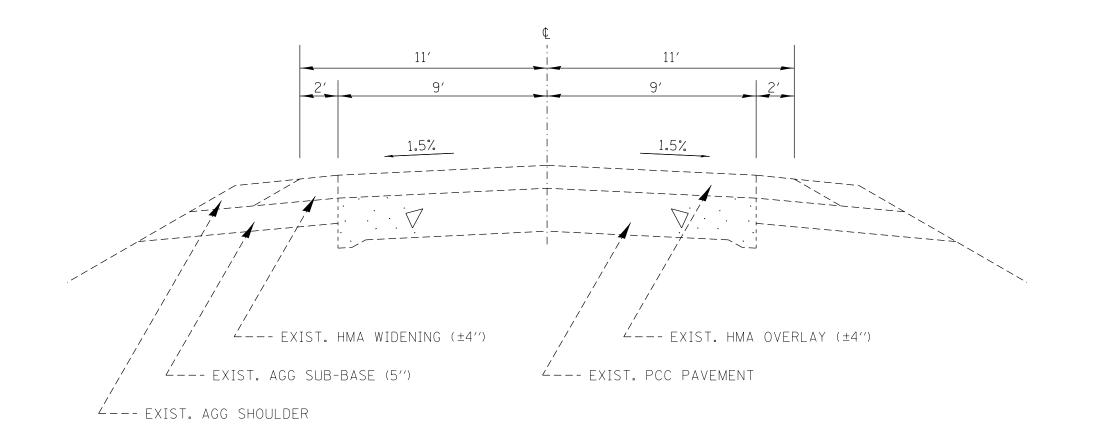
SUMMARY OF QUANTITIES									
CODE NO.	ITEM DESCRIPTION	ITEM DESCRIPTION UNIT		HENDERSON COUNTY ROADWAY 0005 100% STATE	WARREN COUNTY ROADWAY 0005 100% STATE				
35600712	HOT-MIX ASPHALT BASE COURSE WIDENING, 9"	SQYD	30,007	14,413	15,594				
40200800	AGGREGATE SURFACE COURSE, TYPE B	TON	33	11	22				
40600215	POLYMERIZED BITUMINOUS MATERIALS (PRIME COAT)	TON	7	3	4				
48102100	AGGREGATE WEDGE SHOULDER, TYPE B	TON	1,283	616	667				
67000400	ENGINEERS FIELD OFFICE, TYPE A	CAL MO	2	1	1				
67100100	MOBILIZATION .	LSUM	1	0,5	0.5				
70100500	TRAFFIC CONTROL AND PROTECTION, STANDARD 701326	LSUM	1	0.5	0.5				
70103815	TRAFFIC CONTROL SURVEILLANCE	CALDA	10	5	5				
78001110	PAINT PAVEMENT MARKING - LINE 4"	FOOT	101,562	49,248	52,314				
X0327301	RELOCATE EXISTING MAILBOX	EACH	6	3	3				
X4404400	PAVEMENT REMOVAL (SPECIAL)	SQ YD	30,007	14,413	15,594				

* SPECIALTY ITEM

FILE NAME :	USER HAME = aubroggs	DESIGNED -	REVISED -
68087 - IL 116 Henderson and Warren.dgn		DRAWN ~	REVISED -
	PLOT SCALE = 166,9968 '/ 10.	CHECKED -	REVISED -
Default	PLOT DATE + 5/21/2014	QATE -	REVISED -

STAT	E 01	F ILLINOIS
DEPARTMENT	0F	TRANSPORTATION

!		RTE.	SECTION	COUNTY	SHEETS	SHEET	
SUMMARY OF QUANTITIES				137W-1; (138, 139)W-2	HENDERSON/ WARREN	15	3
~~~~~~~~~~~~~~~~~~~~~~~~~~~~~~~~~~~~~~	<del></del>				CONTRACT	NO.	68C07
NOT TO SCALE SHEET 1 OF 1	SHEETS STA.	TO STA.	ILLINDIS FED. AID PROJECT				



# EXISTING TYPICAL SECTION

LT./RT/. STA. 224+95.30 TO LT./RT. STA. 358+64.63

LT. STA. 370+00.00 TO LT. STA. 452+86.98

RT. STA. 370+00.00 TO RT. STA. 455+39.74

LT. STA. 474+00.62 TO LT. STA. 494+13.26

RT. STA. 474+00.92 TO RT. STA. 566+00.71

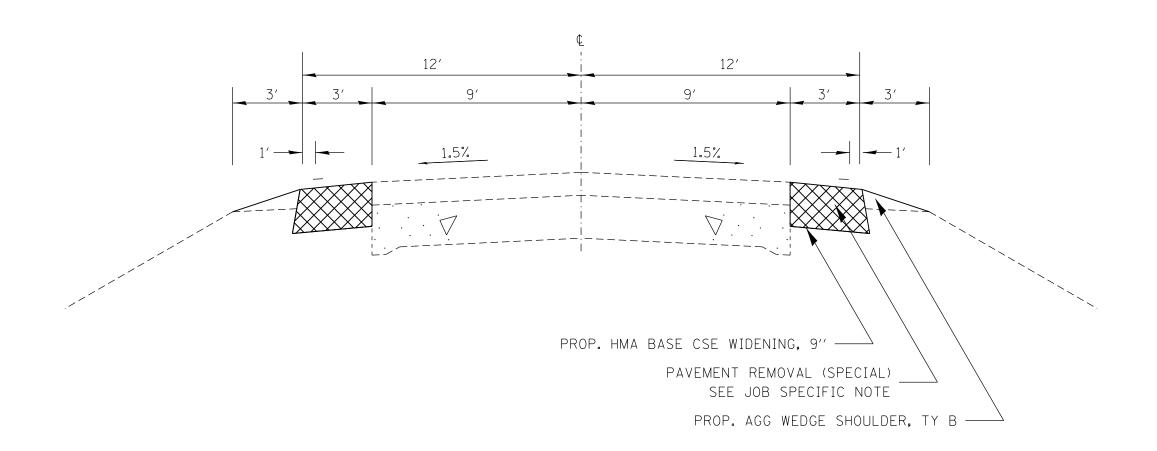
LT. STA. 570+96.43 TO LT. STA. 574+48.84

LT. STA. 586+58.85 TO LT. STA. 731+36.59

RT. STA. 586+50.09 TO RT. STA. 629+37.68

RT. STA. 631+75.77 TO RT. STA. 731+36.59

FILE NAME =	USER NAME = aubreygs	DESIGNED -	REVISED -			F.A.P. SECTION	COUNTY TOTAL SHEET SHEETS NO.
68007 - IL 116 Henderson and Warren.dgr		DRAWN -	REVISED -	STATE OF ILLINOIS	IL 116 EXISTING TYPICAL SECTION	665 137W-1: (138, 139)W-2	HENDERSON/ 15 4
	PLOT SCALE = 100.0000 '/ in.	CHECKED -	REVISED -	DEPARTMENT OF TRANSPORTATION			CONTRACT NO. 68CO7
Default	PLOT DATE = 5/21/2014	DATE -	REVISED -		NOT TO SCALE SHEET 1 OF 2 SHEETS STA. TO STA.	ILLINOIS FED. A	AID PROJECT



# PROPOSED TYPICAL SECTION

LT./RT/. STA. 224+95.30 TO LT./RT. STA. 358+64.63

LT. STA. 370+00.00 TO LT. STA. 452+86.98

RT. STA. 370+00.00 TO RT. STA. 455+39.74

LT. STA. 474+00.62 TO LT. STA. 494+13.26

RT. STA. 474+00.92 TO RT. STA. 566+00.71

LT. STA. 570+96.43 TO LT. STA. 574+48.84

LT. STA. 586+58.85 TO LT. STA. 731+36.59

RT. STA. 586+50.09 TO RT. STA. 629+37.68

RT. STA. 631+75.77 TO RT. STA. 731+36.59

FILE NAME =	USER NAME = aubreygs	DESIGNED -	REVISED -			F.A.P. SECTION	COUNTY TOTAL SHEET SHEETS NO.
68007 - IL 116 Henderson and Warren.dg		DRAWN -	REVISED -	STATE OF ILLINOIS	IL 116 PROPOSED TYPICAL SECTION	665 137W-1: (138, 139)W-2	HENDERSON/ 15 5
	PLOT SCALE = 100.0000 '/ in.	CHECKED -	REVISED -	DEPARTMENT OF TRANSPORTATION			CONTRACT NO. 68CO7
Default	PLOT DATE = 5/21/2014	DATE -	REVISED -		NOT TO SCALE SHEET 2 OF 2 SHEETS STA. TO STA.	ILLINOIS FED. A	AID PROJECT

				OMISSION NOTES	LENGTH	AREA	AGGREGATE WEDGE SHOULDER, TY B	HMA BASE CSE WIDENING, 9"	PAVEMENT REMOVAL (SPECIAL)	POLYMERIZED BIT. MAT. (PRIME COAT)
					FEET	SQ YD	TON	SQ YD	SQ YD	TON
HE	NDERSON C	OUNTY	•							
LT. STA. 2	224+95.30	ТО	230+18.15		522.85	174.28	7.45	174.28	174.28	0.04
LT. STA. 2	230+18.15	TO	230+22.15	4'X6' BOX						
LT. STA. 2	230+22.15	TO	243+78.87		1,356.72	452.24	19.33	452.24	452.24	0.10
LT. STA. 2	243+78.87	TO	243+80.87	2'X2' BOX						
LT. STA. 2	243+80.87	TO	286+04.40		4,223.53	1,407.84	60.19	1,407.84	1,407.84	0.31
LT. STA. 2	286+04.40	TO	286+66.24	850 N						
LT. STA. 2	286+66.24	TO	308+40.16		2,173.92	724.64	30.98	724.64	724.64	0.16
LT. STA. 3	308+40.16	ТО	308+43.16	3'X3' BOX						
LT. STA. 3	308+43.16	TO	319+80.36		1,137.20	379.07	16.21	379.07	379.07	0.08
LT. STA. 3	319+80.36	TO	319+82.36	24" PIPE						
LT. STA. 3	319+82.36	TO	334+98.44		1,516.08	505.36	21.60	505.36	505.36	0.11
LT. STA. 3	34+98.44	TO	334+99.94	18" PIPE						
LT. STA. 3	34+99.94	TO	339+11.51		411.57	137.19	5.86	137.19	137.19	0.03
LT. STA. 3	39+11.51	TO	339+63.36	750 N						
LT. STA. 3	339+63.36	TO	358+64.63		1,901.27	633.76	27.09	633.76	633.76	0.14
	358+64.63	TO	370+00.00	WYE						
	370+00.00	ТО	390+12.11		2,012.11	670.70	28.67	670.70	670.70	0.15
LT. STA. 3	390+12.11	ТО	390+14.11	2'X2' BOX						
LT. STA. 3	390+14.11	ТО	416+00.15		2,586.04	862.01	36.85	862.01	862.01	0.19
LT. STA. 4	16+00.15	TO	416+53.00	2000 E						
LT. STA. 4	16+53.00	TO	452+86.98		3,633.98	1,211.33	51.78	1,211.33	1,211.33	0.27
LT. STA. 4	152+86.98	ТО	469+79.52	GUTTER						
	SUB-TOTA	AL:					306.02	7,158.42	7,158.42	1.57

FILE NAME =	USER NAME = aubreygs	DESIGNED -	REVISED -
68007 - IL 116 Henderson and Warren.dgn		DRAWN -	REVISED -
	PLOT SCALE = 100.0000 '/ in.	CHECKED -	REVISED -
Default	PLOT DATE = 5/21/2014	DATE -	REVISED -

SCHEDULES OF QUANTITIES							SECTION	COUNTY	TOTAL SHEET:	SHEET NO.
	S	CHEDULE	S OF QU	JANTITIES	S	665	137W-1; (138, 139)W-2	HENDERSON/ WARREN	15	6
								CONTRACT	NO.	68C07
NOT TO SCALE	SHEET 1	OF 5	SHEETS	STA.	TO STA.		ILLINOIS FED. AI	D PROJECT		

#### SCHEDULE OF HMA WIDENING QUANTITIES (CONTINUED) AGGREGATE HMA BASE CSE **PAVEMENT POLYMERIZED** WEDGE OMISSION LENGTH **AREA** WIDENING, **REMOVAL** BIT. MAT. SHOULDER, (SPECIAL) NOTES 9" (PRIME COAT) TY B FEET SQ YD TON SQ YD **SQ YD** TON **HENDERSON COUNTY (CONTINUED)** RT. STA. 224+80.69 TO 537.46 179.15 7.66 179.15 179.15 0.04 230+18.15 STA. 230+18.15 TO 230+22.15 4'X6' BOX RT. STA. 230+22.15 TO 243+78.87 1,356.72 452.24 19.33 452.24 452.24 0.10 STA. 243+78.87 TO 243+80.87 2'X2' BOX STA. 243+80.87 TO 286+02.23 4,221.36 1,407.12 60.15 1,407.12 1,407.12 0.31 RT. STA. 286+02.23 TO 286+39.16 850 N RT. STA. 286+39.16 TO 308+40.16 2,201.00 733.67 733.67 733.67 31.36 0.16 RT. STA. 308+40.16 TO 308+43.16 3'X3' BOX RT. STA. 308+43.16 TO 319+80.36 1,137.20 379.07 16.21 379.07 379.07 0.08 RT. STA. 319+80.36 TO 319+82.36 24" PIPE STA. 319+82.36 TO 334+98.44 1,516.08 505.36 21.60 505.36 505.36 0.11 STA. 334+98.44 TO 334+99.94 18" PIPE RT. STA. 334+99.94 TO 339+06.83 406.89 135.63 5.80 135.63 135.63 0.03 RT. STA. 339+06.83 TO 339+61.91 750 N STA. 339+61.91 1,902.72 634.24 27.11 634.24 634.24 TO 358+64.63 0.14 RT. STA. 358+64.63 TO 370+00.00 WYE STA. 370+00.00 TO 390+12.11 2,012.11 670.70 28.67 670.70 670.70 0.15 STA. 390+12.11 TO 390+14.11 2'X2' BOX STA. 390+14.11 2,587.40 862.47 862.47 TO 416+01.51 36.87 862.47 0.19 RT. STA. 416+01.51 TO 416+54.89 2000 E STA. 416+54.89 TO 455+39.74 3,884.85 1,294.95 55.36 1,294.95 1,294.95 0.28 RT. STA. 455+39.74 TO 469+79.52 **GUTTER SUB-TOTAL:** 310.13 7,254.60 7,254.60 1.60 **HENDERSON COUNTY TOTAL:** 14,413 14,413 3

FILE NAME =	USER NAME = aubreygs	DESIGNED -	REVISED -
68C07 - IL 116 Henderson and Warren.dgn		DRAWN -	REVISED -
	PLOT SCALE = 100.0000 '/ in.	CHECKED -	REVISED -
Default	PLOT DATE = 5/21/2014	DATE -	REVISED -

I							F.A.P. RTE.	SECTION	COUNTY	TOTAL SHEETS	SHEET NO.
l		SC	HEDULE	S OF QU	JANTITIES		665	137W-1; (138, 139)W-2	HENDERSON/ WARREN	15	7
ļ									CONTRACT	NO.	68C07
ı	NOT TO SCALE	SHEET 2	OF 5	SHEETS	STA.	TO STA.		ILLINOIS FED. AI	D PROJECT		

					OMISSION NOTES	LENGTH	AREA	AGGREGATE WEDGE SHOULDER, TY B	HMA BASE CSE WIDENING, 9"	PAVEMENT REMOVAL (SPECIAL)	POLYMERIZED BIT. MAT. (PRIME COAT)
						FEET	SQ YD	TON	SQ YD	SQ YD	TON
		WARREN CO	UNTY								
LT.	STA.	469+79.52	то	474+00.92	GUTTER						
LT.	STA.	474+00.92	TO	494+13.26		2,012.34	670.78	28.68	670.78	670.78	0.15
LT.	STA.	494+13.26	TO	495+31.01	GUTTER						
LT.	STA.	495+31.01	TO	496+00.57		69.56	23.19	0.99	23.19	23.19	0.01
LT.	STA.	496+00.57	TO	496+73.31	5TH ST.						
LT.	STA.	496+73.31	ТО	549+00.02		5,226.71	1,742.24	74.48	1,742.24	1,742.24	0.38
LT.	STA.	549+00.02	TO	549+52.26	15TH ST.						
LT.	STA.	549+52.26	TO	566+39.03		1,686.77	562.26	24.04	562.26	562.26	0.12
LT.	STA.	566+39.03	TO	570+96.43	GUTTER						
LT.	STA.	570+96.43	TO	574+48.84		352.41	117.47	5.02	117.47	117.47	0.03
LT.	STA.	574+48.84	TO	586+58.85	STRUCTURE						
LT.	STA.	586+58.85	TO	604+57.23		1,798.38	599.46	25.63	599.46	599.46	0.13
LT.	STA.	604+57.23	TO	605+13.25	26TH ST.						
LT.	STA.	605+13.25	TO	628+81.93		2,368.68	789.56	33.75	789.56	789.56	0.17
LT.	STA.	628+81.93	то	629+36.80	30TH ST.		· · ·				
LT.	STA.	629+36.80	TO	682+26.10		5,289.30	1,763.10	75.37	1,763.10	1,763.10	0.39
LT.	STA.	682+26.10	ТО	682+85.59	40TH ST.						
LT.	STA.	682+85.59	то	731+36.59		4,851.00	1,617.00	69.13	1,617.00	1,617.00	0.36
		SUB-TOT	ΔΙ:					337.09	7,885.05	7,885.05	1.73

FILE NAME =	USER NAME = aubreygs	DESIGNED -	REVISED -
68007 - IL 116 Henderson and Warren.dgn		DRAWN -	REVISED -
	PLOT SCALE = 100.0000 '/ in.	CHECKED -	REVISED -
Default	PLOT DATE = 5/21/2014	DATE -	REVISED -

						F.A.P. RTE.	SECTION	COUNTY	TOTAL SHEETS	SHEET S NO.
	SC	HEDULE	S OF QU	JANTITIES	5	665	137W-1; (138, 139)W-2	HENDERSON/ WARREN	15	8
								CONTRACT	NO.	68C07
NOT TO SCALE	SHEET 3	OF 5	SHEETS	STA.	TO STA.		ILLINOIS FED. AI	D PROJECT		

					OMISSION NOTES	LENGTH	AREA	AGGREGATE WEDGE SHOULDER, TY B	HMA BASE CSE WIDENING, 9"	PAVEMENT REMOVAL (SPECIAL)	POLYMERIZED BIT. MAT. (PRIME COAT)
						FEET	SQ YD	TON	SQ YD	SQ YD	TON
	WARF	REN COUNTY (	CONTIN	NUED)							
RT.	STA.	469+79.52	ТО	474+00.92	GUTTER						
RT.	STA.	474+00.92	то	496+02.19		2,201.27	733.76	31.37	733.76	733.76	0.16
RT.	STA.	496+02.19	то	496+61.05	5TH ST.						
RT.	STA.	496+61.05	TO	522+63.53		2,602.48	867.49	37.09	867.49	867.49	0.19
RT.	STA.	522+63.53	то	522+97.19	10TH ST.						
RT.	STA.	522+97.19	TO	548+75.83		2,578.64	859.55	36.75	859.55	859.55	0.19
RT.	STA.	548+75.83	ТО	549+45.21	15TH ST.						
RT.	STA.	549+45.21	TO	566+00.71		1,655.50	551.83	23.59	551.83	551.83	0.12
RT.	STA.	566+00.71	TO	574+52.73	GUTTER						
RT.	STA.	574+52.73	TO	580+72.55	STRUCTURE						
RT.	STA.	580+72.55	TO	586+50.09	GUTTER						
RT.	STA.	586+50.09	TO	588+89.01		238.92	79.64	3.40	79.64	79.64	0.02
RT.	STA.	588+89.01	TO	589+36.83	22ND ST.						
RT.	STA.	589+36.83	TO	628+82.19		3,945.36	1,315.12	56.22	1,315.12	1,315.12	0.29
RT.	STA.	628+82.19	TO	629+37.68	30TH ST.						
RT.	STA.	629+37.68	то	631+75.77	GUTTER						
RT.	STA.	631+75.77	TO	682+24.16		5,048.39	1,682.80	71.94	1,682.80	1,682.80	0.37
RT.	STA.	682+24.16	то	682+79.44	40TH ST.						
RT.	STA.	682+79.44	TO	731+36.59		4,857.15	1,619.05	69.21	1,619.05	1,619.05	0.36
		SUB-TOT	AL:					329.57	7,709.24	7,709.24	1.70
	W.	ARREN COUN	тү тот	AL:				667	15,594	15,594	4
TOTAL:								1,283	30,007	30,007	7

FILE NAME =	USER NAME = aubreygs	DESIGNED -	REVISED -
68C07 - IL 116 Henderson and Warren.dgn		DRAWN -	REVISED -
	PLOT SCALE = 100.0000 '/ in.	CHECKED -	REVISED -
Default	PLOT DATE = 5/21/2014	DATE -	REVISED -

						F.A.P. RTE.	SECTION	COUNTY	TOTAL SHEETS	
	SC	CHEDUL	ES OF Q	JANTITIES	5	665	137W-1; (138, 139)W-2	HENDERSON/ WARREN	15	9
								CONTRACT	NO. 6	58C07
NOT TO SCALE	SHEET 4	OF 5	SHEETS	STA.	TO STA.		ILLINOIS FED. A	D PROJECT		

MOBILIZATION							
LOCATION	L. SUM						
HENDERSON COUNTY	0.5						
WARREN COUNTY	0.5						
TOTAL	1						

ENGINEERS FIELD OFFICE, TYPE A							
LOCATION	CAL MO.						
HENDERSON COUNTY	1						
WARREN COUNTY	1						
TOTAL	2						

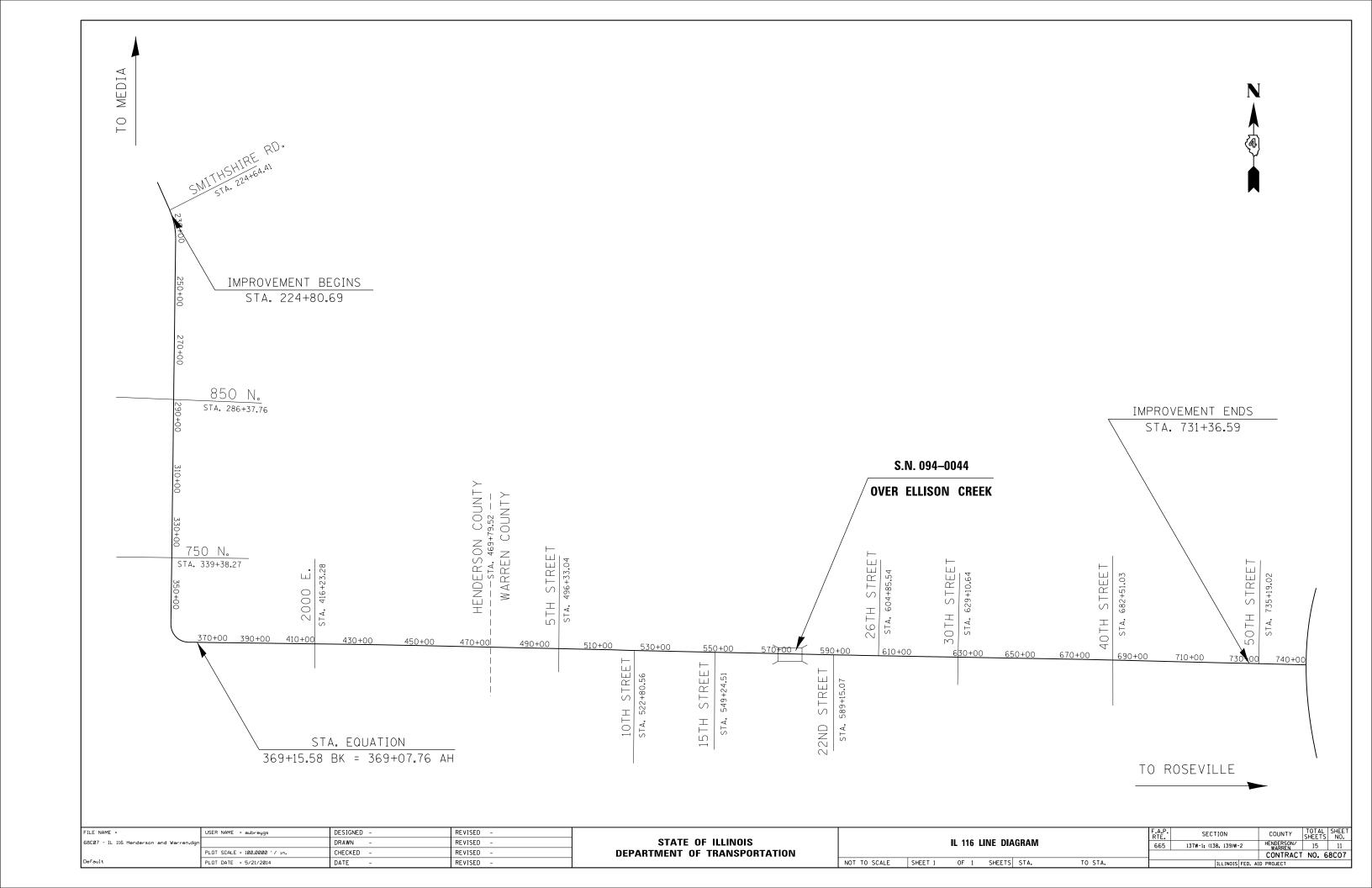
TRAFFIC CONTROL SURVEILLANCE							
LOCATION	CAL DA						
HENDERSON COUNTY	5						
WARREN COUNTY	5						
TOTAL	10						

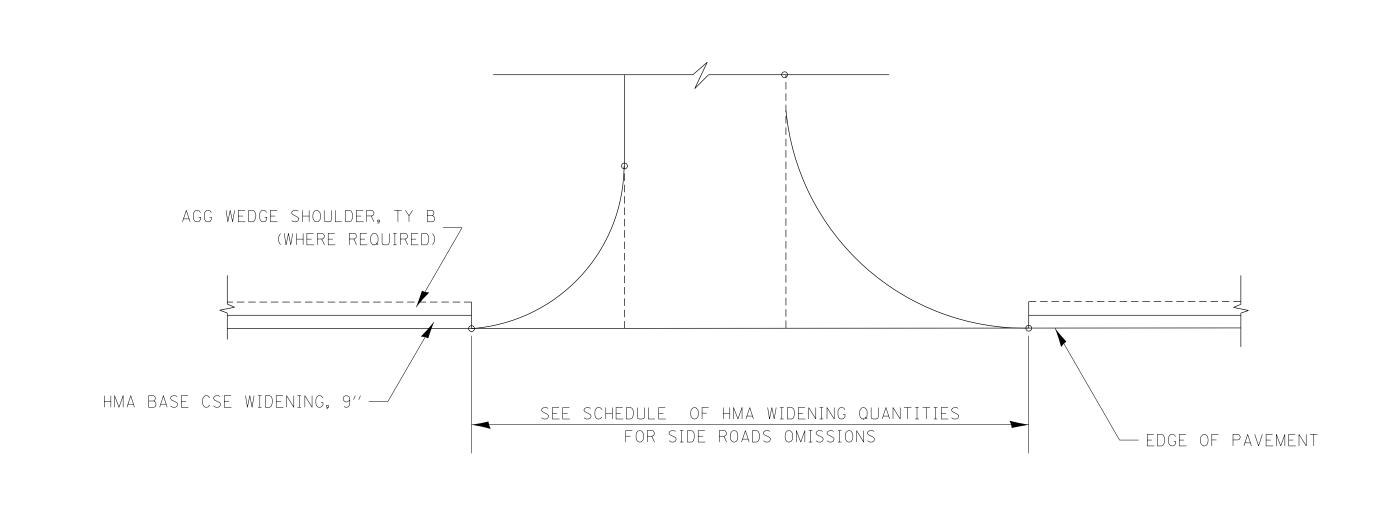
TRAFFIC CONTROL AND PROTECTION								
LOCATION	STD.701326							
LOCATION	LSUM							
HENDERSON COUNTY	0.5							
WARREN COUNTY	0.5							
TOTAL	1							

	F	PAINT PAVEME	NT MARKING - LIN	E 4"	
				EDGE LIN	E - WHITE
		LOCATION		SB/EB	NB/WB
				F	Т
	Н	IENDERSON COUNT	ΓΥ		
STA.	223+63.16	TO STA.	369+15.58 BK	14,552	14,552
STA.	369+07.76	AH TO STA.	469+79.52	10,072	10,072
		HENDERSON	COUNTY SUB-TOTAL	49,	248
		WARREN COUNTY	,		
STA.	469+79.52	TO STA.	731+36.59	26,157	26,157
		WARREN	COUNTY SUB-TOTAL	52,	314
			TOTAL	101,	562

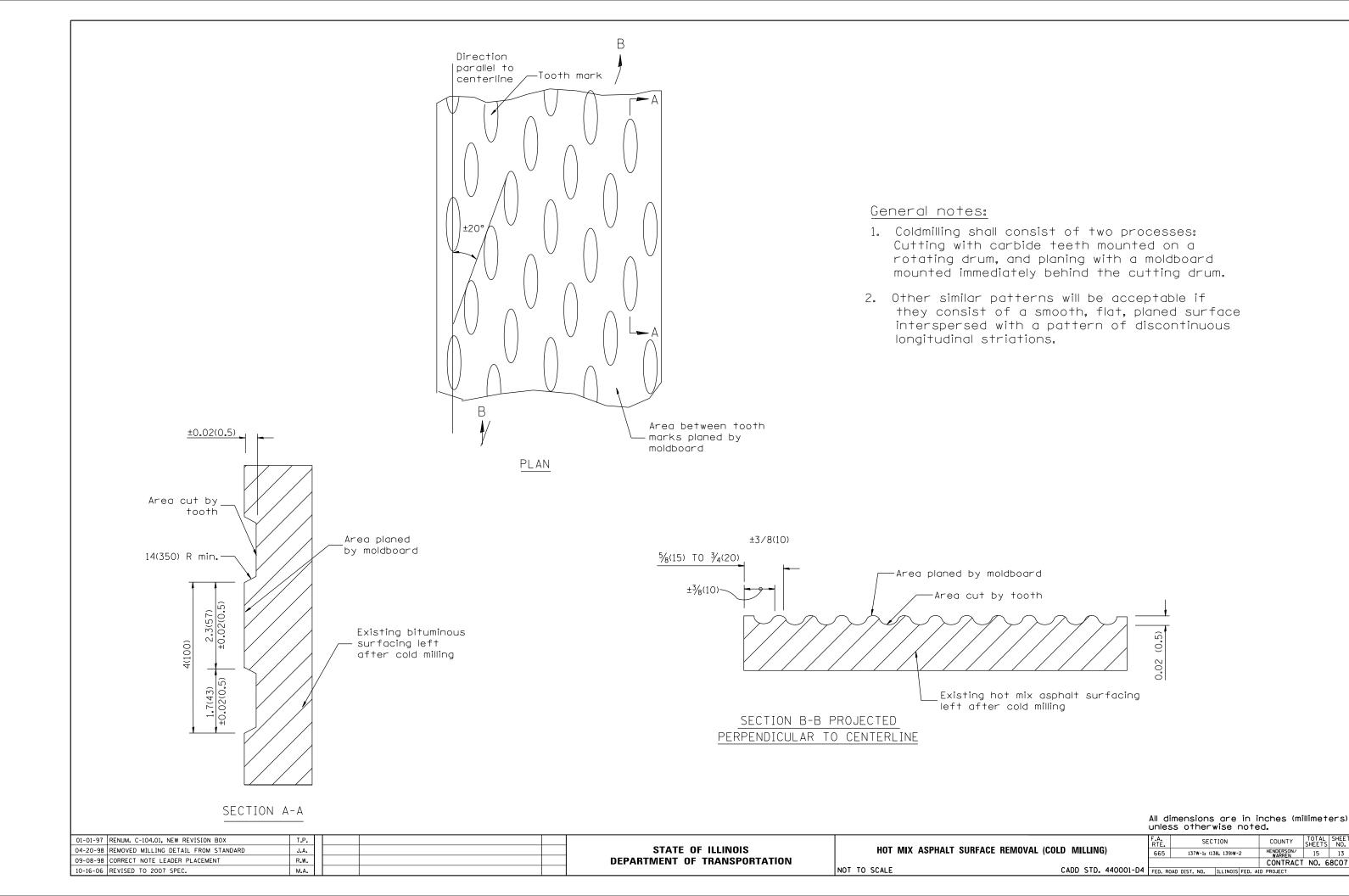
	SCHEDULE OF MAILBOXES AND MAILBOX TURNOUTS								
		LOCATION	NOTES	AGG SURFACE CSE, TY B	RELOCATE EXIST. MAILBOX EACH				
	HEND	DERSON COUNTY							
LT.	STA.	454+00.00		3.19	1				
LT.	STA.	455+28.67		3.71	1				
RT.	STA.	458+92.39		4.52	1				
1	HENDERS	SON COUNTY TOTAL:		11	3				
	WA	ARREN COUNTY							
LT.	STA.	494+00.00		10.11	1				
LT.	STA.	538+89.75		4.32	1				
LT.	STA.	545+32.18		7.22	1				
	WARRE	N COUNTY TOTAL:		22	3				
		TOTAL:		33	6				

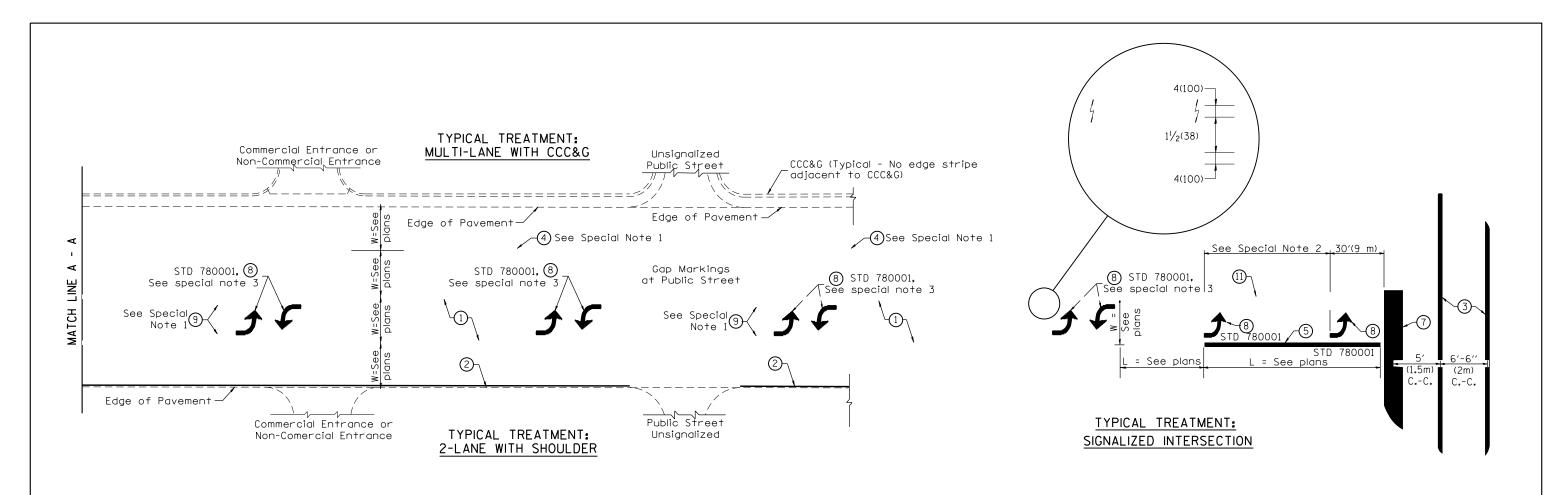
FILE NAME =	USER NAME = aubreygs	DESIGNED -	REVISED -					F.A.P.	SECTION	COUNTY	TOTAL SHEET
68007 - IL 116 Henderson and Warren.	lgn	DRAWN -	REVISED -	STATE OF ILLINOIS	SCHEDUL	ES OF QUANTITIES		665	137W-1; (138, 139)W-2	HENDERSON/	15 10
	PLOT SCALE = 100.0000 '/ in.	CHECKED -	REVISED -	DEPARTMENT OF TRANSPORTATION						CONTRACT	T NO. 68CO7
Default	PLOT DATE = 5/21/2014	DATE -	REVISED -		NOT TO SCALE SHEET 5 OF 5	SHEETS STA.	TO STA.		ILLINOIS FED. AI		





FILE NAME =	USER NAME = aubreygs	DESIGNED -	REVISED -			F.A.P. SECTION	COUNTY TOTAL SHEET
68C07 - IL 116 Henderson and Warren.dgr		DRAWN -	REVISED -	STATE OF ILLINOIS	SIDE ROADS DETAIL	665 137W-1; (138, 139)W-2	HENDERSON/ 15 12
	PLOT SCALE = 100.0000 ' / in.	CHECKED -	REVISED -	DEPARTMENT OF TRANSPORTATION			CONTRACT NO. 68CO7
Default	PLOT DATE = 5/21/2014	DATE -	REVISED -		NOT TO SCALE SHEET 1 OF 1 SHEETS STA. TO STA.	ILLINOIS FED. AID	





# FLUSH PAVED MEDIAN: TWO-WAY LEFT TURN LANE WITH ONE-WAY LEFT TURN LANE AT SIGNALIZED INTERSECTION

#### TYPICAL PAVEMENT MARKING LEGEND

(Note: This is a District Standard Legend. Some elements may not apply to specific project.)

- (1) 4(100) Solid (Yellow)
- (2) 4(100) Solid (White)
- 3 2-6(150) Crosswalk @ 6'-6" (2m)min C.-C. (White) 2-8(200) Crosswalk @ 6'-6" (2m)min C.-C. (White) (When traffic signals are present.)
- 4) 6(150) Skip-Dash (White) 10' (3.05m
- 10' 30' 10' (See Special Note 1)
- (5) 8(200) Solid (White)
- (6) 12(300) Diagonal (White) (Item (6) is shown on Std. 780001)
- (7) 24(600) Stop Bar (White)
- (See Std. 780001 and Special Notes 2 & 3)
- 9 4(100) Skip-Dash (Yellow) 10' (3.05m) (See Special Note 1)
- 10 12(300) Diagonal (Yellow) (See Table A)
  45°

  11 4(100) Double Solid (Yellow)
  11(280) C.-C.

  See Table A

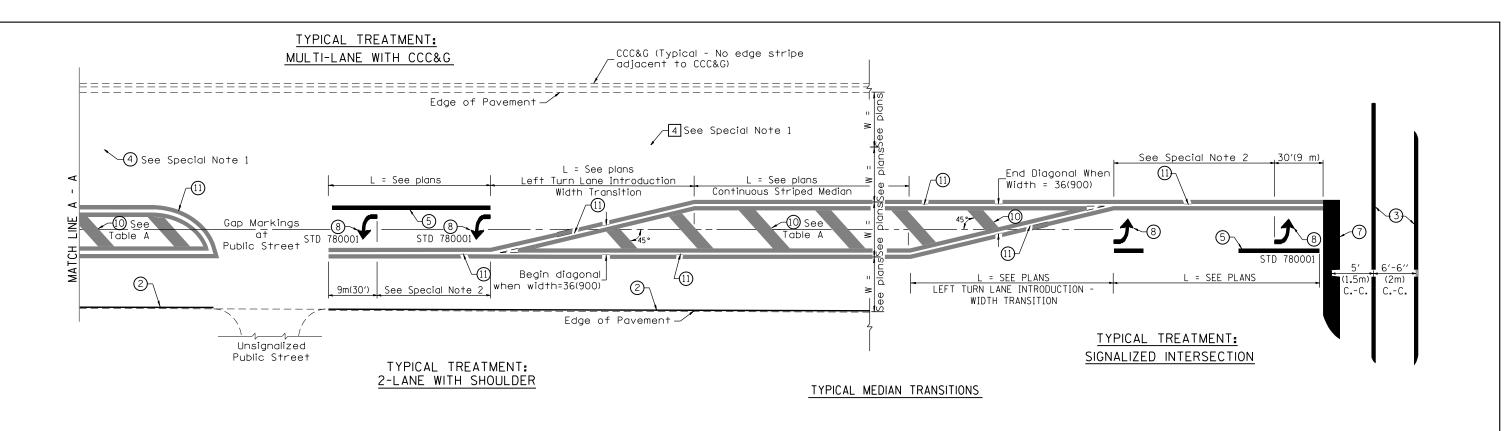
## SPECIAL NOTES

- 1. Skip-Dash markings will be centered between both ends of city blocks and shall be placed in alignment transversly across the pavement.
- 2. The following shall apply to arrows located in one-way left turn lanes:
  - A. A minimum of two (2) arrows is required.
  - 3. The maximum spacing between arrows is 80′ (24 m).
  - C. Arrows shall be evenly spaced if three (3) or more are required.
- 3. The following shall apply to arrow pairs located in two-way left turn lanes:
  - A. A minimum of two (2) arrow pairs is required.
     B. The maximum spacing between arrow pairs is 200′ (61 m).
  - C. Arrow pairs shall be evenly spaced if three (3) or more are required.
- D. The spacing between Bi Directional Left Turn Arrows is 33' (10 m).

#### GENERAL NOTES

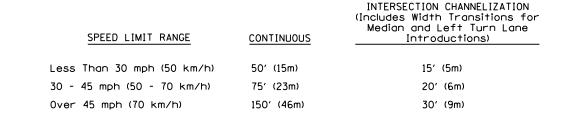
- Refer to State Standard 780001 for additional Pavement Markings including letters & arrows.
- See Plans for Pavement Markings adjacent to curbed islands and medians, and through lane reductions.

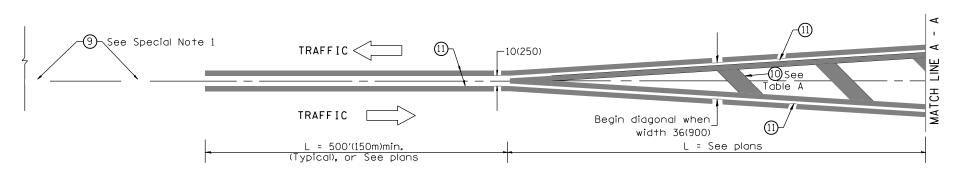
01 01 3	7 RENUM. F-8.03, NEW REVISION BOX	T.P.	10-16-06 REVISED TO 2007 SPEC.				F.A. RTE.	SECTION	COUNTY	TOTAL	SHEET NO.
02-07-9	7 ADD BI DIRECTIONAL DIMENSION	J.A.		STATE OF ILLINOIS		TYPICAL PAVEMENT MARKINGS	665 137	W-1; (138, 139)W-2	HENDERSON/ WARREN	15	14
10-97	CORRECT BI DIRECTIONAL DIMENSION	J.A.		DEPARTMENT OF TRANSPORTATION		SHT. 1 OF 2			CONTRACT	T NO. F	8C07
08-02	ADD CROSSWALK DMNS. WITH T.S.	M.A.			NOT TO SCALE	CADD STD. 780001-D4	FED. ROAD DIST.	NO. ILLINOIS FED.	ID PROJECT		



FLUSH PAVED MEDIAN: RESTRICTED LEFT TURN LANE

# TABLE A RECOMMENDED SPACING BETWEEN DIAGONAL LINES





MEDIAN INTRODUCTION - WIDTH TRANSITIONS

All dimensions are in inches (millimeters) unless otherwise noted.

	STATE OF ILLINOIS DEPARTMENT OF TRANSPORTATION	TYPICAL PAVEMENT MARKINGS	F.A. SECTION 665 137W-1; (138, 139)W-2	COUNTY TOTAL SHEET NO.  HENDERSON/ 15 15
		SHT. 2 OF CADD STD. 780001-1	2   D4   FED. ROAD DIST. NO.   ILLINOIS FED. A	CONTRACT NO. 68CO7