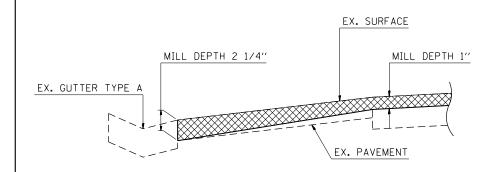
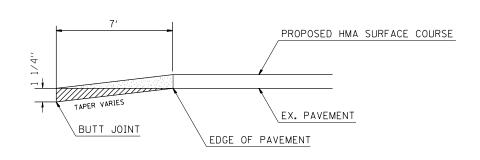


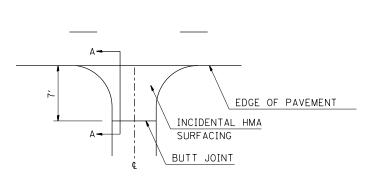
MILLING DETAIL ADJACENT TO CURB & GUTTER



MILLING DETAIL
ADJACENT TO GUTTER TYPE A

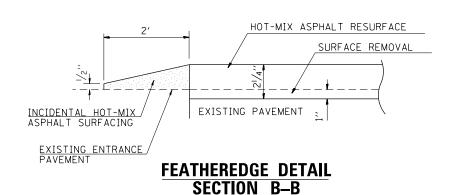


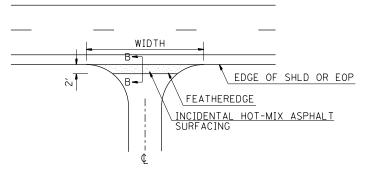
TRANSITION DETAIL SECTION A-A



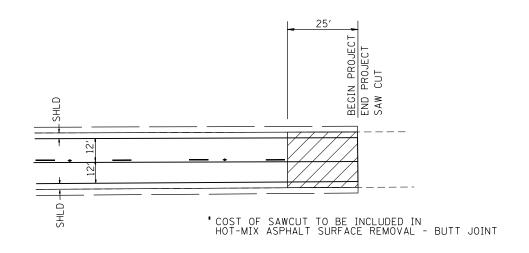
SIDEROAD DETAIL

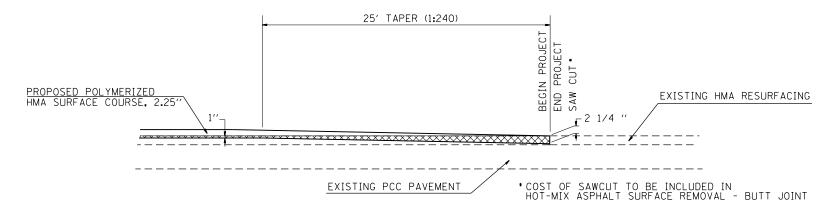
NOTE: WHERE THE HMA TRANSITION IS MATCHING INTO AN EXISTING HMA SIDEROAD SURFACE, A MILLED BUTT JOINT SHALL BE CONSTRUCTED WITHIN THE LIMITS OF THE TOTAL TRANSITION LENGTH ON THE LOCAL ROUTE.





HMA, AGG., AND FIELD ENTRANCE DETAIL





JOINT DETAIL PLAN VIEW

JOINT DETAIL ELEVATION VIEW

FILE NAME =	USER NAME = mjreker	DESIGNED -	REVISED -			SECTION	COUNTY TOTAL SHEET
G:\SL14\0005\Road\dgn\D76G80-SHT-DET.dc	n	DRAWN -	REVISED -	STATE OF ILLINOIS	RESURFACING DETAILS	121-1RS-1	ST. CLAIR 32 21
	PLOT SCALE = 100.00000 ' / in.	CHECKED -	REVISED -	DEPARTMENT OF TRANSPORTATION		F.A.P. RTE 592/F.A.U. RTE 9190	
Default	PLOT DATE = 6/5/2014	DATE -	REVISED -	SCALE: SHEFT OF SHEFTS STA TO STA		FED BOAD DIST NO 9 THE INDISCREED	