09-18-2020 LETTING ITEM 019 **INDEX OF SHEETS**

- COVER SHEET
- GENERAL NOTES
- SUMMARY OF QUANTITIES TYPICAL ROADWAY SECTION
- CULVERT DETAILS TEMPORARY INFORMATION SIGNING

STANDARDS

PAVEMENT EDGE

000001-07 001001-02

442201-03

542306-03

701001-02

701006-05

701201-05

701206-05

701301-04

701901-08

001006

STANDARD SYMBOLS, ABBREVIATIONS AND PATTERNS

LANE CLOSURE, 2L, 2W, SHORT TIME OPERATIONS

PRECAST REINFORCED CONCRETE ELLIPTICAL FLARED END SECTION

OFF-ROAD OPERATIONS 2L, 2W, 15' (4.5 m) TO 24" (600 mm) FROM

OFF-ROAD OPERATIONS 2L, 2W, MORE THAN 15" (4.5 m) AWAY

LANE CLOSURE, 2L, 2W, DAY ONLY, FOR SPEEDS ≥ 45 MPH

LANE CLOSURE, 2L, 2W, NIGHT ONLY, FOR SPEEDS \geq 45 MPH

AREAS OF REINFORCEMENT BARS

CLASS C AND D PATCHES

TRAFFIC CONTROL DEVICES

DECIMAL OF AN INCH AND OF A FOOT

STATE OF ILLINOIS **DEPARTMENT OF TRANSPORTATION**

BUREAU CONTRACT NO. 66L09

D-93-058-20



FUNCTIONAL CLASSIFICATION RURAL

MAJOR COLLECTOR

F.A.S. ROUTE 1249 (US 34) 2019 ADT = 1150

l	P.V. 92.2%	S.U. 1.7%	M.U.	6.1%
		STATE OF ILL MENT OF TRA	NSPORTA	
SUBMITTED	July 7	24h 202	o D AL	am d
	August 14, 2		EA	REGIONAL ENGINEER
4	August 14, 2	GINEER OF DESI	GN AND I	ENUIRONMENT 13

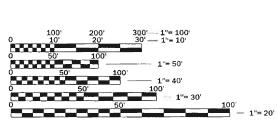
PRINTED BY THE AUTHORITY OF THE STATE OF ILLINOIS

PROPOSED HIGHWAY PLANS

F.A.S. ROUTE 1249 (US ROUTE 34) SECTION (23)CR **CULVERT REPAIRS BUREAU**

PROJECT LOCATION

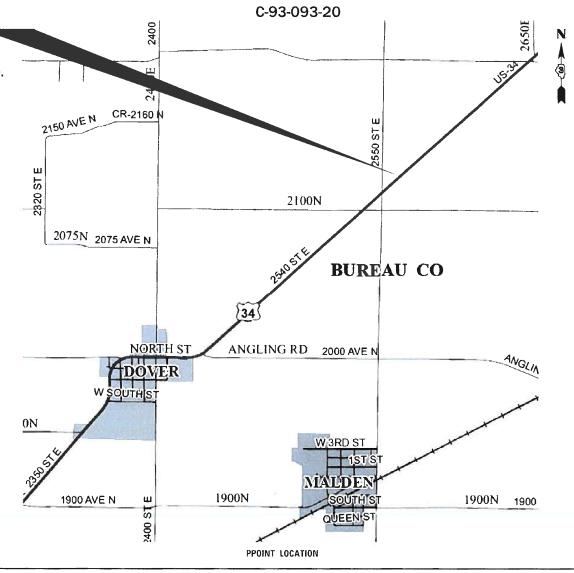
STRUCTURE NO. 006-2569 5' X 2' CAST-IN-PLACE CONCRETE BOX CULVERT APPROXIMATELY 0.79 MILES EAST OF 2550E RD.



FULL SIZE PLANS HAVE BEEN PREPARED USING STANDARD ENGINEERING SCALES. REDUCED SIZED PLANS WILL NOT CONFORM TO STANDARD SCALES. IN MAKING MEASUREMENTS ON REDUCED PLANS, THE ABOVE SCALES MAY BE USED.

JOINT UTILITY LOCATION INFORMATION FOR EXCAVATION 1-800-892-0123 OR 811

PROJECT ENGINEER JOE KANNEL P.E. UNIT CHIEF RON WOODSHANK DISTRICT 3 NO. (815) 434-6131 CONTRACT NO. 66L09



GENERAL NOTES

PLAN DIMENSIONS AND DETAILS RELATIVE TO EXISTING PLANS ARE SUBJECT TO NOMINAL CONSTRUCTION VARIATIONS. THE CONTRACTOR SHALL FIELD VERIFY EXISTING DIMENSIONS AND DETAILS AFFECTING NEW CONSTRUCTION AND MAKE NECESSARY APPROVED ADJUSTMENTS PRIOR TO CONSTRUCTION OR ORDERING OF MATERIALS. SUCH VARIATIONS SHALL NOT BE CAUSE FOR ADDITIONAL COMPENSATION FOR A CHANGE IN SCOPE OF WORK; HOWEVER, THE CONTRACTOR WILL BE PAID FOR THE QUANTITY ACTUALLY FURNISHED AT THE UNIT PRICE BID FOR THE WORK.

EXCEPT AS NOTED ON THE PLANS, PAVEMENT GRADES SHOWN ARE AT THE TOP OF PAVEMENT SURFACES.

BEFORE ORDERING PIPE CULVERTS OR PIPE DRAINS, THE CONTRACTOR SHALL CONSULT THE ENGINEER FOR EXACT LENGTHS.

FOR STABILIZATION, ALL TYPE III BARRICADES WILL REQUIRE A MINIMUM OF FOUR SAND BAGS PER BARRICADE.

PERMANENT SEEDING WILL NOT BE PERMITTED AT ANY TIME WHEN THE GROUND IS FROZEN, WET, OR IN AN UNTILLABLE CONDITION.

THE FINISHED EARTHWORK SHALL HAVE A VEGETATION SUSTAINING SOIL COVERING THE TOP FOUR INCHES (100 MILLIMETERS) IN AREAS TO BE SEEDED OR SODDED. THE VEGETATION SUSTAINING SOIL REQUIRED WILL NOT BE PAID FOR SEPARATELY BUT WILL BE INCLUDED IN THE COST OF FURNISHED EXCAVATION.

ALL ELEVATIONS REFERRING TO U.S.G.S. MEAN SEA LEVEL DATUM.

ABANDONED UNDERGROUND UTILITIES THAT CONFLICT WITH CONSTRUCTION SHALL BE DISPOSED OF OUTSIDE THE LIMITS OF THE RIGHT OF WAY ACCORDING TO ARTICLE 202.03 OF THE STANDARD SPECIFICATIONS AND AS DIRECTED BY THE ENGINEER. THIS WORK WILL NOT BE PAID FOR SEPARATELY, BUT WILL BE INCLUDED IN THE COST OF EARTH EXCAVATION.

THE FOLLOWING RATES OF APPLICATION HAVE BEEN USED IN CALCULATING PLAN QUANTITIES:

GRANULAR MATERIALS	2.05	TONS / CU YD
--------------------	------	--------------

COMMITMENTS

FOLDER: 34-2					CONTRACT NO. 66L09
US RTE. 34	LOCATION: STREAM, 0.79 MI E OF 2550E RD				BUREAU COUNTY
		EXISTING	PROPOSED	MONUMENT	
MONUMENT	DESCRIPTION	MONUMENT	MONUMENT	RECORD TO BE	RESPONSIBILITY
NUMBER		TYPE	TYPE	RECORDED	
N/A	NO PERMANENT SURVEY MARKERS OR SECTION	N/A	N/A	N/A	N/A
	CORNER MARKERS TO BE SET ON THIS JOB				

NO KNOWN SURVEY OR CENTERLINE CONTROL MONUMENTS ARE ON THE ROAD SURFACE THAT WILL BE DISTURBED BY THE CULVERT REPLACEMENT. R.E. WILL DIRECT PLATS AND PLANS TO SEARCH FOR ADDITIONAL MONUMENTS IF THE JOB LIMITS ARE EXPANDED DURING CONSTRUCTION. UNKNOWN MONUMENTS MAY EXIST. IF FOUND, R.E. MUST TIE AND REQUEST PLATS AND PLANS PERSONNEL TO GPS ANY UNKNOWN MONUMENT WHICH IS SUBJECT TO DESTRUCTION BY THE RECONSTRUCTION WORK, AND INFORM THEM TO RESET THE MONUMENT UPON JOB COMPLETION. NO MONUMENT RECORDS ARE REQUIRED FOR THIS JOB.

HMA MIXTURE REQUIREMENT TABLE LOCATION(S): ENTIRE PROJECT ENTIRE PROJECT MIXTURE USE(S): CLASS D PATCH CLASS D PATCH BOTTOM LIFT(S) TOP LIFT (2") BINDER GRADE (PG): PG 64-22 PG 64-22 DESIGN AIR VOIDS: 4% @ N50 4% @ N50 MIXTURE COMPOSITION: IL 19.0 IL 9.5 (MIXTURE GRADATION) FRICTION AGGREGATE: MIXTURE C 112.0 LB/SY/IN MIXTURE WEIGHT: 112.0 LB/SY/IN QUALITY MANAGEMENT PROGRAM: QC/QA QC/QA SUBLOT SIZE: N/A N/A DENSITY TEST METHOD: CORES CORES

STATE OF ILLINOIS
DEPARTMENT OF TRANSPORTATION
DISTRICT THREE
AS BUILT INFORMATION

STATE OF ILLINOIS
DEPARTMENT OF TRANSPORTATION
DISTRICT THREE

	SUPERVISING CONSTRUCTION FIELD ENGINEER		
		PREPARED BY:	
			DISTRICT STUDIES & PLANS ENGINEER
	RESIDENT ENGINEER / TECHNICIAN		
		DATE:	
START & END DATES			
OF CONSTRUCTION:			

INSPECTORS: DISTRICT CONSTRUCTION ENGINEER

EXAMINED BY:

DISTRICT MATERIALS ENGINEER

DISTRICT OPERATIONS ENGINEER

FILE NAME =	USER NAME = WOODSHANKRL	DESIGNED -	RW	REVISED -							F.A.S.	SECTION	COUNTY	TOTAL SHEET
pw:\\planroom.dot.llllnois.gov:PWIDOT\Documents\IDOT	ffices\District 3\Projects\D366L09\CADData\CADsheets\D366L0	19-daffeAddylN -	RW	REVISED -	STATE OF ILLINOIS			GENERAL			1249	(23)CR	BUREAU	6 2
	PLOT SCALE = 100.0000'/in.	CHECKED -	EM	REVISED -	DEPARTMENT OF TRANSPORTATION							(,,	CONTRA	ACT NO. 66L09
Default	PLOT DATE = 6/30/2020	DATE -	5/18/2020	REVISED -		SCALE:	SHEET 1 C	OF 1 SHEE	TS STA.	TO STA.		ILLINOIS FE	D. AID PROJECT	

				CONTRACT MAINTENANCE
				100% STATE
				ROADWAY
CODE			TOTAL	0004
NO.	ITEM	UNIT	QUANT I TY	RURAL
20800150	TRENCH BACKFILL	CU YD	58	58
44201863	CLASS D PATCHES, TYPE II, 18 INCH	SQ YD	22	22
48101200	AGGREGATE SHOULDERS, TYPE B	TON	2	2
542A5491	PIPE CULVERTS, CLASS A, TYPE 1 EQUIVALENT ROUND-SIZE 36"	FOOT	41	41
54214521	PRECAST REINFORCED CONCRETE FLARED END SECTIONS, EQUIVALENT ROUND-SIZE 36"	EACH	2	2
67100100	MOBILIZATION	L SUM	1	1
70100450	TRAFFIC CONTROL AND PROTECTION, STANDARD 701201	L SUM	1	1
70100455	TRAFFIC CONTROL AND PROTECTION, STANDARD 701206	L SUM	1	1

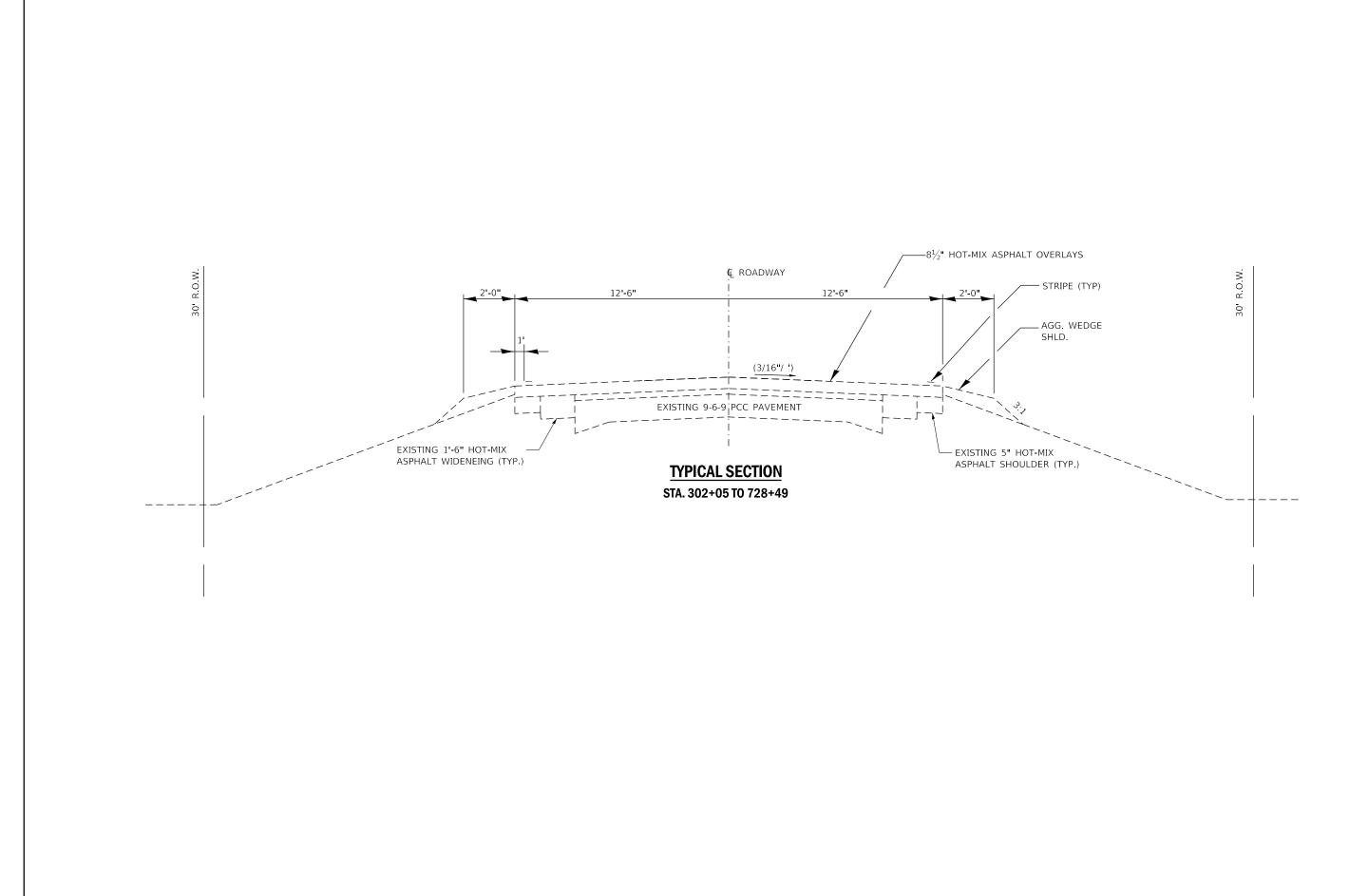
SQ FT

FILE NAME =	USER NAME = WOODSHANKRL	DESIGNED - RW	REVISED -					F.A.S.	SECTION	COUNTY TOTAL SHEET NO
pw:\\planroom.dot.llllnols.gov:PWIDOT\Documents\IDOT	ffices\District 3\Projects\D366L09\CADData\CADsheets\D366	L(Þ-@FAMM) - RW	REVISED -	STATE OF ILLINOIS	SUMMARY OF QUANTITIES			1249	(23)CR	BUREAU 6 3
	PLOT SCALE = 100.0000 ' / in.	CHECKED - EM	REVISED -	DEPARTMENT OF TRANSPORTATION					, ,	CONTRACT NO. 66L09
Default	PLOT DATE = 6/30/2020	DATE - 5/18/2020	REVISED -		SCALE:	SHEET 1 OF 1 SHEETS STA.	TO STA.		, ILLINOIS, FED. AI	

Z0030850 TEMPORARY INFORMATION SIGNING

CONSTRUCTION CODE

42

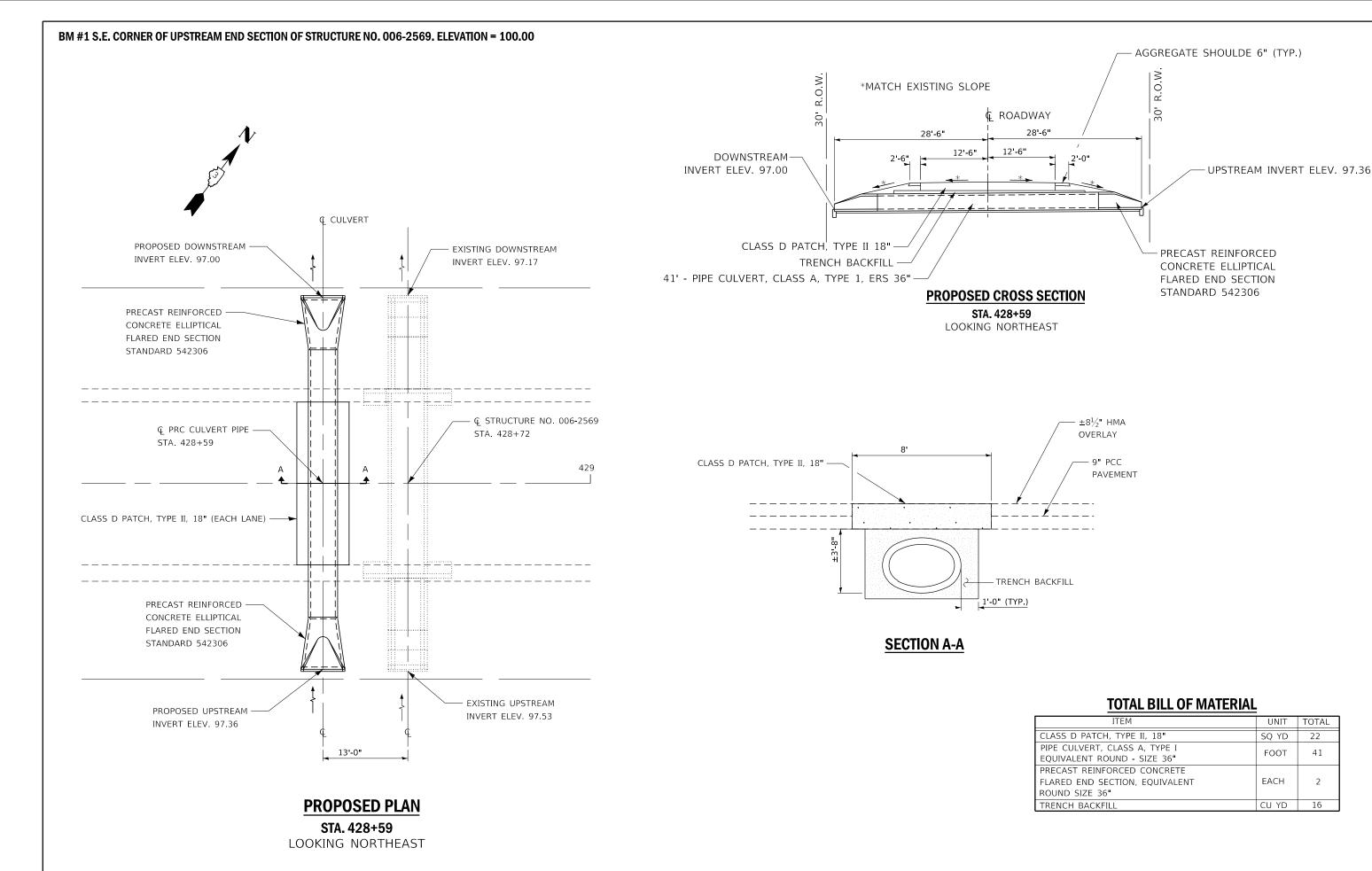


The Tourie	ODELY TO THE THOUSE IN THE TELESCOPE	DEGIGITED - IVII	THE VIOLE -	
pw:\\planroom.dot.llllnols.gov:PWIDOT\Documents\IDOT C	ffices\District 3\Projects\D366L09\CADData\CADsheets\D366L0	9-dorramijan - RW	REVISED -	
	PLOT SCALE = 100.0000'/in.	CHECKED - EM	REVISED -	D
Default	PLOT DATE = 6/30/2020	DATE - 5/18/2020	REVISED -	

STATE OF ILLINOIS
DEPARTMENT OF TRANSPORTATION

SCALE:

-	VD10			4 D) 4 / 4 /		^	F.A.S. RTE.	SEC	TION		COUNTY	TOTAL SHEETS	SHEET NO.
TYPICAL ROADWAY SECTION							1249	1249 (23)CR			BUREAU	6	4
											CONTRA	CT NO.	66L09
SHEET 1 OF 1 SHEETS STA.			TO STA.			ILLINOIS	FED. A	D PROJECT					



FILE NAME =	USER NAME = WOODSHANKRL	DESIGNED - RW	REVISED -						F.A.S.	SECTION	COUNTY	TOTAL	SHEET
pw:\\planroom.dot.llllnols.gov:PWIDOT\Documents\IDOT	Offices\District 3\Projects\D366L09\CADData\CADsheets\D366L	OP-40-FRANNIN - RW	REVISED -	STATE OF ILLINOIS			ERT DETAILS		1249	(23)CR	BUREAU	6	5
	PLOT SCALE = 100.0000 '/in.	CHECKED - EM	REVISED -	DEPARTMENT OF TRANSPORTATION						(,	CONTRA	ACT NO.	66L09
Default	PLOT DATE = 6/30/2020	DATE - 5/18/2020	REVISED -		SCALE:	SHEET 1 OF 1	SHEETS STA.	TO STA.		ILLINOIS FED. #	ID PROJECT		

UNIT TOTAL

SQ YD

FOOT

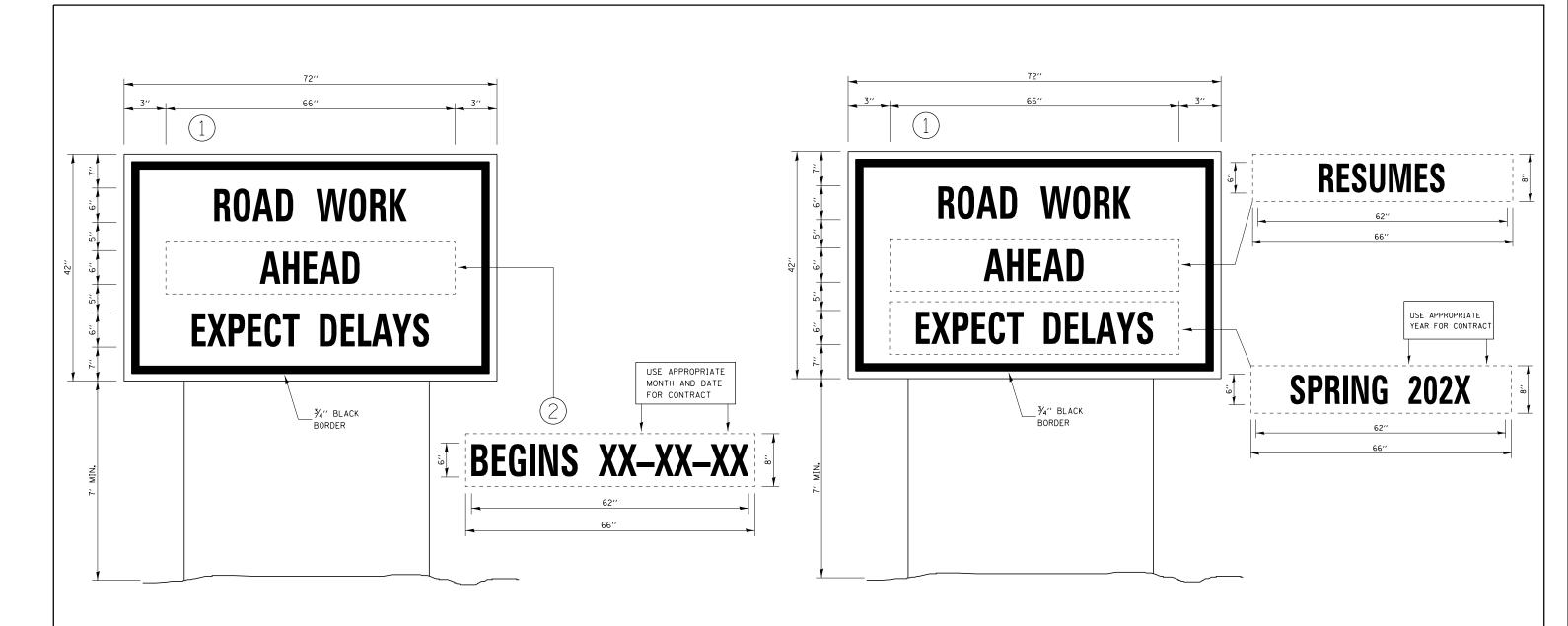
EACH

CU YD

22

41

2



TEMPORARY INFORMATION SIGNING

WINTER SHUT DOWN SIGNING

NOTES:

- 1. USE 6" D BLACK LETTERING ON FLOURESENT ORANGE BACKGROUND.
- ERECT SIGNS AT LOCATIONS IN ADVANCE OF THE "ROAD CONSTRUCTION AHEAD" SIGNS AS DIRECTED BY THE ENGINEER.
- 3. ERECT SIGN() WITH INSTALLED PANEL (2) A MINIMUM OF ONE WEEK PRIOR TO THE START OF THE LANE CLOSURE.
- 4. REMOVE PANEL (2) ON THAT DATE.
- 5. SEE SPECIAL PROVISION "TEMPORARY INFORMATION SIGNING" FOR ADDITIONAL INFORMATION.
- 6. WILL BE PAID FOR PER SO FT AS "TEMPORARY INFORMATION SIGNING". EACH SIGN = 21 SO FT AND THE DATE PANEL ② WILL NOT BE MEASURED SEPARATELY FOR PAYMENT.

FILE NAME =	USER NAME = WOODSHANKRL	DESIGNED - RW	REVISED -				F.A.S. RTF	SECTION	COUNTY TOTAL SHEET
pw:\\planroom.dot.lllinois.gov.PWIDOT\Documents\IDOT (ffices\District 3\Projects\D366L09\CADData\CADsheets\D366L	OP-COPRAMIN - RW	REVISED -	STATE OF ILLINOIS		TEMPORARY INFORMATION SIGNING	1249	(23)CR	BUREAU 6 6
	PLOT SCALE = 100.0000 '/in.	CHECKED - EM	REVISED -	DEPARTMENT OF TRANSPORTATION				, ,	CONTRACT NO. 66L09
Default	PLOT DATE = 6/30/2020	DATE - 5/18/2020	REVISED -		SCALE:	SHEET 1 OF 1 SHEETS STA. TO STA.		ILLINOIS FE	D. AID PROJECT