#### 09-18-2020 LETTING ITEM 062

#### INDEX OF SHEETS

COVER SHEET

0

- GENERAL NOTES SUMMARY OF QUANTITIES
- TYPICAL SECTION EXISTING SCOUR DETAILS
- PROPOSED SCOUR MITIGATION DETAILS
- TEMPORARY INFORMATION SIGNING

#### **STANDARDS**

701001-02	OFF-ROAD OPERATIONS 2L, 2W, MORE THAN 15' (4.5 m) AWAY
701006-05	OFF-ROAD OPERATIONS 2L, 2W, 15' (4.5 m) TO 24" (600 mm) FROM
	PAVEMENT EDGE
701201-05	LANE CLOSURE, 2L, 2W, DAY ONLY, FOR SPEEDS ≥ 45 MPH

701301-04 LANE CLOSURE, 2L, 2W, SHORT TIME OPERATIONS 701901-08

TRAFFIC CONTROL DEVICES

## STATE OF ILLINOIS **DEPARTMENT OF TRANSPORTATION**

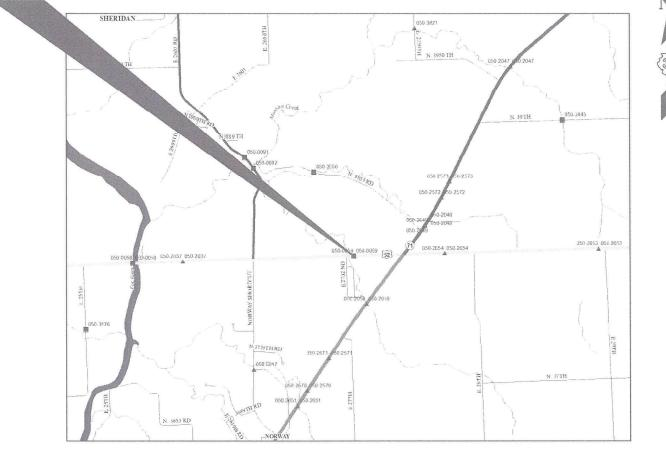
# **PROPOSED HIGHWAY PLANS**

F.A.P. ROUTE 607 (US 52) SECTION (125B) SCR SCOUR / EROSION REPAIRS LASALLE COUNTY

C-93-091-20

## PROJECT LOCATION

**STRUCTURE NO. 050-0059** CARRING F.A.P. 607 (US 52) **OVER MISSION CREEK** 0.3 MILES WEST OF IL 71



ENGINEERING SCALES. REDUCED SIZED PLANS WILL NOT CONFORM TO STANDARD SCALES. IN MAKING MEASUREMENTS ON REDUCED PLANS, THE ABOVE SCALES MAY BE USED.

J.U.L.I.E.

JOINT UTILITY LOCATION INFORMATION FOR EXCAVATION 1-800-892-0123

OR 811

0

PROJECT ENGINEER: JOE KANNEL P.E. **UNIT CHIEF: RON WOODSHANK** DISTRICT 3 NO. (815) 434-6131 CONTRACT NO. 66L07

GROSS LENGTH = 26.0 FT. = 0.004 MILE NET LENGTH = 26.0 FT. = 0.004 MILE


## LASALLE CONTRACT NO. 66L07

#### D-93-056-20



#### **FUNCTIONAL CLASSIFICATION**

OTHER ARTERIAL F.A.P. ROUTE 607 (US 52) 2019 ADT = 1700 P.V. 93.14% S.U. 2.24% M.U. 4.62%



PRINTED BY THE AUTHORITY OF THE STATE OF ILLINOIS

#### **GENERAL NOTES**

PLAN DIMENSIONS AND DETAILS RELATIVE TO EXISTING PLANS ARE SUBJECT TO NOMINAL CONSTRUCTION VARIATIONS. THE CONTRACTOR SHALL FIELD VERIFY EXISTING DIMENSIONS AND DETAILS AFFECTING NEW CONSTRUCTION AND MAKE NECESSARY APPROVED ADJUSTMENTS PRIOR TO CONSTRUCTION OR ORDERING OF MATERIALS. SUCH VARIATIONS SHALL NOT BE CAUSE FOR ADDITIONAL COMPENSATION FOR A CHANGE IN SCOPE OF WORK; HOWEVER, THE CONTRACTOR WILL BE PAID FOR THE QUANTITY ACTUALLY FURNISHED AT THE UNIT PRICE BID FOR THE WORK.

FOR STABILIZATION, ALL TYPE III BARRICADES WILL REQUIRE A MINIMUM OF FOUR SAND BAGS PER BARRICADE.

ALL EXCAVATED MATERIAL, WHICH INCLUDES DIGGING OR GRADING OF ANY SOIL OR FILL MATERIAL, WITH THE EXCEPTION OF AGGREGATE FILLS, MUST BE INCORPORATED WITHIN THE IDOT RIGHT OF WAY.

ABANDONED UNDERGROUND UTILITIES THAT CONFLICT WITH CONSTRUCTION SHALL BE DISPOSED OF OUTSIDE THE LIMITS OF THE RIGHT OF WAY ACCORDING TO ARTICLE 202.03 OF THE STANDARD SPECIFICATIONS AND AS DIRECTED BY THE ENGINEER. THIS WORK WILL NOT BE PAID FOR SEPARATELY, BUT WILL BE INCLUDED IN THE COST OF EARTH EXCAVATION.

ANY REFERENCE TO A STANDARD IN THESE PLANS SHALL BE INTERPRETED TO MEAN THE EDITION AS INDICATED BY THE SUBNUMBER SHOWN IN THE LIST OF STANDARDS OR THE COPY INCLUDED IN THESE PLANS.

#### **COMMENTS**

STATE OF ILLINOIS DEPARTMENT OF TRANSPORTATION DISTRICT THREE AS BUILT INFORMATION

STATE OF ILLINOIS DEPARTMENT OF TRANSPORTATION DISTRICT THREE

SUPERVISING CONSTRUCTION FIELD ENGINEER

RESIDENT ENGINEER / TECHNICIAN

PREPARED BY:

DISTRICT STUDIES & PLANS ENGINEER

START & END DATES OF CONSTRUCTION:

INSPECTORS:

EXAMINED BY:

DATE:

DISTRICT CONSTRUCTION ENGINEER

DISTRICT MATERIALS ENGINEER

DISTRICT OPERATIONS ENGINEER

USER NAME = mariniej DESIGNED -REVISED DRAWN REVISED PLOT SCALE = 3.9370 / mm HECKED REVISED PLOT DATE = 5/5/2020 DATE

STATE OF ILLINOIS **DEPARTMENT OF TRANSPORTATION** 

SECTION COUNTY **GENERAL NOTES** (125B) SCR LASALLE CONTRACT NO. 66L07 SCALE: SHEET 1 OF 1 SHEETS STA. TO STA.

		CONSTRUCTION CODE CONTRACT MAINTENANCE 100% STATE		
CODE NO.	ITEM	UNIT	TOTAL QUANTITY	BRIDGE 0048 S.N. 050-0059
28100807	STONE DUMPED RIPRAP, CLASS A4	TON	125	125
67100100	MOBILIZATION	L SUM	1	1
70100450	TRAFFIC CONTROL AND PROTECTION, STANDARD 701201	L SUM	1	1
X1700035	CLASS SI CONCRETE	CU YD	8.7	8.7
X2010505	CLEARING, SPECIAL	L SUM	1	1

SQ FT

42

42

USER NAME = WOODSHANKRL	DESIGNED	REVISED -
	DRAWN	REVISED -
PLOT SCALE = 100.0000 ' / in.	CHECKED	REVISED -
PLOT DATE = 8/12/2020	DATE	REVISED

SCALE: \_

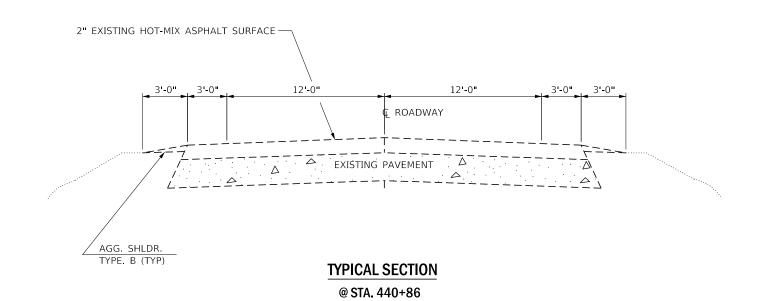
Z0030850

TEMPORARY INFORMATION SIGNING

							F.A.P. RTE	SECTION	COUNTY	TOTAL SHEETS	SHEET NO.	
	SUMMARY OF QUANTITIES						607	(125B) SCR	LASALLE	7	3	
										CONTRACT	NO. 66	5L07
	SHEET	1	OF	1	SHEETS	STA	TO STA		ILLINOIS FED. A	ID PROJECT		

N.Documents\IDOT Offices\District 3\Projects\D366L07\CADData\D366L07\

MODEL: Default TLE NAME: pw:\\planroom.dot.llllno



 USER NAME
 = mariniej
 DESIGNED
 REVISED

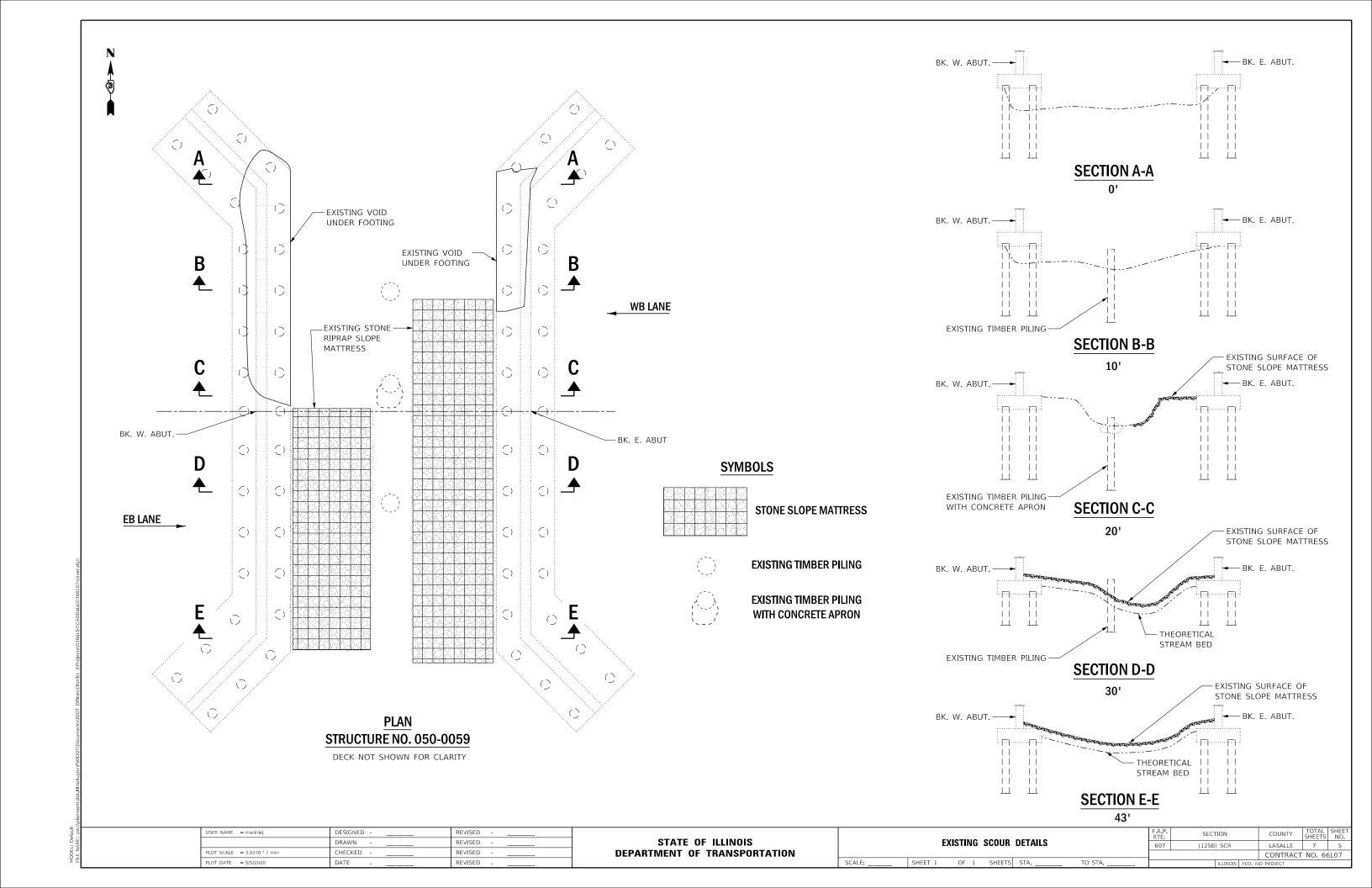
 DRAWN
 REVISED

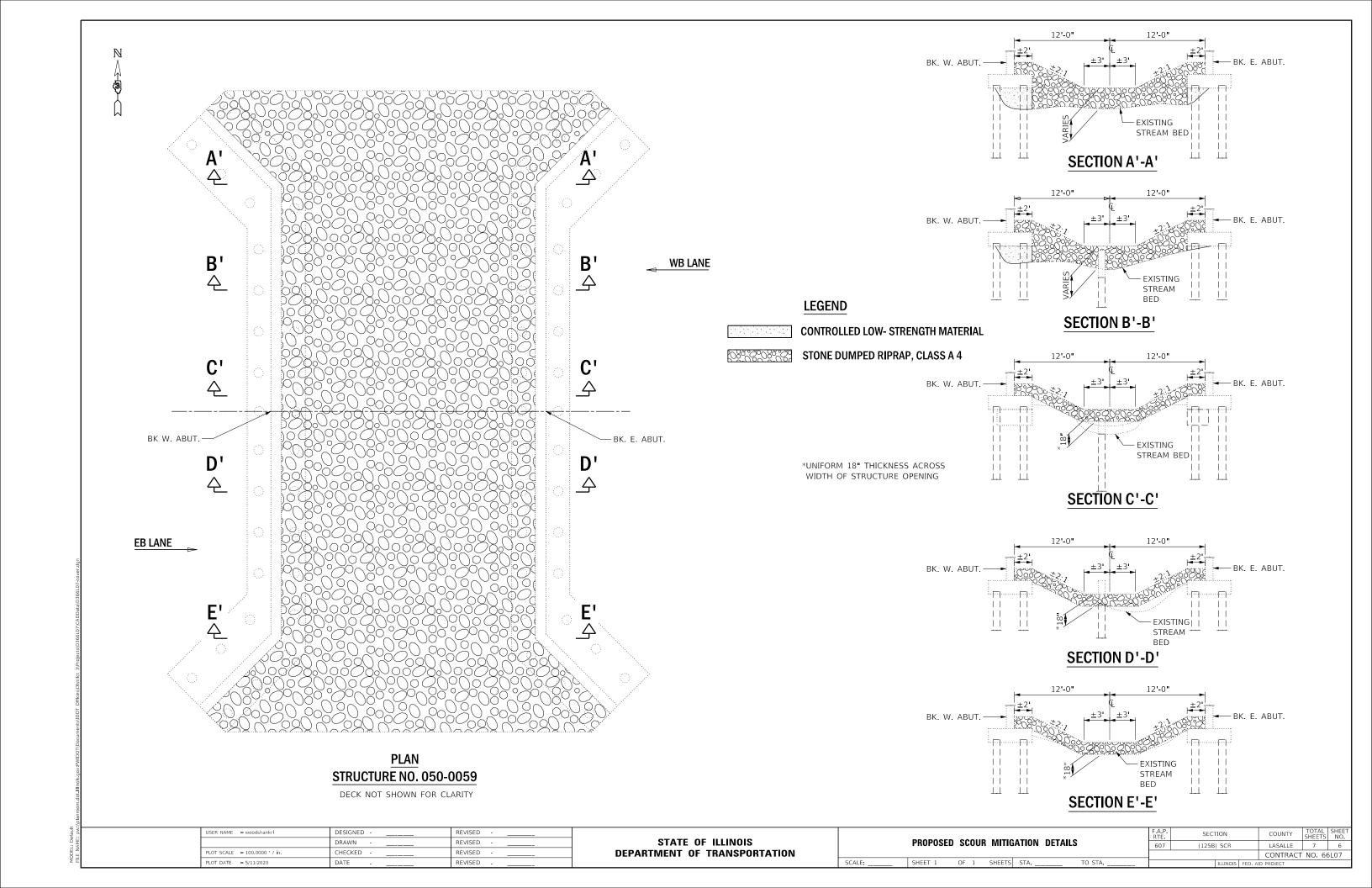
 PLOT SCALE
 = 3,9370 ' / mm
 CHECKED
 REVISED

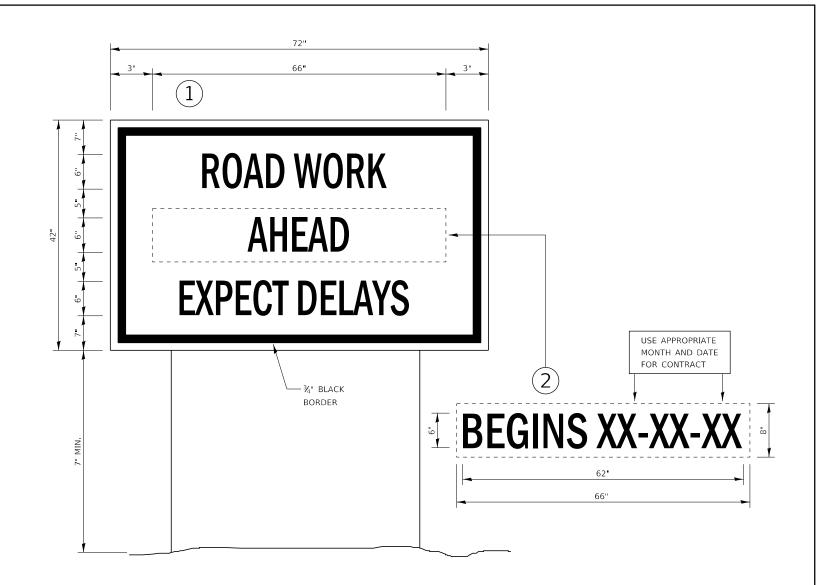
 PLOT DATE
 = 5/5/2020
 DATE
 REVISED

STATE OF ILLINOIS DEPARTMENT OF TRANSPORTATION

IE: pw:\\planroom.dot.llllnols.gov.PWIDOT\Documents\IDOT Offices







## TEMPORARY INFORMATION SIGNING

### NOTES:

- 1. USE 6" D BLACK LETTERING ON FLUORESCENT ORANGE BACKGROUND.
- ERECT SIGNS AT LOCATIONS IN ADVANCE OF THE "ROAD CONSTRUCTION AHEAD" SIGNS AS DIRECTED BY THE ENGINEER.
- 3. ERECT SIGN (1) WITH INSTALLED PANEL (2) A MINIMUM OF ONE WEEK PRIOR TO THE START OF THE LANE CLOSURE.
- 4. REMOVE PANEL ON THAT DATE.
- 5. SEE SPECIAL PROVISION "TEMPORARY INFORMATION SIGNING" FOR ADDITIONAL INFORMATION.
- 6. WILL BE PAID FOR PER SQ FT AS "TEMPORARY INFORMATION SIGNING".
  EACH SIGN = 21 SQ FT AND THE DATE PANEL WILL NOT BE MEASURED
  SEPARATELY FOR PAYMENT.

FILE	NAME =	USER NAME = marinlej	DESIGNED -	REVISED		TEMPORARY INFORMATION SIGNING			F.A.P.	SECTION	COUNTY	TOTAL SHEET
pw:\	planroom.dot.llllnols.gov.PWIDOT\Documents\IDOT (	ffices\District 3\Projects\D366L07\CADData\D366L07-cover.dgr	DRAWN	REVISED -	STATE OF ILLINOIS				607	(125B) SCR	LASALLE	7 7
		PLOT SCALE = 3.9370 '/ mm	CHECKED	REVISED	DEPARTMENT OF TRANSPORTATION			•		(	CONTRAC	CT NO. 66L07
Defa	ult	PLOT DATE = 5/5/2020	DATE	REVISED -		SCALE: SHEET 1 OF 1 SHEETS STA TO STA				ILLINOIS FED. A	ID PROJECT	