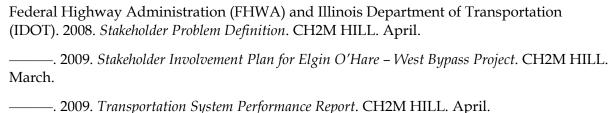
References

Executive Summary



Section 1

Chicago Metropolitan Agency for Planning (CMAP). 2006. 2030 Forecasts of Population, Households and Employment by County, Municipality and Traffic Analysis Zones. October 12.

Federal Highway Administration (FHWA) and Illinois Department of Transportation (IDOT). 2008. *Stakeholder Problem Definition*. CH2M HILL. April.

——. 2009. Transportation System Performance Report. CH2M HILL. April.

Section 2

Adolphson, D. L., et al. 2002. Physical, Chemical, and Biological Methods and Data from the Urban Land Use-Gradient Study, Des Plaines and Fox River Basins, Illinois, 1999–2001. Urbana, Illinois. U.S. Geological Survey Open-File Report 01-459.

Anderson, R. V. 1995. *Evaluation of Aquatic Habitat, Chicago O'Hare International Airport.* Western Illinois University.

Barbour, M. T., et al. 1999. *Rapid Bioassessment Protocols for Use in Streams and Wadeable Rivers: Periphyton, Benthic Macroinvertebrates and Fish,* 2nd edition. Washington DC. U.S. Environmental Protection Agency, Office of Water. EPA 841-B-99-002.

Bertrand, W. A., et al. 1996. *Biological Stream Characterization (BSC): Biological Assessment of Illinois Stream Quality through* 1993. IEPA/BOW/96-058. November.

Bird Conservation Network. 2007. http://ebird.org/content/bcn/. Accessed on August 12, 2008 (supplemented with additional information from INHS, dated August 18, 2008).

CH2M HILL. 2004a. Total Maximum Daily Loads for Salt Creek, Illinois. St. Louis, MO. October.

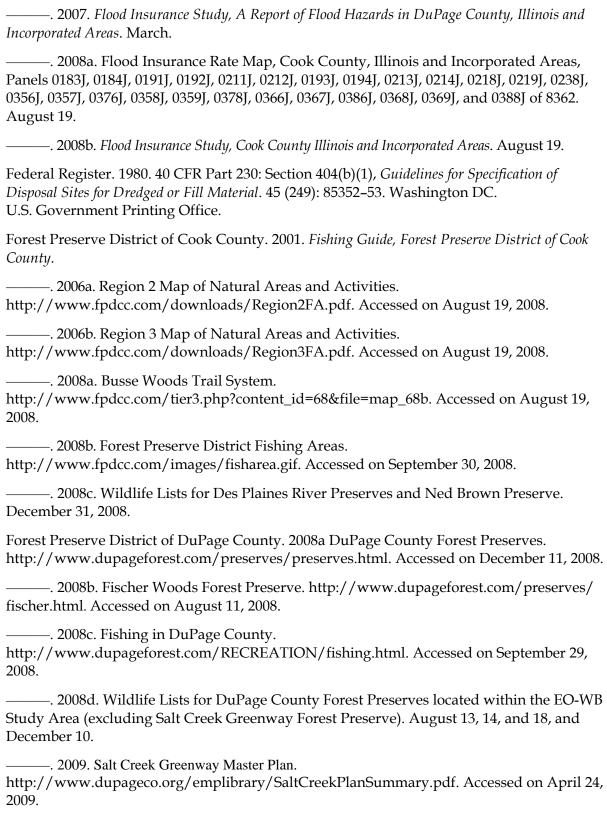
——. 2004b. *Total Maximum Daily Loads for West Branch DuPage River, Illinois*. St. Louis, MO. October.

——. 2008. GIS Database.

Chicago Metropolitan Agency for Planning (CMAP). 2001. Land Use Inventory for Cook, DuPage, Kane, Kendall, Lake, McHenry and Will Counties, Illinois.

| ——. 2006a. 2030 Forecasts of Population, Households and Employment by County, Municipality and Traffic Analysis Zones. Revised October 12, 2006. |
|---|
| ——. 2006b. Data Bulletin: Land-use Inventory for Northeastern Illinois. September. |
| Christopher B. Burke Engineering, Ltd. (CBBEL). 2004. <i>Upper Des Plaines River Tributaries Hydrologic and Hydraulic Model Conversion of Willow-Higgins Creek Watershed</i> . Cook County Department of Highways. September. |
| ——. 2006. DuPage County Countywide Stormwater and Flood Plain Ordinance Stormwater Management Report for the Willow Creek Tributaries Improvements, Bensenville, DuPage County, IL. Village of Bensenville. November. |
| ——. 2007. <i>IDNR-OWR Floodway Construction Permit Interim Alignment Bensenville Ditch Relocation</i> . City of Chicago. December. |
| City of Chicago. 2008. Monthly Operations, Passengers, Cargo Summary by Class. http://www.flychicago.com/Statistics/stats/1207SUMMARY.pdf. Accessed June 24, 2009. |
| Civil Rights Act of 1964. 42 USC §2000d, et seq. |
| Cotton, K., et al. 2008. Saving Migratory Birds for Future Generations: The Success of the Neotropical Migratory Bird Conservation Act. Washington DC. 2008. American Bird Conservancy. July. |
| DuPage County, Illinois. 2008. <i>DuPage County Countywide Stormwater and Flood Plain Ordinance</i> (Adopted as Appendix F to the DuPage County Stormwater Management Plan). August 1, 2008 (revisions effective). |
| DuPage County Department of Development and Environmental Concerns. 1999. <i>DuPage County Wetland Inventory (DCWI) Maps</i> . |
| DuPage County Department of Economic Development and Planning and the DuPage Mayors and Managers Conference. 2008. DuPage County Regional Bikeway Plan. June. |
| Environmental Laboratory. 1987. <i>Corps of Engineers Wetland Delineation Manual</i> . Vicksburg, MS. U.S. Army Corps of Engineers Waterways Experiment Station. Report Y-87-1. January. |
| Executive Order 12898. 1994. Federal Actions to Address Environmental Justice in Minority Populations and Low-Income Populations. February 11. |
| Executive Order 13112. 1999. <i>Invasive Species</i> . 64 FR 6183. February 8. |
| Federal Aviation Administration (FAA). 2008. Final Calendar Year 2007 Enplanements and Percent Change from CY06. http://www.faa.gov/airports_airtraffic/airports/planning_capacity/passenger_allcargo_stats/passenger/media/cy07_all_enplanements.pdf. Accessed June 24, 2009. |
| Federal Emergency Management Agency. 2004a. Flood Insurance Rate Map, DuPage County, Illinois and Incorporated Areas, Panels 0203C, 0301C, 0302C, 0303C, 0304C, 0305C, 0306C, 0307C, 0308C, 0309C, and 0603C of 1006. December 16. |
| ——. 2004b. Flood Insurance Study, DuPage County Illinois and Incorporated Areas. December |

16.



Headrick, M. 2002. *Aquatic Biological Resources, Chicago O'Hare International Airport*. Montgomery Watson Harza. October–November.

Illinois Administrative Code, Title 35: Environmental Protection Subtitle C: Water Pollution Chapter I: Pollution Control Board, Part 302, *Water Quality Standards*. September 8, 2008.

Illinois Department of Commerce and Economic Opportunity (IDCEO). 2008. http://www.commerce.state.il.us/dceo/Bureaus/Community_Development/CommProfiles/Default.htm. Accessed February 12, 2009.

Illinois Department of Natural Resources. 2009. Illinois Mussels. http://dnr.state.il.us/education/mussels/intro.htm. Accessed on January 5, 2009.

Illinois Department of Natural Resources, Office of Resource Conservation (IDNR – ORC). 2008. *Integrating Multiple Taxa in a Biological Stream Rating System*. State of Illinois. August.

Illinois Department of Natural Resources and Illinois Natural Heritage Database. 2008a. Endangered and Threatened Species and Illinois Natural Areas Inventory data in Geographic Information Systems format for the Elgin O'Hare – West Bypass Study Area. December 12.

——. 2008b. Illinois Threatened and Endangered Species by County. http://dnr.state.il.us/conservation/naturalheritage/inhd.htm. Accessed on December 15, 2008.

Illinois Endangered Species Protection Board. 2009. *Additions, Deletions, and Changes to the Illinois List of Endangered and Threatened Species Approved as Final by the Illinois Endangered Species Protection Board at the 141st meeting.* February 20.

[Illinois] Environmental Protection Act. 1970. 415 ILCS 5/1 et seq.

Illinois Environmental Protection Agency (IEPA). 2008a. *Illinois Integrated Water Quality Report and Section 303(d) List-2008. IEPA/BOW/08-016.* Springfield, Illinois. Bureau of Water. August.

| ——. 2008b. Source Water Assessment Program (SWAP) ArcIMS Mapping Tool. http://maps.epa.state.il.us/website/swap/intro.htm. Accessed on December 4, 2008. |
|--|
| ———. 2008c. Geographic Information System (GIS) Data. http://www.epa.state.il.us/land/gis/. Accessed on December 17, 2008. |
| ——. 2009. 2008 Illinois Annual Air Quality Report. November. |

Illinois Natural Areas Preservation Act. 1981. 525 ILCS 30.

Illinois Natural History Survey (INHS). 2003a. INHS Amphibian & Reptile Collection, Cook County Amphibians and Reptiles.

http://www.inhs.uiuc.edu/cbd/collections/amprep/counties/cook.htm. Accessed on August 6, 2008.

——. 2003b. *INHS* Amphibian & Reptile Collection, DuPage County Amphibians and Reptiles. http://www.inhs.uiuc.edu/cbd/collections/amprep/counties/dupage.htm. Accessed on August 6, 2008.

——. 2003c. INHS Mammal Collection, Mammals of Illinois. http://www.inhs.illinois.edu/cbd/collections/mammal/ilmammals.html. Accessed on August 12, 2008.

2005. Aquatic Mollusca of Illinois.
http://www.inhs.uiuc.edu/cbd/collections/mollusk/ilmollusks.html. Accessed on January 5, 2009.
2008a. INHS Amphibian & Reptile Collection Database Search Results.
http://ellipse.inhs.uiuc.edu:591/INHSCollections/herpsearch.html. Accessed August 21, 2008.
2008b. INHS Fish Collection Database Search Results.
http://ellipse.inhs.uiuc.edu:591/INHSCollections/fishsearch.html. Accessed on August 12, December 5 and 12, 2008.
2008c. INHS Mollusk Collection Database Search Results.
http://ellipse.inhs.uiuc.edu:591/INHSCollections/mollsearch.html. Accessed August 12, 22, 25, and December 5, 2008 (refined with additional information from INHS, dated December 15, 2008).
2009. INHS Crustacean Collection Database Search Results.

Illinois State Geological Survey (ISGS). 2008. Water and Related Wells in Illinois. http://ablation.isgs.uiuc.edu/website/ilwater/viewer.htm. Accessed on December 4, 2008.

http://ellipse.inhs.uiuc.edu:591/INHSCollections/crustsearch.html. Accessed on February

Illinois State Water Survey (ISWS). 2008a. Center for Groundwater Science, Northeastern Illinois – General Information. http://www.isws.illinois.edu/gws/neillinois.asp. Accessed on April 17, 2009.

——. 2008b. Illinois Water Supply Planning, Water Quality: Northeastern Illinois, Groundwater Quality. http://www.isws.illinois.edu/wsp/regneILwq.asp. Accessed on April 17, 2009.

Illinois Waste Management and Research Center. 1997. Landfill Sites of Illinois: WMRC GIS Database landfill. http://www.isgs.uiuc.edu/nsdihome/outmeta/landfill.f.html#getacopy.4. Accessed on January 8, 2009.

Injurious Species. 2002. 17 I.A.C. Part 805.

Injurious Wildlife. 1974. 50 CFR 16.

16, 2009.

Interagency Wetland Policy Act of 1989. 20 ILCS 830.

Iverson, L. R., et al. 1999. Illinois Plant Information Network. Illinois Natural History Survey and USDA Forest Service. http://www.fs.fed.us/ne/delaware/ilpin.html. Accessed on August 8, 2008.

Keefer, D. A., and R. C. Berg. 1990. Potential for Aquifer Recharge in Illinois. Illinois State Geological Survey Map, scale 1:1,000,000.

Kelly, W. R., and S. D. Wilson. 2003. Temporal Changes in Shallow Groundwater Quality in the Chicago Metropolitan Area. Seattle, WA. Geological Society of America Annual Meeting.

Kuhns, A. R. 2009. Personal communication with Susan Dees/IDOT. December 14.

Lacey Act. 1900. 18 USC 42.

Land and Water Conservation Fund Act of 1965 (LWCFA). 16 USC 4601.

McMillen, Daniel. 2003. "Employment Subcenters in Chicago: Past, Present and Future." *Economic Perspectives*. Q2. pp. 2–14.

National Historic Preservation Act of 1966. 16 USC 470 et seq.

Nonindigenous Aquatic Nuisance Prevention and Control Act of 1990. 16 USC 4701 et seq.

Office of the State Fire Marshal. 2007. Petroleum and Chemical Safety — Underground Storage Tanks. http://webapps.sfm.illinois.gov/ustsearch/. Accessed on December 17, 2008.

Page, L. M., et al. 1992. *Biologically Significant Illinois Streams: An Evaluation of the Streams of Illinois based on Aquatic Biodiversity*. Illinois Natural History Survey: Champaign, IL. Center for Biodiversity Technical Report 1992(1).

PhotoMapper 6.1. Independent JPEG Group. 2007 aerial.

Procedures for Abatement of Highway Traffic Noise and Construction Noise. 1992. 23 CFR 772.

Rogner, J. D. 2008. Personal communication with Eric Harm/IDOT and Angela LaPorte/ISTHA. April 10.

——. 2009. Personal communication with Peter Knysz/CBBEL. January 29.

Swink, F. A., and G. Wilhelm. 1994. *Plants of the Chicago Region*. 4th edition. Indianapolis: Indiana Academy of Science: Indianapolis, IN.

U. S. Army Corps of Engineers (USACE). 2008. *Interim Regional Supplement to the Corps of Engineers Wetland Delineation Manual: Midwest Region*. U.S. Army Engineer Research and Development Center: Vicksburg, MS. ed. J. S. Wakeley, R. W. Lichvar, and C. V. Noble. ERDC/EL TR-08-27. September.

U.S. Bureau of the Census. 2000. Characteristics of Population, Households, and Employment.

———. 2009. Annual Estimates of the Resident Population for Counties of Illinois: April 1, 2000 to July 1, 2008 (CO-EST2008-01-17). March 19.

U.S. Department of Agriculture National Agriculture Statistics Service, Illinois Department of Agriculture, and Illinois Department of Natural Resources. 2002. *Land Cover of Illinois* 1999–2000. Springfield, Illinois. http://www.agr.state.il.us/gis/landcover99-00.html. Accessed on December 15, 2008.

U.S. Department of Agriculture – Natural Resources Conservation Service. 2009. Illinois State-listed Noxious Weeds.

http://plants.usda.gov/java/noxious?rptType=State&statefips=17. Accessed on February 10, 2009.

U.S. Department of Health and Human Services. 2009. 2009 Poverty Guidelines. http://aspe.hhs.gov/ POVERTY/09poverty.shtml. Accessed June 23, 2009.

U.S. Department of Interior, National Park Service. 2008. Nationwide Rivers Inventory — Illinois Segments. http://www.nps.gov/ncrc/programs/rtca/nri/states/il.html. Accessed on January 15, 2009.

U.S. Department of Transportation Act of 1966. Section 4(f), 49 USC 303.

U.S. Environmental Protection Agency. 2007. Toxics Release Inventory (TRI) Program. http://www.epa.gov/TRI/. Accessed on November 4, 2008.

———. 2008a. Active and Archived CERCLIS sites in Cook and DuPage Counties, Illinois. October 7.

——.2008b. Designated Sole Source Aquifers in EPA Region V.

http://www.epa.gov/safewater/sourcewater/pubs/qrg_ssamap_reg5.pdf. Accessed on August 18, 2008.

———. 2008c. National Priorities List Sites in Illinois.

http://www.epa.gov/superfund/sites/npl/il.htm. Accessed on October 1, 2008.

——. 2009a. National Ambient Air Quality Standards (NAAQS).

http://www.epa.gov/air/criteria.html. Accessed on April 21, 2009.

——. 2009b. RCRA-regulated facilities in Cook and DuPage Counties, Illinois. January 21.

U.S. Fish and Wildlife Service. 2005. National Wetland Inventory Maps. Office of Biological Services for the National Wetlands Inventory.

U.S. Fish and Wildlife Service – Division of Bird Habitat Conservation. 2008. Nearctic and Neotropical Migrant Bird List.

http://www.fws.gov/birdhabitat/grants/nmbca/BirdList.shtm. Accessed on April 6, 2009.

University of Illinois Museum of Natural History (UIMNH) Scientific Collections. 2008. UIMNH Mammal Collection Database Search Results.

http://ellipse.inhs.uiuc.edu:591/INHSCollections/mammsearch.html. Accessed on August 12, 2008.

Section 3

Federal Highway Administration (FHWA) and Illinois Department of Transportation (IDOT). 2009. *Alternatives Development Report*. CH2M HILL. October.

Toll Roads, Bridges, Tunnels, and Ferries. 2003. 23 USC 129.

Transportation Infrastructure Finance and Innovation Act of 1998. 23 USC 601-609.

Section 4

AECOM, Inc. 2009a. Des Plaines River/Higgins Creek Watershed TMDL Stage 1 Report. Document Number 100042-03-401. March.

______. 2009b. DuPage River/Salt Creek Watershed TMDL Stage 1 Report. Document Number 10042-003-501. October.
Baeb, E. 2009. "Industrial Vacancy Hits 15 Year High." Chicago Real Estate Daily. January 26.
CDM, Inc. 2007. DuPage River Salt Creek Workgroup, Chloride Usage Education and Reduction Program Study. August 16.
CH2M HILL. 2004a. Total Maximum Daily Loads for Salt Creek, Illinois. St. Louis, MO. October.
______. 2004b. Total Maximum Daily Loads for West Branch DuPage River, Illinois. St. Louis, MO. October.
Chicago Metropolitan Agency for Planning (CMAP). 2006. 2030 Forecasts of Population, Households and Employment by County, Municipality and Traffic Analysis Zones. October 12.
______. 2008. Stormwater Management Strategy Paper. November.

Christopher B. Burke Engineering, Ltd. (CBBEL). 2006. *DuPage County Countywide*Stormwater and Flood Plain Ordinance Stormwater Management Report for the Willow Creek
Tributaries Improvements, Bensenville, DuPage County, IL. Village of Bensenville. November.

City of Wood Dale. 2009. Draft Thorndale Corridor Master Plan. March.

Clean Water Act of 1972. 33 USC 1251, et seq.

Department of Defense. 1986. 33 CFR Parts 320 through 330, Final Rule for Regulatory Programs of the Corps of Engineers. Federal Register Volume 51, No. 219. November 13.

Department of Defense and U.S. Environmental Protection Agency. 2008. 33 CFR Parts 325 and 332. *Compensatory Mitigation for Losses of Aquatic Resources*; Final Rule, dated April 10.

Diment, W. H., et al. 1973. *Some Effects of Deicing Salts in Irondequoit and Its Drainage Basin.* Highway Research Board #425.

Dooling, R., and A. Popper. 2007. *The Effects of Highway Noise on Birds*. Environmental BioAcoustics, LLC. Rockville, MD. September 30.

DuPage County, Illinois. 2005. DuPage County Comprehensive Plan.

| ——. 2006. West O'Hare Corridor Economic Development Study. November. | |
|--|------|
| ——. 2008. DuPage County Countywide Stormwater and Flood Plain Ordinance (Adopted as | |
| Appendix F to the DuPage County Stormwater Management Plan). August 1 (revisions effective | ve). |

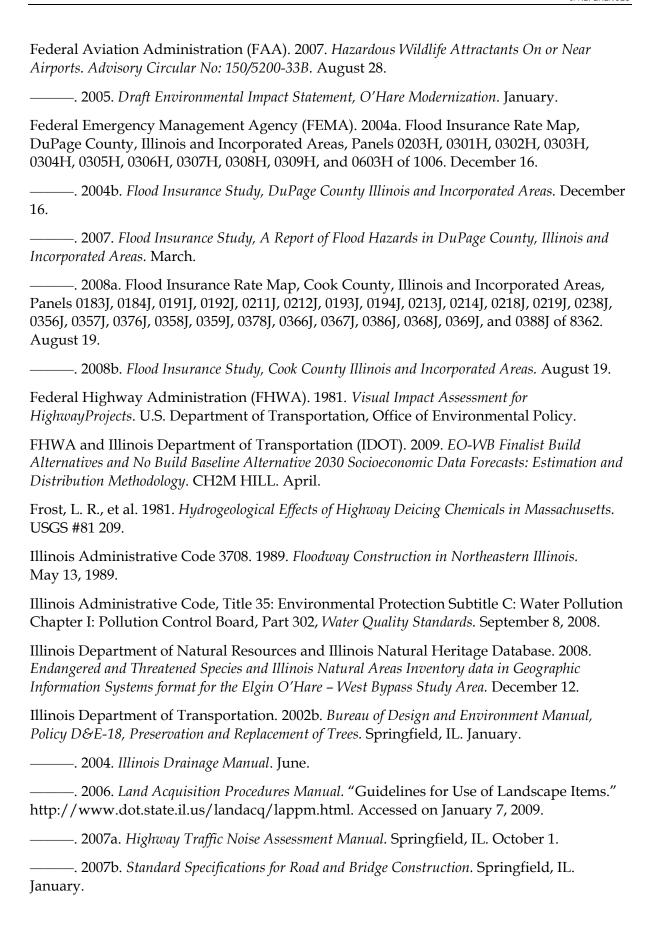
DuPage County Department of Development and Environmental Concerns. 1999. *DuPage County Wetland Inventory (DCWI) Maps*.

Dupuis, T.V., et al. 1985. *Effects of Highway Runoff on Receiving Waters*. Washington DC. Federal Highway Administration, Vol. I - VI, FHWA/RD-84/062-66, Rexnord, Inc.

Resource Document for Environmental Assessments. FHA #FHWA/RD-84/064. June.

Endangered Species Act of 1973. 7 USC §136, 16 USC §1531 et seq.

Executive Order 11988. 1977. Floodplain Management. 42 FR 26951, 3 CFR May 24.



——. 2009. ADTs Getting Around Illinois.

http://www.gettingaroundillinois.com/default.aspx?ql=aadt. Accessed on April 6, 2009.

[Illinois] Environmental Protection Act. 1970. 415 ILCS 5/1 et seq.

Illinois Environmental Protection Agency (IEPA). 2008a. *Illinois Integrated Water Quality Report and Section 303(d) List-2008*. IEPA/BOW/08-016. IEPA, Bureau of Water. Springfield, Illinois.

——. 2008b. Source Water Assessment Program (SWAP) ArcIMS Mapping Tool. http://maps.epa.state.il.us/website/swap/intro.htm. Accessed December 4, 2008.

———. 2009. National Pollutant Discharge Elimination System (NPDES) General Permit for Discharges from Small Municipal Separate Storm Sewer Systems, General Permit No. ILR40. Effective date: April 1.

Illinois Groundwater Protection Act. 1987. 415 ILCS 55/1 et seq.

Illinois State Geological Survey. 2008. Water and Related Wells in Illinois. http://ablation.isgs.uiuc.edu/website/ilwater/viewer.htm. Accessed December 4, 2008.

Interagency Wetland Policy Act of 1989. 20 ILCS 830.

Jones, P. H., and B. A. Jeffrey. 1992. "Environmental Impact of Road Salting," *Chemical Deicers and the Environment*. Chelsea, Michigan. Frank M. D'Itri. Lewis Publishers.

Kelly, W. R., and S. D. Wilson. 2004. "Temporal changes in shallow groundwater quality in northeastern Illinois." In: Proceedings, 13th annual Illinois Groundwater Conference, April 22, 2003. Carbondale, Illinois: Southern Illinois University.

Kelsey, P. D., and R. G. Hootman. 1992. "Deicing Salt Dispersion and Effects on Vegetation Along Highways. Case Study: Deicing Salt Deposition on the Morton Arboretum," *Chemical Deicers and the Environment*. Chelsea, Michigan. Frank M. D'Itri, ed. Lewis Publishers.

Land and Water Conservation Fund Act of 1965 (LWCFA). 16 USC 4601.

Lipka, G. S., and D. B. Aulenbach. 1976. "The Effect of Highway Deicing Salt on Chloride Budgets at Lake George, New York." Proceedings of the 31st Purdue University Industrial Waste Conference, Lafayette, Indiana.

Migratory Bird Treaty Act. 1918. 16 USC 703-712.

Nation, Jill/IDNR Division of Grant Management. 2009a. Personal communication with Vanessa Ruiz/IDOT. April 3.

——. 2009b. Personal communication with Vanessa Ruiz/IDOT. June 4.

National Historic Preservation Act of 1966. 16 USC 470.

National Research Council. 2008. *Urban Stormwater Management in the United States*. Washington DC. October 15.

Northeastern Illinois Planning Commission. 2004. Chicago Wilderness Green Infrastructure Vision for Northeastern Illinois. March.

http://www.nipc.org/environment/sustainable/biodiversity/greeninfrastructure/. Accessed on June 15, 2009.

Public Sector Consultants, Inc. 1993. *The Use of Selected Deicing Materials on Michigan Roads: Environmental and Economic Impacts*. Lansing, Michigan. Michigan Department of Transportation. December.

Rapanos et ux., et al. v. United States. No. 04-1034. June 19, 2006.

Rogner, J. D. 2009. Personal communication with Peter Knysz/CBBEL. January 29.

Safe Drinking Water Act. 1996. 42 USC 300f-300j-18.

Shoemaker, L., et al. 2002. Stormwater Best Management Practices in an Ultra-Urban Setting: Selection and Monitoring. Prepared for the Federal Highway Administration. http://www.fhwa.dot.gov/environment/ultraurb/index.htm. Accessed on June 9, 2009.

Stough, Kevin. 2010. Personal communication with Peter Knysz/CBBEL. March 4.

Sucoff, E. 1975. *The Flow if Deicing Salt into the Atmosphere*. USEPA #600/2-76-105. Illinois State Water Survey. Urbana, Illinois.

Suloway, L., and M. Hubbell. 1994. Wetland Resources of Illinois, An Analysis and Atlas. Urbana, Illinois: Illinois Natural History Survey. Special Publication 15. July.

Swink, F. A., and G. Wilhelm. 1994. *Plants of the Chicago Region*. 4th edition. Indianapolis: Indiana Academy of Science.

Transportation Research Board. 1991. *Highway Deicing, Comparing Salt and Calcium Magnesium Acetate*. Washington DC. Special Report 235.

U.S. Bureau of the Census. 2000. Characteristics of Population, Households, and Employment.

U.S. Department of Agriculture (USDA) National Agriculture Statistics Service, Illinois Department of Agriculture, and Illinois Department of Natural Resources. 2002. Land Cover of Illinois 1999–2000. Springfield, Illinois. http://www.agr.state.il.us/gis/landcover99-00.html. Accessed on December 15, 2008.

USDA Natural Resource Conservation Service (NRCS). 1999. Soil Survey of DuPage County, Illinois.

USDA-NRCS and IEPA. 2002. Illinois Urban Manual.

USDA Soil Conservation Service. 1979. *Soil Survey of DuPage and Part of Cook Counties, Illinois.* May.

U.S. Department of Health and Human Services. 2009. 2009 Poverty Guidelines. http://aspe.hhs.gov/ POVERTY/09poverty.shtml. Accessed June 23, 2009.

U.S. Department of Transportation Act of 1966. Section 4(f), 49 USC 303.

U.S. Environmental Protection Agency. 2008. Designated Sole Source Aquifers in EPA Region V. http://www.epa.gov/safewater/sourcewater/pubs/qrg_ssamap_reg5.pdf. Accessed on August 18, 2008.

U.S. Fish and Wildlife Service. 2005. National Wetlands Inventory Maps. Office of Biological Services for the National Wetlands Inventory.

U.S. Geological Survey (USGS). 2007. Streamstats. September.

Uniform Relocation Assistance and Real Property Acquisition Policies Act of 1970. **42 USC 61**.

Village of Bensenville. 2004. General Development Plan Update. April.

———. 2009. Alternative Redevelopment Strategies Final Report. April.

Village of Itasca. 1994. Comprehensive Plan. October.

Village of Roselle. 1995. Comprehensive Plan. June.

Village of Schaumburg. 1996. Comprehensive Plan. February.

Williams, A., and G. Stensland. 2006. *Atmospheric Dispersion Study of Deicing Salt Applied to Roads: Part II Final Report for Period July, 2002 to June, 2004*. FHWA/IL/HRC.2006-1. Champaign, Illinois. Illinois State Water Survey. January.

Williams, A., et al. 2000. *Atmospheric Dispersion Study of Deicing Salt Applied to Roads: First Progress Report*. Champaign, Illinois. Illinois State Water Survey. April.

Xianming S., et al. 2009. *Evaluation of Alternative Anti-Icing and Deicing Compounds Using Sodium Chloride and Magnesium Chloride as Baseline Deicers - Phase I.* Report No. CDOT-2009-1. Denver, Colorado. Colorado Department of Transportation, DTD Applied Research and Innovation Branch. February.

Young, G. K., et al. 1996. *Evaluation and Management of Highway Runoff Water Quality*. Washington DC. Federal Highway Administration. June.

Section 5

FHWA and IDOT. 2009. *Stakeholder Involvement Plan for Elgin O'Hare – West Bypass Project*. CH2M HILL. March.

——. 2009. Transportation System Performance Report (TSPR). CH2M HILL. April.