TABLE D-2 List of State Agency Letters

Date of Letter	Author	Description	Page Number
July 11, 2007	IDOT, Division of Highways	Village of Itasca Thorndale access point	D_2-1
October 30, 2007	IDNR	EcoCAT	D_2-2
November 9, 2007	IDOT, Division of Highways	Task force public involvement	D_2-7
November 14, 2007	IDOT, Division of Highways	Follow-up to task force public involvement request	D_2-15
November 14, 2007	IDOT, Division of Highways	Participating agency request	D_2-24
	Participating Agency	Summary table of responses	D_2-38
November 29, 2007	IEPA	NPDES permit requirement	D_2-41
November 30, 2007	IDNR	EcoCat	D_2-42
December 3, 2007	IDNR	EcoCat	D_2-47
January 10, 2008	IDOT, Division of Highways	Elk Grove Village 300 foot corridor	D_2-48
January 11, 2008	IDOT, Division of Highways	Threatened and endangered species	D_2-49
January 15, 2008	IDOT, Office of the Secretary	Village of Itasca western access to O'Hare Airport	D_2-53
January 31, 2008	IDOT, Division of Highways	GIS data	D_2-55
January 31, 2008	IDOT, Division of Highways	Inter-agency agreement	D_2-56
March 5, 2008	IDOT, Division of Highways	Elk Grove Village alternative evaluation	D_2-57
March 14, 2008	IDOT, Division of Highways	Tiered EIS	D_2-59
September 30, 2008	IDOT, Division of Highways	Alternative 501	D_2-61
October 17, 2008	IDOT, Division of Highways	Drainage information	D_2-63
December 1, 2008	IDOT, Division of Highways	Village of Bensenville Public Meeting Number Two	D_2-74
December 11, 2008	IDNR	License Agreement for data	D_2-78
January 6, 2009	IDOT, Division of Highways	Inter-agency letter	D_2-80
February 11, 2009	IDOT, Division of Highways	Elk Grove Village 2030 traffic volume	D_2-81
February 12, 2009	IDOT, Division of Highways	OMP December 4, 2008 meeting	D_2-83
February 18, 2009	IDNR	Use of data	D_2-87
March 11, 2009	IDOT, Division of Highways	EO-WB context and scope	D_2-88
June 11, 2009	IDNR	EcoCat	D_2-91
June 15, 2009	IDNR	EcoCat	D_2-96

TABLE D-2 List of State Agency Letters

Date of Letter	Author	Description	Page Number
July 20, 2009	Illinois Historic Preservation Agency	Cultural resource architectural concurrence	D_2-97
September 16, 2009	Illinois Historic Preservation Agency	Project will have no effect on significant cultural resources	D_2-99

July 11, 2007

Ms. Gigi Gruber President Village of Itasca 550 West Irving Park Road Itasca, IL 60143-1795

Dear Ms. Gruber:

Thank you for your letter regarding the proposed access point along Thorndale Avenue. Based upon the additional information provided by the Village, we understand that an extension of Cherry Street and eventual connection to Arlington Heights Road is no longer feasible. In addition, the Department is not in a position to protectively acquire these parcels in order to eliminate the need for this new access point, and therefore, we have no further comments. However, we would urge the village to minimize the number of access points along this heavily traveled corridor as part of future planning efforts.

If you have any questions or need additional information, please contact me or Peter E. Harmet, Bureau Chief of Programming, at (847) 705-4393.

Very truly yours,

Diane M. O'Keefe, P.E.

Brane O' Keeps,

Deputy Director of Highways,

Region One Engineer

cc: David Williams, Administrator

John Kos, DuPage County Robert Kolar, DuPage County

Prepared By: Peter E. Harmet, ext. 4393, Bureau of Programming

S \WP\PEH\PEH\ElginOhare\Istasca.07.06.07 doc





0804892 10/30/2007

IDNR Project #:

Date:

Applicant: Christopher B. Burke Engineering, Ltd.

Contact: David Walters

Address: 9575 W. Higgins Road, Suite 600

Rosemont, IL 60018

Project: Elgin O'Hare - West Bypass Study
Address: 1000 Thorndale Avenue, Bensenville

Description: The Elgin O'Hare – West Bypass study (EOWB) involves the evaluations of transportation needs and system alternatives within a study area roughly bounded with a 2-mile buffer outside of I-90 to the north, I-290 to the west and to the south, and I-294 to the east.

Natural Resource Review Results

This project was submitted for information only. It is not a consultation under Part 1075.

The Illinois Natural Heritage Database shows the following protected resources may be in the vicinity of the project location:

Busse Woods INAI Site

East Branch Marsh INAI Site

Fischer Woods INAI Site

Meacham Grove INAI Site

Schiller Woods Prairie INAI Site

Songbird Slough INAI Site

Swift Road Meadow INAI Site

Wgn Marsh INAI Site

Wood Dale Grove INAI Site

Busse Forest Nature Preserve

Alkali Bulrush (Bolboschoenus maritimus)

Black Tern (Chlidonias niger)

Black-Crowned Night Heron (Nycticorax nycticorax)

Blanding'S Turtle (Emydoidea blandingii)

Blanding'S Turtle (Emydoidea blandingii)

Buffalo Clover (Trifolium reflexum)

Common Moorhen (Gallinula chloropus)

Common Moorhen (Gallinula chloropus)

Dog Violet (Viola conspersa)

Downy Solomon'S Seal (Polygonatum pubescens)

Dwarf Raspberry (Rubus pubescens)

Dwarf Raspberry (Rubus pubescens)

Ear-Leafed Foxglove (Tomanthera auriculata)

Eastern Prairie Fringed Orchid (Platanthera leucophaea)

Eastern Prairie Fringed Orchid (Platanthera leucophaea)

Kirtland'S Snake (Clonophis kirtlandi)

Least Bittern (Ixobrychus exilis)

Little Green Sedge (Carex viridula)

Marsh Speedwell (Veronica scutellata)

Marsh Speedwell (Veronica scutellata)

Northern Grape Fern (Botrychium multifidum)

Pretty Sedge (Carex woodii)

Pretty Sedge (Carex woodii)

Purple Fringed Orchid (Platanthera psycodes)

Richardson'S Rush (Juncus alpinoarticulatus)

Sedge (Carex bromoides)

Small Sundrops (Oenothera perennis)

Small Sundrops (Oenothera perennis)

Spotted Coral-Root Orchid (Corallorhiza maculata)

Star-Flower (Trientalis borealis)

Tuckerman'S Sedge (Carex tuckermani)

Tuckermani'S Sedge (Carex tuckermani)

White Lady'S Slipper (Cypripedium candidum)

Yellow-Headed Blackbird (Xanthocephalus xanthocephalus)

Yellow-Headed Blackbird (Xanthocephalus xanthocephalus)

Yellow-Headed Blackbird (Xanthocephalus xanthocephalus)

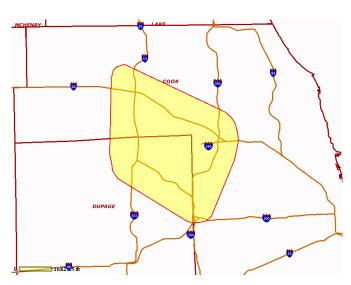
Location

The applicant is responsible for the accuracy of the location submitted for the project.

County: Cook

Township, Range, Section:

rownship, range,	Occion.
39N, 12E, 4	39N, 12E, 5
39N, 12E, 6	39N, 12E, 7
39N, 12E, 8	39N, 12E, 9
39N, 12E, 17	39N, 12E, 18
40N, 12E, 2	40N, 12E, 3
40N, 12E, 4	40N, 12E, 5
40N, 12E, 6	40N, 12E, 7
40N, 12E, 8	40N, 12E, 9
40N, 12E, 10	40N, 12E, 11
40N, 12E, 14	40N, 12E, 15
40N, 12E, 16	40N, 12E, 17



Page 2 of 5

Township, Range, Section: 39N, 11E, 1 39N, 11E, 2 39N, 11E, 3 39N, 11E, 4 39N, 11E, 5 39N, 11E, 10 39N, 11E, 11 39N, 11E, 12 39N, 11E, 13 39N, 11E, 14 40N, 10E, 1 40N, 10E, 2 40N, 10E, 3 40N, 10E, 10 40N, 10E, 11 40N, 10E, 12 40N, 10E, 13 40N, 10E, 14 40N, 10E, 15 40N, 10E, 22 40N, 10E, 23 40N, 10E, 24 40N, 10E, 25 40N, 10E, 26 40N, 10E, 36 40N, 11E, 1 40N, 11E, 2 40N, 11E, 3 40N, 11E, 4 40N, 11E, 5 40N, 11E, 6 40N, 11E, 7 40N, 11E, 8 40N, 11E, 9 40N, 11E, 10 40N, 11E, 11 40N, 11E, 12 40N, 11E, 13 40N, 11E, 14 40N, 11E, 15 40N, 11E, 16 40N, 11E, 17 40N, 11E, 18 40N, 11E, 19 40N, 11E, 20 40N, 11E, 21 40N, 11E, 22 40N, 11E, 23 40N, 11E, 24 40N, 11E, 25 40N, 11E, 26 40N, 11E, 27 40N, 11E, 28 40N, 11E, 29 40N, 11E, 30 40N, 11E, 31 40N, 11E, 32 40N, 11E, 33 40N, 11E, 34 40N, 11E, 35 40N, 11E, 36

IL Department of Natural Resources Contact

Impact Assessment Section

217-785-5500

Division of Ecosystems & Environment

Disclaimer

The Illinois Natural Heritage Database cannot provide a conclusive statement on the presence, absence, or condition of natural resources in Illinois. This review reflects the information existing in the Database at the time of this inquiry, and should not be regarded as a final statement on the site being considered, nor should it be a substitute for detailed site surveys or field surveys required for environmental assessments. If additional protected resources are encountered during the project's implementation, compliance with applicable statutes and regulations is required.

Terms of Use

By using this website, you acknowledge that you have read and agree to these terms. These terms may be revised by IDNR as necessary. If you continue to use the EcoCAT application after we post changes to these terms, it will mean that you accept such changes. If at any time you do not accept the Terms of Use, you may not continue to use the website.

- 1. The IDNR EcoCAT website was developed so that units of local government, state agencies and the public could request information or begin natural resource consultations on-line for the Illinois Endangered Species Protection Act, Illinois Natural Areas Preservation Act, and Illinois Interagency Wetland Policy Act. EcoCAT uses databases, Geographic Information System mapping, and a set of programmed decision rules to determine if proposed actions are in the vicinity of protected natural resources. By indicating your agreement to the Terms of Use for this application, you warrant that you will not use this web site for any other purpose.
- 2. Unauthorized attempts to upload, download, or change information on this website are strictly prohibited and may be punishable under the Computer Fraud and Abuse Act of 1986 and/or the National Information Infrastructure Protection Act.
- 3. IDNR reserves the right to enhance, modify, alter, or suspend the website at any time without notice, or to terminate or restrict access.

Security

EcoCAT operates on a state of Illinois computer system. We may use software to monitor traffic and to identify unauthorized attempts to upload, download, or change information, to cause harm or otherwise to damage this site. Unauthorized attempts to upload, download, or change information on this server is strictly prohibited by law. Unauthorized use, tampering with or modification of this system, including supporting hardware or software, may subject the violator to criminal and civil penalties. In the event of unauthorized intrusion, all relevant information regarding possible violation of law may be provided to law enforcement officials.

Privacy

EcoCAT generates a public record subject to disclosure under the Freedom of Information Act. Otherwise, IDNR uses the information submitted to EcoCAT solely for internal tracking purposes.



November 9, 2007

«Address_Title» «First_Name» «Initial» «Last_Name» «Title»
«Agency»
«Department»
«Address_2»
«Address_2»
«City», «State» «Zip_code»

Re: Flgin O'Hare - West Bypass; Cook and DuPage Counties

Dear «Salutation» «Last_Name»:

We are writing to inform you that the Department has recently initiated preliminary engineering and environmental (Phase I) studies for the Elgin O'Hare – West Bypass (EO-WB) project, and to seek your participation in our planning process. Our Phase I studies are being advanced in response to the Federal SAFETEA-LU legislation, which set aside \$140 million towards the project. Our planning and engineering work will examine a broad system of transportation improvements, encompassing roadways (including the EO-WB), rail/bus transit, and bike/pedestrian facilities. As such, project stakeholders will be engaged over a larger study area, which is generally bounded by I-90 on the north, I-290/IL 53 to the west and south, and I-294 to the east (Figure One). A western access to O'Hare Field will also be examined as part of our study.

Overall, the planning process will be pursued in two layers, or "tiers". Tier One, which will identify transportation system needs and evaluate a range of transportation system alternatives, will be completed by the end of 2010 although we will examine opportunities to accelerate this schedule (Figure Two). The results of our Tier One studies will be summarized in a Tier One Environmental Impact Statement (EIS), and will identify the preferred transportation system concept(s). Given that we are evaluating the transportation system within a 50 square mile study area, the level of detail for Tier One will be broader than the traditional level of detail. Tier Two studies will focus upon portions of the preferred transportation system concept that can be constructed independently, using the traditional Phase I level of detail. It is also important to note that although there are many past roadway planning efforts in the study area, our team will be making an entirely fresh start.

Our public outreach program will be extensive, and follows the Department's Context Sensitive Solutions policy. We have established a Corridor Planning Group (CPG) which consists of the Mayors/Presidents from the communities (plus officials from DuPage and Cook Counties) in the study area. On October 3rd, we hosted the initial CPG meeting, which included an exercise to identify transportation needs in the study area.

«Address_Title» «First_Name» «Initial» «Last_Name» November 9, 2007 Page Two

We have also identified your agency or group as a stakeholder that could greatly assist us during this planning process. Therefore, we are seeking your participation in our **Environmental, Transportation or Land Use Task Forces**. We would also like to enlist your help in identifying other potential stakeholders that may wish to participate in our planning process.

In general, the role of these task forces will be to:

- Provide technical input according to their respective areas of expertise
- Provide insight and input from a stakeholder perspective that will influence the development and evaluation of alternatives
- Review study outputs in detail and provide comments
- Assist in the development of a consensus solution.

Our initial Task Force meeting is scheduled for December 13, 2007, as listed below. Our first Task Force meeting will be a combined session of all three task forces. The Task Force meeting agenda will include an overview, a schedule of future events, and a scoping workshop to identify issues and concerns from your agency or group's perspective. Please consider this a formal invitation to the event.

Another important event to put on your calendar our Public Informational Meeting, which is also noted below. The purpose of this meeting is to provide an overview of the planning process and seek input regarding transportation needs.

Public Informational Meeting #1

Task Force Meeting # 1 (combined)

Date: November 14, 2007 Time: 4:00 PM to 7:00 PM

Location: Oak Meadows Golf Club

900 N. Wood Dale Rd Addison, IL 60101 Date: December 13, 2007 Time: 1:00 PM - 4:00 PM

Location: Oak Meadows Golf Club 900 N. Wood Dale Rd Addison, IL 60101

We look forward to working with you on this important project, and consultant staff will be contacting you to confirm your attendance. If you have any questions, or need additional information, please contact me or Peter E. Harmet, Bureau Chief of Programming, at (847) 705-4393.

Very truly yours,

Diane M. O'Keefe, P.E. Deputy Director of Highways, Region One Engineer

cc: «CC Names», «Title1»

Mr. D. " Dewey" Pierotti, Jr. President DuPage County 3 S. 580 Naperville Rd. Wheaton, IL 60187

Mr. Steve Hamer Transportation Review Program Manager Illinois Department of Natural Resources One Natural Resources Way, Floor 001 Springfield, IL 62702

Mr. William Lewis, Jr. Assistant State Conservationist (Area 5) IL. Natural Resources Conservation Service 2118 W. Park Court Champaign, IL 61821

Mr. Jim Singer Chairman North Cook County Soil and Water Conservation District 899 Jay St. Elgin, IL 60120

Mr. Kenneth Westlake Chief U.S. Environmental Protection Agency 77 West Jackson Boulevard Chicago, IL 60604

Alderman Christine Winger City of Wood Dale 404 North Wood Dale Road Wood Dale, IL 60191

Mr. Jim Johnson Village Manager Village of Bensenville 12 S. Center Court Bensenville, IL 60106 Mr. Howard A. Learner President Environmental Law & Policy Center 35 East Wacker Drive, Suite 1300 Chicago, IL 60601

Mr. Douglas Scott Director Illinois Environmental Protection Agency 1021 North Grand Ave. East Springfield, IL 62794

Mr. Gary Clark
Director
Illinois DNR, Office of Water Resources
One Natural Resources Way
Springfield, IL 62702

Ms. Kelsey Musich Resource Conservationist Kane-DuPage County Soil and Water Conservation District 2315 Dean Street, Suite 100 St. Charles, IL 60175

Mr. Gerald W. Adelmann Executive Director Openlands Project 25 E. Washington St., Suite 1650 Chicago, IL 60602

Mr. John D. Rogner Field Supervisor U.S. Department of the Interior 1250 South Grove Avenue, Suite 103 Barrington, IL 60018

Mr. Steve Bylina General Superintendent Cook County 536 N. Harlem Ave. River Forest, IL 60305 Mr. Edward Buikema Regional Director Federal Emergency Mar Region V 536 S. Clark Street, 6th Chicago, IL 60603

Ms, Christine Williamson ExCom Chair Illinois Chapter Office Chi Sierra Club 70 E. Lake Street, Suite 15 Chicago, IL 60601

Ms. Anne Haaker Deputy State Historic Pr Illinois Historic Preserva One Old State Capitol P Springfield, IL 62701

Mr. Joseph Sobanski Chief Engineer Metropolitan Water Reclar Greater Chicago 100 E. Erie St. Chicago, IL 60611

Mr. Nick Nikola President Salt Creek Watershed N 526 N. Edgewood Ave. LaGrange Park, IL 6052

Colonel John D. Drolet Commander U. S. Army Corps of En 111 N. Canal St., Suite (Chicago, IL 60606

Ms. Melinda Pruett-Jone Wilderness, Executive I Chicago Wilderness Con 8 S. Michigan Ave. Chicago, IL 60603 Ms. Shirlanne Lemm President Greater O'Hare Association of Industry and Commerce 1050 Busse Road Bensenville, IL 60106

Mr. Myrl Burkett Coordinator Itasca Chamber of Commerce 100 N. Walnut Street Itasca, IL 60143

Mr. Peter C. Nicholson Cook County Department of Economic Development and Planning 69 W. Washington Chicago, IL 60602

Mr. Frank H. Beal Executive Director Chicago Metropolis 2020 30 W. Monroe Street Chicago, IL 60603

Mr. Mark Fowler Executive Director Northwest Municipal Conference 1616 East Golf Road Des Plaines, IL 60016

Alderman John Kadala City of Wood Dale 404 North Wood Dale Road Wood Dale, IL 60191 Mr. Gary Becker Chair Elk Grove Chamber of Commerce PO Box 756 Elk Grove Village, IL 60009-0756

Ms. Lorrie Heggaton Wood Dale Chamber of Commerce PO Box 353 Wood Dale, IL 60191-0353

Ms. Rosemarie Andolino Executive Director O'Hare Modernization Program P.O. Box 66848 Chicago, IL 60666

Mr. Tam Kutzmark Transportation and Planning Director DuPage Mayors & Managers Conference 1220 Oakbrook Road Oakbrook, IL 60523

Mr. Mike Walczak Program Manager for Transportation Northwest Municipal Conference 1616 East Golf Road Des Plaines, IL 60016 Mr. Rich Johnson President Bensenville Chamber of Commerce PO Box 315 Bensenville, IL 60106

Mr. Michael Davidson Campaign Manager Campaign for Sensible Growth 25 E. Washington Chicago, IL 60602

Mr. Mark Baloga Executive Director DuPage Mayors & Managers Conference 1220 Oakbrook Road Oakbrook, IL 60523

Mr. Charles A, Hartke Director Illinois Department of Agriculture P.O. Box 19281 Springfield, IL 62794 Alderman Nunzio Pulice City of Wood Dale 404 North Wood Dale Road Wood Dale, IL 60191

Mr. John Venice Union Pacific Railroad 101 North Wacker Drive, Suite 1920 Chicago, IL 60606

Captain Peter Negro District Commander Illinois State Police 9511 W. Harrison St. Des Plaines, IL 60016-1562

Mr. Brian McPartlin Executive Director Illinois State Toll Highway Authority 2700 Ogden Ave. Downers Grove, IL 60516

Ms. Sonja Peters Highway Commissioner Addison Township 411 W. Potter Street Wood Dale, IL 60191

Mr. William M. Fraser, Jr. Highway Commissioner Maine Township 1387 Redeker Road Des Plaines, IL 60016

Mr. Richard Schroeder Highway Commissioner York Township 19W475 Roosevelt Road Lombard, IL 60148

Mr. Tom Dart Sheriff Cook County 50 W. Washington Chicago, IL 60602

Mr. Henry Madziara Trustee Village of Bensenville 12 S. Center Court Bensenville, IL 60106

Mr. Ray Strelesky Canadian Pacific Railroad 501 Marquette Avenue Minneapolis, MN 55402 Ms. Carole R. Doris Chairman Metra 547 W. Jackson Chicago, IL 60661

Mr. Mirian Nash Director Illinois Department of Transportation 300 W. Adams St., 2nd Floor Chicago, IL 60606

Captain Jeffrey Hedrich District Commander Illinois State Police 777 S, State St. Elgin, IL 60123-7689

Mr. Ed Barsotti Executive Director League of Illinois Bicyclists 2550 Cheshire Drive Aurora, IL 60605

Mr. James Plumb Highway Commissioner Bloomingdale Township 6N030 Rosedale Bloomingdale, IL 60108

Mr. Patrick Palumbo Highway Commissioner Norwood Park Township 7833 West Lawrence Avenue Norridge, IL 60656

Mr. Ron Huberman President Chicago Transit Authority P.O. Box 7567 Chicago, IL 60680-7567

Mr. John E. Zaruba Sheriff DuPage County 501 N. County Farm Rd. Wheaton, IL 60187

Jacky Grimshaw Center for Neighborhood Technology 2125 W. North Ave. Chicago, IL 60647 Mr. Richard Kwasneski Chairman Pace Suburban Bus Service 550 W. Algonquin Rd. Arlington Heights, IL 60005

Mr. Gene Farb Director of Facilities Management Elmhurst Memorial Healthcare 855 N. Church Ct. Elmhurst, IL 60126

Mr. Rob Sadowsky Executive Director Chicagoland Bicycle Federation 9 W. Hubbard Street, Suite 402 Chicago, IL 60610-6545

Mr. Stephen E. Schlickman Executive Director Regional Transportation Authority 175 West Jackson Blvd, Suite 1550 Chicago, IL 60604

Mr. Vince Fiorito Highway Commissioner Leyden Township 10200 West Grand Avenue Franklin Park, IL 60131

Mr. Edward J. Hennessy Highway Commissioner Schaumburg Township 740 Ash Road Hoffman Estates, IL 60194

Ms. Marisol Simon Regional Manager Federal Transportation Authority 200 W. Adams St., 24th Floor, Suite 2410 Chicago, IL 60606

Mr. James Wilhelms Metra Railroad 547 West Jackson Blvd, Floor 5 Chicago, IL 60661

Mr. Don Kopec Chicago Metropolitan Agency for Planning Sears Tower, Suite 800 233 S. Wacker Dr. Chicago, IL 60606 Ms. Kathryn J. Cermak-Durante Township Supervisor/Treasurer Addison Township 401 North Addison Road Addison, IL60101

Mr. Bradley A. Stephens Township Supervisor Leyden Township 2501 N. Mannheim Road Franklin Park, IL60131

Ms. Kathy M. Ryan Township Supervisor Proviso Township 2131 Roosevelt Road Broadview, IL60153

Ms. Lynette Ciavarella Director of Planning and Analysis Metra 547 W. Jackson Chicago, IL60661 Mr. Edward Levato Township Supervisor Bloomingdale Township 123 North Rosedale Avenue Bloomingdale, IL60108

Ms. Carol Teschky Township Supervisor Maine Township 1700 Ballard Road Park Ridge, IL60068

Ms. Mary Wroblewski Township Supervisor Schaumburg Township One Illinois Boulevard Hoffman Estates, IL60194

Mr. Michael Bolton Deputy Director of Strategic Services Pace 550 W. Algonquin Rd. Arlington Heights, IL60005 Ms. Nanci Vanderweel Township Supervisor Elk Grove Township 215 Fleetwood Lane Elk Grove Village, IL60007

Mr. Thomas E. Lupo Township Supervisor Norwood Park Township 7833 West Lawrence Avenue Norridge, IL60656

Mr. John W. Valle Township Supervisor York Township 1502 South Meyers Road Lombard, IL60148

Mr. Peter Fahrenwald Manager of Facilities Planning Chicago Transit Authority 222 Merchandise Mart Plaza Chicago, IL60654 Ms. Beth Hibner Economic Development Planner Village of Bensenville 12 S. Center Court Bensenville, IL 60106

Mr. John Williams Trustee Village of Bensenville 12 S. Center Court Bensenville, IL 60106

Ms. Joyce O'Keefe Deputy Director Openlands Project 25 E. Washington St., Suite 1650 Chicago, IL 60602

Ms. Suzanne Malec-McKenna Commissioner City of Chicago 30 N. LaSalle Street Chicago, IL 60602

Mr. Rich Ellison Union Pacific Railroad 101 North Wacker Drive, Suite 1920 Chicago, IL 60606 Ms. Nuria I. Fernandez Commissioner City of Chicago P.O. Box 66142 Chicago, IL 60666

Mr. Frank Williams City Manager City of Wood Dale 404 North Wood Dale Road Wood Dale, IL 60191

Mr. Steve Marshall Assistant Village Manager of Community Development Village of Bensenville 12 S. Center Court Bensenville, IL 60106

Mr. Anthony Charlton Storm Water & Environmental Concerns DuPage County 421 County Farm Road Wheaton, IL 60182

Mr. Paul Quinn Director of Public Works Village of Bensenville 12 S. Center Court Bensenville, IL 60106 Mr. Thomas Byrne Commissioner City of Chicago 30 N LaSalle Street, Suite Chicago, IL 60602

Mr. Edmund Cook Deputy Chief Engineer Metropolitan Water Reclar Greater Chicago 100 E. Erie St. Chicago, IL 60611

Mr. Jerry Stout Park District President Wood Dale Park District 50 E. Montrose Ave Wood Dale, IL 60191

Mr. John Huber Canadian Pacific Railroad 501 Marquette Avenue Minneapolis, MN 55402 Ms. Leanne Redden Senior Deputy Executive Director Strategic Planning and Regional Program Regional Transportation Authority 175 West Jackson Blvd, Suite 1550 Chicago, IL 60604

Mr. John Hubner Canadian Pacific Railroad 501 Marquette Avenue Minneapolis, MN 55402

Mr. Frank Williams City Manager City of Wood Dale 404 North Wood Dale Road Wood Dale, IL 60191

Mr. Kevin Stanciel Chicago Transit Authority P.O. Box 7567 Chicago, IL 0 Ms. Michelle Ryan Principal Analyst Regional Transportation Authority 175 West Jackson Blvd, Suite 1550 Chicago, IL 60604

Mr. John Loper Transportation Planning Coordinator DuPage County 422 N. County Farm Rd. Wheaton, IL 60187

Mr. Jerry Stout Park District President City of Wood Dale 404 North Wood Dale Road Wood Dale, IL 60191 Mr. Bill Lenski Regional Transportation Authority 175 West Jackson Blvd, Suite 1550 Chicago, IL 60604

Mr. John E. Zaruba Sheriff DuPage County Sheriff's Office 501 N. County Farm Rd. Wheaton, IL 60187

Mr. Peter Fahrenwald Chicago Transit Authority P.O. Box 7567 Chicago, IL 0



November 14, 2007

«Address_Title» «First_Name» «Initial» «Last_Name» «Title» «Agency» «Address_2» «Address» «City», «State» «Zip code»

Re: Elgin O'Hare - West Bypass; Cook and DuPage Counties

Dear «Salutation» «Last Name»:

As a follow up to our October 3^{nt} Corridor Planning Group (CPG) meeting, we woulke to invite your community to participate in our initial Task Force meeting, whi will be a combined session of the Environmental, Transportation and Land UTask Forces. These task forces are open to membership from any of the Clammunities, as well as other agencies or interested groups, which we are contacting separately. The Task Forces will have a similar role as the CPG, although the foc will be on more technically oriented issues. Accordingly, task force members should comprised of staff with a particular expertise or interest in environment, transportation or land use. Our initial meeting is scheduled for:

Task Force Meeting # 1 (Combined)

Date: December 13, 2007 Time: 1:00 PM - 4:00 PM Location: Oak Meadows Golf

Location: Oak Meadows Golf Club 900 N. Wood Dale Rd Addison, IL 60101

The Task Force meeting agenda will include an overview of the planning process, schedule of future events, and a scoping workshop to identify issues and concerns fre your community's perspective.

Our consultant team will be contacting you to confirm your interest and attendance, you have any questions, or need additional information, please contact me or Peter Harmet, Bureau Chief of Programming, at (847) 705-4393.

Very truly yours,

Diane M. O'Keefe, P.E. Deputy Director of Highways, Region One Engineer

cc: «cc name», «Title1»

Mr. Edward Levato Township Supervisor Bloomingdale Township 123 North Rosedale Avenue Bloomingdale, IL 60108 Mr. Rupert Graham, Jr., P.E. Superintendent of Highways Cook County Highway Department 69 W. Washington St., RM 2300 Chicago, IL 60602

Mr. John P. Kos, P.E. Director of Transportation DuPage County Division of Transportation 422 N. County Farm Rd. Wheaton, IL 60187

The Honorable Anthony W. Arredia Mayor City of Des Plaines 1420 Miner Street/Northwest Highway Des Plaines, IL 60016

The Honorable Thomas D. Marcucci Mayor City of Elmhurst 209 North York Street Elmhurst, IL 60126

The Honorable Jeffrey T. Sherwin Mayor City of Northlake 55 East North Avenue Northlake, IL 60164

The Honorable Howard Frimark Mayor City of Park Ridge 505 Butler Place Park Ridge, IL 60068

The Honorable Kenneth A. Nelson Mayor City of Rolling Meadows 3600 Kirchoff Road Rolling Meadows, IL 60008

The Honorable Kenneth P. Johnson Mayor City of Wood Dale 404 North Wood Dale Road Wood Dale, IL 60191

The Honorable Larry Hartwig Mayor Village of Addison One Friendship Plaza Addison, IL 60101 The Honorable Arlene Mulder Mayor Village of Arlington Heights 33 S. Arlington Heights Roads Arlington Heights, IL 60005

Mr. John C. Geils Village President Village of Bensenville 12 South Center Street Bensenville, IL 60106

Mr. Michael A. Esposito Village President Village of Berkeley 5819 Electric Avenue Berkeley, IL 60163 The Honorable Robert G. Iden Mayor Village of Bloomingdale 201 South Bloomingdale Road Bloomingdale, IL 60108

The Honorable Craig B. Johnson Mayor Village of Elk Grove Village 901 Wellington Avenue Elk Grove, IL 60007

Mr. Daniel B. Pritchett Village President Village of Franklin Park 9500 West Belmont Avenue Franklin Park, IL 60131

Mr. Joseph T. Tamburino Village President Village of Hillside 425 Hillside Avenue Hillside, IL 60521

Ms. Gigi Gruber Village President Village of Itasca 550 West Irving Park Road Itasca, IL 60143

The Honorable Ronald M. Serpico, Sr. Mayor Village of Melrose Park 1000 North 25th Avenue Melrose Park, IL 60160

The Honorable Irvana K. Wilks Mayor Village of Mount Prospect 50 South Emerson Street Mount Prospect, IL 60056 Mr. Earl J. Field Village President Village of Norridge 4000 North Olcott Avenue Norridge, IL 60706 The Honorable Gayle A. Smolinski Mayor Village of Roselle 31 South Prospect Street Roselle, IL 60172

The Honorable Bradley Stephens Mayor Village of Rosemont 9501 West Devon Avenue Rosemont, IL 60018

Mr. Al Larson Village President Village of Schaumburg 101 Schaumburg Court Schaumburg, IL 60193

Ms. Anna Montana Village President Village of Schiller Park 9526 West Irving Park Road Schiller Park, IL 60176 Ms. Joyce Stupegia Village President Village of Villa Park 20 South Ardmore Avenue Villa Park, IL 60181

Ms. Rosemarie Andolino Executive Director O'Hare Modernization Program P.O. Box 66848 Chicago, IL 60666 Mr. David Niemeyer City Manager City of Des Plaines 1420 Miner Street Des Plaines, IL 60016 Mr. Thomas P. Borchert City Manager City of Elmhurst 209 North York Street Elmhurst, IL 60126

Ms. Joanne Floistad City Clerk City of Northlake 55 East North Avenue Northlake, IL 60164

Mr. Tim Schuenke City Manager City of Park Ridge 505 Butler Place Park Ridge, IL 60068

Mr. Thomas M. Melena City Manager City of Rolling Meadows 3600 Kirchoff Road Rolling Meadows, IL 60008 Mr. Frank Williams City Manager City of Wood Dale 404 North Wood Dale Road Wood Dale, IL 60191

Alderman Nunzio Pulice City of Wood Dale 404 North Wood Dale Road Wood Dale, IL 60191

Alderman Christine Winger City of Wood Dale 404 North Wood Dale Road Wood Dale, IL 60191

Mr. Jerry Stoudt Park District President City of Wood Dale 404 North Wood Dale Road Wood Dale, IL 60191

Mr. Joseph B. Block, Jr. Village Manager Village of Addison One Friendship Plaza Addison, IL 60101 Mr. William Dixon Village Manager Village of Arlington Heights 33 S. Arlington Heights Road Arlington Heights, IL 60005 Mr. James Johnson Village Manager Village of Bensenville 12 South Center Street Bensenville, IL 60106

Mr. Steve Marshall Assistant Village Manager of Community Development Village of Bensenville 12 South. Center Court Bensenville, IL 60106 Mr. Paul Quinn Director of Public Works Village of Bensenville 12 South Center Street Bensenville, IL 60106

Ms. Beth Hibner Economic Development Planner Village of Bensenville 12 South Center Street Bensenville, IL 60106

Mr. Henry Madziara Trustee Village of Bensenville 12 South Center Street Bensenville, IL 60106

Mr John Williams Trustee Village of Bensenville 12 South Center Street Bensenville, IL 60106 Mr. Lawrence Dire Village Administrator Village of Berkeley 5819 Electric Avenue Berkeley, IL 60163

Mr. Daniel C. Wennerholm Village Administrator Village of Bloomingdale 201 South Bloomingdale Road Bloomingdale, IL 60108

Mr. Raymond R. Rummel Village Manager Village of Elk Grove Village 901 Wellington Avenue Elk Grove, IL 60007 Ms. Susan Szymanski Village Clerk Village of Franklin Park 9500 West Belmont Avenue Franklin Park, IL 60131 Mr. Russell F. Wajda Village Administrator Village of Hillside 425 Hillside Avenue Hillside, IL 60521

Ms. David C. Williams Village Administrator Village of Itasca 550 West Irving Park Road Itasca, IL 60143

Ms. John Gregor Comptroller Village of Melrose Park 1000 North 25th Avenue Melrose Park, IL 60160

Ms. Michael E, Janonis Village Manager Village of Mount Prospect 50 South Emerson Street Mount Prospect, IL 60056 Mr. Judith Dunne Bernardi City Clerk Village of Norridge 4000 North Olcott Avenue Norridge, IL 60706

Mr. Jeffrey D. O'Dell Village Administrator Village of Roselle 31 South Prospect Street Roselle, IL 60172 Ms. Rosalie Lennstrom Village Clerk Village of Rosemont 9501 West Devon Avenue Rosemont, IL 60018

Mr. Ken Fritz Village Manager Village of Schaumburg 101 Schaumburg Court Schaumburg, IL 60193

Mr. Kevin Barr Village Manager Village of Schiller Park 9526 Irving Park Road Schiller Park, IL 60176 Mr. Robert Niemann Village Manager Village of Villa Park 20 South Ardmore Avenue Villa Park, IL 60181

Ms. Suzanne Malec-McKenna Deputy Commissioner of Natural Resources and Water Quality City of Chicago Department of Environment 30 N. LaSalle Street Chicago, IL 60602

Mr. Thomas Byrne Commissioner, City of Chicago Department of Transportation 30 N. LaSalle Street, Suite 1100 Chicago, IL 60602

Mr. Charles F. Tokarski, P.E. County Engineer DuPage County Division of Transportation 423 N. County Farm Rd. Wheaton, IL 60187

Mr. John Loper Transportation Planning Coordinator DuPage County 422 N. County Farm Rd. Wheaton, IL 60187 Mr. James Plumb Highway Commissioner Bloomingdale Township 6N030 Rosedale Bloomingdale, IL 60108

Ms. Nuria I. Fernandez Commissioner, City of Chicago Department of Aviation Chicago O'Hare International Airport, Terminal @, Mezzanine Post Office Box 66142 Chicago, IL 60666

Mr. Ted Georges Assistant Superintendent Cook County Highway Department 69 W. Washington St., RM 2300 Chicago, IL 60602

Mr. John P. Kos, P.E. Director of Transportation DuPage County Division of Transportation 422 N. County Farm Rd. Wheaton, IL 60187

Mr. Thomas Cuculich Department of Economic Development and Planning DuPage County 421 N. County Farm Road Wheaton, IL 60187 Mr. Anthony Charlton Storm Water & Environmental Concerns DuPage County 421 County Farm Road Wheaton, IL 60187

Mr. Mark Avery DuPage County 421 County Farm Road Wheaton, IL 60187 November 14, 2007

«Address_Title» «First_Name» «Initial» «Last_Name» «Title»
«Agency»
«Address_2»
«Address»
«City», «State» «Zip code»

RE: Elgin O'Hare - West Bypass; Cook and DuPage Counties

Dear «Salutation» «Last Name»:

The Federal Highway Administration (FHWA), in cooperation with the Illinois Department of Transportation (IDOT), is initiating an Environmental Impact Statement (EIS) for the Elgin O'Hare - West Bypass. The project study area covers approximately 50 square miles and is bounded by I-90 to the north, I-290 to the west and south and I-294 to the east. The area is a major transportation hub of regional and national significance, including O'Hare International Airport, the Bensenville Railroad Yard, and five intersecting interstate facilities (I-355, I-190, I-90, I-294 and I-290).

The FHWA and IDOT are using a tiered Environmental Impact Statement (EIS) approach in this study. Tier One will include an evaluation of transportation system needs across the entire study area as well as the development and evaluation of multimodal system alternatives. A travel demand model and a Geographic Information System (GIS) database will be the primary technical tools used to identify transportation system needs and potential environmental impacts during the Tier One study.

The outcome of the Tier One EIS is expected to be the identification of a preferred transportation system alternative(s). Tier Two environmental studies would focus on detailed environmental analyses for individual projects within the preferred transportation system alternative(s) that have independent utility.

The FHWA and IDOT, as joint lead agencies for this project, are responsible for identifying State and local agencies, municipalities and other entities that may have an interest in the project and inviting those entities to be Participating Agencies.

Your agency has been identified as one that may have an interest in this project, because of your jurisdiction or authority with respect to the project; accordingly, you are being extended this invitation to become actively involved as a Participating Agency. This designation does not imply that your agency either supports the proposal or has any special expertise with respect to evaluation of the project.

«Address_Title» «First_Name» «Initial» «Last_Name» November 14, 2007 Page Two

As a Participating Agency and pursuant to Section 6002 of the Safe, Accountable, Flexible, Efficient Transportation Equity Act,-a Legacy for Users (SAFETEA-LU), you will be afforded the opportunity to be involved in important aspects of the planning process including:

- Early identification of any issues of concern regarding the project's potential environmental or socioeconomic impacts;
- Providing input to the project's Purpose and Need;
- Providing input to the alternative development and evaluation process, and
- Review and comment on other items such as level of detail of study, methodologies for alternative development and analysis, and environmental impact analysis.

Attached as a third page to this letter, you will find a form that will allow you to check a response to either accept or decline the offer to become a Participating Agency. Please check the response that is appropriate for you and return this form to IDOT using the enclosed self addressed, stamped envelope prior to December 14, 2007.

Please note that non-federal agencies must formally accept the invitation in order to be considered as a Participating Agency. If your agency declines to be a Participating Agency, the response should state your reason for declining the invitation. If you choose not to be a Participating Agency, your comments regarding the process may be recorded through available public/stakeholder involvement venues, e.g. Corridor Planning Group, Task Forces, Public Meetings, etc. See the attachment for further definition of the role of a Participating Agency.

If you have any questions or would like to discuss in more detail the project or our agencies' respective roles and responsibilities during the preparation of this EIS, please contact Peter E. Harmet, P.E., Bureau Chief of Programming at (847) 705-4393.

Thank you for your cooperation and interest in this project.

Very truly yours,

Diane M. O'Keefe, P.E. Deputy Director of Highways, Region One Engineer

Attachment

cc: «CC name», «Title1»

«Address_Title» «First_Name» «Initial» «Last_Name» November 14, 2007 Page Three

PARTICIPATING AGENCY RESPONSE

Accept		
Do Not	ot Accept:	
	Reason(s) for not accepting:	
ignatu	ture:	
itle:		
Date:		

Attachment

Role of Participating Agencies

The recent Federal transportation legislation (SAFETEA-LU, 2005) expanded participation in federally funded transportation projects for non-federal agencies with the provision of a "Participating Agency" status. The intent was to broaden formal participation to agencies that have a genuine interest in the project. For the Elgin O'Hare – West Bypass study, this means cities, villages, townships, counties, and others that would be potentially affected by transportation improvements.

IDOT has extended your agency an opportunity to serve as a "Participating Agency". This is a formal designation that affords you access to the study process; to provide input on key matters early in the process, and to review and comment on outputs from the process. There is an expectation that goes with the status of a "Participating Agency" and that will be your involvement on key matters to ensure timely input and timely decisions that reflects that input. These key milestones are:

- Project Purpose and Need
- Study Methods to be used in the Evaluation
- Alternative Development and Evaluation
- Identification of the Preferred Alternative

IDOT encourages agencies to become participating agencies and to become actively involved with this study. However, you may choose to decline the invitation, and take part in the study process as a non-participating agency. Whereas, your role would be less formalized, you would still have the opportunity to provide input and review project materials through the established public involvement process. For those who are a member of the CPG, regular opportunities for input and review will be provided through that mechanism as well.

Ms. Kathryn J. Cermak-Durante Township Supervisor/Treasurer Addison Township 401 North Addison Road Addison, IL 60101

Ms. Nanci Vanderweel Township Supervisor Elk Grove Township 215 Fleetwood Lane Elk Grove Village, IL 60007

Ms. Carol Teschky Township Supervisor Maine Township 1700 Ballard Road Park Ridge, IL 60068

Ms. Kathy M. Ryan Township Supervisor Proviso Township 2131 Roosevelt Road Broadview, IL 60153

Mr. John W. Valle Township Supervisor York Township 1502 South Meyers Road Lombard, IL 60148 Mr. Edward Levato Township Supervisor Bloomingdale Township 123 North Rosedale Avenue Bloomingdale, IL 60108

Mr. Bradley A. Stephens Township Supervisor Leyden Township 2501 N. Mannheim Road Franklin Park, IL 60131

Mr. Thomas E. Lupo Township Supervisor Norwood Park Township 7833 West Lawrence Avenue Norridge, IL 60656

Ms. Mary Wroblewski Township Supervisor Schaumburg Township One Illinois Blvd. Hoffman Estates, IL 60194

The Honorable Anthony W. Arredia Mayor City of Des Plaines 1420 Miner Street/Northwest Highway Des Plaines, IL 60016 The Honorable Thomas D. Marcucci Mayor City of Elmhurst 209 North York Street Elmhurst, IL 60126 The Honorable Jeffrey T. Sherwin Mayor City of Northlake 55 East North Avenue Northlake, IL 60164

The Honorable Howard Frimark Mayor City of Park Ridge 505 Butler Place Park Ridge, IL 60068 The Honorable Kenneth A. Nelson Mayor City of Rolling Meadows 3600 Kirchoff Road Rolling Meadows, IL 60008

The Honorable Kenneth P. Johnson Mayor City of Wood Dale 404 North Wood Dale Road Wood Dale, IL 60191 The Honorable Larry Hartwig Mayor Village of Addison One Friendship Plaza Addison, IL 60101

The Honorable Arlene Mulder Mayor Village of Arlington Heights 33 S. Arlington Heights Roads Arlington Heights, IL 60005

Mr. John C. Geils Village President Village of Bensenville 12 South Center Street Bensenville, IL 60106

Mr. Michael A. Esposito Village President Village of Berkeley 5819 Electric Avenue Berkeley, IL 60163 The Honorable Robert G. Iden Mayor Village of Bloomingdale 201 South Bloomingdale Road Bloomingdale, IL 60108 The Honorable Craig B. Johnson Mayor Village of Elk Grove Village 901 Wellington Avenue Elk Grove, IL 60007 Mr. Daniel B. Pritchett Village President Village of Franklin Park 9500 West Belmont Avenue Franklin Park, IL 60131

Mr. David Hough Comptroller Village of Franklin Park 9500 West Belmont Avenue Franklin Park, IL 60131 Mr. Joseph T. Tamburino Village President Village of Hillside 425 Hillside Avenue Hillside, IL 60521

Ms. Gigi Gruber Village President Village of Itasca 550 West Irving Park Road Itasca, IL 60143 The Honorable Ronald M. Serpico, Sr. Mayor Village of Melrose Park 1000 North 25th Avenue Melrose Park, IL 60160

The Honorable Irvana K. Wilks Mayor Village of Mount Prospect 50 South Emerson Street Mount Prospect, IL 60056

Mr. Earl J. Field Village President Village of Norridge 4000 North Olcott Avenue Norridge, IL 60706

The Honorable Gayle A. Smolinski Mayor Village of Roselle 31 South Prospect Street Roselle, IL 60172

The Honorable Bradley Stephens Mayor Village of Rosemont 9501 West Devon Avenue Rosemont, IL 60018 Mr. Al Larson Village President Village of Schaumburg 101 Schaumburg Court Schaumburg, IL 60193 Ms. Anna Montana Village President Village of Schiller Park 9526 West Irving Park Road Schiller Park, IL 60176

Ms. Joyce Stupegia Village President Village of Villa Park 20 South Ardmore Avenue Villa Park, IL 60181 The Honorable Irvana K. Wilks Mayor Village of Mount Prospect 50 South Emerson Street Mount Prospect, IL 60056

Mr. Randy Blankenhorn Director Chicago Metropolitan Agency for Planning Sears Tower, Suite 800 233 S. Wacker Dr. Chicago, IL 60606

Mr. Todd H. Stroger President of the Cook County Board of Commissioners Cook County 118 N. Clark St., RM 537 Chicago, IL 60602

Mr. Rupert Graham, Jr., P.E. Superintendent of Highways Cook CountyHighway Department 69 W. Washington St., RM 2300 Chicago, IL 60602

Mr. Robert J. Schillerstrom Chairman of the Board DuPage County 421 N. County Farm Rd. Wheaton, IL 60187

Mr. John P. Kos, P.E. Director of Transportation DuPage County Division of Transportation 422 N. County Farm Rd. Wheaton, IL 60187

Mr. Charles F. Tokarski, P.E. County Engineer DuPage County Division of Transportation 423 N. County Farm Rd. Wheaton, IL 60187 Mr. D. "Dewey" Pierotti, Jr. President DuPage County Forest Preserve District 3 S. 580 Naperville Rd. Wheaton, IL 60187 Mr. Warren Goetsch Division Manager Illinois Department of Agriculture State Fairgrounds 111 Dept. of Agriculture Springfield, IL 62794

Ms. Anne Haaker Deputy State Historic Preservation Officer Illinois Historic Preservation Agency #1 Old State Capitol Plaza Springfield, IL 62701 Mr. William Gradle State Conservationalist Illinois Natural Resources Conservation Service 2118 W. Park Ct. Champaign, IL 61821

Mr. Jeffrey Dailey Illinois State Toll Highway Authority 2700 Ogden Ave. Downers Grove, IL 60516 Ms. Kelsey Musich Resource Conservationalist Kane-DuPage Soil & Water Conservation District 2315 Dean St., Suite 100 St. Charles, IL 60175

Ms. Carole Doris Chairman Metra 547 W. Jackson Blvd., FL 13th Chicago, IL 60661

Mr. Jim Reilly Chairman Regional Transportation Authority 175 W. Jackson Blvd., Suite 1550 Chicago, IL 60604

Mr. Rick McAndless Resource Conservationalist North Cook County Soil & Water Conservation District Steamwood, IL 60107 Mr. Richard Kwasneski Chairman Pace Suburban Bus Service 550 W. Algonquin Rd. Arlington Heights, IL 60005 Ms. Rosemarie Andolino Executive Director O'Hare Modernization Program P.O. Box 66848 Chicago, IL 60666 Ms. Sonja Peters Highway Commissioner Addison Township 411 West Potter Street Wood Dale, IL 60191

Mr. Charles Serchuk Highway Commissioner Elk Grove Township 2400 South Arlington Heights Arlington Heights, 1L 60005

Mr. Robert Provenzano Highway Commissioner Maine Township 1387 Redeker Road Des Plaines, IL 60016

Mr. Richard Schroeder Highway Commissioner York Township 19W475 Roosevelt Road Lombard, IL 60148

Mr. Thomas P. Borchert City Manager City of Elmhurst 209 North York Street Elmhurst, IL 60126 Mr. James Plumb Highway Commissioner Bloomingdale Township 6N030 Rosedale Bloomingdale, IL 60108

Mr. Vincent S. Fiorito Highway Commissioner Leyden Township 2501 N. Mannheim Road Franklin Park, IL 60131

Mr. Larry Rogawski Highway Commissioner Norwood Park Township 7833 West Lawrence Avenue Norridge, IL 60656

Mr. David Niemeyer City Manager City of Des Plaines 1420 Miner Street Des Plaines, IL 60016

Ms. Joanne Floistad City Clerk City of Northlake 55 East North Avenue Northlake, IL 60164 Mr. Tim Schuenke City Manager City of Park Ridge 505 Butler Place Park Ridge, IL 60068

Mr. Frank Williams City Manager City of Wood Dale 404 North Wood Dale Road Wood Dale, IL 60191

Mr. William Dixon Village Manager Village of Arlington Heights 33 S. Arlington Heights Road Arlington Heights, IL 60005

Mr. Lawrence Dire Village Administrator Village of Berkeley 5819 Electric Avenue Berkeley, IL 60163

Mr. Raymond R. Rummel Village Manager Village of Elk Grove Village 901 Wellington Avenue Elk Grove, IL 60007 Mr. Thomas M. Melena City Manager City of Rolling Meadows 3600 Kirchoff Road Rolling Meadows, IL 60008

Mr. Joseph B. Block, Jr. Village Manager Village of Addison One Friendship Plaza Addison, IL 60101

Mr. James Johnson Village Manager Village of Bensenville 12 South Center Street Bensenville, IL 60106

Mr. Daniel C. Wennerholm Village Administrator Village of Bloomingdale 201 South Bloomingdale Road Bloomingdale, IL 60108

Mr. Russell F. Wajda Village Administrator Village of Hillside 425 Hillside Avenue Hillside, IL 60521 Ms. David C. Williams Village Administrator Village of Itasca 550 West Irving Park Road Itasca, IL 60143

Ms. Michael E. Janonis Village Manager Village of Mount Prospect 50 South Emerson Street Mount Prospect, IL 60056

Mr. Jeffrey D. O'Dell Village Administrator Village of Roselle 31 South Prospect Street Roselle, IL 60172

Mr. Ken Fritz Village Manager Village of Schaumburg 101 Schaumburg Court Schaumburg, IL 60193

Mr. Robert Niemann Village Manager Village of Villa Park 20 South Ardmore Avenue Villa Park, IL 60181 Ms. John Gregor Comptroller Village of Melrose Park 1000 North 25th Avenue Melrose Park, IL 60160

Mr. Judith Dunne Bernardi City Clerk Village of Norridge 4000 North Olcott Avenue Norridge, IL 60706

Ms. Rosalie Lennstrom Village Clerk Village of Rosemont 9501 West Devon Avenue Rosemont, IL 60018

Mr. Kevin Barr Village Manager Village of Schiller Park 9526 Irving Park Road Schiller Park, IL 60176

Mr. Don Kopec Deputy Director for Programming and Operations Chicago Metropolitan Agency for Planning Sears Tower, Suite 800 233 S. Wacker Dr. Chicago, IL 60606 Mr. Rupert Graham, Jr., P.E. Superintendent of Highways Cook County Highway Department 69 W. Washington St., RM 2300 Chicago, IL 60602

Mr. Bill Lenski Regional Transportation Authority 175 W. Jackson Blvd., Suite 1550 Chicago, IL 60604

Mr. Thomas Byrne Commissioner Department of Transportation 30 N LaSalle Street, Suite 1100 Chicago, IL 60602 Mr. John P. Kos, P.E. Director of Transportation DuPage County Division of Transportation 422 N. County Farm Rd. Wheaton, IL 60187

Ms. Nuria I. Fernandez Commissioner Department of Aviation P.O. Box 66142 Chicago, IL 60666

Ms Michelle Ryan Regional Transportation Authority 175 W. Jackson Blvd., Suite 1550 Chicago, IL 60604

Participating Agencies Responses

Agency Name	Requested Role	Agency Response
Village of Addison	Participating agency	Accepted
Village of Arlington Heights	Participating agency	Accepted
Bloomingdale Township	Participating agency	Accepted
City of Chicago	Participating agency	Accepted
City of Des Plaines	Participating agency	Accepted
Elk Grove Village	Participating agency	Accepted
City of Elmhurst	Participating agency	Accepted
Village of Hillside	Participating agency	Accepted
Village of Itasca	Participating agency	Accepted
Village of Hanover Park	Participating Agency	Accepted
Village of Hoffman Estates	Participating Agency	Accepted
Village of Mount Prospect	Participating agency	Accepted
Chicago Metropolitan Agency for Planning	Participating agency	Accepted
DuPage County	Participating agency	Accepted
DuPage Forest Preserve District	Participating agency	Accepted
Metra	Participating agency	Accepted
Pace Suburban Bus Service	Participating agency	Accepted
Illinois Historic Preservation Agency	Participating agency	Accepted
Village of Schaumburg	Participating agency	Accepted
City of Northlake	Participating agency	Accepted
City of Rolling Meadows	Participating agency	Accepted
Illinois Department of Agriculture	Participating agency	Declined
Illinois Natural Resources Conservation Service	Participating agency	Declined
Elk Grove Township	Participating agency	Declined
Maine Township	Participating agency	Declined
Village of Melrose Park	Participating agency	Declined
Village of Roselle	Participating agency	Declined
Village of Berkeley	Participating agency	Declined

Participating Agencies Responses

Agency Name	Requested Role	Agency Response
Illinois Environmental Protection Agency	Participating agency	No Response (Per SAFETEA-LU: by not responding, considered to have declined)
Illinois State Toll Highway Authority	Participating agency	No Response (Per SAFETEA-LU: by not responding, considered to have declined)
Cook County	Participating agency	No Response (Per SAFETEA-LU: by not responding, considered to have declined)
Kane-DuPage Soil & Water Conservation District	Participating agency	No Response (Per SAFETEA-LU: by not responding, considered to have declined)
North Cook County Soil & Water Conservation District	Participating agency	No Response (Per SAFETEA-LU: by not responding, considered to have declined)
Regional Transportation Authority	Participating agency	No Response (Per SAFETEA-LU: by not responding, considered to have declined)
Chicago Transit Authority	Participating agency	No Response (Per SAFETEA-LU: by not responding, considered to have declined)
Addison Township	Participating agency	No Response (Per SAFETEA-LU: by not responding, considered to have declined)
Village of Bensenville	Participating agency	No Response (Per SAFETEA-LU: by not responding, considered to have declined)
Village of Bloomingdale	Participating agency	No Response (Per SAFETEA-LU: by not responding, considered to have declined)
Village of Franklin Park	Participating agency	No Response (Per SAFETEA-LU: by not responding, considered to have declined)
Hanover Township	Participating agency	No Response (Per SAFETEA-LU: by not responding, considered to have declined)
Leyden Township	Participating agency	No Response (Per SAFETEA-LU: by not responding, considered to have declined)
Village of Norridge	Participating agency	No Response (Per SAFETEA-LU: by not responding, considered to have declined)
Norwood Park Township	Participating agency	No Response (Per SAFETEA-LU: by not responding, considered to have declined)
City of Park Ridge	Participating agency	No Response (Per SAFETEA-LU: by not responding, considered to have declined)
Proviso Township	Participating agency	No Response (Per SAFETEA-LU: by not responding, considered to have declined)
Village of Rosemont	Participating agency	No Response (Per SAFETEA-LU: by not responding, considered to have declined)
Schaumburg Township	Participating agency	No Response (Per SAFETEA-LU: by not responding, considered to have declined)
Village of Schiller Park	Participating agency	No Response (Per SAFETEA-LU: by not responding, considered to have declined)

Participating Agencies Responses

Agency Name	Requested Role	Agency Response
Village of Villa Park	Participating agency	No Response (Per SAFETEA-LU: by not responding, considered to have declined)
City of Wood Dale	Participating agency	No Response (Per SAFETEA-LU: by not responding, considered to have declined)
York Township	Participating agency	No Response (Per SAFETEA-LU: by not responding, considered to have declined)
Winnebago Tribe of Nebraska	Participating agency	No Response (Per SAFETEA-LU: by not responding, considered to have declined)
Sac and Fox Nation of Missouri	Participating agency	No Response (Per SAFETEA-LU: by not responding, considered to have declined)
Hannahville Indian Community	Participating agency	No Response (Per SAFETEA-LU: by not responding, considered to have declined)
Prairie Band of Potawatomi	Participating agency	No Response (Per SAFETEA-LU: by not responding, considered to have declined)
Sac and Fox Tribe of the Mississippi in Iowa	Participating agency	No Response (Per SAFETEA-LU: by not responding, considered to have declined)
Ho-Chunk Nation of Wisconsin	Participating agency	No Response (Per SAFETEA-LU: by not responding, considered to have declined)
The Peoria Tribe of Indians of Oklahoma	Participating agency	No Response (Per SAFETEA-LU: by not responding, considered to have declined)
Pokagon Band of Potawatomi Indians	Participating agency	No Response (Per SAFETEA-LU: by not responding, considered to have declined)



ILLINOIS ENVIRONMENTAL PROTECTION AGENCY

1021 North Grand Avenue East, P.O. Box 19276, Springfield, Illinois 62794-9276 – (217) 782-3397 JAMES R. THOMPSON CENTER, 100 WEST RANDOLPH, SUITE 11-300, CHICAGO, IL 60601 - (312) 814-6026

ROD R. BLAGOJEVICH, GOVERNOR

DOUGLAS P. SCOTT, DIRECTOR

217-782-0547

November 29, 2007

Ms. Diane M. O'Keefe, P.E. Illinois Department of Transportation Division of Highways/Region One/District One 201 West Center Court Schaumburg, Illinois 60196-1096

Dear Ms. O'Keefe:

Thank you for the opportunity to review the proposed project for the Elgin O'Hare-West Bypass Project, Phase I, in Cook and DuPage Counties.

The Agency has no objections to the project; however a construction site activities stormwater NPDES permit will be required from the Division of Water Pollution Control. For further information or if you have questions, please contact Al Keller at 217-782-0610.

Solid and hazardous waste must be properly disposed of or recycled.

If you have need for an Environmental Review in the future, please submit your information to: Illinois Environmental Protection Agency, Deputy Director's Office/MC #1, PO Box 19276, Springfield, Illinois 62794-9276, ATTN: DiAnne Schuerman

Sincerely,

Bernard P. Killian

Bernard P. Killiam

Deputy Director





 Applicant:
 Larry Martin
 IDNR Project #:
 0806296

 Contact:
 Larry Martin
 Alternate #:
 0804892

 Address:
 8501 W. Higgins Road
 Date:
 11/30/2007

Chicago, IL 60631

Project: Elgin O'Hare West By-Pass (EOWB)

Address: 1000 Thorndale Avenue, Bensenville, Bensenville

Description: involves the evaluations of transportation needs and system alternatives within a study area roughly

bounded with a 2-mile buffer outside of I-90 to the north, I-290

to the west and to the south, and I-294 to the east.

Natural Resource Review Results

Consultation for Endangered Species Protection and Natural Areas Preservation (Part 1075)

The Illinois Natural Heritage Database shows the following protected resources may be in the vicinity of the project location:

Busse Woods INAI Site

East Branch Marsh INAI Site

Fischer Woods INAI Site

Schiller Woods Prairie INAI Site

Songbird Slough INAI Site

Swift Road Meadow INAI Site

Wgn Marsh INAI Site

Wood Dale Grove INAI Site

Busse Forest Nature Preserve

Alkali Bulrush (Bolboschoenus maritimus)

Black-Crowned Night Heron (Nycticorax nycticorax)

Blanding'S Turtle (Emydoidea blandingii)

Buffalo Clover (Trifolium reflexum)

Common Moorhen (Gallinula chloropus)

Common Moorhen (Gallinula chloropus)

Downy Solomon'S Seal (Polygonatum pubescens)

Dwarf Raspberry (Rubus pubescens)

Dwarf Raspberry (Rubus pubescens)

Ear-Leafed Foxglove (Tomanthera auriculata)

Eastern Prairie Fringed Orchid (Platanthera leucophaea)

Eastern Prairie Fringed Orchid (Platanthera leucophaea)

Kirtland'S Snake (Clonophis kirtlandi)

Least Bittern (Ixobrychus exilis)

Marsh Speedwell (Veronica scutellata)

Marsh Speedwell (Veronica scutellata)

Northern Grape Fern (Botrychium multifidum)

Pretty Sedge (Carex woodii)

Purple Fringed Orchid (Platanthera psycodes)

Sedge (Carex bromoides)

Small Sundrops (Oenothera perennis)

Small Sundrops (Oenothera perennis)

Spotted Coral-Root Orchid (Corallorhiza maculata)

Star-Flower (Trientalis borealis)

Tuckermani'S Sedge (Carex tuckermani)

Tuckermani'S Sedge (Carex tuckermani)

White Lady'S Slipper (Cypripedium candidum)

Yellow-Headed Blackbird (Xanthocephalus xanthocephalus)

Yellow-Headed Blackbird (Xanthocephalus xanthocephalus)

Yellow-Headed Blackbird (Xanthocephalus xanthocephalus)

Wetland Review (Part 1090)

The National Wetlands Inventory shows wetlands within 250 feet of the project location.

An IDNR staff member will evaluate this information and contact you within 30 days to request additional information or to terminate consultation if adverse effects are unlikely.

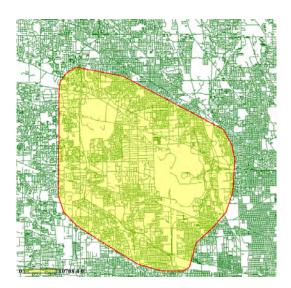
Location

The applicant is responsible for the accuracy of the location submitted for the project.

County: Cook

Township, Range, Section:

rownsinp, range, de	Clion.
39N, 12E, 5	39N, 12E, 6
39N, 12E, 7	39N, 12E, 8
40N, 12E, 2	40N, 12E, 3
40N, 12E, 4	40N, 12E, 5
40N, 12E, 6	40N, 12E, 7
40N, 12E, 8	40N, 12E, 9
40N, 12E, 10	40N, 12E, 11
40N, 12E, 14	40N, 12E, 15
40N, 12E, 16	40N, 12E, 17
40N, 12E, 18	40N, 12E, 19
40N, 12E, 20	40N, 12E, 21
40N, 12E, 22	40N, 12E, 27
40N. 12E. 28	40N, 12E, 29



Page 2 of 5

40N, 12E, 30 40N, 12E, 32 41N, 10E, 1 41N, 10E, 13 41N, 10E, 23 41N, 10E, 25 41N, 10E, 35 41N, 11E, 4 41N, 11E, 6 41N, 11E, 10 41N, 11E, 10 41N, 11E, 12 41N, 11E, 14 41N, 11E, 16 41N, 11E, 18 41N, 11E, 20 41N, 11E, 22 41N, 11E, 22 41N, 11E, 22 41N, 11E, 28 41N, 11E, 30	40N, 12E, 31 40N, 12E, 33 41N, 10E, 2 41N, 10E, 12 41N, 10E, 24 41N, 10E, 26 41N, 10E, 36 41N, 11E, 5 41N, 11E, 7 41N, 11E, 11 41N, 11E, 11 41N, 11E, 13 41N, 11E, 15 41N, 11E, 15 41N, 11E, 15 41N, 11E, 21 41N, 11E, 21 41N, 11E, 22 41N, 11E, 23 41N, 11E, 25 41N, 11E, 29 41N, 11E, 29 41N, 11E, 31
41N, 11E, 32	41N, 11E, 33
41N, 11E, 34	41N, 11E, 35
41N, 11E, 36	41N, 12E, 17
41N, 12E, 18	41N, 12E, 19
41N, 12E, 20 41N, 12E, 22	41N, 12E, 21 41N, 12E, 27
41N, 12E, 22 41N, 12E, 28	41N, 12E, 29
41N, 12E, 30	41N, 12E, 31
41N, 12E, 32	41N, 12E, 33
41N, 12E, 34	41N, 12E, 35
42N, 10E, 34	42N, 10E, 35
42N, 10E, 36	42N, 11E, 31
42N, 11E, 32	42N, 11E, 33
County: Dupage	
Township, Range,	Section:
39N, 11E, 1	39N, 11E, 2
39N, 11E, 3	40N, 10E, 1 40N, 10E, 11
40N, 10E, 2	40N, 10E, 11
40N, 10E, 12	40N, 10E, 13
40N, 10E, 14 40N, 10E, 24	40N, 10E, 23 40N, 10E, 25
40N, 10E, 24 40N, 11E, 1	40N, 10E, 25
40N, 11E, 1	40N, 11E, 2 40N 11F 4
40N, 11E, 5	40N, 11E, 2 40N, 11E, 4 40N, 11E, 6 40N, 11E, 8
40N, 11E, 7	40N, 11E, 8
40N, 11E, 9	40N, 11E, 10
40N, 11E, 11	40N, 11E, 12

40N, 11E, 13	40N, 11E, 14
40N, 11E, 15	40N, 11E, 16
40N, 11E, 17	40N, 11E, 18
40N, 11E, 19	40N, 11E, 20
40N, 11E, 21	40N, 11E, 22
40N, 11E, 23	40N, 11E, 24
40N, 11E, 25	40N, 11E, 26
40N, 11E, 27	40N, 11E, 28
40N, 11E, 29	40N, 11E, 30
40N, 11E, 32	40N, 11E, 33
40N, 11E, 34	40N, 11E, 35
40N, 11E, 36	

IL Department of Natural Resources Contact

Steve Hamer
217-785-5500
Division of Ecosystems & Environment

Local or State Government Jurisdiction Illinois Department of Transportation John Baczek 201 West Center Court Schaumburg, Illinois 60196-1096

Disclaimer

The Illinois Natural Heritage Database cannot provide a conclusive statement on the presence, absence, or condition of natural resources in Illinois. This review reflects the information existing in the Database at the time of this inquiry, and should not be regarded as a final statement on the site being considered, nor should it be a substitute for detailed site surveys or field surveys required for environmental assessments. If additional protected resources are encountered during the project's implementation, compliance with applicable statutes and regulations is required.

Terms of Use

By using this website, you acknowledge that you have read and agree to these terms. These terms may be revised by IDNR as necessary. If you continue to use the EcoCAT application after we post changes to these terms, it will mean that you accept such changes. If at any time you do not accept the Terms of Use, you may not continue to use the website.

- 1. The IDNR EcoCAT website was developed so that units of local government, state agencies and the public could request information or begin natural resource consultations on-line for the Illinois Endangered Species Protection Act, Illinois Natural Areas Preservation Act, and Illinois Interagency Wetland Policy Act. EcoCAT uses databases, Geographic Information System mapping, and a set of programmed decision rules to determine if proposed actions are in the vicinity of protected natural resources. By indicating your agreement to the Terms of Use for this application, you warrant that you will not use this web site for any other purpose.
- 2. Unauthorized attempts to upload, download, or change information on this website are strictly prohibited and may be punishable under the Computer Fraud and Abuse Act of 1986 and/or the National Information Infrastructure Protection Act.
- 3. IDNR reserves the right to enhance, modify, alter, or suspend the website at any time without notice, or to terminate or restrict access.

Security

EcoCAT operates on a state of Illinois computer system. We may use software to monitor traffic and to identify unauthorized attempts to upload, download, or change information, to cause harm or otherwise to damage this site. Unauthorized attempts to upload, download, or change information on this server is strictly prohibited by law. Unauthorized use, tampering with or modification of this system, including supporting hardware or software, may subject the violator to criminal and civil penalties. In the event of unauthorized intrusion, all relevant information regarding possible violation of law may be provided to law enforcement officials.

Privacy

EcoCAT generates a public record subject to disclosure under the Freedom of Information Act. Otherwise, IDNR uses the information submitted to EcoCAT solely for internal tracking purposes.

Rod R. Blagojevich, Governor

Sam Flood, Acting Director

One Natural Resources Way • Springfield, Illinois 62702-1271 http://dnr.state.il.us

December 3, 2007

Mr. Larry Martin, Project Manager CH2MHill Consultants 8501 West Higgins Road Chicago, Illinois 60631 RE: Elgin O'Hare West By-Pass IDNR Proj. No. 0806296

Dear Mr. Martin:

This letter is in response to the above referenced project that was screened through the Illinois Department of Natural Resources Eco-CAT review tool.

Based on further review of resources in the vicinity of the project, the need for resource surveys will need to be done when the study has a more defined corridor for which an alignment would be selected. Currently there are several INAI sites and many listed species in the large study area.

As the project proceeds through the NEPA/404 Merger process, the Illinois Department of Natural Resources will provide input for necessary studies as final alignments are determined.

If you have any questions on the above, please contact me at 217-785-4862.

Sincerely,

Steve Hamer

Transportation Review Program

Division of Environment and Ecosystems

cc: Tom Brooks/IDOT,BDE

File



January 10, 2008

The Honorable Craig B. Johnson Mayor Village of Elk Grove Village 901 Wellington Avenue Elk Grove Village, IL 60007-3499

Dear Mayor Johnson:

Thank you for your letter dated December 14, 2007. It is certainly in both the Department's and the Village's interest to resolve issues as quickly as possible, and my staff will continue to work with you and your community to move the Elgin O'Hare – West Bypass (EO-WB) planning process forward to completion. However, in order to achieve lasting and meaningful results, we will need to follow a planning process that identifies the transportation needs, carefully evaluates a range of alternatives, and seeks broad public input prior to selecting a preferred option. This is not only mandated by the use of Federal funds, it is vitally important to all project Stakeholders that may be impacted by the EO-WB project. As you know, the 300 foot corridor identified in the O'Hare Modernization Plan does not connect to either I-90 or I-294. Therefore, the 300 foot corridor, as a stand alone proposal, does not have logical termini or independent utility. In order to develop a preferred location for the West Bypass, we must examine areas to the north and south of O'Hare Airport, where there are no relatively open 300 foot wide corridors. Given the potential for impacts in these areas, it is essential that a thorough and open process is conducted prior to identifying a preferred alternative.

We will move the planning process forward as expeditiously as possible, and appreciate your participation and patience. If you have any questions or need additional information, please contact me or Ron Krall, Project Manager, at (847) 705-4103.

Very truly yours,

Diane M. O'Keefe, P.E.

Deputy Director of Highways,

Region One Engineer

cc: Raymond R. Rummel, Village Manager

Matthew J. Roan, Deputy Village Manager Alan Boffice, Director of Engineering & Community Development

Board of Trustees

Project and Environmental Studies Elgin O'Hare – West Bypass Cook and DuPage Counties

January 11, 2008

Ms. Cathy Pollack
U.S. Department of the Interior
Fish and Wildlife Service
Chicago Field Office
1250 S. Grove, Suite 103
Barrington, IL 60010

Subject: Elgin O'Hare - West Bypass

Endangered and Threatened Species - Technical Assistance Request

Cook County & DuPage County, Illinois

Dear Ms. Pollack:

We are writing to request Technical Assistance for the above referenced project. Please provide information on the recorded presence of federally listed endangered or threatened species for the study area. Attached please find a site location map and an aerial photograph. The study area extends approximately 2 miles outward from an area generally bounded by Interstate 90 on the north, Interstate 294 on the east, and Interstate 290 on the south and west. Township, Range, Section, Longitude, and Latitude information are included in the Appendix which is also attached to this letter.

The study area, which includes Cook and DuPage Counties and portions of 25 communities, is a regional transportation hub, with one of the nation's busiest airports, multiple interstate highways, transit facilities, and major freight transportation facilities and distribution centers. The area is densely developed with a mix of residential, commercial, and industrial land uses.

Please indicate if the study area has any recorded presence of federally protected species or if any known critical habitat for protected species occurs within the study area vicinity. If any federally protected species or critical habitat exists within the vicinity of the study area, please provide their specific locations, to the extent possible, so that this information can be used for project planning purposes when developing transportation system alternatives and considering potential environmental impacts.

Ms. Cathy Pollack January 11, 2008 Page 2

If you have any questions or need additional information, please contact Ron Krall, Project Manager, at (847) 705-4103.

Very truly yours,

Diane M. O'Keefe, P.E. Deputy Director of Highways, Region One Engineer

Peter E. Harmet, P.E.

Bureau Chief of Programming

Attachments

S:\Gen\WP\p&es\CONSULT\Smith 2007\Fish Wildlife 1 10 08.doc

APPENDIX

Longitude & Latitude 88 3' 42.172" W - 42 5' 6.574" N

88 3' 42.172" W - 41 52' 36.237" N

87 48' 49.113" W - 41 52' 36.237"N

87 48' 49,113" W - 42 5' 6.574" N

Township, Range, & Section

Cook County

Township	Range	Section	Township	Range	Section
39N,	12E,	4	39N,	12E,	5
39N,	12E,	6	39N,	12E,	7
39N,	12E,	8	39N,	12E,	9
39N,	12E, 12E,	17	39N,	12E,	18
40N,	12E,	2	40N,	12E,	3
40N,	12E, 12E,	4	40N,	12E, 12E,	5 5
40N,		. 6			7
	12E,	. 6 8	40N,	12E,	
4ÒN,	12E,		40N,	12E,	9
40N,	12E,	10	40N,	12E,	11
40N,	12E,	14.	40N,	12E,	15
40N,	12E,	16	40N,	12E,	17
40N,	12E,	18	40N,	12E,	19
40N,	12E,	20	40N,	12E,	21
40N,	12E,	22	40N,	12E,	23
40N,	12E,	27	40N,	12E,	28
40N,	12E,	29	40N,	12E,	30
40N,	12E,	31	40N,	12E,	32
40N,	12E,	33	40N,	12E,	34
41N,	10E,	1	41N,	10E,	2
41N,	10E,	3	41N,	10E,	10
41N,	10E,	11	41N,	10E,	12
41N,	10E,	13	41N,	10E,	14
41N,	10E,	15	41N,	10E,	22
41N,	10E,	23	41N,	10E,	24
41N,	10E,	25	41N,	10E, 10E,	26
41N,	10E,	27.	41N,	10E,	34
41N,	10E,	35	41N,	10E,	36
41N,	11E,	4	41N,	11E,	
41N,	11E,	6	41N,	11E,	5 7
41N,	11E,	8	41N, 41N,	11E,	
41N,	11E, 11E,	10		11E,	9
41N,	11E, 11E,	12	41N,	11E,	11
41N,		14	41N,	11E,	13
41N, 41N,	11E,		41N,	11E,	15
41N, 41N,	11E,	16	41N,	11E,	17
	11E,	. 18	41N,	11E,	19
41N,	11E,	20	41N,	11E,	21
41N,	11E,	22	41N,	11E,	23
41N,	11E,	24	41N,	11E,	25
41N,	11E,	26	41N,	11E,	27
41N,	11E,	28	41N,	11E,	29
41N,	11E,	30	41N,	11E,	31
41N,	11E,	32	41N,	11E,	33
41N,	11E,	34	41N,	11E,	35
41N,	11E,	36	41N,	12E,	17
			•	,	• • • • • • • • • • • • • • • • • • • •

, Cook County (continued)

Township	Range	Section	Township	Range	Section
41N,	12E,	18	41N, [′]	12Ĕ,	19
41N,	12E,	20	41N,	12E,	21
41N,	12E,	22	41N,	12E,	26
41N,	12E,	27	41N,	12E,	28
41N,	12E,	29	41N,	12E,	30
41N,	12E,	31	41N,	12E,	32
41N,	12E,	33	41N,	12E,	34
41N,	12E,	35	42N,	10E,	22
42N,	10E,	23	42N,	10E,	25
42N,	10E,	26	42N,	10E.	27
42N,	10E,	28	42N,	10E,	33
42N,	10E,	34	42N,	10E,	35
42N,	10E,	36	42N,	11E,	30
42N,	11E,	31	42N,	11E,	32
42N,	· 11E,	33			

DuPage County

Township	Range	Section:	Township	Range	Section:
39N,	11Ĕ,	1	39N,	11Ĕ,	2
39N,	11E,	3	39N,	11E,	4
39N,	11E,	5	39N,	11E,	10
39N,	11E,	11	39N,	11E,	12
39N,	11E,	13	39N,	11E,	14
40N,	10E,	1	40N,	10E,	2
40N,	10E,	. 3	40N,	10E,	10
40N,	10E,	11	40N,	10E,	12
40N.	10E,	13	40N,	10E,	14
40N,	10E,	15	40N,	10E,	22
40N,	10E,	23	40N,	10E,	24
40N,	10E,	25	40N,	10E,	26
40N	10E,	36	40N,	11E,	. 1
40N,	11E,	2	40N,	11E,	3
40N,	11E,	4	40N,	11E,	5 7
40N,	11E,	6	40N,	11E,	7
40N,	11E,	8	40N,	11E,	9
40N,	11E,	10	40N,	11E,	11
40N,	11E,	12	40N,	11E,	13
40N,	11E,	. 14	40N,	11E,	15
40N,	11E,	16	40N,	11E,	17
40N,	11E,	18	40N,	11E,	19
40N,	11E,	20	40N,	11E,	21
40N,	11E,	22	40N,	11E,	23
40N,	11E,	24	40N,	11E,	25
40N,	11E,	26	40N,	11E,	27
40N,	11E,	28	40N,	11E,	29
40N,	11E,	30	40N,	11E,	31
40N,	11E,	32	40N,	11E,	33
40N,	11E,	34	40N,	11E,	35
40N,	11E,	36			

January 15, 2008

Honorable Claudia "Gigi" Gruber Mayor 550 West Irving Park Road Itasca, Illinois 60143

Dear Mayor Gruber:

Thank you for your recent letter regarding Western Access to O'Hare International Airport.

Our Elgin O'Hare-West Bypass (EO WB) planning process, which was initiated fall 2007, is following our Context Sensitive Solutions policy. We have made a tremendous commitment to seeking early, meaningful and continuous public input to guide our planning efforts. We would like to commend the village for articulating their concerns in writing at this early stage. We will consider them as the planning process moves forward and encourage you to continue to participate in the EO WB study. While we will not have definitive responses to your concerns until the planning process has sufficiently advanced, we offer the following at this time:

<u>Direct Access to Hamilton Lakes</u> — We acknowledge the importance of this property, as well as the access needs associated with it. At this point, we are still seeking input regarding project need and will consider the village's comments in detail during the development and evaluation of alternatives later in the planning process. It is important to note that as members of the Corridor Planning Group and Project Task Forces, there will be numerous opportunities for the village to assist in the development and evaluation of alternatives.

<u>Light Rail</u> — We acknowledge the village's desire for light rail solutions. The project team has committed to developing and evaluating a multi-modal solution that encompasses roadway, rail, bus, bicycle and pedestrian elements.

Access at Rohlwing Road (IL 53) — We acknowledge the village's desire for adequate access at Rohlwing Road. As noted above, we are still seeking input regarding project need and will consider the village's comments in detail during the development and evaluation of alternatives later in the planning process.

Quality of Life and Environmental Considerations — As part of our planning process, we will be seeking to avoid or minimize impacts as a priority. In addition, we will examine a variety of alternatives, and seek input from the communities in terms of benefits and impacts, as well as potential mitigation concepts.

Honorable Claudia Gruber Page Two January 15, 2008

<u>Process and Coordination</u> — The village of Itasca is a key stakeholder, and the department will continue to seek your input through individual meetings with you and your staff, as well as through our established Stakeholder Involvement Program. We would also ask for your continued patience during this planning process, which we believe is structured to methodically address a number of complex issues and conflicting objectives in the study area.

Thank you for your interest in the Illinois transportation system. If you have any questions or need additional information, please contact Diane O'Keefe, Deputy Director of Highways, Region One Engineer, located at 201 West Center Court, Schaumburg, Illinois 60196, or telephone her at (847) 705-4110.

Sincerely,

Milton R. Sees, P.E. Secretary

http://teamco/sites/hwycortracking/document/library2/1/1-69592/doc

Project and Environmental Studies Elgin O'Hare – West Bypass Cook and DuPage Counties

January 31, 2008

Cook County Assessor's Office 118 North Clark Street, Room 312 Chicago, IL 60602 Attn: Chief Legal Counsel

Re: Inter-Agency Agreement between the Cook County Assessor's Office and the Illinois Department of Transportation ("Agency"), dated December 7, 2007

Dear Chief Legal Counsel:

The Illinois Department of Transportation is interested in acquiring GIS data for the Elgin O'Hare – West Bypass Study. This involves the evaluations of transportation needs and system alternatives within a study boundary roughly defined within a two mile buffer outside of 1-90 to the north, 1-290 to the west and south, and 1-294 to the east. A project location map is attached for your reference.

This GIS data will be used as a decision support tool for alternative corridor development and impact assessments. Attached to this letter is a copy of the Cook County Township, Range, and Section information for all the areas in which the GIS data is being sought.

If you have any questions or need additional information, please contact Ron Krall, Project Manager, at (847) 705-4103.

Very truly yours,

Diane M, O'Keefe, P.E. Deputy Director of Highways, Region One Engineer

Peter E. Harmet, P.E.

Bureau Chief of Programming

Attachments

By:



Division of Highways/Region One / District One 201 West Center Court/Schaumburg, Illinois 60196-1096

Project and Environmental Studies Elgin O'Hare – West Bypass Cook and DuPage Counties

January 31, 2008

Cook County Assessor's Office 118 North Clark Street, Room 312 Chicago, IL 60602 Attn: Chief Legal Counsel

Re: Agency Letter; Inter-Agency Agreement between the Cook County Assessor's Office and the Illinois Department of Transportation ("Agency"), dated December 7, 2007

Dear Chief Legal Counsel:

This letter concerns the agreement listed above (the "Agreement") and is a request that either the Cook County Assessor's Office send Assessor Data (as that term is defined in the Agreement) directly to Christopher Burke Engineering ("Consultant") or that Agency be allowed to forward Assessor Data to Consultant directly or through one of its agents.

Agency hereby authorizes Consultant to act for Agency and in the Agency's name with respect to those certain Exhibits attached to the Agreement, including, but not limited to, the completion and execution of such Exhibits. Agency will, at all times, remain liable under the Agreement and any Exhibits, including, but not limited to, any Exhibits completed and executed by Agency and/or Consultant, subject to the terms of the Agreement.

This letter is being written to induce the Cook County Assessor's Office to deliver Assessor Data to Consultant or to grant permission that Agency be allowed to forward Assessor Data to Consultant.

If you have any questions or need additional information, please contact Ron Krall, Project Manager, at (847) 705-4103.

Very truly yours,

Diane M. O'Keefe, P.E. Deputy Director of Highways. Region One Engineer

Peter E. Harmet, P.E.

Bureau Chief of Programming

March 5, 2008

The Honorable Craig B. Johnson Mayor Village of Elk Grove Village 901 Wellington Avenue Elk Grove Village, IL 60007-3499

Dear Mayor Johnson:

Thank you for your letter dated January 18, 2008. As we mentioned in our last letter, we must follow a federally mandated process, which will ultimately lead to approval of a preferred multimodal transportation system alternative by the Federal Highway Administration (FHWA). More specifically, we must follow the National Environmental Policy Act (NEPA). At the heart of NEPA is a requirement that we must rigorously analyze alternatives, and in doing so, seek to avoid or minimize potential impacts to the natural and human environment, while also taking into account transportation needs in reaching a decision that is in the best overall public interest.

We share your belief that the 300 foot corridor would have a relatively low level of impacts, and even at this point in the planning process, we can acknowledge that a new transportation facility west of York Road, through the middle of your Industrial Park, would result in an unacceptable level of impact. However, we also want to make it clear that FHWA approval, which will be based upon an analysis of alternatives, is needed in order to make any decision meaningful or credible. Therefore, until we have advanced the alternatives analysis, we cannot identify a preferred transportation alternative. Accordingly, declaring a preferred "portion" of a highway alternative will not have any standing in the process. It is possible that as we analyze alternatives, we may find that improvements to existing roadways or transit may be even less damaging and better serve the transportation needs of your community and the study area.

Another important point to consider is that we are seeking your communities' participation in the development and evaluation of alternatives. We will be engaging in the alternatives analysis this spring, and will be meeting with project stakeholders on a monthly basis to move the planning process forward, with the objective of identifying a preferred, multi modal transportation system alternative by the end of 2008. This will be based upon a favorable combination of technical analysis, regulatory agency approvals, and stakeholder support. We urge you to continue the Village's high level of participation.

The Honorable Craig B. Johnson March 5, 2008 Page Two

If you have any questions or need additional information, please contact me or Peter Harmet, Bureau Chief of Programming, at (847) 705-4393.

Very truly yours,

Diane M. O'Keefe, P.E. Deputy Director of Highways, Region One Engineer

cc: Raymond R. Rummel, Village Manager
Matthew J. Roan, Deputy Village Manager
Alan Boffice, Director of Engineering & Community Development Board
of Trustees

Prepared By: Pete Harmet, Ext. 4393 Bureau of Programming

S:\Mgr1\Gen\WP\p&es\CONSULT\Smith 2007\Elgin OHare West Bypass Elk Grove 1 24 08.doc

Project and Environmental Studies Elgin O'Hare – West Bypass Cook and DuPage Counties

March 14, 2008

Ms. Terry Fell
U.S. Department of Homeland Security
Region V
FEMA, Chief Hazard Identification and Risk Assessment Branch
536 South Clark Street, Floor 6
Chicago, IL 60605

Dear Ms. Fell:

Thank you for your February, 2008 letter regarding the proposed Elgin O'Hare – West Bypass project. As we indicated in our initial letter to you, we are performing a Tiered Environmental Impact Statement (EIS), which is at a broad level of detail.

The outcome of Tier One will be a preferred multi-modal Transportation System solution that addresses transportation needs within our 100 square mile study area. As such, we will be using a Geographic Information System (GIS) database for our environmental analysis. Floodplains and related elements are included in this database. However, impacts to floodplains will be identified at a macro level, and only relative comparisons between proposed system alternatives will be made as part of the evaluation process.

Tier Two will involve traditional detailed Phase I engineering and environmental studies on individual components of the overall preferred Transportation System Alternative that have logical termini and independent utility. We will seek to avoid or minimize impacts to natural resources throughout the planning process. However, impacts that cannot be completely avoided will be determined more precisely in Tier Two, and complete mitigation requirements developed to address all unavoidable impacts. The studies will be completed in accordance with the Federal Aid Policy Guide and the Governor's Executive Order on Construction Activities in Special Flood Hazard Areas.

Ms. Terry Fell March 14, 2008 Page Two

If you have any questions or need additional information, please contact Ron Krall, Project Manager, (847) 705-4103.

Very truly yours,

Diane M. O'Keefe, P.E.

Deputy Director of Highways,

Region One Engineer

Peter E. Harmet, P.E.

Bureau Chief of Programming



Division of Highways/Region One / District One 201 West Center Court/Schaumburg, Illinois 60196-1096

Project and Environmental Studies Elgin O'Hare – West Bypass Cook & DuPage Counties

September 30, 2008

Mr. Len Kleinjan President Haeger Engineering, LLC 1300 N. Plum Grove Road Schaumburg, IL 60173

Dear Mr. Kleinjan:

Thank you for your e-mail inquiry regarding our Elgin O'Hare – West Bypass study. As you note in your e-mail, there are several alternatives (seven) remaining that are undergoing further evaluation to arrive at a preferred alternative or alternatives. As requested, we have enclosed the right-of-way footprint exhibits for Alternative 501.

As you discussed with Ron Krall of my staff, the City of Chicago's O'Hare Modernization Project requires a partial relocation of Irving Park Road (IL 19) from just east of York Road to a point just east of Taft Road to accommodate new runway additions and configurations. It is our understanding that the relocated Irving Park Road will provide two lanes in each direction. However, the number of lanes, the final centerline alignment, and the final right-of-way footprint area all still subject to change. We recommend that you contact Shawn Kinder, OMP, at (773) 462-7335 and request further information from them regarding this topic as well.

If you have any questions or need additional information, please contact Ron Krall, Project Manager, at (847) 705-4103.

Very truly yours,

Diane M. O'Keefe, P.E.

Deputy Director of Highways,

Region One Engineer

Peter E. Harmet, P.E.

Bureau Chief of Programming

Enclosure

By:

Krall, Ronald D

From:

Harmet, Pete E

Sent:

Friday, September 05, 2008 9:48 AM

To:

Krall, Ronald D

Subject: RE: Elgin O'Hare West Bypass - Route 19 Improvements

Response should be a (legible) ROW footprint and caveats about additional evaluation to be conducted....

From: Krall, Ronald D

Sent: Friday, September 05, 2008 8:53 AM

To: Harmet, Pete E

Subject: FW: Elgin O'Hare West Bypass - Route 19 Improvements

Fyi...what we were talking about.

From: Len Kleinjan [mailto:len-k@haegerengineering.com]

Sent: Thursday, September 04, 2008 12:02 PM

To: Krall, Ronald D

Subject: FW: Elgin O'Hare West Bypass - Route 19 Improvements

Ron:

We represent a property owner on Taft Avenue on the south side of the O'Hare Airport who is concerned about possible future right of way takings with respect to modal 501 alternative for the Elgin O'Hare West Bypass. We realize that you are in the early stages of your design concepts and there are many alternatives under consideration. If Modal 501 is implemented we understand that IL-19 would be widened from 4 lanes to 6 lanes. Do you know if additional right of way would be required or what the typical right of way section would look like?

I am sure you are overwhelmed with questions on the proposed bypass but we would very much appreciate a quick response.

Thank you,

Len Kleinjan, P.E., CFM - President

HAEGER ENGINEERING LLC

1300 N. Plum Grove Road, Schaumburg, Illinois 60173 p 847.394.6600 f 847.394.6608 direct 847.230.3160



Division of Highways/Region One / District One 201 West Center Court/Schaumburg, Illinois 60196-1096

Hydraulics Section

Route: Elgin O'Hare West Bypass

County: Cook/DuPage

October 17, 2008

Baxter & Woodman 8678 Ridgefield Road Crystal Lake, IL 60012

Attn: Al Stefan

Dear Mr. Stefan:

This is to confirm the telephone conversation on October 16, 2008 with Peter Procaccio of Christopher B. Burke Engineering relative to the drainage study to be prepared as part of the Location Phase for the subject improvement (see attached map). We are requesting the appropriate drainage information for incorporation into the drainage study.

In particular, we request the following:

- Storm sewer plans
- Combined sewer atlas
- Utility plans
- Contour mapping
- Proposed and current drainage improvements
- Identification of flooding experience associated with the highway or adjacent properties
- Local ordinance

If you have any questions or need additional information, please contact Peter Procaccio, Drainage Engineer, at Christopher B. Burke Engineering, Ltd. (847)-823-0500

Very truly yours,

Diane M. O'Keefe, P.E.

Deputy Director of Highways,

Region One Engineer

By:

Peter E. Harmet, P.E.

Bureau Chief of Programming



Division of Highways/Region One / District One 201 West Center Court/Schaumburg, Illinois 60196-1096

Hydraulics Section

Route: Elgin O'Hare West Bypass

County: Cook/DuPage

October 17, 2008

Village of Bensenville 12 South Center Street Bensenville, IL 60106 Attn: Jim Johnson

Dear Mr. Johnson:

This is to confirm the telephone conversation on September 29, 2008 with Peter Procaccio of Christopher B. Burke Engineering relative to the drainage study to be prepared as part of the Location Phase for the subject improvement (see attached map). We are requesting the appropriate drainage information for incorporation into the drainage study.

In particular, we request the following:

- Storm sewer plans
- Combined sewer atlas
- Utility plans
- Contour mapping
- Proposed and current drainage improvements
- Identification of flooding experience associated with the highway or adjacent properties
- Local ordinance

If you have any questions or need additional information, please contact Peter Procaccio, Drainage Engineer, at Christopher B. Burke Engineering, Ltd. (847)-823-0500

Very truly yours,

Diane M. O'Keefe, P.E. Deputy Director of Highways,

Region One Engineer

By:

Peter E. Harmet, P.E. Bureau Chief of Programming



Division of Highways/Region One / District One 201 West Center Court/Schaumburg, Illinois 60196-1096

Hydraulics Section

Route: Elgin O'Hare West Bypass

County: Cook/DuPage

October 17, 2008

Cook County Highway Department 69 West Washington Avenue – 21st Floor Chicago, IL 60602 Attn: Bob Mack

Dear Mr. Mack:

This is to confirm the telephone conversation on October 16, 2008 with Peter Procaccio of Christopher B. Burke Engineering relative to the drainage study to be prepared as part of the Location Phase for the subject improvement (see attached map). We are requesting the appropriate drainage information for incorporation into the drainage study.

In particular, we request the following:

- Storm sewer plans
- Combined sewer atlas
- Utility plans
- Contour mapping
- Proposed and current drainage improvements
- Identification of flooding experience associated with the highway or adjacent properties
- Local ordinance

If you have any questions or need additional information, please contact Peter Procaccio, Drainage Engineer, at Christopher B. Burke Engineering, Ltd. (847)-823-0500

Very truly yours,

Diane M. O'Keefe, P.E.

Deputy Director of Highways,

Region One Engineer

Peter E. Harmet, P.E.

Bureau Chief of Programming



Division of Highways/Region One / District One 201 West Center Court/Schaumburg, Illinois 60196-1096

Hydraulics Section

Route: Elgin O'Hare West Bypass

County: Cook/DuPage

October 17, 2008

City of Des Plaines 1420 Miner Street Des Plaines, IL 60016 Attn: Tim Oakley

Dear Mr. Oakley:

This is to confirm the telephone conversation on September 29, 2008 with Peter Procaccio of Christopher B. Burke Engineering relative to the drainage study to be prepared as part of the Location Phase for the subject improvement (see attached map). We are requesting the appropriate drainage information for incorporation into the drainage study.

In particular, we request the following:

- Storm sewer plans
- Combined sewer atlas
- Utility plans
- Contour mapping
- Proposed and current drainage improvements
- Identification of flooding experience associated with the highway or adjacent properties
- Local ordinance

If you have any questions or need additional information, please contact Peter Procaccio, Drainage Engineer, at Christopher B. Burke Engineering, Ltd. (847)-823-0500

Very truly yours,

Diane M. O'Keefe, P.E.

Deputy Director of Highways,

Region One Engineer

By:

Peter E. Harmet, P.E.

Bureau Chief of Programming



Division of Highways/Region One / District One 201 West Center Court/Schaumburg, Illinois 60196-1096

Hydraulics Section

Route: Elgin O'Hare West Bypass

County: Cook/DuPage

October 17, 2008

DuPage County Public Works Department 421 North County Farm Road Wheaton, IL 60187 Attn: Nick Kottmeyer

Dear Mr. Kottmeyer:

This is to confirm the telephone conversation on October 16, 2008 between Peter Procaccio of Christopher B. Burke Engineering and Tony Charlton relative to the drainage study to be prepared as part of the Location Phase for the subject improvement (see attached map). We are requesting the appropriate drainage information for incorporation into the drainage study.

In particular, we request the following:

- Storm sewer plans
- Combined sewer atlas
- Utility plans
- Contour mapping
- Proposed and current drainage improvements
- Identification of flooding experience associated with the highway or adjacent properties
- Local ordinance

If you have any questions or need additional information, please contact Peter Procaccio, Drainage Engineer, at Christopher B. Burke Engineering, Ltd. (847)-823-0500

Very truly yours,

Diane M. O'Keefe, P.E.

Deputy Director of Highways,

Region One Engineer

Peter E. Harmet, P.E.

Bureau Chief of Programming



Division of Highways/Region One / District One 201 West Center Court/Schaumburg, Illinois 60196-1096

Hydraulics Section

Route: Elgin O'Hare West Bypass

County: Cook/DuPage

October 17, 2008

Elk Grove Village 901 Wellington Avenue Elk Grove Village, IL 60007

Attn: Alan Boffice

Dear Mr. Boffice:

This is to confirm the telephone conversation on October 8, 2008 with Peter Procaccio of Christopher B. Burke Engineering relative to the drainage study to be prepared as part of the Location Phase for the subject improvement (see attached map). We are requesting the appropriate drainage information for incorporation into the drainage study.

In particular, we request the following:

- Storm sewer plans
- Combined sewer atlas
- Utility plans
- Contour mapping
- Proposed and current drainage improvements
- Identification of flooding experience associated with the highway or adjacent properties
- Local ordinance

If you have any questions or need additional information, please contact Peter Procaccio, Drainage Engineer, at Christopher B. Burke Engineering, Ltd. (847)-823-0500

Very truly yours,

Diane M. O'Keefe, P.E.

Deputy Director of Highways,

Region Ope Engineer

Peter E. Harmet, P.E.

Bureau Chief of Programming



Division of Highways/Region One / District One 201 West Center Court/Schaumburg, Illinois 60196-1096

Hydraulics Section

Route: Elgin O'Hare West Bypass

County: Cook/DuPage

October 17, 2008

Village of Hanover Park 2121 West Lake Street Hanover Park, IL 60133 Attn: William Beckman

Dear Mr. Beckman:

This is to confirm the telephone conversation on September 30, 2008 with Peter Procaccio of Christopher B. Burke Engineering relative to the drainage study to be prepared as part of the Location Phase for the subject improvement (see attached map). We are requesting the appropriate drainage information for incorporation into the drainage study.

In particular, we request the following:

- Storm sewer plans
- Combined sewer atlas
- Utility plans
- Contour mapping
- Proposed and current drainage improvements
- Identification of flooding experience associated with the highway or adjacent properties
- Local ordinance

If you have any questions or need additional information, please contact Peter Procaccio, Drainage Engineer, at Christopher B. Burke Engineering, Ltd. (847)-823-0500

Very truly yours,

Diane M. O'Keefe, P.E.

Deputy Director of Highways,

Region Orre Engineer

Peter E. Harmet, P.E.

Bureau Chief of Programming



Hydraulics Section

Route: Elgin O'Hare West Bypass

County: Cook/DuPage

October 17, 2008

Village of Roselle 31 South Prospect Street Roselle, IL 60172 Attn: Jeffrey D. O'Dell

Dear Mr. O'Dell:

This is to confirm the telephone conversation on September 29, 2008 with Peter Procaccio of Christopher B. Burke Engineering relative to the drainage study to be prepared as part of the Location Phase for the subject improvement (see attached map). We are requesting the appropriate drainage information for incorporation into the drainage study.

In particular, we request the following:

- Storm sewer plans
- Combined sewer atlas
- Utility plans
- Contour mapping
- Proposed and current drainage improvements
- Identification of flooding experience associated with the highway or adjacent properties
- Local ordinance

If you have any questions or need additional information, please contact Peter Procaccio, Drainage Engineer, at Christopher B. Burke Engineering, Ltd. (847)-823-0500

Very truly yours,

Diane M. O'Keefe, P.E. Deputy Director of Highways, Region One Engineer

Peter E. Hallhlet, P.E! IV I Bureau Chief of Programming

Attachment

By:



Illinois Department of Transportation

Division of Highways/Region One / District One 201 West Center Court/Schaumburg, Illinois 60196-1096

Hydraulics Section

Route: Elgin O'Hare West Bypass

County: Cook/DuPage

October 17, 2008

Village of Schaumburg 714 South Plum Grove Road Schaumburg, IL 60193 Attn: Steve Weinstock

Dear Mr. Weinstock:

This is to confirm the telephone conversation on October 7, 2008 with Peter Procaccio of Christopher B. Burke Engineering relative to the drainage study to be prepared as part of the Location Phase for the subject improvement (see attached map). We are requesting the appropriate drainage information for incorporation into the drainage study.

In particular, we request the following:

- Storm sewer plans
- Combined sewer atlas
- Utility plans
- Contour mapping
- Proposed and current drainage improvements
- Identification of flooding experience associated with the highway or adjacent properties
- Local ordinance

If you have any questions or need additional information, please contact Peter Procaccio, Drainage Engineer, at Christopher B. Burke Engineering, Ltd. (847)-823-0500

Very truly yours,

Diane M. O'Keefe, P.E.

Deputy Director of Highways,

Region One Engineer

By:

Peter E. Harmet, P.E.

Bureau Chief of Programming

Attachment



Illinois Department of Transportation

Division of Highways/Region One / District One 201 West Center Court/Schaumburg, Illinois 60196-1096

Hydraulics Section

Route: Elgin O'Hare West Bypass

County: Cook/DuPage

October 17, 2008

Village of Schiller Park 9526 Irving Park Road Schiller Park, IL 60176

Attn: Kevin Barr

Dear Mr. Barr:

This is to confirm the telephone conversation on September 29, 2008 with Peter Procaccio of Christopher B. Burke Engineering relative to the drainage study to be prepared as part of the Location Phase for the subject improvement (see attached map). We are requesting the appropriate drainage information for incorporation into the drainage study.

In particular, we request the following:

- Storm sewer plans
- Combined sewer atlas
- Utility plans
- Contour mapping
- Proposed and current drainage improvements
- Identification of flooding experience associated with the highway or adjacent properties
- Local ordinance

If you have any questions or need additional information, please contact Peter Procaccio, Drainage Engineer, at Christopher B. Burke Engineering, Ltd. (847)-823-0500

Very truly yours,

Diane M. O'Keefe, P.E.

Deputy Director of Highways,

Region One Engineer

By

Peter E. Harmet, P.E.

Bureau Chief of Programming

Attachment



Hydraulics Section

Route: Elgin O'Hare West Bypass

County: Cook/DuPage

October 17, 2008

City of Wood Dale 720 North Central Avenue Wood Dale, IL 60191 Attn: Dave Graff

Dear Mr. Graff:

This is to confirm the telephone conversation on October 14, 2008 with Peter Procaccio of Christopher B. Burke Engineering relative to the drainage study to be prepared as part of the Location Phase for the subject improvement (see attached map). We are requesting the appropriate drainage information for incorporation into the drainage study.

In particular, we request the following:

- Storm sewer plans
- Combined sewer atlas
- Utility plans
- Contour mapping
- Proposed and current drainage improvements
- Identification of flooding experience associated with the highway or adjacent properties
- Local ordinance

If you have any questions or need additional information, please contact Peter Procaccio, Drainage Engineer, at Christopher B. Burke Engineering, Ltd. (847)-823-0500

Very truly yours,

Diane M. O'Keefe, P.E.

Deputy Director of Highways,

Region One Engineer

By:

Peter E. Harmet, P.E.

Bureau Chief of Programming

Attachment

Project and Environmental Studies Elgin O'Hare - West Bypass Cook and DuPage Counties

December 1, 2008

«FullName» «Address_Line_1» «Address_Line_2» «CityStateZip»

Dear «Salutation»:

We appreciate your attendance at the Elgin O'Hare – West Bypass (EOWB) Public Meeting #2, held on September 3, 2008. From the beginning, stakeholder input has been an important aspect of this planning process. Thank you for the comments you submitted at the meeting. We received a number of comments regarding a potential West O'Hare Bypass in the Bensenville area, and would like to take this opportunity to provide an overall response to the issues raised.

For the purposes of our study, the federally approved O'Hare Modernization Plan is considered a given, and our alignment options were developed to be compatible with the future configuration of the airport. Further, the West Bypass has been designed to be located on O'Hare Airport property to the maximum extent feasible. As shown on the attached exhibit, each of the West Bypass alignments (south of Thorndale Avenue) are east of York Road and stay north of Green Street just west of County Line Road. The alignments connect to I-294 via a number of alternates ranging from County Line Road to IL 19, and impact the Villages of Bensenville, Franklin Park or Schiller Park. The attached table, which was displayed at the public meeting, lists the impacts associated with each alignment.

As a next step in our evaluation process, the remaining seven roadway alternatives and the four transit alternatives will be further screened based upon stakeholder input, travel performance results, design performance, initial construction costs, and environmental/social impacts. Financing strategies will also be developed for the finalist alternatives, which will be a combination of all modes (highway, transit, bike and pedestrian). With respect to the environmental/social impact evaluation, we anticipate using many of the measures suggested by our stakeholders, including assessed property value, tax revenue, and number of employees. We will also evaluate potential land use changes as a result of any proposed highway or transit solution and how this may impact a community, either positively or negatively.

«FullName» December 1, 2008 Page Two

We hope you continue to stay involved in the Elgin O'Hare - West Bypass project, and we encourage you to visit the project website often (www.elginohare-westbypass.org), as it provides current project information. The site will be updated regularly throughout the study.

If you have any questions or need additional information, please contact Ron Krall, Project Manager, at (847) 705-4103.

Very truly yours,

Diane M. O'Keefe, P.E. Deputy Director of Highways, Region One Engineer

Peter E. Harmet, P.E.

Bureau Chief of Programming

Ms. Linda Dickson 12 South Center Street Bensenville, IL 60606

Ms. Linda Peterson 422 East Washington Street Bensenville, IL 60106

Mr. Robert and Ms. Carlene Laskero 202 South May Street Bensenville, IL 60106

Ms. Alice J. Plutz 1051 South Center Street Bensenville, IL 60106

Mr. Ken and Ms. JoAnn Newman 756 George Street Bensenville, IL 60106

Mr. R. M. Golden 325 South York Road Apt. #509 Bensenville, IL 60106

Mr. & Mrs. Heinz Buehner 580 North Spruce Bensenville, IL 60106

ELGIN-O'HARE WEST BYPASS - SOUTH ALIGNMENTS (WEST BYPASS) Impact Analysis

			SOUTHA	SOUTH ALIGNMENTS (WËST BYPASS)	T BYPASS)	b	
	A	80	υ	D	ш	ш	o
ENVIRONMENTAL IMPACTS							
ACRES OF WETLANDS IMPACTED	0.0	1.4	0.0	0.0	0.0	9.0	1.3
ACRES OF 100 YR FLOODPLAINS IMPACTED	0.0	0.0	1.1	17	2.6	6.3	23.2
ACRES OF DESIGNATED/RECREATIONAL LANDS IMPACTED	- 13	0.0	0.0	0.0	0	0.0	0.0
NUMBER OF POTENTIAL ENDANGERED SPECIES SITES IMPACTED	0	0	0	0	0	0	0
NUMBER OF HISTORICAL SITES IMPACTED	0	0	0	0	0	0	0
NUMBER OF ARCHAEOLOGICAL SITES IMPACTED	0	0	0	0	0	0	0
CONTEST							
NUMBER OF COMMERCIAL STRUCTURES POTENTIALLY DISPLACED BY IMPROVEMENT	e	ō	80	22	2	11	7
NUMBER OF INDUSTRIAL STRUCTURES POTENTIALLY DISPLACED BY IMPROVEMENT	35	14	19	6	21	13	12
NUMBER OF RESIDENTIAL STRUCTURES POTENTIALLY DISPLACED BY IMPROVEMENT	8	0	0	0	0	0	17
TOTAL STRUCTURES POTENTIALLY DISPLACED BY IMPROVEMENT	46	23	27	31	23	24	36
NUMBER OF PARKS IMPACTED BY IMPROVEMENT	0	0	•0	•0	*0	0	0
NUMBER OF CEMETERIES IMPACTED BY IMPROVEMENT	0	0	0	0	0	0	0
JUMBER OF COMMUNITY FACILITIES IMPACTED (CHURCHES, HOSPITALS, SCHOOLS, FIRE STATIONS)	0	0	0	0	0	0	0

License Agreement for use of the Illinois Natural Heritage Database data provided by the Illinois Department of Natural Resources

The Illinois Department of Natural Resources (IDNR) hereby grants a revocable license to Larry Martin of CH2M Hill (Licensee) for use of the following Illinois Natural Heritage Database (INHD) data: Endangered and threatened species & Illinois Natural Areas Inventory (INAI) data in Geographic Information System (GIS) format for the Elgin O'Hare – West Bypass (EOWB) Study Area. IDNR retains the ownership of this data, allowing use by the Licensee for: project planning.

USE OF THE DATA IS SUBJECT TO THE FOLLOWING CONDITIONS:

- 1. The License is revocable at any time if Licensee fails to comply with its conditions.
- This License is non-transferable and time-limited. Licensee agrees to delete all data provided by IDNR no later than <u>November 5, 2009</u> (this date shall be no later than one year following the issuance of this License) unless Licensee renews this Data License Agreement by <u>November 4, 2009</u>.
- The Licensee agrees to use the data provided solely for the purpose(s) stated above. Licensee agrees to
 delete all electronic versions of the data upon completion of work requiring the data or by the date above,
 whichever occurs first.
- 4. Licensee acknowledges that the data provided are considered confidential and exempt from the Illinois FOIA and agrees not to voluntarily release or distribute the data to parties not covered by this License. Licensee shall take all reasonable precautions to protect and maintain the confidentiality of the data and agrees to deny all requests for the data from parties not covered by this License. This License is subject to the condition that the Licensee has the authority to deny access to the data. If the Licensee if forced to release the data by a court order, IDNR must be notified, this agreement is terminated, and the data must be deleted upon compliance with the terms of the court order.
- 5. Licensee agrees not to publish or distribute the data, as a portion or in its entirety, or any interpretations thereof, without the express, written consent of the IDNR. In any publication that is approved, the Licensee agrees to cite the IDNR and the Illinois Natural Heritage Database Program as the source of the data along with the data release date.
- Licensee agrees to provide the IDNR with a list of any reports or printed materials prepared using the data and will provide a copy of such material if requested by the IDNR.
- 7. Licensee understands and acknowledges that the data is being provided for planning and assessment purposes only. Receipt of the data does not constitute IDNR review or authorization of any proposed project and does not exempt the Licensee from securing necessary permits and approvals from the IDNR or other regulatory agencies.
- 8. Although the IDNR maintains high standards of data quality control, it makes no warranty as to the fitness of the data for any purpose or that the data are necessarily accurate or complete. The INHD cannot provide a conclusive statement on the presence, absence, or condition of significant natural features in Illinois. We can only summarize the existing information regarding the natural features or location in question known to the INHD at the time of this agreement. This License does not necessarily constitute IDNR agreement with the Licensee's interpretation of the data.
- 9. Licensee understands that the electronic portion of the data is only a representation of the more extensive information available in manual files and other electronic files at the IDNR.

10. By signature on the License, the Licensee hereby accepts all the terms and conditions of this License without exception, deletion or alteration. The Licensee recognizes that any use or release of the data not authorized by this License or failure to return the agreement will be considered a breach of this License. Upon breach, the Licensee shall immediately delete all data for this License shall be null and void and use of the data shall be unlawful and constitute unauthorized use.

Return this License Agreement and address all correspondence to:

Tara Kieninger
Natural Heritage Database Program Manager
Illinois Department of Natural Resources – ORC
One Natural Resources Way
Springfield, IL 62702
(217)782-2685
(217)785-2438 - fax

Signature of Licensee

CHM HILL
Agency

Like hesident

Title

SSDI W. Higgins RJ, Suite 300

Address

Chicago, IL Lobbil - 2001

City/State/Lip code

M3 193 3809

Phone number

Lucertin a chan, com

Project and Environmental Studies Elgin O'Hare – West Bypass Cook and DuPage Counties

January 6, 2009

Cook County Assessor's Office 118 North Clark Street, Room 312 Chicago, IL 60602

Attn: Chief Legal Counsel

Re: Agency Letter

Inter-Agency Agreement between the Cook County Assessor's Office and the Illinois Department of Transportation ("Agency"), dated January 6, 2009

Dear Chief Legal Counsel:

This letter concerns the agreement listed above (the "Agreement") and is a request that either the Cook County Assessor's Office send Assessor Data (as that term is defined in the Agreement) directly to Christopher Burke Engineering ("Consultant") or that Agency be allowed to forward Assessor Data to Consultant directly or through one of its agents.

Agency hereby authorizes Consultant to act for Agency and in Agency's name with respect to those certain Exhibits attached to the Agreement, including, but not limited to, the completion and execution of such exhibits. Agency will at all times remain liable under the Agreement and any Exhibits, including, but not limited to, any Exhibits completed and executed by Agency and/or Consultant, subject to the terms of the Agreement.

This letter is being written to induce the Cook County Assessor's Office to deliver Assessor Data to Consultant or to grant permission that Agency be allowed to forward Assessor Data to Consultant.

Very truly yours,

Diane M. O'Keefe, P.E.

Deputy Director of Highways,

Region One Engineer

By: Peter E. Harmet, P.E.

Bureau Chief of Programming

Attachments

February 11, 2009

Mr. Rodney S. Craig Village President Village of Hanover Park 2121 West Lake Street Hanover Park, IL 60133-4393

Dear Mr. Craig:

Thank you for your letter dated December 11, 2008 regarding our Elgin O'Hare – West Bypass (EO-WB) study.

As we discussed at the December 16, 2008 Stakeholder Workshop, the 2030 traffic impact of our EO-WB roadway alternatives, along the existing Elgin O'Hare corridor, extend as far west as Gary Avenue. Traffic volumes are not appreciably increased to the west of Gary Avenue, and relatively few arterial capacity improvements are needed solely as a result of our EO-WB roadway alternatives. However, if the Elgin O'Hare is extended west of its current terminus at U.S. Route 20 (Lake Street), we would expect that traffic would be redistributed along the surrounding arterial network, and introduce a new set of transportation issues to consider. Given that it serves a different set of trips, a westward extension of the Elgin O'Hare Expressway is not being pursued as part of our EO-WB study.

We acknowledge that by the year 2030, normal background traffic growth, in conjunction with other factors, such as the new Stearns Road Bridge, will continue to add traffic and congestion to the area, and a comprehensive analysis of the transportation system is warranted. However, at this time, the Department is unable to pursue additional Phase I studies of this type. Our resources are primarily focused upon maintaining the condition of our existing roadways and bridges. We will consider this need as future improvement needs are identified and our program is updated. However, Region One is comprised of six counties all with competing transportation priorities. Thus, future improvement needs would be prioritized amongst all the needs across the six county area.

In the interim, please note that we anticipate beginning Phase I studies for: (1) the Illinois Route 59/U.S. Route 20 (Lake Street) interchange, and (2) U.S. Route 20 (Lake Street), from Park Boulevard to Oak Avenue. The scope of work for these two projects is anticipated to be safety and operational type improvements.

Mr. Rodney S. Craig February 11, 2009 Page Two

If you have any questions or need additional information, please contact me or Ron Krall, Project Manager, at (847) 705-4103.

Very truly yours,

Diane M. O'Keefe, P.E. Deputy Director of Highways, Region One Engineer

cc: Catherine Melchert, Village President of Bartlett
Billie Roth, Village President of Streamwood
Ed Schock, Mayor of Elgin
Fred Crespo, Illinois State Representative
Harry Ramey, Illinois State Representative
Michael Noland, Illinois State Senator
John Millner, Illinois State Senator
Matt Fuller/Arlene Kocher, Federal Highway Administration

Prepared By: Ron Krall, ext. 4103 Bureau of Programming



Project and Environmental Studies Elgin O'Hare –West Bypass Cook and DuPage Counties

February 12, 2009

Mr. Jim Chilton O'Hare Modernization Program P.O. Box 66848 10510 W. Zemke Road Chicago, IL 60666

Dear Mr. Chilton:

As a follow-up to our meeting on December 4, 2008, regarding the Elgin O'Hare – West Bypass (EO-WB), we have enclosed a copy of the meeting summary for your information and review.

IDOT informally requested a copy of the exhibit depicting the "Proposed Conditions, Willow Creek Location" downstream of York Road on O'Hare International Airport property at the meeting held at the O'Hare Airport Building Number 4. This letter also represents our formal request of the "Proposed Conditions, Willow Creed Location" exhibit.

If you have any questions, or need additional information or clarification, please contact Ron Krall, Project Manager, at (847) 705-4103.

Very truly yours,

Diane M. O'Keefe, P.E.

Deputy Director of Highways.

Region One Engineer

By:

Peter E. Harmet, P.E.

Bureau Chief of Programming

Enclosure

FINAL MEETING SUMMARY

there are comments

Elgin O'Hare West Bypass (EOWB) -MEETING SUBJECT:

CBBEL/Chinliang

OMP Drainage Meeting

RECORDER: Wang

MEETING DATE & TIME: December 4, 2008 - 10:00 a.m.

PREPARATION DATE:

December 4. 2008

MEETING LOCATION:

OMP Offices

ISSUE STATUS:

☐ Draft for Review

ATTENDEE NAME	ORGANIZATION / PROJECT	E-MAIL
Ron Krall	SEC Group Inc./EO-WB	ronald.krall@illinois.gov
Pat Pechnick	SEC Group Inc./EO-WB	ppechnick@secgroupinc.com
Chinliang Wang	CBBEL/EO-WB	cwang@cbbel.com
Rick Wojcik	IDOT Hyd. Section/EO-WB	rick.wojcik@illinois.gov
Marion Kessy	Fluid Clarity Ltd./EO-WB	admin@fluidclarity.com
Peter Procaccio	CBBEL/EO-WB	pproaccio@cbbel.com
David H. Robbins	OMP	david.robbins@cityofchicago.gov
David Waterman	OMP/PMO	david.waterman@cityofchicago.gov
Larry Martin	CH2M HILL	Imartin@ch2m.com
Kay Whitlock	CBBEL/MCEOMP	kwhitlock@cbbel.com
Donald Dressel	CBBEL/MCEOMP	ddressel@cbbel.com
Lidia Pilecky	CH2M HILL /EO-WB	lpilecky@ch2m.com
		The state of the s

An Elgin O'Hare - West Bypass coordination meeting was held on December 4, 2008 at the O'Hare Airport Building No. 4, beginning at approximately 10:00 a.m. and ending at approximately 11:30 a.m. The following is a summary of topics and issues discussed at the meeting.

1. Drainage Improvements at the O'Hare Airport Site:

Kay Whitlock started by providing a detailed history of drainage studies and improvements on O'Hare property and west of York Road from the late 1980's to present. Exhibits describing the airport drainage improvements background and identifying completed and ongoing projects were reviewed along with general completion timeframes.

The Touhy Avenue Reservoir and Willow-Higgins Creek Flood Control Reservoirs have been in place since 2007 and are fully operational. Both Touhy Avenue and Willow-Higgins Creek Flood Control Reservoirs were constructed to replace Reservoir #140 originally planned but not implemented/constructed due to conflicts with the airport expansion plans.

Flowage Easements were established between DuPage County and Chicago's Department of Aviation so that flows from the Willow Creek can drain to the Willow-Higgins Flood Control Reservoirs to access flood control storage.

2. Bensenville Flood Control Project:

Don Dressel provided an overview of the Bensenville Flood Control Project, which CBBEL has been involved with since 1987. The purposes are to improve channel conveyance capacity, lower flood stage elevations, and reduce flood boundary limits.

Don Dressel used a work in progress "Contour Map showing Willow Creek South Tributary 100-year floodplain after proposed conditions" to illustrate the 100-year floodplain boundary after the full implementation of recommended flood control projects from the DuPage County Watershed Plan. It was noted that the FEMA Flood Insurance Rate Map dated 2004 does not accurately reflect drainage improvements of the last 21 years or updated hydrologic/hydraulic models.

Portions of the recommended plan have been constructed by the DuPage DOT. Drainage improvements completed include, but are not limited to, raising York Road profile (which includes an 1,100 foot long land bridge), installing three trapezoidal openings spanned as a bridge under York Road, constructing a 100' wide channel on the west side of York Road and installing three 10' x 4' box culverts under Thorndale Road. The drainage structures were designed for the 100-year frequency event based on ISWS Bulletin 70 rainfall data using the hydrologic and hydraulic model calibrated to the 1987 August flood event observed high water marks. It was noted that the temporary gabion dams installed on the west side of York Road and upstream of Thorndale Avenue to restrict flows from draining to the O'Hare Airport property have been removed since the flowage easements were executed and the Willow-Higgins Creek Flood Control Reservoir were constructed and brought on-line.

DuPage County will process the Letter of Map Revision (LOMR) once the entire recommended plan for the Willow Creek South Tributary watershed, Willow Creek North Tributary watershed and Willow Creek watershed are completed. CBBEL noted that the County did not want to do multiple LOMR's as individual component projects were completed. As a result, it was noted that the FEMA maps that IDOT has in this area do not accurately reflect the current situation.

3. Deliverables & Issues:

Rick Wojcik asked whether the trapezoidal openings under York Road and the U.P. Railroad line could adequately convey water from the west and onto the O'Hare property. Don Dressel informed Rick that the trapezoidal openings already in place are sized for the ultimate configuration (not including the proposed interchange) and can handle the appropriate design storm. Don further stated that the three trapezoidal openings under York Road in conjunction with the culverts under the railroad (Chicago, Milwaukee, St. Paul and Pacific) are adequate to pass the 100-year base flow without any head loss; therefore, no flood storage will occur upstream of York Road apart from the conveyance storage in the channel. Don noted the south tributary could be moved back to its natural/historic location (west side of current Parker Hannifinn Building Property in the northwest corner of Thorndale and York) as part of the Elgin O'Hare – West Bypass project, if necessary.

Rick Wojcik requested a copy of the Bensenville Flood Control documents including hydrologic/hydraulic modeling data and a copy of Willow Creek Relocation exhibit. CBBEL will request information through OMP with Kay Whitlock's assistance. A separate request based on the Freedom of Information Act was processed through DuPage County on November 19, 2008. Don Dressel has received permission from DuPage County to release the information.

Rick Wojcik asked why the proposed airport western terminal was located in a floodplain. Rick stated that a 2-ft freeboard above the 100-year design storm for the Willow Creek South Tributary will be required for all new (interchange) ramps that are proposed to be below grade. This is consistent with the U.S. Army Corps of Engineers freeboard criteria to prevent adjacent properties from the floodplain by constructing berms or levees two feet above the 100-year floodplain. IDOT policy and practice is to provide three foot freeboard above the 50-year design storm in floodplains for new construction (proposed interchange and new expressways) constructed at or above grade. Pat Pechnick indicated that the proposed airport western terminal site has been a "given" element for the Elgin O'Hare – West Bypass Project and IDOT has to accommodate it. In essence, the West Terminal placement was determined by the City of Chicago and is part of the approved federal action (EIS report) which

includes the Airport Layout Plan (ALP). Thus, it cannot be moved by IDOT. It can only be moved by the OMP with a revision to the ALP and approved by the FAA and that is not anticipated.

The EO-WB team will study drainage alternatives to minimize the base floodplain influence spreading into the proposed interchange at York Road/West Bypass/Elgin O'Hare and present viable drainage alternatives to CH2M HILL, SEC Group, Inc. and IDOT by January 15, 2009.

Subject: FW: Use of data

From: Kieninger, Tara [mailto:Tara.Kieninger@Illinois.gov]

Sent: Wednesday, February 18, 2009 1:30 PM

To: pknysz@cbbel.com **Subject:** RE: Use of data

Dear Pete,

Sorry for the delay in responding. I've been out of the office since the 12th. See my responses below in bold font.

Tara Kieninger
Database Program Manager
Illinois Natural Heritage Database
Illinois Dept of Natural Resources - ORC
One Natural Resources Way
Springfield, IL 62711
(217)782-2685
(217)785-2438 (fax)
tara.kieninger@illinois.gov

From: Pete Knysz [mailto:pknysz@cbbel.com] **Sent:** Wednesday, February 11, 2009 5:32 PM

To: Kieninger, Tara **Subject:** Use of data

Tara

Hi. Sorry to bother you...I just wanted to make sure that we are following the terms of the License Agreements for the Elgin O'Hare – West Bypass project and US Route 45 Millburn Bypass.

- 1) Is it okay for us to use the data that your office provided in project reports and other project related materials? Threatened and endangered species names will not be labeled on the exhibits if polygons are shown on exhibits. The data will be cited. Yes, polygons can be shown as long as they are not labeled with species names.
- 2) Is it okay to shown and name INAI sites and other lands protected by INPC on exhibits? If possible, could you just label INAI sites as "natural areas"? Many landowners are unaware that their site is on the Natural Areas Inventory and may not be happy to see their properties circled and given a name.

Thanks,

Peter M. Knysz

Manager, NPDES Policy and Enforcement

Christopher B. Burke Engineering, Ltd. 9575 W. Higgins Road, Suite 600 Rosemont, IL 60018

Phone: (847) 823-0500 Fax: (847) 318-9793 Cell: (847) 833-0278

E-Mail: pknysz@cbbelcom

The information contained in this e-mail is intended only for the individual or entity to whom it is addressed and should not be opened, read or utilized by any other party. This message shall not be construed as official project information or as direction except as expressly provided in the contract document. Its contents (including any attachments) may contain confidential and/or privileged information. If you are not an intended recipient you must not use, disclose, disseminate, copy or print its contents. If you receive this e-mail in error, please notify the sender by reply e-mail and delete and destroy the message.

March 11, 2009

The Honorable Craig B. Johnson Mayor Village of Elk Grove Village 901 Wellington Avenue Elk Grove Village, IL 60007

Dear Mayor Johnson:

Thank you for your letter dated March 2, 2009. We would like to take this opportunity to provide clarification relative to the issues raised, as well as emphasize the context and scope of the Elgin O'Hare – West Bypass planning process.

As you know, our study is being pursued in two parts, or Tiers. More specifically, the purpose of Tier One, through a robust analysis of alternatives and stakeholder input, is to identify a preferred multi-modal system concept for the study area. In doing so, we are neither attempting to develop a final design for the roadway alternatives, nor are we developing design-level traffic numbers in Tier One. Rather, we have developed working concepts in order to make relative comparisons between alternatives, using a travel demand model, the Chicago Metropolitan Agency for Planning (CMAP) 2030 forecast data, and a Geographic Information System (GIS) database, which are the appropriate planning tools for our 175 square mile study area. Tier One will result in a preferred improvement corridor, along with the basic type of roadway/transit facilities and potential access locations.

In Tier Two, which is slated to begin in late 2010, we will be performing detailed Phase I engineering and environmental studies within the preferred improvement corridors, using more refined information with respect to traffic, topography and the environment. Tier Two would include a detailed development of roadway geometry, including final interchange types and locations, as well as supporting roadway improvements. Most importantly, we will be using more detailed information in terms of our traffic analysis in Tier Two, including new traffic counts. These counts will include individual peak hour turning movements that will be factored up to 2040 forecasts, which, along with continued stakeholder input and environmental analysis, will be used to develop a Phase I design.

The Honorable Craig B. Johnson March 11, 2009 Page Two

The following are more specific responses to the issues raised by the Village.

Existing Traffic Data

As part of our data collection efforts in 2007, our consultant team collected traffic data at approximately 250 locations within the study area, including data assembled from various agencies, as well as new traffic counts at various locations. The compiled traffic counts consisted of a combination of 24 hour counts along with 12 hour counts. Regarding the traffic count comparison table in your letter, it is important to note that the information shared by the Village may or may not have been taken in the same areas or same timeframes, which can account for some variations. However, regardless of the data being used, the key point is that the same platform is being used for all of our alternatives to make relative comparisons, rather than determine absolute values, and that the overall approach is appropriate for the broad level of planning being conducted in Tier One.

2030 Baseline Traffic Demand Forecasts

While the 2030 Baseline scenario does not include any major north-south improvements within Elk Grove Village, it does assume that all of the projects in CMAP's 2030 Regional Transportation Plan will be in place outside the study area. This includes capacity improvements along I-90 and I-294, which may serve to divert longer distance or regional trips. In addition, an add-lanes improvement along Thorndale Avenue is assumed in the 2030 Baseline, which also serves to divert some trips from IL 83, whom are choosing to stay on Thorndale Avenue and use York Road instead. We would also like to note that the 2030 Baseline scenario is being used as a platform to test the initial alternatives. Once the Draft Environmental Impact Statement (DEIS) Build Alternatives are identified, we will work with CMAP to develop 2030 "Build" forecasts of the Build Alternatives. Again, we will also be updating the traffic data in Tier Two when the focus will be on detailed design engineering.

2030 Trip Origin-Destination Data

As you mentioned, the Transportation System Performance Report provides a breakdown of study area trip origins and destinations. However, this information is intended to characterize the entire study area, rather than estimate travel on an individual corridor, as the origin-destination (O-D) characteristics for the study area are not necessarily the same for individual corridors. The trip characteristics were estimated by the Travel Demand Model tool, and represent the total system-wide travel patterns. The model takes into account a wide array of factors such as trip interactions between traffic generators, the travel relationships between population and employment in the study area and the region, and relationships between study area trip patterns and regional travel patterns.

The Honorable Craig B. Johnson March 11, 2009 Page Three

East-West Business Park Circulation

The Travel Demand Model takes into account changes in access when generating estimated volumes. Given the major capacity additions along the Thorndale Corridor associated with Alternative 202 (construction of the Elgin O'Hare extension), we would expect the east-west traffic adjacent to the IL 83 corridor to be reduced, as longer distance and regional trips are shifted to the Elgin O'Hare Extension. In addition, we will be revisiting this issue for the DEIS Build Alternatives using refined forecasts. Finally, as indicated earlier, a more detailed analysis of travel patterns and traffic demand for the preferred system alternative will be performed in Tier Two.

2030 Traffic Demand on Lively Boulevard, at Interchanges

The conceptual layout for the Elgin O'Hare Extension shows a frontage road system and a series of slip ramps. While there are ramps that are oriented on either side of Lively Boulevard, the purpose of this concept is simply to provide access between the mainline freeway and the frontage road system. As you mentioned, Lively Boulevard has limited continuity, and for that reason, as well as its limited capacity, the travel demand model is not predicting relative increases in traffic. Instead, the traffic flow is accessing the frontage road and seeking other major north-south routes. With respect to the other interchange locations, as mentioned earlier, our preliminary analysis indicates that building a freeway facility in the Thorndale Corridor will serve to draw trips away from local east-west arterials. Again, design engineering for the preferred improvement corridors will be developed in detail in Tier Two.

We appreciate and value the Village's participation, as it has guided and strengthened the planning process. We look forward to continuing to work with you and your staff regarding further evaluation and refinement of the alternatives as the process continues.

If you have any questions or need additional information, please contact me or Peter Harmet, Bureau Chief of Programming, at (847) 705-4393.

Very truly yours,

Diane M. O'Keefe, P.E. Deputy Director of Highways, Region One Engineer

cc: Ray Rummel, Village Manager Matt Roan, Assistant Village Manager





Applicant:Larry MartinIDNR Project #:0911687Contact:Larry MartinAlternate #:0804892,

0911651

Address: 8501 W. Higgins Road Date: 06/11/2009

Chicago, IL 60631

Project: Elgin O'Hare West By-Pass (EOWB)
Address: 1000 Thorndale Avenue, Bensenville

Description: Involves the evaluation of transportation needs and system alternatives within a study area roughly bounded by a 2-mile buffer outside of I-90 to the north and I-294 to the south and a 5-mile buffer of I-290 to the west.

Natural Resource Review Results

Consultation for Endangered Species Protection and Natural Areas Preservation (Part 1075)

The Illinois Natural Heritage Database shows the following protected resources may be in the vicinity of the project location:

Busse Woods INAI Site

East Branch Marsh INAI Site

Fischer Woods INAI Site

Gray Farm Park Marsh INAI Site

Meacham Grove INAI Site

Schiller Woods Prairie INAI Site

Songbird Slough INAI Site

Swift Road Meadow INAI Site

Wgn Marsh INAI Site

Wood Dale Grove INAI Site

Busse Forest Nature Preserve

Alkali Bulrush (Bolboschoenus maritimus)

Alkali Bulrush (Bolboschoenus maritimus)

Black Tern (Chlidonias niger)

Black Tern (Chlidonias niger)

Black-Crowned Night Heron (Nycticorax nycticorax)

Blanding'S Turtle (Emydoidea blandingii)

Buffalo Clover (Trifolium reflexum)

Common Moorhen (Gallinula chloropus)

Common Moorhen (Gallinula chloropus)

Common Moorhen (Gallinula chloropus)

Dog Violet (Viola conspersa)

Downy Solomon'S Seal (Polygonatum pubescens)

Dwarf Raspberry (Rubus pubescens)

Ear-Leafed Foxglove (Tomanthera auriculata)

Eastern Prairie Fringed Orchid (Platanthera leucophaea)

Henslow'S Sparrow (Ammodramus henslowii)

Kirtland'S Snake (Clonophis kirtlandi)

Least Bittern (Ixobrychus exilis)

Little Green Sedge (Carex viridula)

Little Green Sedge (Carex viridula)

Marsh Speedwell (Veronica scutellata)

Marsh Speedwell (Veronica scutellata)

Northern Grape Fern (Botrychium multifidum)

Pretty Sedge (Carex woodii)

Pretty Sedge (Carex woodii)

Purple Fringed Orchid (Platanthera psycodes)

Sedge (Carex bromoides)

Small Sundrops (Oenothera perennis)

Small Sundrops (Oenothera perennis)

Spotted Coral-Root Orchid (Corallorhiza maculata)

Star-Flower (Trientalis borealis)

Tuckerman'S Sedge (Carex tuckermani)

Tuckerman'S Sedge (Carex tuckermani)

White Lady'S Slipper (Cypripedium candidum)

Yellow-Headed Blackbird (Xanthocephalus xanthocephalus)

Yellow-Headed Blackbird (Xanthocephalus xanthocephalus)

Yellow-Headed Blackbird (Xanthocephalus xanthocephalus)

Wetland Review (Part 1090)

The National Wetlands Inventory shows wetlands within 250 feet of the project location.

An IDNR staff member will evaluate this information and contact you within 30 days to request additional information or to terminate consultation if adverse effects are unlikely.

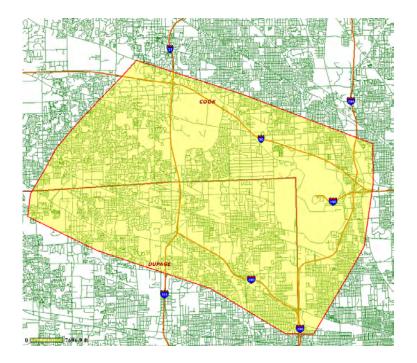
Location

The applicant is responsible for the accuracy of the location submitted for the project.

County: Cook

Township, Range, Section:

Township, Range,	Section:
39N, 12E, 5	39N, 12E, 6
39N, 12E, 7	40N, 12E, 3
40N, 12E, 4	40N, 12E, 5
40N, 12E, 6	40N, 12E, 7
40N, 12E, 8	40N, 12E, 9
40N, 12E, 10	40N, 12E, 15
40N, 12E, 16	40N, 12E, 17
40N, 12E, 18	40N, 12E, 19
40N, 12E, 20	40N, 12E, 21
40N, 12E, 22	40N, 12E, 28
40N, 12E, 29	40N, 12E, 30
40N, 12E, 31	40N, 12E, 32
40N, 12E, 33	41N, 10E, 1
41N, 10E, 2	41N, 10E, 3
41N, 10E, 9	41N, 10E, 10
41N, 10E, 11	41N, 10E, 12
41N, 10E, 13 41N, 10E, 15	41N, 10E, 14 41N, 10E, 16
41N, 10E, 13	41N, 10E, 10
41N, 10E, 17	41N, 10E, 13
41N, 10E, 22	41N, 10E, 23
41N, 10E, 24	41N, 10E, 25
41N, 10E, 26	41N, 10E, 27
41N, 10E, 28	41N, 10E, 29
41N, 10E, 30	41N, 10E, 31
41N, 10E, 32	41N, 10E, 33
41N, 10E, 34	41N, 10E, 35
41N, 10E, 36	41N, 11E, 6
41N, 11E, 7	41N, 11E, 8
41N, 11E, 9	41N, 11E, 10
41N, 11E, 13	41N, 11E, 14
41N, 11E, 15	41N, 11E, 16
41N, 11E, 17	41N, 11E, 18
41N, 11E, 19	41N, 11E, 20
41N, 11E, 21	41N, 11E, 22
41N, 11E, 23	41N, 11E, 24
41N, 11E, 25	41N, 11E, 26
41N, 11E, 27	41N, 11E, 28
41N, 11E, 29 41N, 11E, 31	41N, 11E, 30 41N, 11E, 32
41N, 11E, 31 41N, 11E, 33	41N, 11E, 32 41N, 11E, 34
41N, 11E, 35	41N, 11E, 34 41N, 11E, 36
TIN, IIE, JU	+ IIN, II⊑, 30



41N, 12E, 19 41N, 12E, 21 41N, 12E, 28 41N, 12E, 30 41N, 12E, 32 41N, 12E, 34 42N, 10E, 33 42N, 10E, 35 County: DuPage	41N, 12E, 20 41N, 12E, 27 41N, 12E, 29 41N, 12E, 31 41N, 12E, 33 41N, 9E, 36 42N, 10E, 34
	Section:
Township, Range, 39N, 11E, 1 39N, 11E, 3 40N, 10E, 1 40N, 10E, 5 40N, 10E, 7 40N, 10E, 11 40N, 10E, 11 40N, 10E, 15 40N, 10E, 15 40N, 10E, 22 40N, 10E, 22 40N, 11E, 1 40N, 11E, 5 40N, 11E, 5 40N, 11E, 7 40N, 11E, 11 40N, 11E, 12 40N, 11E, 21 40N, 11E, 21 40N, 11E, 22 40N, 11E, 25 40N, 11E, 27 40N, 11E, 29 40N, 11E, 33	Section: 39N, 11E, 2 39N, 11E, 12 40N, 10E, 2 40N, 10E, 4 40N, 10E, 6 40N, 10E, 10 40N, 10E, 12 40N, 10E, 14 40N, 10E, 16 40N, 10E, 21 40N, 10E, 21 40N, 10E, 25 40N, 11E, 2 40N, 11E, 2 40N, 11E, 8 40N, 11E, 10 40N, 11E, 12 40N, 11E, 20 40N, 11E, 22 40N, 11E, 20 40N, 11E, 22 40N, 11E, 22 40N, 11E, 26 40N, 11E, 28 40N, 11E, 30 40N, 11E, 30
40N, 11E, 33 40N, 11E, 35 40N, 9E, 1	40N, 11E, 34 40N, 11E, 36 40N, 9E, 12

IL Department of Natural Resources Contact

Steve Hamer 217-785-5500 Division of Ecosystems & Environment Local or State Government Jurisdiction Illinois Department of Transportation Pete Harmet and Ron Krall 201 West Center Ct. Schaumburg, Illinois 60196-1096

Disclaimer

The Illinois Natural Heritage Database cannot provide a conclusive statement on the presence, absence, or condition of natural resources in Illinois. This review reflects the information existing in the Database at the time of this inquiry, and should not be regarded as a final statement on the site being considered, nor should it be a substitute for detailed site surveys or field surveys required for environmental assessments. If additional protected resources are encountered during the project's implementation, compliance with applicable statutes and regulations is required.

Terms of Use

By using this website, you acknowledge that you have read and agree to these terms. These terms may be revised by IDNR as necessary. If you continue to use the EcoCAT application after we post changes to these terms, it will mean that you accept such changes. If at any time you do not accept the Terms of Use, you may not continue to use the website.

- 1. The IDNR EcoCAT website was developed so that units of local government, state agencies and the public could request information or begin natural resource consultations on-line for the Illinois Endangered Species Protection Act, Illinois Natural Areas Preservation Act, and Illinois Interagency Wetland Policy Act. EcoCAT uses databases, Geographic Information System mapping, and a set of programmed decision rules to determine if proposed actions are in the vicinity of protected natural resources. By indicating your agreement to the Terms of Use for this application, you warrant that you will not use this web site for any other purpose.
- 2. Unauthorized attempts to upload, download, or change information on this website are strictly prohibited and may be punishable under the Computer Fraud and Abuse Act of 1986 and/or the National Information Infrastructure Protection Act.
- 3. IDNR reserves the right to enhance, modify, alter, or suspend the website at any time without notice, or to terminate or restrict access.

Security

EcoCAT operates on a state of Illinois computer system. We may use software to monitor traffic and to identify unauthorized attempts to upload, download, or change information, to cause harm or otherwise to damage this site. Unauthorized attempts to upload, download, or change information on this server is strictly prohibited by law. Unauthorized use, tampering with or modification of this system, including supporting hardware or software, may subject the violator to criminal and civil penalties. In the event of unauthorized intrusion, all relevant information regarding possible violation of law may be provided to law enforcement officials.

Privacy

EcoCAT generates a public record subject to disclosure under the Freedom of Information Act. Otherwise, IDNR uses the information submitted to EcoCAT solely for internal tracking purposes.

Pat Quinn, Governor

Marc Miller, Acting Director

June 15, 2009

Mr. Larry Martin, Project Manager CH2MHill Consultants 8501 West Higgins Road Chicago, Illinois 60631

http://dnr.state.il.us

RE: Elgin O'Hare West By-Pass Cook County INDR #0911687

Dear Mr. Martin:

This letter is in response to the above referenced project that was screened through the Illinois Department of Natural Resources (IDNR) Eco-CAT review tool. Based on the results of further review, this project has potential for impacts to resources that occur in the project area.

The project as outlined is very large with many resources in the area. As the scope of this project is narrowed down to specific alternatives, the need for both flora and fauna surveys will need to be completed.

As the project proceeds through the NEPA/404 Merger Process, the Illinois Department of Natural Resources will provide input for necessary studies based on alignments chosen. Coordination of the surveys will then need to be reviewed for comments by IDNR. Consultation for this project remains open.

If you have any questions on the above, please contact me at 217-785-4862.

Sincerely,

Steve Hamer

Transportation Review Program

Division of Environment and Ecosystems

file

Tom Brooks, IDOT/BDE



To:

Diane O'Keefe

Attn: Pete Harmet

From:

Charles Ingersoll

By: John A. Walthall

Mowalthall

Subject:

Cultural Resource Architectural Concurrence

Date:

July 24, 2009

Cook & DuPage Counties Elgin O'Hare Expressway Job No. P-91-443-06 Seq. 15237

Attached is a letter of concurrence from the State Historic Preservation Officer indicating that architectural survey coordination for National Register consideration is complete.

This completes the necessary coordination relative to evaluating the impact of this project on significant architectural resources.

Attachment

JAW:km

July 20, 2009

Cook and DuPage Counties Elgin O'Hare Expressway Project: 91-443-06

IDOT Seq # 15237

FEDERAL 106 PROJECT

Ms. Anne Haaker Deputy State Historic Preservation Officer Illinois Historic Preservation Agency Springfield, Illinois 62701

Dear Ms. Haaker:

On June 19, 2009 you, along with a representative of the IDOT Environmental staff, conducted a review of photographs and locational data concerning buildings and other standing architectural structures along the Elgin O'Hare Expressway which may be impacted by proposed construction.

As you confirmed during the inspection of the photo log, none of these structures are located within an historic district, with the possible exception of a single structure, none individually meet the criteria for listing on the National Register of Historic Places. Attached is a report from Heritage Research concerning the blue Greek revival house with Italianate influences. John Vogel in the attached report concludes:

"Predicated on our visit to the property, our observations, and our analysis of the photographs taken during the visit, we believe the property lacks any defining characteristics that would merit formal National Register consideration."

In accordance with the established procedure for coordination of Illinois Department of Transportation projects, we request the concurrence of the State Historic Preservation Officer in our determination that no residential or commercial buildings subject to protection under Section 106 of the National Historic Preservation Act of 1966, as amended, will be impacted.

Very truly yours

John A. Walthall, PhD Cultural Resources Unit

Deputy State Historic Preservation Officer

To:

Diane O'Keefe

Attn: Pete Harmet

From:

Charles Ingersoll

By: J. A. Walthall

Mowathall

Subject:

Cultural Resource Concurrence

Date:

September 16, 2009

Cook & DuPage Counties Elgin-O'Hare Expressway Job No. P-91-443-06 Seq. #15237

Attached is a letter of concurrence from the State Historic Preservation Officer indicating that the proposed project referenced above will have no effect on significant cultural resources.

This completes the necessary coordination relative to evaluating the impact of this project on significant cultural resources.

Attachment

JAW:km



September 11, 2009

Cook / DuPage Counties Elgin-O'Hare Expressway Project: P-91-443-06

IDOT Seq# 15237 ITARP# 09105

FEDERAL 106 PROJECT

Ms. Anne Haaker Deputy State Historic Preservation Officer Illinois Historic Preservation Agency Springfield, Illinois 62701

Dear Ms. Haaker:

Enclosed are two copies of an Archaeological Report and Phase I documentation completed by University of Illinois personnel concerning historical and archaeological properties and sites potentially to be impacted by the 6,662 acre project referenced above This project was originally surveyed by Northern Illinois University in the mid-1980s as part of the original planning for this project, much of which was never built. Two 19th century sites were recommended for data recovery and coordination with your office let to the ratification of a Memorandum of Agreement. All of the sites found during the original survey and by the current ITARP effort have been destroyed by construction and commercialization in the area or are non-eligible late historic sites. One of the two sites included in the 1980s MOA has been razed and the second has deteriorated and has been impacted by later razing of associated structures. Your office has concurred that it is not eligible for the National Register (July 20,2009).

In accordance with the established procedure for coordination of Illinois Department of Transportation projects, we request the concurrence of the State Historic Preservation Officer in our determination that no sites subject to protection under Section 106 of the National Historic Preservation Act of 1966, as amended, will be affected by this proposed project.

Very truly yours,

John A. Walthall, PhD Cultural Resources Unit By: State Historic Preservation Officer

Pate: 9-14/07