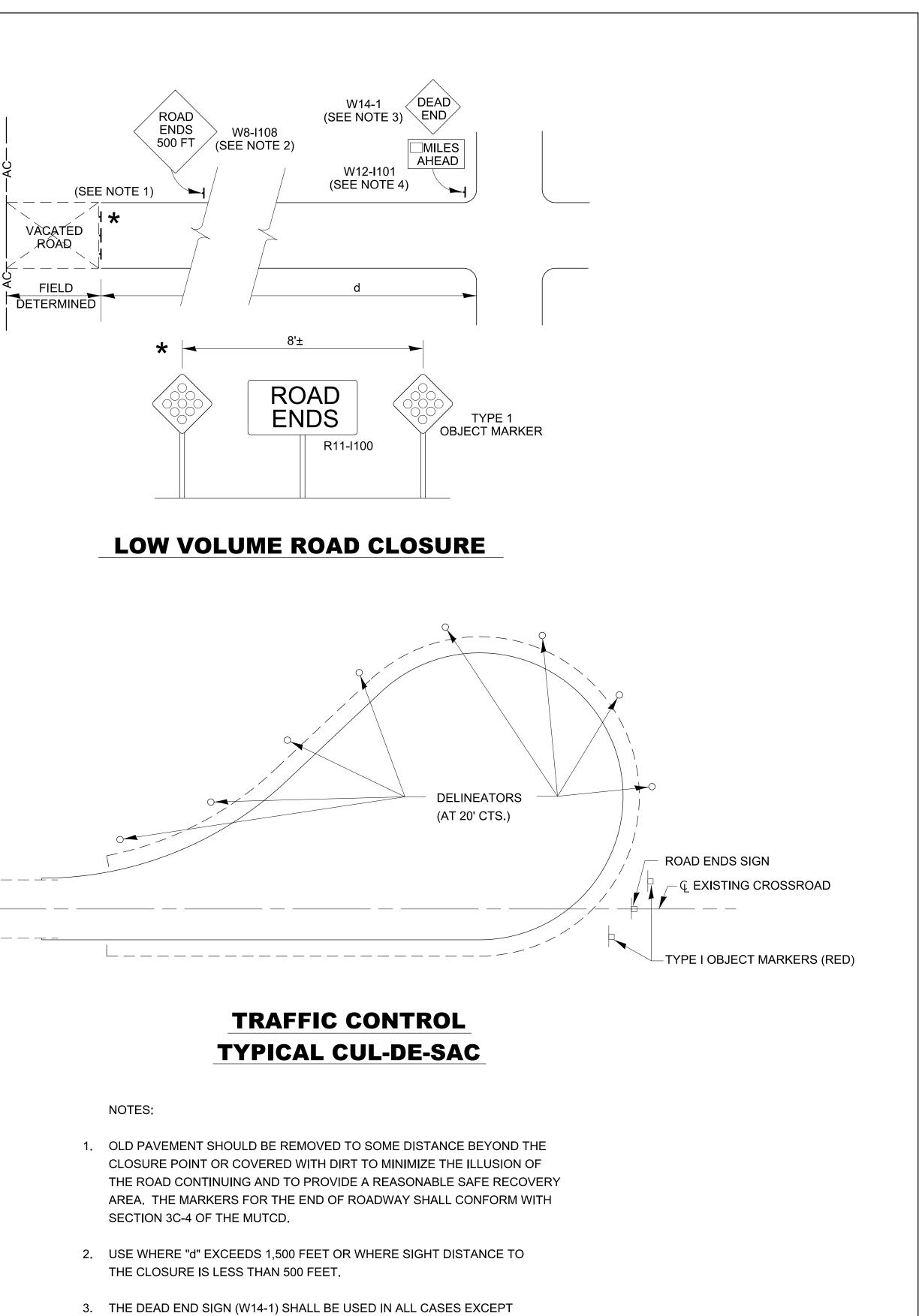
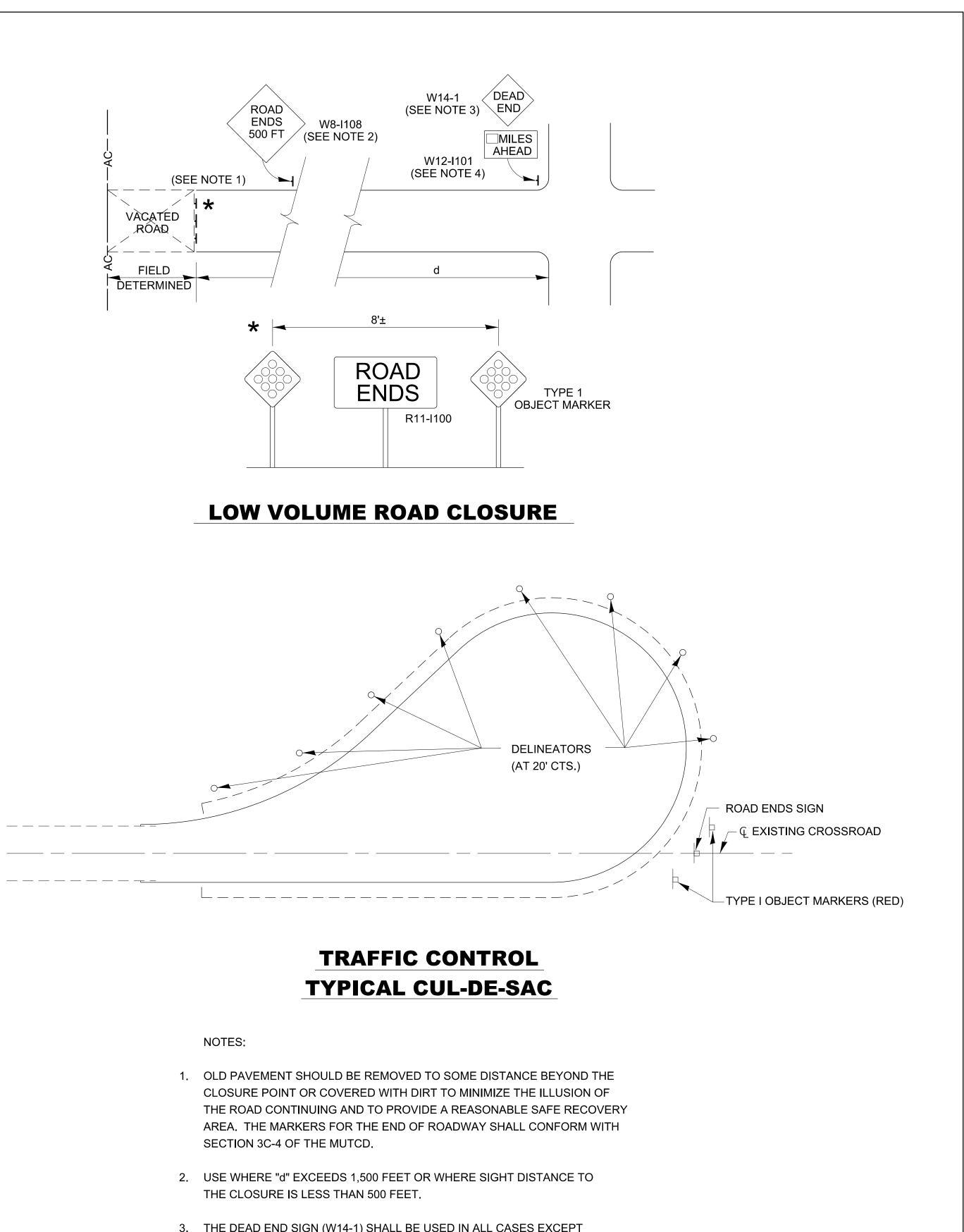
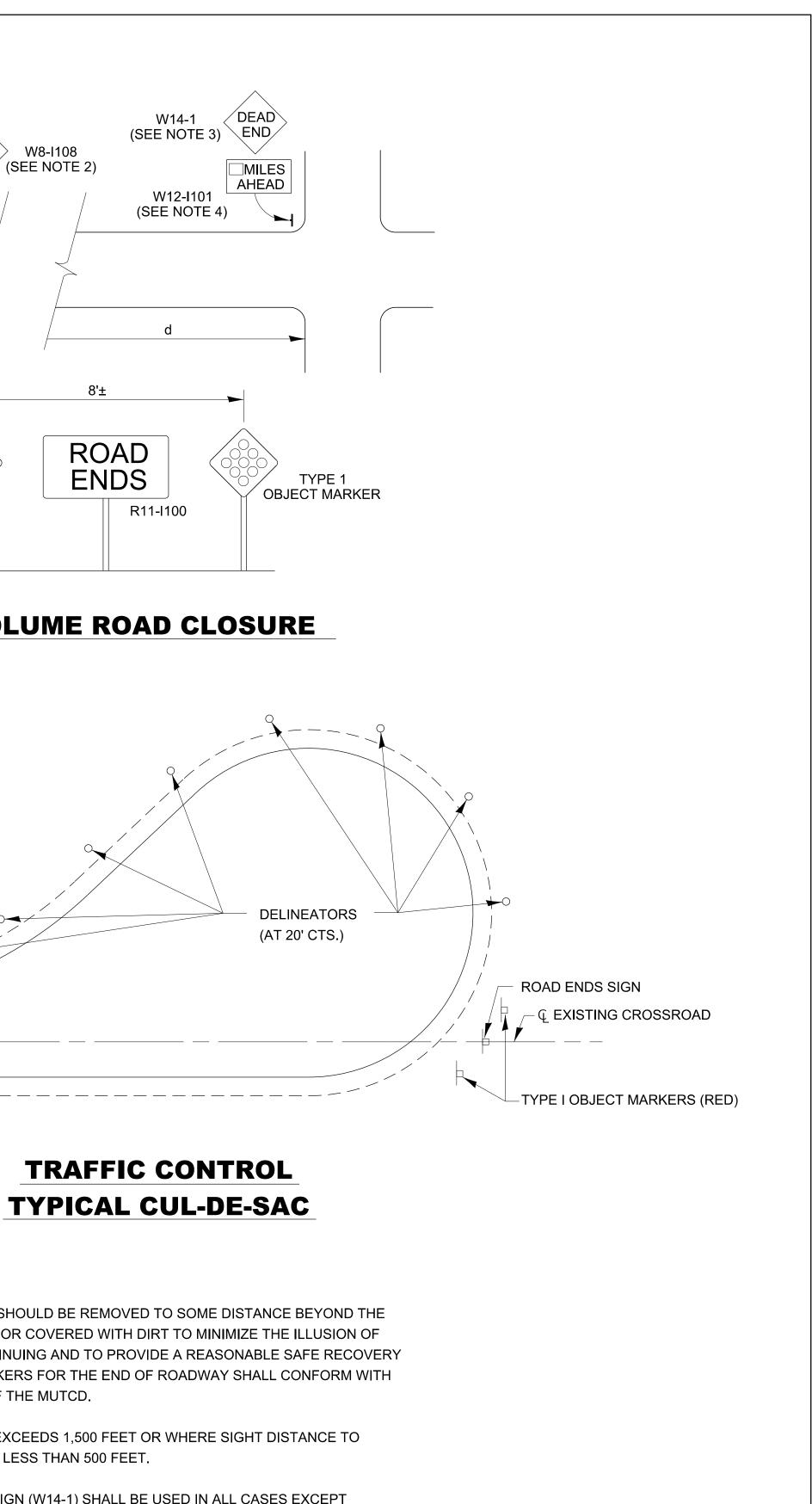


USER NAME = anthony.grunstad	DESIGNED -	REVISED -
	DRAWN -	REVISED -
PLOT SCALE = 50.000 ' / in.	CHECKED -	REVISED -
PLOT DATE = 10/6/23	DATE -	REVISED -

EL: NAN			
dist 1E		DRAWN -	REVISED -
° ∧d	USER NAME = anthony.grunstad	DESIGNED -	REVISED -
det //ild	 		
tail: Idot			
s Md			
, ber			
ntley			
y.co			
m:P			
MID.			
1 L			
Doci			
ume			
nts∖i			
lodi			
T Of			
EL: dist 3 details NAME: pw:\\ildot-pw.bentley.com.PWIDOT\Documents\IDOT Offices\District			
s/Dis			
strict			
roje			
cts/;			
z-Da			
Ircy			
Det			
ails\I			
D3 [
Jetai			
il Re			
svisic			
ons			
202			
3\70			
52-0(
M 66			
VOR			
< ZC			
NE			
- SIC			
VIN (S			
ŋ			
PAV			
/EMI			
ΞNT			
3\Projects\z-Darcy Details\D3 Detail Revisions 2023\700-799 WORK ZONE - SIGNING - PAVEMENT MARKING.c			
KING			
<u>ں</u>			







- WHERE THE CLOSURE POINT IS VISIBLE FROM THE CROSSROAD.
- 4. WHERE THE POINT OF CLOSURE IS OVER 1 MILE FROM THE LAST CROSSROAD, A MILES AHEAD PLATE (W12-I101) SHALL BE USED.

STATE OF ILLINOIS						F.A. RTE.	SECTION	COUNTY	TOTAL SHEET SHEETS NO.
DEPARTMENT OF TRANSPORTATION	SCALE:	SHEET	OF	SHEETS STA.	TO STA.		ILLINOIS FE	CONTRACT	T NO.

720-1