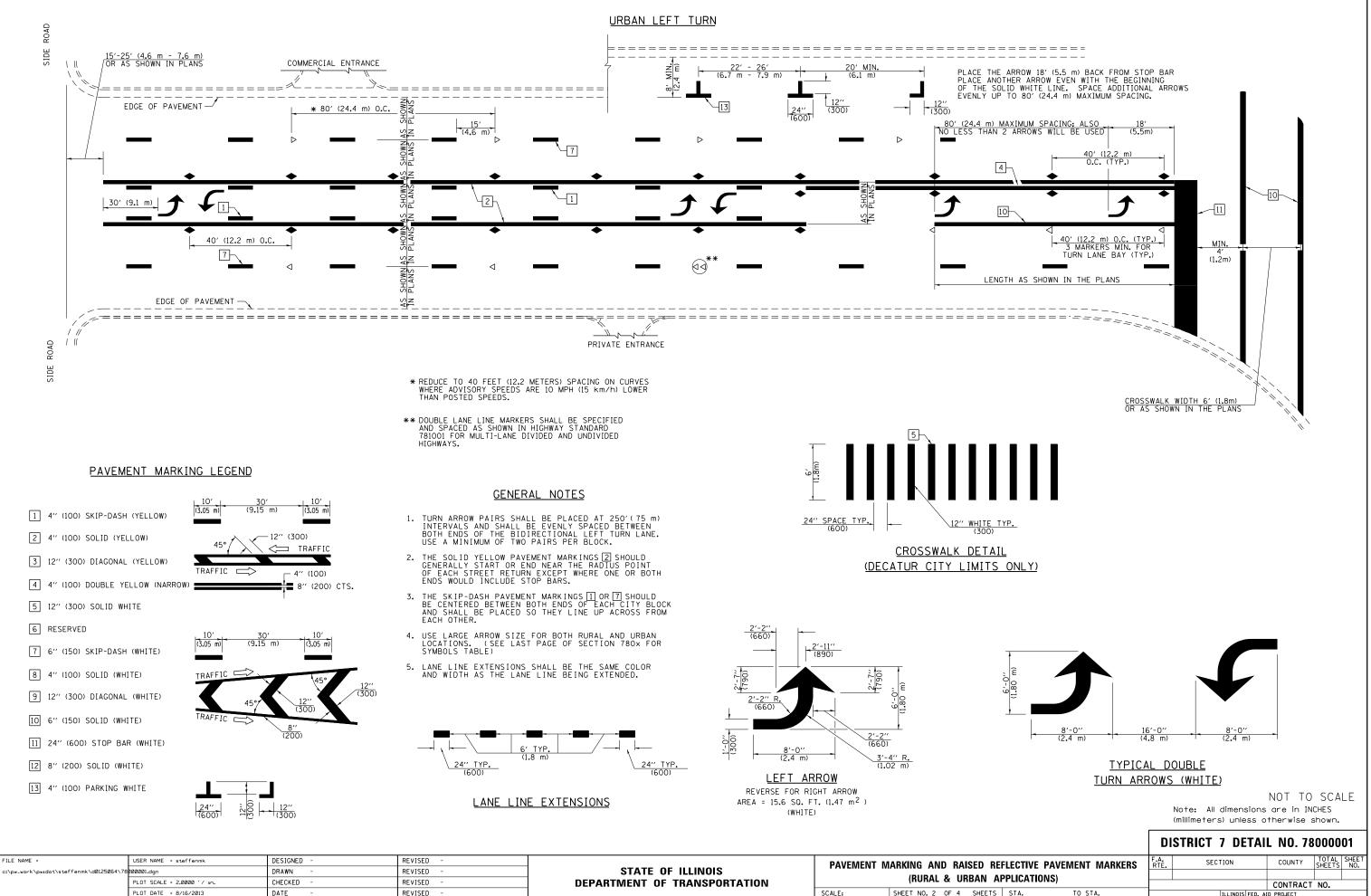
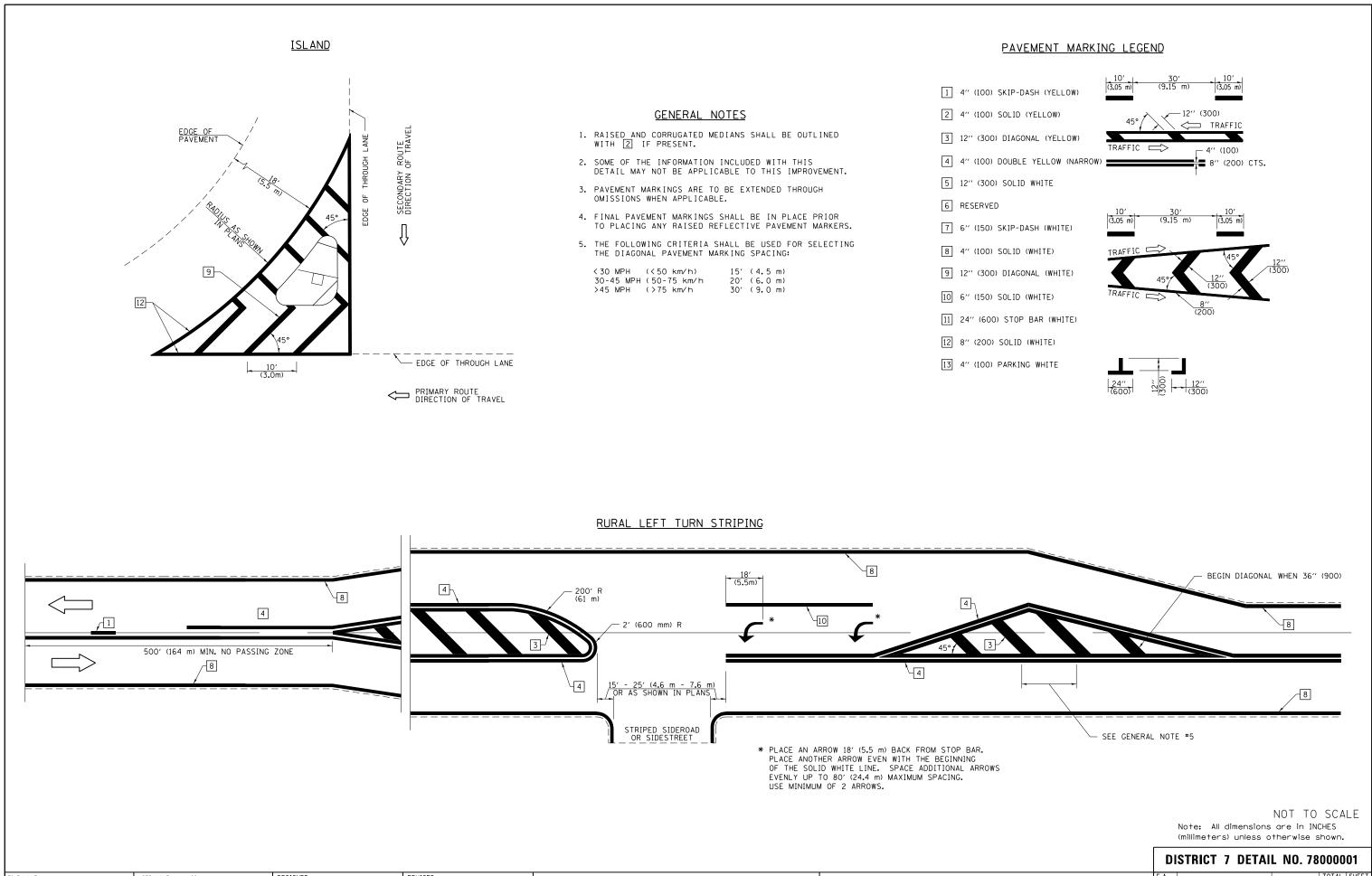


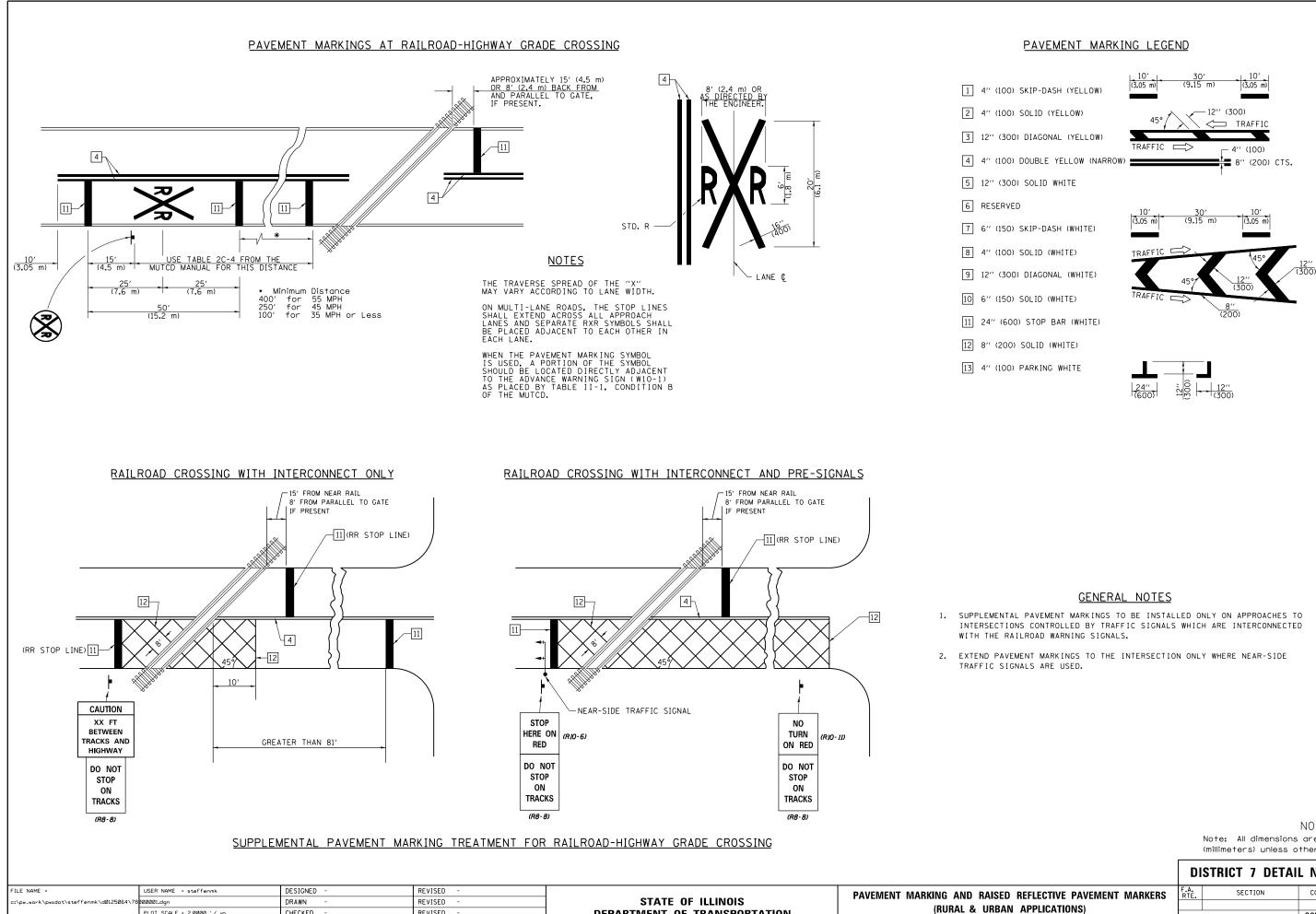
				DISTRICT 7 DETAIL NO. 78000001						
EFLECTIVE PAVEMENT MARKERS			F.A. RTE.	SECTION	COUNTY	TOTAL SHEETS	SHEET NO.			
APPLICATIONS)					NO.					
5	STA.	TO STA.	ILLINOIS FED. AID PROJECT							



SCALE:



FILE NAME =	USER NAME = steffenmk	DESIGNED -	REVISED -			PAVEMENT MARKING AND RAISED REFLECTIVE PAVEMENT MARKERS		COUNTY	TOTAL	SHEET
c:\pw_work\pwidot\steffenmk\d0125064\78	00001.dgn	DRAWN -	REVISED -	STATE OF ILLINOIS	(RURAL & URBAN APPLICATIONS)				0.122.10	
	PLOT SCALE = 2.0000 '/ in.	CHECKED -	REVISED -	DEPARTMENT OF TRANSPORTATION				CONTRACT NO.		
	PLOT DATE = 8/16/2013	DATE -	REVISED -		SCALE:	SHEET NO. 3 OF 4 SHEETS STA. TO STA.	ILLINOIS FED	AID PROJECT		



PLOT SCALE = 2.0000 '/ in. CHECKED REVISED **DEPARTMENT OF TRANSPORTATION** SCALE: SHEET NO. 4 OF 4 SHEETS PLOT DATE = 8/16/2013 DATE REVISED

		NOT TO SCALE Note: All dimensions are in INCHES (millimeters) unless otherwise shown. DISTRICT 7 DETAIL NO. 78000001						
	D							
REFLECTIVE PAVEMENT MARKERS		SECTION	COUNTY	TOTAL SHEETS	SHEET NO.			
APPLICATIONS)			CONTRACT					
S STA. TO STA.	CONTRACT NO.							